

Accelerating Transport and Trade Connectivity in Eastern South Asia (ACCESS) – Bangladesh Phase 1 Project

AS PART OF A MULTIPHASE PROGRAMMATIC APPROACH (MPA)

Environmental and Social Management Framework (ESMF)

- Roads and Highways Department (RHD)
- Bangladesh Land Port Authority (BLPA)
- National Board of Revenue (NBR)

May 2022

Table of Contents

ABE	ABBREVIATIONS vii			
EXE	EXECUTIVE SUMMARY xii			
1. INTRODUCTION			1	
1	.1	Background	1	
	1.1.1 Bang	1 Accelerating Transport and Trade Connectivity in Eastern South Asia (ACCE gladesh (Phase 1)	ESS) in 1	
1	.1	Purpose of the ESMF	2	
1	.2	Rationale of the ESMF	3	
1	.3	Scope of the ESMF	3	
1	.4	Approach and Methodology	4	
2.	PRO.	JECT DESCRIPTION	5	
2	.1 Pro	oject Development Objectives (PDO)	5	
2	.2	Description of ACCESS Phase 1 in Bangladesh	5	
3.	POLI	ICY, LEGAL AND REGULATORY FRAMEWORK	11	
3	.1	General	11	
3	.1	Review of Relevant National Environmental Law, Policy and Regulatory Framework	11	
	3.1.1	1 Relevant National Policies	11	
	3.1.2	2 Relevant National Environmental and Social Legislations	16	
3	.2	Applicable International Treaties Signed by the GoB	25	
3	.3	World Bank's Environmental and Social Framework (ESF)	26	
-	.4 lequire	Classification of the Project According to the Environment Conservation Rules (EC ement for Environmental Clearance Certificate (ECC)	R) and 32	
3	.5	Gap Analysis of World Bank Requirements and National Laws	33	
3	.6	Guidance Related to COVID-19	33	
4.	ENV	IRONMENTAL AND SOCIAL BASELINE	35	
4	.1	Baseline Environmental Status Description	35	
	4.1.1	1 Physical Environment	35	
	4.	1.1.1 Climate and Meteorology	35	
		4.1.1.1.1 Climate Risks and Projection	36	
	4.	1.1.2 Physiography	36	
	4.	1.1.3 Hydrology	36	
	4.	1.1.4 Topography	37	
	4.	1.1.5 Wind Hazard/Cyclone & Seismicity	37	
	4.	1.1.6 Solid Waste Management	37	
	4.	1.1.7 Environmental Quality	37	
	4.1.2	2 Biological Environment	43	
	4.	1.2.1 Flora	43	
	4.	1.2.2 Fauna	45	

4.	.1.3 5	ocio-Economic Environment	45
	4.1.3.1	Demography	45
	4.1.3.2	Literacy	47
	4.1.3.3	Employment Status	47
	4.1.3.4	Religion	49
	4.1.3.5	Project Affected Peoples (PAPs)	49
	4.1.3.6	In Migration Issues	51
	4.1.3.7	Safety & Security Issues	51
	4.1.3.8	Health Services	51
	4.1.3.9	Labor Issues	52
5. P	OTENTIAI	KEY ENVIRONMENTAL AND SOCIAL RISKS AND IMPACTS	53
5.1	Risk A	ssessment of the Project	53
5.2	Antici	pated Potential Environmental and Social Impacts	54
5.	.2.1 F	Pre-Construction Phase/Project Siting	54
	5.2.1.1	Site Specific Land Cover and Land Use Changes	54
	5.2.1.2	Loss of Trees	54
	5.2.1.3	Loss of Habitat	54
	5.2.1.4	Drainage congestion and water logging	54
	5.2.1.5	Impacts on Vulnerable and disadvantage groups/communities/ individuals	55
5.	.2.2 (Construction Phase	55
	5.2.1.1	Air Pollution	55
	5.2.1.2	Noise and Vibration Pollution	55
	5.2.1.3	Water Pollution	55
	5.2.1.	3.1 Surface Water	55
	5.2.1.	3.2 Groundwater	56
	5.2.1.4	Impacts of Land Filling (at construction site)	56
	5.2.1.5	Soil Contamination	56
	5.2.1.6	Drainage congestion and water logging	56
	5.2.1.7	Generation of Solid Waste and Hazardous Waste	56
	5.2.1.8	Occupational Health and Safety	57
	5.2.1.9 forced la	Impact on labor, working Conditions and labor risks, including risks of child lab abor, human trafficking	or and 57
	5.2.1.10	Impacts Related to Community Health and Safety	57
	5.2.1.11	Impacts Related to Waste Management	57
	5.2.1.12	Involuntary Resettlement Impacts	57
	5.2.1.13	Impact on Cultural Heritage	58
	5.2.1.14	Impact of Labor Unrest	58
	5.2.1.15	Security Management Issues	58
	5.2.1.16	Sexual Exploitation, Abuse (SEA) and Sexual Harassment (SH)	58

5.2.1	17 Impacts Related to Stakeholder-Engagement-and-Information-Disclosure	58
5.2.2	Operation Phase	59
5.2.2	1 Loss of Vegetation and Wildlife Biodiversity	59
5.2.2	2 Generation of Solid Waste and Hazardous Waste	59
5.2.2	3 Noise Generation	59
5.2.2	4 Water Pollution and Drainage	59
5.2.2	5 Impacts on local livelihoods	59
5.2.2	6 Increased risk of road accidents	59
5.2.2	7 Impact of Labor Unrest	60
5.2.2	8 Sexual Exploitation and Abuse, and Sexual Harassment (SEA/ SH)	60
5.2.2	9 Security Management Issues	60
5.2.2	10 Impacts on Occupational and Safety	60
5.2.2	11 Impacts on Community Health and Safety	60
5.3 Mi	tigation Measures to Address Environmental and Social Impacts	67
ENVIRO	NMENTAL AND SOCIAL MANAGEMENT PROCEDURES	81
6.1 Ge	neral	81
6.2 E&	S Management Principle	81
6.3 En	vironmental and Social Assessment and Management Process	82
6.4 En	vironmental and Social Management Procedure	83
6.4.1	Overall Procedure	83
6.4.2	Project Screening	83
6.4.3	Preparation of E&S Documents	84
6.4.4	Environmental and Social Impact Assessment	84
6.4.5	Environmental and Social Management Plan (ESMP)	90
6.4.5	1 Scope and Objectives of ESMP	90
6.4.5	2 Inclusion of Relevant Components of ESMP in Contract Documents	91
6.4.5	3 Payment Milestones	91
6.4.5	4 Guideline to Incorporate Environmental and Social Management in Bid Docum	ents91
6.4.5	5 Environmental and Social Codes of Practice (ESCoPs)	92
6.4.6	Required Site Specific Management Plans (ESS 1-10)	92
6.4.7	Consultation and Participation Plan (ESS10)	93
6.4.8	Labor Management Procedures (ESS2)	93
6.4.9	COVID-19 Health and Safety of the Workforce	93
6.4.10	Implementation of the Solid and Hazardous Waste Management and Disposal	93
6.4.11	Gender, women, children, person with disability/excluded groups' needs	94
6.4.12	Occupational Health and Safety (OHS)	95
6.4.13	Guideline for preparation of Environmental and Social Monitoring Plan	99
6.4.14	Monitoring Program	109
6.4.1	1.1 Compliance Monitoring	109

6.

		6.4.14.2	Effects Monitoring During Project Implementation	109
		6.4.14.3	Performance Indicators	112
		6.4.14.4	ESMP Implementation Cost	112
	6.4	Envir	onmental Codes of Practice (ECoPs)	114
7.	ST	AKEHOI	DER ENGAGEMENT, GRIEVANCE MECHANISM AND DISCLOSURE	115
	7.1	Stake	holder Engagement, GRM and Information Disclosure	115
	7.2	Obje	ctives of the Consultations	115
	7.3	Meth	odology and Tools of the Consultation	116
	7.4	Outc	omes of consultation meetings	117
	7.5	Cons	ultations and Communication Framework	122
	7.	5.1	Community Engagement and Stakeholders Participation	122
	7.6	Griev	ance Redress Mechanism	122
	7.	6.1	Objectives of GRM	123
	7.	6.2	Composition of GRC	123
		7.6.2.1	Composition of the site-level GRC	123
		7.6.2.2	Composition at PIU level	124
	7.	6.2.3.	GRM FOR DEALING SEA/SH RELATED ISSUES	125
		7.6.2.3	GRM FOR DEALING FOR DEALING WITH LABOR ISSUES	126
	7.7	Infor	mation Disclosure	126
	7.8	Acce	ss to Information	128
8.	IN	STITUTI	ONAL ARRANGEMENT	129
	8.1	Bang	adesh Land Port Authority (BLPA)	129
	8.	1.1	nstitutional Setting and Implementation Arrangement	130
	8.	1.2	Consultant Support	131
	8.	1.3	Contractors	132
	8.	1.4	Roles and Responsibilities	132
	8.2	Natio	nal Board of Revenue (NBR)	134
	8.3	Proje	ct Implementing Units (PIU)	134
	8.4	Сара	city Assessment of IAs	135
	8.	4.1	National Board of Revenue (NBR)	135
	8.	4.2	Bangladesh Land Port Authority (BLPA)	136
	8.5	Actio	n Plan to Strengthen Staffing, Capacity, Systems and Implementation	136
	8.6	Conc	lusion	138
A	nnexe	es		139

List of Figures

Figure 1.1: Location Map of ACCESS Regional Transport and Facilitation MPA Program
Figure 1.2: Approach of ESMF Preparation4

Figure 2.1: Project Location Map	6
Figure 4.1: Homestead Vegetation of the Subproject Areas	44
Figure 4.2: Roadside Vegetation of the Subproject Areas	44
Figure 4.3: Faunal Species in the Subproject Area	45
Figure 6.1: Overall Procedure of Environmental & Social Management	83
Figure 6.2: Process of Impact Assessment	86
Figure 6.3: Quantification of Environmental Impact	88
Figure 6.4: Typical Relative Importance Values of Environmental Parameters Related to Infrastructure Project	ts 89
Figure 8.1: PIU Environmental and Social Cell	.131
Figure 8.2: Proposed Institutional Framework of NBR-MoF for implementation of the ESMFError! Bookmark	not
defined.	

List of Tables

Table 3.1: Summary of Relevant Environmental and Social Policies of the GoB	11
Table 3.2: Summary of Applicable Environmental Laws and Regulations of GoB	17
Table 3.3: International Conventions, Treaties, and Protocols Signed by Bangladesh	
Table 3.4: WB ESS Requirements and Relevance to the Project	27
Table 4.1: Ambient Air quality test Results	37
Table 4.2: Noise level measurement	38
Table 4.3: Surface Water Quality Test Result	40
Table 4.4: Groundwater Quality Test Result	41
Table 4.5: Demographic Information of the sub-projects area (BLPA)	46
Table 4.6: Literacy Rate (%) of the sub project Area (BLPA)	
Table 4.7: Existing Profession Status of the Peoples around the Land Port Areas	47
Table 4.8: Religious Status of the Subproject Areas (BLPA)	
Table 4.9: List of Project Affected Peoples around the Subproject Areas (BLPA)	50
Table 4.10: Health Service Status (BLPA)	51
Table 5.1: Summary of Potential Environmental and Social Impacts and their Significance (ESS Risk)	61
Table 5.2: Categorization of ACCESS-MPA Program Activities (Phase 1 Bangladesh) Based on Key Predict	ted Impacts
and ESS Requirements	
Table 5.3: Potential E&S Impacts and Risks and Mitigating Measures at Different Phases of the A	CCESS-MPA
Program (Phase 1)	67
Table 6.1: Format of Monitoring Plan-During Project Implementation Period (Sample)	100
Table 6.2: Overview of Impacts, Mitigation and Monitoring Plan	101
Table 6.3: Effects Monitoring Plan	
Table 7.1: Summary of Consultation Meetings and FGDs	116
Table 7.2: Summary of Stakeholder Consultation Meeting (NBR)	
Table 7.3: Summary of Stakeholder Consultation Meeting (BLPA)	119
Table 7.5: Future Consultation Framework	122
Table 7.6: GRC Membership at Local Level	
Table 7.7: Disclosure Requirements	
Table 8.1: BLPA Functions for RPF Compliance	
Table 8.2: Roles and Responsibilities for ESMP Implementation	133

List of Annexes

Annex A: Sample Checklist for Environmental and Social Screening of Sub-Projects	
Annex B: Details of Public Consultation Meeting and Focus Group Discussions	
Annex C: List of Attendees	
Annex D: Details of the Environmental and Social Code of Practices (ESCoPs)	
Annex E: Terms of Reference (ToR) of the ESIA Study	
Annex F: Outline of ESIA Reports	
Annex G: Outline of Labor Management Procedures	
Annex H: Outline of Resettlement Policy Framework	
Annex I: Outline of Resettlement Action Plan	

Annex J: Example Outline of Environmental and Social Commitment Plan (ESCP)	274
Annex K: CERC Negative List	275

ABBREVIATIONS

ACCESS	Accelerating Transport and Trade Connectivity in Eastern South Asia
A.M.S.L	Above Mean Sea Level
ABMS	Automated Border Management System
ADB	Asian Development Bank
AIIB	Asian Infrastructure Investment Bank
ARAP	Abbreviated Resettlement Action Plan
ARIPA	Acquisition and Requisition of Immovable Property Act
BDT	Bangladeshi Taka
BLPA	Bangladesh Land Port Authority
BMP's	Best Management Practices
BP	Bank Policy
BP	Bank Procedures
BRCP	Bangladesh Regional Connectivity Project
ВТР	Bangladesh Trade Portal
BWDB	Bangladesh Water Development Board
СВО	Community Based Organization
CC	Climate Change
CERC	Contingent Emergency Response Component
COVID-19	Coronavirus Disease of 2019
CPR	Common Property Resources
CSO	Civil Society Organizations
DAE	Department of Agriculture Extension
DG	Directorate General
DoE	Department of Environment
DoF	Department of Forestry
EA	Environmental Assessment
ECA	Ecological Critical Area
ECA	Environmental Conservation Act
ECC	Environmental Clearance Certificate
ECR	Environment Conservation Rules
EHS	Environmental, Health and Safety
EIA	Environmental Impact Assessment
EMF	Environmental Management Framework
EMIS	Environmental Management Information System
EMP	Environmental Management Plan

EMU	Environmental Management Unit
ERP	Emergency Response Plan
ES	Environmental Screening
ESA	Environmental and Social Assessment
ESCoPs	Environmental and Social Code of Practices
ESCP	Environmental Social Commitment Plan
ESF	Environmental and Social Framework
ESIA	Environmental and Social Impact Assessment
ESMF	Environmental and Social Management Framework
ESMP	Environmental and Social Management Plan
ESMP	Environmental and Social Management Plan
ESMU	Environment and Social Management Unit
ESR	Environmental Screening Report
ESS	Environmental and Social Standards
EU	European Union
FAA	Flood affected area
FAO	Food and Agriculture Organization
FGAP	Framework for Gender Action Plan
FGD	Focus Group Discussion
FPIC	Free, Prior and Informed Consent
GAP	Gender Action Plan
GDP	Gross Domestic Product
GoB	Government of Bangladesh
GPN	Good Practice Note
GRC	Grievance Redress Committee
GRM	Grievance Redress Mechanism
ha	Hectare
нн	Household
HIES	Household Income and Expenditure Survey
HORMP	Human and Occupational Resource Management Procedure
IA	Information Access
ICP	Integrated Check Post
ID	Identity
IDA	International Development Association
IEE	Initial Environmental Examination
IFC	International Finance Corporation
ILO	International Labor Organization

loL	Inventory of Loss
IP	Indigenous People
IPDP	Indigenous Peoples Development Plan
IPP	Indigenous Peoples' Plan
IPPF	Indigenous Peoples Planning Framework
IWM	Integrated Water Management
LAO	Land Acquisition Officer
LAP	Land Acquisition Plan
LGED	Local Government and Engineering Division
LGED	Local Government Engineering Department
LGI	Local Government Institution
LMP	Labour Management Procedures
LMS	Land Market Survey
LRSP	Livelihood Restoration Support Plan
Μ	Motorized
M&E	Monitoring and Evaluation
MCS	Monitoring, Control and Surveillance
MEF	Ministry of Economy and Finance
MIS	Management Information System
MLGRD&C	Ministry of Local Government, Rural Development and Co- operatives
MoEFCC	Ministry of Environment, Forest, and Climate Change
MoF	Ministry of Finance
MoFA	Ministry of Foreign Affairs
Mole	Ministry of Labor and Employment
MoLGRDC	Ministry of Local Government, Rural Development and Co- operatives
Mortb	Ministry of Road Transport and Bridges
MoU	Memorandum of Understanding
МРА	Multi-Phased Approach
MT	Metric Tonne
NGOs	Non-Government Organizations
NOC	No Objection Certificate
NRS	National Resettlement Specialist
NTFC	National Trade Facilitation Committee
O&M	Operation and maintenance
OHS	Occupational Health and Safety
OHSM	Occupational health and safety management

ОР	Operational Policy
РА	Protected Area
PAD	Project Appraisal Document
РАН	Project Affected Households
PAP's	Project Affected Persons
PCU	Program Coordination Unit
PIB	Public Information Brochure
PIU	Project Implementation Unit
РМО	Project Management Office
PMU	Project Management Unit
PPE	Personnel Protective Equipment
PPR	Project Progress Report
PRA	Participatory Rural Appraisal
PSC	Project Steering committee
PVAC	Property Valuation Advisory Committee
R&D	Research and Development
RAC	Resettlement Advisory Committee
RAP	Resettlement Action Plan
RCS	Replacement Cost Study
RHD	Roads and Highways Department
ROW	Right of Way
RPF	Resettlement Policy Framework
RTIP	Rural Transport Improvement Project
RTTF	Regional Trade and Transport Facilitation
SA	Social Assessment
SAE	Sub Assistant Engineer
SASEC	South Asia Subregional Economic Cooperation
SDE	Sub Divisional Engineer
SEA	Strategic Environmental Assessment
SEA/SH	Sexual Exploitation and Abuse, and Sexual Harassment
SEC	Small Ethnic Community
SECC	Social, Environmental and Communication Cell
SECDP	Small Ethnic Community Development Plan
SECI	Social and Environmental Circle
SEMVPP	Small and Ethnic Minorities, Vulnerable Peoples Plan
SEP	Stakeholders Engagement Plan
SIMP	Social Impact Management Plan

SMF	Social Management Framework
SMP	Social Management Plan
SOP	Standard Operating Procedure
TBD	To Be Determined
TDP	Tribal People Development Plan
TFA	Trade Facilitation Agreement
TIG	Technical Implementation Group
ТоС	Table of Contents
ToR	Terms of Reference
ТРР	Tribal People Planning
UNCED	United Nations Conference on Environment and Development
UPCC	Upazilla Project Coordination Committee
USD	United States Dollar
VAT	Value-added Tax
WB	World Bank
WBG	World Bank Group

EXECUTIVE SUMMARY

The proposed World Bank-financed Accelerating Transport and Trade Connectivity in Eastern South Asia (ACCESS) – Bangladesh Phase 1 Project will seek to address the main drivers of high cost of trade and transport in the sub-region, namely low levels of technology adoption in trade facilitation, inadequate transport and logistics infrastructure, and regulatory and procedural impediments to the cross-border movement of freight.

The Program Development Objective is to develop efficient and resilient regional trade and transport in the Eastern South Asian countries. The program is anchored around the following three pillars that will be common across all projects in all countries of Eastern South Asia - under the Project.

- i. Adoption and implementation of digital and automated systems to facilitate trade;
- ii. Upgrading of regional transport infrastructure, last mile and hinterland connectivity, and modernization of priority trade gateways (land ports and customs houses); and
- iii. Technical assistance and capacity building to enable reforms required for the adoption of contemporary trade facilitation environment in the sub-region.



Location map of the major interventions are presented in the following figure:

The Program will utilize the Multiphase Programmatic Approach (MPA), which allows a complex engagement such as regional connectivity to be structured as a series of linked operations or phases.

The ESMF covers the 'Accelerating Transport and Trade Connectivity in Eastern South Asia (ACCESS) – Bangladesh Phase 1 (ACCESS - Bangladesh Phase 1)' which will provide an estimated US\$690 million in IDA funding for Bangladesh. The proposed Project Development Objective is to develop efficient and resilient trade and transport along selected regional corridors in the Eastern South Asian countries.

The ACCESS - Bangladesh Phase 1 will have four (04) components to be implemented by Bangladesh Land Port Authority (BLPA), National Board of Revenue (NBR), and Roads and Highways Department (RHD). The BLPA, an autonomous body under the Ministry of Shipping that manages all land ports of Bangladesh. The NBR (Customs Wing) which is under the Internal Resource Division of the Ministry of Finance (MoF) functioning on collecting duties and taxes, protecting domestic industry, trade

liberalization, and trade facilitation. And the RHD, an agency of the Road Transport and Highways Division of the Ministry of Roads, Highways and Bridges (MoRH&B), this department is responsible for constructing and maintaining major roads networks, including national highways, regional highways, and district roads. It'll be an inter-ministerial "Project Coordination Committee" (PCC) between the 3 IAs (RHD, NBR, BLPA).

Project Components

The project includes the following 4 components, with a number of sub-components under each:

COMPONENT 1: Digital Systems for Facilitate Trade

Subcomponent 1a: Automated border management system (ABMS) (US\$15 million, BLPA). This subcomponent will support the development of a multiagency automated border management system platform, seeking to improve the processes of the Bangladesh Land Port Authority (BLPA) and other border management partners

COMPONENT 2: Green and Resilient Regional Transport and Trade Infrastructure

Subcomponent 2a: Resilient land port infrastructure (US\$250 million, BLPA). This subcomponent will finance the upgrading of infrastructure, systems, and processes at Benapole, Bhomra, and Burimari land ports.

Subcomponent 2b: Green customs infrastructure (US\$170 million, NBR). This subcomponent will support the resilient and green and resilient upgrading of the Chattogram customs house, and the training academy at Chattogram.

COMPONENT 3: Institutional and Policy Strengthening for Transport and Trade

Subcomponent 3a: Technical assistance for customs modernization (NBR).

Subcomponent 3b: Technical assistance to foster contemporary border management (BLPA).

Subcomponent 3c: Technical assistance for enhanced regional transport connectivity (RHD).

COMPONENT 4: Contingency Emergency Response (US\$0 Million). The objective of the component is to cater for unforeseen emergency needs.

Scope of the ESMF

A site specific ESIA has already been prepared for the Sylhet-Charkhai-Sheola road (subcomponent 2c) to be implemented by RHD. Thus, this ESMF is prepared to focus on the remaining components/subcomponents to be implemented by the all three IAs (BLPA, and NBR) and component 4 (CERC).

The preparation of the ESMF considered the following-

- Screening of all sub-projects, components, and activities to be implemented under the ACCESS-MPA Program based on feasibility study initial reports to make a preliminary assessment of the potential ES issues;
- Consideration of all applicable ESSs including guidelines and standards prescribed in the WBG's Environmental, Health and Safety Guidelines (EHSG) and existing GoB's environmental and social standards;
- Assessment of policy implications for the proposed project activities considering WB, GoB and International laws/conventions/practices, and identify policy gaps between WB and the GoB, and suggest gap filling measures.
- Development of a framework and guidelines for preparation of subproject specific screening, Environmental and Social Impact Assessment (ESIA), Environmental and Social Management Plans (ESMPs) (measures to reduce, mitigate and/or offset adverse risks and impacts), that comply with

local ES laws and the WB ESF and Environmental and Social Standards (ESSs);

- Recommendations on institutional implementation and monitoring arrangements including project-specific GRMs;
- Conduct of stakeholder mapping and subsequent consultations to cover groups/ communities/ stakeholders to elicit their views and suggestions on actions and measures for inclusion in the SEP to ensure inclusion of the potential project affected persons, vulnerable and marginalized groups and ethnic, religious and gender minority groups as well as women in the project preparation process;
- Development of ES capacity building plan that will include a broader ES capacity assessment of BLPA, NBR, and RHD which will be incorporated as action points in the Borrower's Institutional ES capacity development plan which has been reflected in the ESCP.
- A cost table and budget to be adopted in the project budgetary provision to ensure implementation of the ESMF and develop ES management capacity of the partners.

Once details of the project sites are available at later stages of the project, the need for and type of sitespecific E&S assessments and management plans will be reviewed, according to WB policies and GoB legislation. As per Environment Conservation Rules (ECR) 1997, the ACCESS-MPA Program, Phase 1 in Bangladesh falls under Red category due to the planned project interventions and the nature of activities, however, the sub-project interventions for BLPA fall under Orange B considering the previous development practices of land port infrastructures (see Table 3.2 for description of the ECR'97). ESIA will be required for upgrading existing inland port facilities at Benapole, Bhomra, Burimari (Component 1, 2 & 3; BLPA) to obtain Environmental Clearance Certificate (ECC) from Department of Environment (DoE); construction of several multi-storied buildings (NBR will construct a multi-storied residential building, Bungalow, office building, Multipurpose Hall, Dormitories school building, cyclone shelters, markets, local government office building, etc.) in the residential/commercial complex area under the customs house and training academy of NBR. ESIA have already been prepared for upgrading the Burimari inland port under BLPA, as the type, location, scope and design of the sub-project interventions have already been identified prior to the project appraisal stage.

Policy, Legal and Regulatory Framework

World Bank's Environmental and Social Framework (ESF)

The World Bank's ESF applies to this Program. All ESSs will be relevant except ESS 9 Financial Intermediaries to many of the program sub-components, especially those involving new or significant upgrades of infrastructures. WB's legal policies for Projects on International Waterways (OP 7.50), and Project Disputed Areas (OP 7.60) are not relevant to the project. None of the sites are located on disputed territory and no transboundary waterways would be affected by the project's activities. The overall environmental and social risk rating for the first phase of the Program is 'High', due to social risks and impacts from land acquisition and involuntary resettlement at the Bhomra and Benapole land ports. The environmental risks are assessed as 'substantial' as the civil works will be carried out on existing sites without any environmentally sensitive receptors such as natural and critical habitats. Thus, the environment and social impacts from the civil works are expected to be manageable as these are confined to the existing sites. The ESMF discusses the relevant ES standards (ESS1 to 10) of the ESF, and associated Directive, and requirements. If the requirements of Bangladesh law differ from those of ESF, the more stringent requirements will apply.

Applicable Acts, Rules, and Policies of the GoB

Applicable national policies, Acts and rules have been discussed in the relevant sections of the ESMF. The key legislation relevant for environmental assessment for ACCESS-MPA program Phase 1 components are the ECA 1995 and the ECR 1997, subsequent amendments. To set an illustrative directive for abiding by the Act, Bangladesh Government through the ECR 1997 and its subsequent amendments, as specified in rule 7(2), lists the different types of industrial projects into four categories namely, Green, Orange A, Orange B, or Red, based on severity of its potential environmental impacts.

As per ECR, due to the planned project interventions and the nature of activities, the ACCESS-MPA program, Phase 1 in Bangladesh falls under Red category but in BLPA previous practice development all land ports related structures are fall under Orange B. ESIA will be required for upgrading existing inland port facilities at Benapole, Bhomra, Burimari (Component 1, 2 & 3; BLPA) to obtain ECC from DoE; construction of several multi-storied buildings (NBR will construct a multi-storied residential building, Bungalow, office building, Multipurpose Hall, Dormitories school building, cyclone shelters, markets, local government office building, etc.) in the residential/commercial complex area under the customs house and training academy; It is the responsibility of the PIUs i.e., BLPA, NBR, and RHD to conduct ESIA/IEE in accordance with the ESMF and get Environmental Clearance Certificate (ECC) from DoE. ESIA/IEE study and Department of Environment (DoE) clearance will be obtained by the respective PIUs from the DG, DoE before any construction starts for the respective sub-projects. The environmental clearance procedure for Red Category projects can be summarized as follows:

Application to $DoE \rightarrow Obtaining$ Site Clearance \rightarrow Applying for Environmental Clearance \rightarrow Obtaining Environmental Clearance \rightarrow Clearance Subject to Annual Renewal.

Gap Analysis of World Bank Requirements and National Laws

A gap analysis between WB's ESF and GoB Regulations was conducted as part of the E&S capacity assessment of the ACCESS-MPA program considering the Overview Assessment of Bangladesh's Country Framework for Addressing Environmental Risks and Impacts of Development Projects (September 2021). The gap analysis results indicated the Bangladesh EIA System has a few material gaps with respect to the WB ESSs. Among these are: (i) the stakeholder engagement during the ESIA study is almost non-existent or very limited, needless to say, that there is no requirement to engage stakeholders during construction; (ii) GoB does not emphasize the application of mitigation hierarchy in selecting mitigation measures; (iii) GoB recognizes only Initial Environmental Examination (IEE) and Environmental Impact Assessment (EIA) and does not provide for other assessment instruments, particularly Strategic Environmental Assessment (SEA), Regional Environmental Assessment (REA), Cumulative Impact Assessment (CIA); (iv) does not require analysis of alternatives and associated facilities; and (v) the practice under normal circumstances does not include labor and OHS management issues, there are also no provisions to formulate Labor Management Procedures/Plans (LMP).

GoB has also a few gaps with regards to standard ESIA process applied following GIIP, including but not limited to: (i) it does not provide any formal definition of the projects that require Environmental Clearance--the law only refers to "industry" and "industrial units"; (ii) the screening process is inadequate--there is no procedure or criteria for determining which category a project would fall into; and (iii) it does not have formal procedure for compliance monitoring and reporting. Although there are suggestions in the EIA Guidelines on these issues, the Guidelines do not address stringent requirements for regulatory enforcements.

There are no direct requirements for all relevant ESSs (1-8 and 10) to be covered in the ESIAs processes and final Reporting including ESMPs and monitoring / supervision measures. Although, the EIA requirements lean heavily towards the environmental aspects as per GoB requirements, social issues are being incorporated increasingly in the recent assessments.

There are no provisions to formulate Labor Management Procedures/Plans (LMP) in the current ESIA process of GoB. Another critical gap pertains to the lack of requirements for the preparation of project specific ESMPs. Social regulatory requirements do not require the preparation of Resettlement Action

Plan (RAP) for the eminent domain land acquisition system. Gaps still remaining between the regulatory requirements of land acquisition system of the country and the ESS5 on Land Acquisition and Involuntary Resettlement in terms of identification of affected persons, compensation packages, participation of community groups of diverse interests and vulnerabilities.

Suggested gap-filling measures are given in the relevant section. These gaps are summarized in Table ES-1, this ESMF will follow the most stringent standards and requirements.

WB ESF Standard	Gap Minimization
ESS-1: Assessment and Management of Environmental and Social Impacts and Risks	ESMF has suggested following the ESS-1 requirements in the relevant sections of environmental management procedures. If DoE rules/ regulations do not cover the ESS requirements, relevant clauses should be added in the financial agreements and project appraisal document, ESCP to follow the more stringent safeguard requirements according to WB ESF. ESS1 requirements will also inform the E&S requirements of the sub-project ESIAs/ESMPs, and these will be used in sub-project bidding documents.
ESS-2: Labor and Working Conditions	Under this project, a comprehensive standalone LMP is prepared to regulate working conditions and management of worker relations including workers specific GRM, terms and conditions of employment, non-discrimination and equal opportunity, SEA/SH prevention and response, protection of the workers' rights to form unions and engage in collective bargain, protection of work force, prohibition of child/forced labor and provision of occupational health and safety (OHS) – including COVID-19 precautions and post measures.
ESS-3: Resource Efficiency and Pollution Prevention and Management	The gaps will be addressed through appropriate provisions in sub-project ESIA/ESMPs and covered in the ESMP guidance part of this ESMF. Appropriate mitigation measures for pollution prevention will be addressed, including guidance for efficient use of natural resources in the ESMF. Besides, Two ESIA/ESMPs have already been prepared for BLPA's Burimari Land Port. Moreover, ESIA/ESMP for other two ports of BLPA and NBR's custom house and training academy will be prepared prior to the implementation.
ESS-4: Community Health and Safety	The gaps will be addressed through appropriate provisions in sub-project ESIA/ESMPs and covered in the ESMP guidance part of this ESMF. In addition, contractor and operators will be responsible for preparing and implementing the Construction Environmental and Social Management Plan (C-ESMP) regarding community and occupational health and safety, including OHS plan, traffic, road safety management plan, etc. In addition, a SEA/SH Action Plan has also been prepared. Life and Fire Safety (L&FS) risks assessment and management plan for custom
	facilities and building, including training facilities and dormitories, will be performed as part of the ESIA/ESMP, and appropriate management plans compliant with Good International Industry Practices (GIIP) will be prepared.
	Similarly, as part of the ESIA process, a Security Risk Assessment will be prepared, and commensurate Security Management Plans will be developed for each site.
ESS-5: Land Acquisition, Land Use Restriction, and Involuntary Resettlement	The project may require land acquisition from private entities. A RPF has been developed to guide the preparation of site-specific RAPs/A-RAPs to address and mitigate land acquisition and involuntary resettlement and physical and economic displacement-related issues.
ESS-6: Biodiversity Conservation and Sustainable Management of Living Natural Resources	A detailed guideline has been given in the ESMP preparation section of the ESMF. Besides, site-specific management plans with detailed ecological studies will be prepared for each sub-project/activity in line with WB ESF (as a part of ESIA/ESMPs), including application of the mitigation hierarchy when potentially impacting Natural and / or Critical Habitats, and designing management measure to ensure No Net Loss (NNL) or Net Gain (NG), respectively.
ESS-7: Indigenous People	Not relevant. No small ethnic community have been found around the impact zone of the project sites.
ESS-8: Cultural Heritage	No significant cultural heritages have been identified during the initial screening. However, further assessment will be carried out during the preparation of the site- specific ESIAs/ESMPs and in case any such cultural heritage sites are found, appropriate mitigation measures will be included in the subprojects' ESIAs/ESMPs. This will also include a Chance Finds Procedure which will be appended to bidding and contract documents to illustrate actions to be taken on finding any cultural

Table ES-1: Gap filling measures between GoB laws and WB's ESSs

WB ESF Standard	Gap Minimization
	heritage. During the stakeholder consultation process, efforts will also be made to identify cultural heritage in collaboration with communities and avoid siting facilities on or near culturally critical areas.
ESS-9: Financial Intermediaries	Not relevant.
ESS-10: Stakeholder Engagement and Information Disclosure	Under this ACCESS-MPA program, a standalone SEP has been developed covering all the PIUs. It identifies the various stakeholders and ways to engage them and close the feedback loop. The SEP has a detailed project level GRM for the PIUs to receive, record and address stakeholder concerns and grievances.

Environmental and Social Baseline

The site-specific baseline information for all sub-projects except for Burimari land port (for which ESIA has been prepared), are yet to be generated as clarified above. However, preliminary investigation has been conducted during the ESMF preparation, confirming that all three land ports of BLPA and custom houses/training academy of the NBR are located far from natural habitats. A sizable portion of plants and/or animals of these areas are of non-native origin and human activities have modified their natural functions and species composition over the period.

There are no archaeological sites, sensitive cultural or biodiversity receptors of international, national, state, or district importance including protected areas, key biodiversity areas, forest areas, sacred groves, or historical/cultural monuments around the identified proposed sites or along the alignments. Homestead trees might need to be cleared in some of the proposed sites, but this impact will be minor, not related to any protected species and will be mitigated by replanting new trees at a ratio of [1:5] as noted in the ESMP section below. As the design and locations of the proposed sites proceed in more advance level, more in-depth E&S baseline will be developed while carrying out the ESIAs for those sub-projects by the respective IAs.

Burimari Land Port: The River Dharala is located on the east side and adjacent to the proposed land for expansion of land port. A large waterbody (popularly called *dighi* in Bangla) is located at the south side of the proposed land and it serves as a water basin throughout the year as it receives rain runoffs from the surrounding areas. This dighi is considered an artificial aquatic habitat and no birds or fish have been identified which are endangered. However, the project is not expected to significantly impact the waterbody's hydrology, water quality, and habitats characteristics.

A dead canal from Dharala River is connected to this lake at the north and west side of the proposed land. This canal is currently fully silted and therefore no connecting flow between the river and the lake is observed throughout the year. In dry season water flow in river Dharala is minimum. In monsoon the discharge in the river is full, but no flash flood is observed due to rain. Scarce vegetation is observed at the proposed site and around the proposed land site.

Around the proposed land most trees are Bamboo bush and different types of local fruits, Mango Garden, Mehuguni, Akasmuni (Acasia), Jack fruits etc. are found within 1.00 km area. There are some other minor canals and lowlands, but they are fully silted up and are of no ecological or social value. The Forest Department of Bangladesh owns no designated forest area. There are some agricultural land within 1.00 km around the proposed site but no cultivated land.

There is a Private College, High School, Primary School, Kinder Garden School and Madrasha are within 2.00 km around the proposed land. No aesthetic structure or site of cultural importance are within or around the project site or area of influence. Settlers from different regions of the country made their residents around the project site and engaged in different ways of living, such as no small ethnic group/Indigenous people found in and around the project site.

Bhomra Land Port: The river Ichamati lies three kilometres from the AOI, with the majority of its flow falling in India. No threatened species have been found in the area.

Homestead fruits and woody vegetation is observed at around the proposed site. Project area also have some agriculture land. Rest of the area are mainly used by the local settlers. The area neither have culturally significant sites nor any small ethnic group/Indigenous people.

Benapole Land Port: In the Benapole project AOI, a lot of homestead vegetation are seen, e.g., mango, jackfruit, palm tree, Acacia, etc.

The Betna River is located on the north side of the proposed land, within 1 km of the AOI, and it functions as a water basin throughout the year, receiving rain runoff from the surrounding areas. *Pechol Baor* (Oxbow Lake) is located on the project's northern edge. This baor is considered a semi-natural aquatic habitat connects to natural water flow during wet season. However, the primary survey identified no, threatened wetland birds or aquatic animals. The area also has some fish culture ponds. Besides, several small canals and seasonal ditches are found in the area, rest of the area is occupied by crop fields.

There are a higher secondary school, a mosque, a madrasha and primary school within the two kilometers of the proposed sites. Rest of the area occupied by the human settlement. No ethnic group/Indigenous people found around the project site.

Environmental and Social Risk Classification (ESRC)

The ESRC is rated high overall for significant land acquisition and involuntary resettlement at Bhomra and Benapole land port. The environmental risks of the subprojects under BLPA are rated 'substantial' as there are no significant impacts on biodiversity values or ecosystem services of importance and no impact on critical habitats or protected areas.

The E&S risks for the NBR's sub-projects are moderate as no land acquisition is anticipated for both sites and the civil works will be confined to the existing locations in an urban setting. Other sub-components of NBR are essentially composed of TA and has low E&S risks.

Land Acquisition and Involuntary Resettlement

The anticipated land acquisition for BLPA under subcomponent 2a is about 120 acres and involves involuntary resettlement related impacts on both legal landowners, informal occupants, businesses, tenants, homesteads, residential and commercial buildings, particularly in Bhomra and Benapole. Burimari land port requires 23.86 acres out of which only about 3.51 acres (with 16 HHs) will need to be acquired from private owners.

No land acquisition is anticipated for NBR under subcomponent 2b and there are also no informal occupants. Under NBR, the proposed rehabilitation and improvement of existing infrastructure will occur within the building footprint inside the project area with no requirements of land acquisition and physical and economic displacement of the local community.

Potential Key Environmental, Social, Labor, Occupational Health and Safety, Community Health and Safety and Security (E&S) Impacts and Risks

The ACCESS - Bangladesh Phase 1 activities and subprojects covered by this ESMF are expected to have limited E&S environmental risk and impacts. Most of the civil works are rehabilitation and improvement of existing infrastructures by BLPA and NBR or are related to capacity building, system improvements and soft interventions. Therefore, the anticipated E&S impacts and risks during construction are typically associated with civil works such as air, noise, water and soil pollution, wastewater, solid and hazmat waste generation, and labor, occupational health, and safety risks of workers and nearby communities.

During operations, expected E&S impacts and risks will be minor wastewater and solid/hazmat waste management issues related to operation of offices, laboratory of NBR's training academy and land port activities, including but not limited to general domestic wastewaters and solid wastes, e-wastes, laboratory hazardous wastes and spoiled perishable goods discarded by importers/exporters.

No significant impacts are anticipated on air quality nor major concerns are expected in terms of environmental or social impacts other than moderate impacts from existing activities. The labor, occupational health and safety and security issues will also be typical of operation of these types of facilities and are expected to improve once the sub-projects are finalized and ESMP measures are implemented.

Potential environmental and social impacts of the ACCESS – Bangladesh Phase 1 are:

- Pre-Construction Phase/Project Siting
 - Site Specific Land Cover and Land Use Changes
 - Loss of Trees
 - Loss of Habitat
 - Drainage congestion and water logging
 - o Impacts on Vulnerable and disadvantage groups/communities/ individuals
- Construction Phase
 - o Air Pollution
 - o Noise and Vibration Pollution
 - Water Pollution (surface and ground water)
 - Impacts of Land Filling (at construction site)
 - Soil Contamination
 - Drainage congestion and water logging
 - Generation of Solid Waste and Hazardous Waste
 - Occupational Health and Safety
 - o Community Health and Safety including SEA/SH risks
 - Impact on labor, working conditions and labor risks, including risks of child labor and forced labor, human trafficking
 - o Involuntary Resettlement
 - Impact on Cultural Heritage
 - Impact of Labor Unrest
 - Security Management Issues
 - Impacts Related to Stakeholder-Engagement-and-Information-Disclosure
- Operation Phase
 - Loss of Vegetation and Wildlife Biodiversity
 - Generation of Solid Waste and Hazardous Waste
 - Noise Generation
 - Water Pollution and Drainage
 - o Impacts on local livelihoods
 - Increased risk of road accidents
 - Impact of Labor Unrest
 - Sexual Exploitation and Abuse, and Sexual Harassment (SEA/ SH)
 - o Security Management Issues
 - o Impacts on Occupational and Safety
 - Impact on Community Health and Safety

E&S risks and impacts associated to operations are reflected in Table ES-2. E&S impacts and risks that are particularly relevant and important are highlighted with corresponding measures to be detailed in the sub-projects ESIAs/ESMPs. These are related to:

- Management of refrigeration units, hazamat cargo (e.g., fuel, chemical) and potential accidental spills.
- Dealing with labor unions in the Port Facilities;
- Community risks related to increasing containers and heavy commercial import-export traffic;
- Security risks associated with border activities (e.g., human and illegal drugs trafficking, contraband, etc.);
- Occupational and community health risks including SEA/SH; and
- Life and Fire Safety associated with offices, container storage, training facilities, and dormitories.

Under this program, there is scope for enhancement of measures in subprojects such as use of renewable energy in the new buildings, reuse of wastewater, and composting of biodegradable wastes.

Sexual Exploitation and Abuse, and Sexual Harassment (SEA/ SH)

The 'Moderate' SEA/SH risk rating assigned to the project at the PCN stage has changed to 'Substantial'. The assessment was carried based out on using the Bank's SEA/SH risk assessment tool for projects with major civil works and in line with the associated Good Practice Note (GPN), and findings from the ESIA and reflects the combined effect of labor influx in the project sites/areas.

Most of the unskilled and semi-skilled labor are expected to be recruited from the neighboring areas with only the skilled and some semi-skilled labor sourced from outside for BLPA. However, proximity of construction activities to communities and educational institutions as well as substantial involuntary settlement that may bring changes to power dynamics are driving the risk up.

The project sites by NBR are in Chattogram, the second largest city in Bangladesh while the other sites are also located in peri-urban or urban areas. Overall, no significant labor influx is thus anticipated under the NBR project. The sites are all easily accessible and is not expected to face difficulties for monitoring. However, risks from labor influx in multiple project areas along the regional corridors exist.

Human and sex trafficking targeting girls and women is common in the border areas which could exacerbate the program's SEA/SH risks. A Project-specific SEA/SH Action Plan is prepared that includes the relevant risk mitigation and management measures including: (a) incorporating the necessary provisions in the bid documents; (b) Code of Conduct for the project workers (c) SEA/SH compliant GRM with specific protocols for handling grievances on SEA/SH with referral to service providers and, (d) raising awareness on SEA/SH among the beneficiary communities, stakeholders and IAs, and (e) including GBV/SEA/SH experts in BLPA and RHD PIUs and Supervision Consultants team. These provisions will be incorporated in bid documents to ensure compliance by the contractors. Risks for human and sex trafficking targeting girls and women is common in the border areas and may increase with labor influx in multiple project areas long the regional corridor as well as greater connectivity. Such risks that are beyond SEA/SH will be addressed through activities integrated within the project design.

BLPA is currently implementing a retrofitted SEA/SH Action Plan as part of the ongoing BRCP-1. The implementation of this plan underpins the experience of the BLPA to anticipate and manage similar risks in other project environments including the sites proposed under this project. Similarly, RHD is also implementing a standalone SEA/SH Plan as part of its ongoing WeCARE MPA Program.

Further, the project design includes support to institutional capacity building of the IAs on SEA/SH risk management, raising awareness on SEA/SH among the beneficiary communities, stakeholders and IAs and, by setting up GRM responsive to SEA/SH complaints. Finally, skills development activities and cross border trade facilitation have been proposed as part of the project and to build skills and employability of women. Design of such gender action will embed SEA/SH prevention and response activities. Moreover, the SEA/SH action plan will also incorporate mitigation measures to manage risks related to training. may target women with the aim to building their skills for employability and empower them against potential abuse and harassment.

Mitigation Measures to Address Environmental, Social, Labor, Occupational Health and Safety, Community Health and Safety and Security (E&S) Impacts and Risks

The ESMF identifies overall E&S risk and impacts for the project and provides relevant mitigation measures. More specific E&S impacts and risks associated with subprojects will be identified during the preparation of subproject specific ESIA/ESMP. The identified E&S risks and impacts are categorized as pre-construction, construction, commissioning and operational phases along with suggested mitigation measures which will be further assessed and detailed in the site-specific ESIA/ESMP.

Good International Industry Practice (GIIP) will be applied to mitigate all identified E&S impacts and risks associated with each sub-project activity and phase and will be described in their construction (C-ESMP) and operations (O-ESMPs) Environmental, Social, Labor, Occupational Health and Safety, Community Health and Safety and Security Management Plans. A set of standard mitigation measures against the typical E&S impacts and risks expected on this program's subprojects at their different phases are proposed in the Table 5.3 of Chapter 5 and summarized in Table ES-2 below:

Issues/	Potential E&S Impacts	Proposed Mitigation Measures	Responsi	
Activities	•		Implementation	Supervision
Preconstructi Land Acquisiti on/ Requisiti on (if required)	 Encroachment of agricultural land, cultural sites, fish habitat etc. Loss of agricultural production, fish resources; Loss of income and livelihoods; 	 Avoid agricultural land, social/religious establishments, fish habitat during finalization of the alignment of the approach road and location of the bridge; Prior to start construction adequate compensation should be given to the PAPs in-time according to RAP. Adequate compensation should be given for standing crops; Avoid agricultural land, if possible; Create job opportunities for the PAPs. 	PIU E&S consultant, RAP Implementation NGO	PIU/ <u>ACCESS</u>
Road, Office, Training Center, Housing	commercial structures;Loss of income and livelihoods.Dust pollution.	 Create job opportunities for the PAPS. Avoid the housing and commercial structure during the finalization of the alignment and location of the road/bridge; Proper compensation shall be provided to the affected peoples prior to construction. Create job opportunities for the PAPs. Water spraying on the bear surface or dust pollution source; 	Contractors	PIU/ <u>ACCESS</u>
Loss of vegetation/ tree	removal of trees/vegetation's in the project sites; • Loss of permanent or migratory habitats for birds and other species; • Impacts on the local climatic condition.	 Prior to start construction, all vegetation should be removed from the proposed construction sites with the consultation of the local relevant authorities and stakeholders; Avoid disturbance and follow all safety measures during construction vehicle and equipment movement; Proper H&S measures (use of appropriate PPE such as hand gloves, safety shoes and helmet) for the workers should be taken during removal of trees, bushes & crops; To mitigate the ecological impact, tree plantation plan can be considered in the design & accordingly tree plantation will be done in an appropriate location to be determined by the PIU/ACCESS-RTTF1 after consultation with the concerned authority and stakeholders; The engineer shall approve such felling; only when the proponent secures receive a "clearance" for such felling from the PIU/ACCESS-RTTF 1 as applicable; Tree felling, if unavoidable, shall be done only after compensatory plantation of at least five saplings for every tree cut is done; During the tree removal from the bridges and approaches construction sites diameter at best height of the trees is 6 inches, only such trees should be considered by the contractor for compensation and plantation; 	Contractors	PIU/ <u>ACCESS</u>

Table ES-2: Potential E&S Impacts and Risks and Mitigating Measures at Different Phases of the ACCESS (Phase 1)

Issues/	Potential E&S Impacts	Proposed Mitigation Measures	Responsi	-
Activities			Implementation	Supervision
		 Tree plantation at the suitable locations after completion of the construction activities at the 1:5 ratio. 		
Removal of Utilities	 Risks for workers health and safety; During movement of heavy Construction machineries equipment's can damage the utility services if not previously removed; Due to carelessness or incautiousness death from sudden electric shocks may occur. 	 Prior to start of construction, the utility services (electrical cables, telephone line, water supply pipeline, gas supply pipeline and internet line) should be shifted with the consultation of the relevant organizations; Inform the local community before starting removal or demolishing work; Carefully remove the utilities that are connected to any structures; Proper Health and safety measures for the workers should be taken during shifting of these lines to avoid any incidents. 	Contractors	PIU/ <u>ACCESS</u>
Archaeolog ical/ Historical/ Social/ Cultural/ Religious Sites	 Encroachment of Archaeological/ Historical/ Social/ Cultural/ Religious sites Air and dust pollution; Noise level may create uncomfort for the local community; Vibration can effect on social/ cultural/ religious site. 	 Avoid Archaeological/Historical/Social/Cultura I/ Religious sites during the site selection and improvement works; Spraying water on the dry surface to reduce dust pollution; Follow strictly the chance finds procedures Vehicles transporting construction material to be covered; Create noise barrier around the construction sites; Limit the speed of vehicles; Stop the demolition work for short time like prayer time. Realignment of bridge approach road (in case of bridge) if required. 	Contractors	PIU/ <u>ACCESS</u>
Setting up labor camps	 Land encroachment; Solid and liquid waste from the labor camp Potential community health including SEA/SH risks 	 Include E&S/ESMP provisions on labor, GRM, SEA/SH etc. in the bidding documents and C-ESMP/O-ESMP with payment milestones Labor camp will follow GIIP as those described in <u>Worker Accommodations</u>: <u>Process and Standards (IFC/EBRD 2006);</u> Please see: <u>https://www.ifc.org/wps/wcm/connect</u> /topics ext content/ifc external corpo rate_site/sustainability-at- ifc/publications/publications_gpn_work ersaccommodation Avoid productive land and away from the settlement during the selection of land for the setup of labor camp; No solid and liquid waste discharge into the water bodies; Instruct workers to maintain clean environment in the camps. Enforce a Code of Conduct for all workers Raise awareness among the communities on STDs, SEA/SH and the project GRM 	Contractors	PIU/ <u>ACCESS</u>
Construction	Phase		l	I
Air Pollution	 Construction vehicular traffic Air quality can be affected by 		Contractors	PIU/ <u>ACCESS</u>

Issues/	Potential E&S Impacts	Proposed Mitigation Measures	Responsibility	
Activities			Implementation	Supervision
Activities	 vehicle exhaust emissions and combustion of fuels Construction equipment: Air quality can be adversely affected by emissions from construction machineries and combustion of fuels; Construction activities: Dust generation from earth excavation, earth & sand stockpiles during dry period. 	 Maintain vehicles and construction equipment in good working condition including regular servicing; Operate the vehicles in a fuel-efficient manner; Impose speed limits at 30 km/hour on vehicle movement at the worksite to reduce dust emissions; Control the movement of construction traffic in the access road; Focus special attention on containing the emissions from generators; Construction equipment causing excess pollution (e.g., visible smoke) will be banned from construction sites immediately prior to usage; Water spray to the dry earth/material stockpiles, access roads and bare soils as and when required to minimize the potential for environmental nuisance due to dust; Increase the watering frequency during periods of high risk (e.g., high winds); Stored materials such as: excavated earth, dredged soil, gravel and sand shall be covered and confined to avoid their wind drifted; Restore disturbed areas as soon as possible by vegetation; Establish adequate locations for storage, mixing and loading of construction materials, in a way that dust dispersion is prevented because of such operations; The contractor should carry out the Air quality monitoring following the National Air Quality Standard (Schedule-2: Standards for Air 		Supervision
Noise Pollution	 Construction vehicular traffic: Vibration and Noise quality will be deteriorated due to vehicular traffic. Construction equipment: Noise and vibration will have an impact on adjacent surrounding residents. Construction activity: Noise will have an impact on adjacent residents. 	 in 2005). Strict measures for noise pollution control need to be undertaken during construction activities; Create noise barrier and consider the minimum noise levels at sensitive receptor sites (e.g. dense residential area, schools, mosques, health centers etc.); Stone breaking machine should be confined within a temporary shed so that noise pollution could be kept minimum; Protection devices (ear plugs or ear muffs) shall be provided to the workers operating in the vicinity of high noise generating machines during construction; Construction equipment and vehicles shall be fitted with silencers and maintained properly; 	Contractors	PIU/ <u>ACCESS</u>

Issues/	Potential E&S Impacts	Proposed Mitigation Measures	Responsi	
Activities			Implementation	Supervision
		 Instruction to the drivers to avoid unnecessary horn; The contractor should carry out the Noise level monitoring following the National Noise Quality Standard (Schedule-4: Standards for Sound, ECR, 1997 and Noise Pollution (control) rules 2006). The contractor should carry out 		
Ground		vibration monitoring. – The contractor will make	Contractors	PIU/ <u>ACCESS</u>
Water Pollution	 Contamination of groundwater due to Pollution lack of septic tanks or mobile toilets; Accidental spillage of hazardous liquid from the construction camps. 	 arrangement for water required for construction in such a way that the water availability and supply to nearby communities remain unaffected; Handling and storage of the potential contaminants has to be organized under strict condition to avoid water pollution during construction; Handling of hazardous liquid should be done carefully by the designated experienced person; The experienced workers should do handling and storage of the potential contaminants. The experienced person should do proper monitoring; 		-MPA
		 The contractor should conduct the Ground water quality monitoring following the National Water Quality Standard (Schedule-3: Standards for Water, ECR, 1997). 		
Surface Water Pollution	 Construction & general wastes from the construction sites; Oil spill from the construction vehicles and construction camp can effect on fishes and aquatic wildlife (such as snakes, frogs etc.) 	 Contractor should prepare waste and Wastewater Management Plan and follow it properly during the construction period; Any wastes should not be throwing into the river/khal/canal other than disposing to the designated waste dumping area; Store the oil and petroleum product in a separate location cover by a concrete structure; Handling of hazardous liquid should be done carefully by the designated experienced person; 	Contractors	PIU/ <u>ACCESS</u>
		 Monitor the surface water by testing in designated laboratory should be done by the Contractor following the National Water Quality Standard (Schedule-3: Standards for Water, ECR, 1997). 		
Land/ Soil Pollution	 Decrease the production capacity of agricultural land; Land or soil erosion from water or wind; Sediment pollution and increase the turbidity; Reduction the microorganism. 	 Avoid the productive land, agricultural land, archaeological sites, protected area, forest area, natural habitat etc.; The contractor should ensure land/soil quality to fill the abutment area and approach road; Soil from fallow land should be used in earthwork in approach road; 	Contractors	PIU/ <u>ACCESS</u>

Issues/	Potential E&C Impacts	Proposed Mitigation Measures	Responsibility		
Activities	Potential E&S Impacts	Proposed Mitigation Measures	Implementation	Supervision	
Waste	 Improper storage and 	 Re-vegetation the exposed area as early as possible to reduce the soil erosion; Create barrier for reducing the sedimentation into the water bodies; The contractor should carry out the Land or soil quality test. The contractor will minimize the 	Contractors	PIU/ <u>ACCESS</u>	
(Solid, Liquid and Hazardous) Pollution Organic waste: remaining foods, leaves, papers, straw, fruit cover etc. Inorganic waste: Polythene, Glasses, Synthetic paper, plastic etc. Hazardous waste: Paint, fuel, chemicals, oil, petroleum products, bitumen etc.	 handling of construction & general liquid waste such as fuels, lubricants, chemicals and hazardous liquid onsite, and potential spills from these liquid materials may harm the environment and health of construction workers. Improper storage and handling of construction & general solid wastes. Improper storage and handling 	 generation of sediment, oil and grease, excess nutrients, organic matter, litter, debris and any form of waste (particularly petroleum and chemical wastes); Any wastes should not be throwing into the river/khal/canal other than dump into the designated waste dumping area; Handling of hazardous liquid should be done carefully by the designated experienced person; Organic waste should be managed by composting method. A concrete chamber with 3 rooms is needed to be provided. Organic waste should be dumped in one room, and inorganic waste should be dumped in another room. When the room will be filled then covered by earth. Then dump to the third room. After 6 month organic waste will be converted into fertilizer and will be used by the farmers; Inorganic waste should be given to the authorized vendor for free of cost for recycling; Accidental spillage of hazardous waste should be managed by spreading wood powder on the surface of the oil and this powder mixed with oil must store in a designated concrete room; Make sure all containers, drums and tanks that are used for storage are in good condition; Take all precautionary measures when handling and storing fuels and lubricants, avoiding environmental pollution; Wastewater monitoring should be carried out by the contractor, following the national standard (Schedule-10: Standard for waste 			
Hydrologic al Regime	 Drainage congestion and flood at the site; Erosion and siltation at the site. 	 from Industrial units or Projects waste). A detailed hydrological and morphological study of the site (in case of bridge or other water related structures) should be conducted; Proper design and construction accordingly to accommodate design 	Contractors	PIU/ <u>ACCESS</u>	

Issues/	Potential E&S Impacts	Proposed Mitigation Measures	Responsi	
Activities	· • • • • • • • • • • • • • • • • • • •		Implementation	Supervision
		 Provision of sufficient sizes of drains to take design flows; Wastes should not be disposed near any water body. All waste depending 		
		on its characteristics, should be disposed of in a controlled manner.		
Sand Extraction/ River dredging/C anal Re- excavation	 Impact on river ecology Changes in the river morphology including erosion of banks and loss of agricultural land, etc. 	 Material sourcing will be thoroughly assessed in the project ESIA. Contractors will be prohibited from opening new areas in local Rivers for extracting and/or sourcing sands, especially areas in local rivers that remain in relatively good natural conditions and areas that support fish of conservation importance. Community adjoining local rivers will be mobilized in the monitoring of 	Contractors	PIU/ <u>ACCESS</u>
		contractors.		
Drainage Congestion	 Construction of diversion road on the river/ Khal/canal create drainage congestion; Stockpiling of construction materials in the river/khal/canal also create drainage congestion. 	 Pier of the existing bridge structures and other construction waste should be clearly removed from the construction site during dismantling of existing structure; Construct diversion road on the river/khal/canal by keeping provision of open space so that water flow cannot hamper by the construction activities; Immediately remove all the construction debris from the construction site as well as from the water bodies in a planned way; Duration of stockpiling should be minimized as much as possible; Avoid the encroachment of the water bodies; Protect water bodies from sediment loads by silt screen or bubble curtains or other barrier; Construction workers shall be instructed to protect water resources; 	Contractors	PIU/ <u>ACCESS</u>
Road Traffic and Accidents	 Increased traffic use of narrow access road by construction vehicle will affect the movement of normal road traffics and the safety of the road users specially the students 	 The contractor should prepare proper Traffic Management Plan (TMP) during starting of construction & follow it strictly; In this TMP, the road safety measures such as speed breakers, warning signs/lights, road safety signs, flagman etc. should be included to ensure uninterrupted traffic; Movement specially at nearby the educational (Schools, colleges, Madrasha etc.), community infrastructure (mosques, graveyards, Prayer Ground etc.) and health complex; 	Contractors	PIU/ <u>ACCESS</u>

Issues/	Potential E&S Impacts	Proposed Mitigation Measures	Responsibility	
Activities			Implementation Supervision	
		 In addition, BRTA traffic rules and regulations should be strictly followed; Divert traffic to follow alternative routes to avoid traffic jams; All construction drivers will undergo Defensive Driving training and talking with mobile phones during driving will be forbidden. 		
Landscape and Aesthetics	 Excavation of borrow pits, stock piling of construction materials, placing of construction vehicles; Presence of construction camps, equipment and their activities; Movement of construction vehicles on the existing road network and temporary haul roads; Closure of existing bridges by construction of diversion road. 	 Parking of construction vehicles and stockpiling of construction materials/excavated earth should be done in systematic way to avoid the damaging of aesthetics of the site; Duration of stockpiling should be minimized as much as possible; Vegetation plantation after completion of the construction work; Completely remove the construction camp facilities, equipment's and their activities; Limit the speed of the vehicles and cover the vehicles during the movement or transportation of materials on the existing road network and temporary haul road; Plantation of trees at the construction site after completion of the construction of the construction of the construction activities 	Contractors PIU/ <u>ACCESS</u>	
Occupation al Health and Safety	 Campsites for construction workers and Safety are the important locations that have significant impacts such as health and safety hazards on local resources and infrastructure of nearby communities. 	 Construction workers camp shall be located at least 500 m away from the nearest habitation and follow GIIP such as those described on <u>Worker</u> <u>Accommodations: Process and</u> <u>Standards (IFC/EBRD 2006)</u>;: Please find: <u>https://www.ifc.org/wps/wcm/conn</u> <u>ect/topics ext content/ifc external</u> <u>corporate site/sustainability-at-</u> <u>ifc/publications/publications gpn w</u> <u>orkers accommodation</u> 	Contractors PIU/ <u>ACCESS</u>	
	 Lack of proper infrastructure facilities, such as housing, water supply and sanitation facilities will increase pressure on the local services and generate substandard living standards and health hazards 	 Adequate housing for all workers should be provided avoiding over crowing; Safe and reliable water supply; Hygienic sanitary facilities and sewerage system. 	Contractors PIU/ <u>ACCESS</u>	
	 Management of wastes is crucial to minimize impacts on the environment. 	 Ensure proper collection and disposal of solid wastes within the construction camps; Insist waste separation by source; organic wastes in one container and inorganic wastes in another container at sources; Dispose organic wastes in a designated safe place on daily basis; The organic wastes should be always covered with a thin layer of sand so 	Contractors PIU/ <u>ACCESS</u>	

Issues/	Potential E&S Impacts	Proposed Mitigation Measures	Responsi	
Activities			Implementation	Supervision
		that flies, mosquitoes, dogs, cats, rats, etc. are not attracted;		
		– Locate the garbage pit/waste		
		disposal site minimum 500m away		
		from the resident area so that people		
		are not disturbed with the odor likely		
		to be produced from anaerobic		
		decomposition of wastes at the		
		waste dumping places.		
	 Risks of diseases to be 	 Provide adequate health care and 	Contractors	PIU/ <u>ACCESS</u>
	transmitted including malaria,	sanitation facilities within the		
	exacerbated by inadequate	construction sites;		
	health and safety practices.	 Train all construction workers in basic 		
		sanitation and health care issues and		
	• Risk of work crews spreading	safety matters and on the specific hazards of their work;		
	sexually transmitted	 Provide HIV awareness programming, 		
	infections and HIV/ AIDS.	including STI (sexually transmitted		
		infections) and HIV information,		
		education and communication for all		
		workers on regular basis;		
		workers on regular sasis,		
		 Covid-19 protocols will be adopted by 		
		contractors and all IAs		
		- Regular mesquite repellant enroving		
		 Regular mosquito repellant spraying during monsoon periods. 		
	Health and safety risks to the	 Develop detailed OHS Management 	Contractors	PIU/ACCESS
	construction workers and	Plan for each site which shall include,	001111000010	
	site visitors leading to severe	but not be limited to:		
	injuries and deaths.	 Task-specific risks assessments; 		
		 Standard Operating Procedures (SOPs) 		
		associated with each task which will		
		include capacity / skill requirements as		
		well as required Personal Protection		
		Equipment associated with the task;		
		- Daily 10-minute safety talks to every		
		working crew for awareness and		
		refreshing of the OHS risks associated with the tasks to be performed as well		
		as procedures / chain of command in		
		case of incidents or accidents;		
		– Key Performance Indicators (KPI)		
		tracking man-hours without incidents		
		and an objective of zero tolerance /		
		zero fatalities;		
		- Periodic Safety Audit / Inspections;		
		and		
		 Permanent capacity building for workers. 		
		 Provide the workers a safe and 		
		healthy work environment;		
		 Provide appropriate PPE for workers, 		
		such as safety boots, helmets, masks,		
		gloves, protective clothing, goggles,		
		full-face eye shields and ear		
		protection;		
		 Maintain the PPE properly by cleaning 		
		dirty ones and replacing them with		
		the damaged ones;		

Issues/	Dotontial FOC June ata		Responsibility		
Activities	Potential E&S Impacts	Proposed Mitigation Measures	Implementation	Supervision	
		 Appoint an environment, health and safety manager to look after the health and safety of the workers; 			
	 Lack of first aid facilities and 	 Inform the local authorities responsible for health, religious and security before commencement of civil works and establishment of construction camps so as to maintain effective surveillance over public health, social and security matters. Prepare and enforce a Life and Fire Safety protocols consistent with GIIP as part of the C-ESMP. Provide health care facilities and first 	Contractors	PIU/ <u>ACCESS</u>	
	health care facilities in the immediate vicinity will aggravate the health conditions of the victim.	 aid facilities are readily available; Document and report occupational accidents, diseases, and incidents and actions taken; Identify potential hazards to workers, particularly those that may be life threatening and provide necessary 			
		 preventive and protective measures; Provide awareness to the construction drivers to strictly follow the driving rules; Provide adequate lighting in the construction area and along the roads in the construction site. 	C. A. Market		
Community Health and Safety	 Accidents on the approach road and construction site; Noise and dust pollution; Communicable diseases can spread among the local community. Risk of SEA/SH 	 Include the related E&S provisions in the C-ESMP/O-ESMP with payment milestones; Prior to start the construction activities contractor will inform the local community; Instruct the drivers and limit the speed of the vehicles; Regular health checkup of the workers and awareness training about the communicable diseases; Proper lighting at the project site during the night time; Avoid unnecessary noise pollution; Spraying water in the dry surface to reduce the dust pollution Provide proper access control to the project site and unauthorized entry to the project site will be controlled by deploying security personnel. Enforce a Code of Conduct for all the workers Set up and run a SEA/SH compliant GRM 	Contractors	PIU/ <u>ACCESS</u>	
Operation Ph	ase	 Raise awareness among the workers, communities and stakeholders on SEA/SH, human trafficking and the project GRM 			

Issues/	Potential E&S Impacts	Proposed Mitigation Measures	Responsi	-
Activities	-		Implementation	Supervision
Air Pollution	 Dust emission from the increasing number of vehicles in the site area; Vehicular emission from burning fuels. 	 Establish the speed breaker to limit the speed of the vehicle near the site; Strictly follow the BRTA rules and regulations; Increase number of plantations by adding new species of trees on the appropriate locations after consultation with the concern authority. 	BLPA / NBR	Relevant Ministries with the assistance of DoE
Surface Water Pollution	 Remaining construction materials may be washed by the rainfall into the water sources and lead to sedimentation and increase turbidity; Hazardous materials spilled by accidents; Soil erosion during rainy season can contaminate nearby surface water. 	 Remaining construction materials will be completely removed from the proposed project site after completing of the construction activities; Cover the bare surface by plantation of trees/vegetation to reduce the surface soil erosion; Speed control measures close to the site to reduce the occurrence of accidents; Bank protection work can be done at the site; Avoid rainy season for continuing any development activities. Permanent maintenance and cleanup of drainage works, specially prior to monsoon to remove potential road trash and other pollutants that could be washed down with heavy rains or 	BLPA / NBR	Relevant Ministries with the assistance of DoE
Ground Water Pollution	 Accidental spillage of hazardous chemicals and materials. 	 cause clogging. EPR Plan, including contingency plans in case of accident spills. Well defined area within Ports for isolation of leaky cargo, including a SOP for containment compliant with GIIP. Speed control measures close to the site to reduce the occurrence of accidents; Inform to the concern authority to take necessary action to reduce the contamination of groundwater. 	BLPA / NBR	Relevant Ministries with the assistance of DoE
Hydrology and Flood pattern	 Increase flood/ water logging/ drainage condition; Encourage for erosion and siltation. 	 From planning stage and site selection local hydrology and flooding level will be considered which will needs to be followed at the operation stage; Vertical navigation clearance should be kept in design and planning at the operation stage; A separate and details hydromorphological study should be conducted before starting construction activities; Site should be clean properly after completion of the construction activities so that the natural drainage system may not hampered. 	BLPA/ NBR	Relevant Ministries with the assistance of DoE
Noise Pollution	 Faulty engine and hydraulic horn may increase the noise level. 	 Ensure a designated area for traffic waiting to clear customs, with adequate noise abatement to avoid nuances to potential nearby receptors. 	BLPA / NBR	Relevant Ministries with the

Issues/	Potential E&S Impacts	Proposed Mitigation Measures	Responsibility	
Activities			Implementation	Supervision
		 Noise will be periodically monitored through the facilities' perimeter and at sensitive receptors. Necessary instruction for the drivers; Establishment of signboard near the sensitive receptors like mosques, schools, temple, bazar etc. 		assistance of DoE
Flora and Fauna	 Dust will hinder vegetation growth; Increase number of death of wildlife and collision with the vehicles; Avifauna will be affected by the movement of vehicles; Fish and other aquatic animals will be affected. 	 Re-plantation of various suitable local trees can be done on the slopes of the roads or the suitable locations around the project site; Establish monitoring system to avoid road kills of animals from traffic at the nearby port connecting roads; movement in the port areas No disturbance for aquatic animal and keeps provision for the fish and other aquatic animals movement; Diversion road should be removed properly as soon as possible; Construction workers shall be instructed to protect natural resources, flora and fauna, including wild animals; Natural river/khal/canal will be reinstated after completion of construction works; Fingerling (fish) can be released to the river/khal/canal near the waterbodies/rivers/canals to the sites to boost up the fish resources. 	BLPA / NBR	Relevant Ministries with the assistance of DoE
Landscape and Aesthetics	 Land use of the proposed project area will be changed; Improper removal of construction camp facilities and other construction waste will affect landscape and aesthetics. 	 Tree/vegetation plantation at the suitable site; Proper removal of construction camp facilities and construction wastes from the site after completion of the works; The contractor will properly manage excavated borrow pit area, it will be preferred to use dredging materials after quality testing, so that it doesn't left off blank at the operation stage. 	BLPA / NBR	Relevant Ministries with the assistance of DoE
Manageme nt of refrigeratio n units, hazardous materials and cargo	 Lack of related safety and security protocols and skilled personnel 	 Ensure strict protocols with appropriate equipment Place the hazardous materials and cargo in a contained place away from the normal materials/cargos and ensure that the place is designed with appropriate civil and structural engineering 	BLPA / NBR	Relevant Ministries with the assistance of DoE
Labor unions and labor rights	 Lack of proper enforcement of the government's labor rights/rules 	 Labor Management Procedures to be enforced guaranteeing freedom of association and collective bargain, no discrimination and compliance with the relevant ILO Conventions including honoring the <u>Fundamental</u> <u>Principles and Rights at Work</u> 	BLPA / NBR	Relevant Ministries with the assistance of DoE
Community health and safety	Accidents on the approach road and construction site Noise and dust pollution	 Enforce and traffic management plan and instruct the drivers and limit the speed of the vehicles; Regular health checkup of the 	BLPA /NBR	Relevant Ministries with the

Issues/	Potential E&S Impacts	Proposed Mitigation Measures	Responsi	
Activities	Communicable diseases can spread among the local community Risk of SEA/SH Risk of human trafficking	 Proper lighting at the project site during the night time; Avoid unnecessary noise pollution; Spraying water in the dry surface to reduce the dust pollution Provide proper access control to the project site and unauthorized entry to the project site will be controlled by deploying security personnel. Enforce a Code of Conduct for all the workers including the security personnel and set up and run a SEA/SH compliant GRM Raise awareness among the workers, 	Implementation	Supervision
Occupation al Health and Safety	 Lack of proper infrastructure facilities, such as housing, water supply and sanitation facilities will increase pressure on the local services and generate substandard living standards and health hazards 	 communities and stakeholders on SEA/SH, human trafficking and the project GRM Adequate housing for all workers should be provided avoiding over crowing; Safe and reliable water supply; Hygienic sanitary facilities and sewerage system. 	BLPA /NBR	Relevant Ministries
	 Management of wastes is crucial to minimize impacts on the environment. 	 Ensure proper collection and disposal of solid wastes within premises Insist waste separation by source; organic wastes in one container and inorganic wastes in another container at sources; Dispose organic wastes in a designated safe place on daily basis; The organic wastes should be always covered with a thin layer of sand so that flies, mosquitoes, dogs, cats, rats, etc. are not attracted; 	BLPA /NBR	Relevant ministries
		 Locate the garbage pit/waste disposal site minimum 500m away from the resident area so that people are not disturbed with the odor likely to be produced from anaerobic decomposition of wastes at the waste dumping places. 		
	 Risks of diseases to be transmitted including malaria, exacerbated by inadequate health and safety practices. Risk of work crews spreading sexually transmitted infections and HIV/ AIDS. 	 Provide adequate health care and sanitation facilities within the construction sites; Train all construction workers in basic sanitation and health care issues and safety matters and on the specific hazards of their work; Provide HIV awareness programming, including STI (sexually transmitted infections) and HIV information, education and communication for all workers on regular basis; Covid-19 protocols will be adopted by 	BLPA /NBR	Relevant Ministries

Issues/	Potential E&S Impacts	Proposed Mitigation Measures	Responsibility	
Activities	Potential Eds impacts		Implementation	Supervision
	 Health and safety risks to the construction workers and site visitors leading to severe injuries and deaths. 	 Regular mosquito repellant spraying during monsoon periods. Develop detailed OHS Management Plan for each site which shall include, but not be limited to: Task-specific risks assessments; Standard Operating Procedures (SOPs) associated with each task which will include capacity / skill requirements as well as required Personal Protection Equipment associated with the task; Daily 10 minute safety talks to every working crew for awareness and refreshing of the OHS risks associated with the tasks to be performed as well as procedures / chain of command in case of incidents or accidents; Key Performance Indicators (KPI) tracking man-hours without incidents and an objective os zero tolerance / zero fatalities; Periodic Safety Audit / Inspections; and Permanent capacity building for workers. Provide the workers a safe and healthy work environment; Provide appropriate PPE for workers, such as safety boots, helmets, masks, gloves, protective clothing, goggles, full-face eye shields and ear protection; Maintain the PPE properly by cleaning dirty ones and replacing them with the damaged ones; Appoint an environment, health and safety manager to look after the 	BLPA /NBR	Relevant ministries
		health and safety of the workers;Prepare and enforce a Life and Fire		
	 Lack of first aid facilities and health care facilities in the immediate vicinity will aggravate the health conditions of the victim. 	 Safety protocols consistent with GIIP Provide health care facilities and first aid facilities are readily available; Document and report occupational accidents, diseases, and incidents and actions taken; Identify potential hazards to workers, particularly those that may be life threatening and provide necessary preventive and protective measures; Provide awareness to the drivers to strictly follow the driving rules; Provide adequate lighting in the premises and along the roads in the 	BLPA /NBR	Relevant Ministries

Environmental Codes of Practice (ECoPs)

The environmental codes of practice (ECoPs) are generic, non-site-specific guidelines. The ECoPs consist of environmental and social management guidelines and practices to be followed by the contractors/ implementation organizations for sustainable management of all environmental and social issues. The

contractor will be required to follow them and use them to prepare site-specific management plans. Details of the ECoPs listed in Annex H.

E&S Management of the CERC

A separate ES Assessment will be done, if CERC is triggered. Disbursements under the CERC will be contingent upon the fulfillment of the following conditions: (1) the GoB has determined that an eligible crisis or emergency has occurred and the Bank has agreed and notified the GoB; (2) the Ministry of Finance has prepared and adopted the Contingent Emergency Response Implementation Plan that is agreed with the Bank; and (3) BLPA, NBR, and RHD have prepared, adopted, and disclosed safeguards instruments required as per Bank guidelines for all activities from the Contingent Emergency Response Implementation Plan for eligible financing under the CERC. The CERC will support the activities of the IAs in environmental and social due diligence and management of environmental and social risks and issues associated with the design and implementation of the activities to be financed under the main project and the CERC activations for the IAs to address in case of emergency. The project ESMF provides guidance for environmental and social assessment of constituent activities including construction of infrastructure works and includes templates for preparation and implementation of relevant Environmental and Social Management Plan (ESMP), Small Ethnic Community Development Plan (SECDP) and Resettlement Plan (RP), where necessary. A detail negative list has been presented in Annex K.

Stakeholders Engagement and Consultations

A detailed Stakeholder Engagement Plan (SEP) is prepared by the appraisal and will be followed throughout the project life cycle. The SEP identifies the "project affected parties" (PAP), "other interested parties" (OIP) and the "vulnerable and disadvantaged groups" (V&DG) specific to all 3 IAs (BLPA, NBR, and RHD) of the project and includes the relevant provisions to engage all the stakeholders from the inception to the project to all through the project cycle, till completion and post-construction/operational phase.

The consolidated SEP will be considered as a living document and will be revised as necessary if the changing project context requires clearance from the Bank. Finally, the SEPs elaborate a project specific GRM for all the four IAs.

Both in person and virtual consultations were carried out to develop this ESMF, the latter considering the ongoing COVID-19 situation in Bangladesh.

Major issues identified during the publica consultations are: (i) Proof of title ownership of land

Immediate special assistance for the vulnerably poor owners/occupants of affected structures/ shop owners/floating business owners; (ii) Employees of business enterprises; (iii) Adequate and timely payment of compensation and resettlement benefit; (iv) Non-availability of commercial spaces for business within adjacent areas; (v) Alternative road and expansion of existing road; (vi) No medical facility except a few quacks; and (vii) Proper identification for migrant labor and restriction to wandering around. Detail of the issues and corresponding recommendations have been discussed in the SEP.

Grievance Redress Mechanism

All three implementing agencies (IAs); NBR, RHD, and BLPA will adopt and implement the GRMs outlined in the SEP (project level GRM), LMP (worker GRM) and RPF/RAPs (resettlement related grievances) to redress the project-specific grievances that may rise in the project cycle. The GRM will be two (2) tiers; site level, and PIU level with a separate Grievance Redress Committee (GRC) at each level. A decision agreed with the aggrieved person(s) at any level of hearing will be binding upon IAs. An aggrieved person also could seek remedies under a national legal forum if not satisfied with the outcome of the project level GRM. Members of the GRCs will include women and PAPs at the site level. Training will be provided for the staff who will work on managing the grievances. The GRMs will also deal with labor and SEA/SH related grievances by the support of specialists hired by IAs. Any SEA/SH related complaints will be handled following a survivor-centric approach with confidentiality in line with the World Bank guidelines provided in the WB good practice note on SEA/SH.

If the GRM receives a SEA/SH case related to the project, it will be recorded, and the complainant will be referred to the relevant assistance, if needed, for referral to any other service providers. Information on the GRM will be widely disseminated among the PAPs and wider stakeholders including at site levels. The GRM will be accessible to all, and all grievances will be resolved within a settled period not exceeding 15 calendar days. All proceeding of grievance resolution will be duly recorded and reported to the stakeholders and the Bank by each IA.

Information Disclosure

All E&S related documents and information of the program and sub-projects will be disclosed on the websites of the IAs and World Bank external website in English along with Bangla translation of the executive summaries. In addition, hard copies will be made available at project office throughout the project life cycle. Following are the E&S instruments that are being developed and will be disclosed before appraisal:

- Environmental and Social Commitment Plan (ESCP);
- Stakeholder Engagement Plan (SEP) with a Grievance Redress Mechanism (GRM);
- Labor Management Procedures (LMP [with labor specific GRM]);
- Resettlement Policy Framework (RPF); and
- ESIAs of the Burimari Land Port
- Environmental and Social Management Framework (ESMF).

Information disclosure procedures are mandated to provide citizen centric information as well as all documentation necessary for addressing any queries. Disclosure of information will enhance governance and accountability specifically with respect to strengthening of monitoring indicators to help the World Bank monitor compliance with the agreements and assess impact on outcomes.

Borrower's Institutional Capacity Assessment

Implementing agencies (IAs), Bangladesh Land Port Authority (BLPA) and National Board of Revenue (NBR) are currently implementing the Bank-funded Bangladesh Regional Connectivity Project (BRCP), using the Bank's safeguards policies (OP/BPs) as guiding frameworks. All these IAs, thus, have experience in implementing Bank-funded projects and are familiar with the Bank's environment and social safeguards policies and have adequate institutional knowledge of institutional E&S risk management.

However, the proposed project will be the first under ESF for these three IAs¹, suggesting the need for upfront technical support to the project teams towards adequate assessment and management of environmental and social impacts of the program. All IAs have Project Implementation Units (PIUs) with dedicated E&S specialist by BLPA. However, in general, all the IAs will require further institutional E&S risk management capacity building given the expanded scope of E&S management under ESF.

Further, given the duration of the Program, potentially spanning over 10-12 years, scope of setting up an institutional E&S Risk Management Unit will be explored at BLPA in Bangladesh. For subprojects that involve resettlement of people or displacement of their livelihoods, an employee with expertise and adequate rank will be assigned responsibility for coordination of the RAP and ESF implementation, and best efforts will be used to seek support from qualified NGOs on the implementation of the resettlement plan and income restoration activities.

In order to strengthen the existing institutional capacity of BLPA and NBR for E&S impact and risk management, the program will develop and implement relevant E&S systems and measures. Each of the Project Implementing Units (PIU) will include a Social, Environmental and Communication Cell

¹ Only RHD – not covered under this ESMF – is currently implementing the Bank-funded WECARE MPA program under ESF.

headed by a Deputy Director which will be staffed by qualified specialists (consultants). The PIUs/IAs will also engage project supervision consultants (PSC) to supervise the contractors including their execution of construction-related ESMPs and ECoPs. The E&S Specialist within the E&S Cell will assist the PIUs/IAs on issues related to E&S management, including overseeing the PSC and contractors with respect to environmental and social risks, orientating contractors and field staff to C-ESMP and O-ESMP requirements, reviewing PSC monthly monitoring reports, and compiling required monitoring reports on ESMP compliance for the Project Director and the World Bank throughout the implementation period.

Capacity Building Plan of the IAs

Capacity building for effective implementation of the ESSs requirements is a key element of the ESIA/ESMP and will need to be carried out at all tiers of the project, including IAs (NBR, BLPA), Project Management Consultant (PMC), and contractors. PMC will take the lead in implementing the capacity building plan at the construction site, though the contractors will also be responsible for conducting training for their own staff and workers.

The various aspects that are covered under the capacity building will include general E&S awareness, key environmental and social sensitivities of the area, key E&S impacts and risks of the program and sub-projects, and ESMPs requirements. All staff in the PIUs, including the contractors, will receive training and capacity support from the PMC specialists to ensure learning and development and smooth and effective implementation of the C-ESMP, O-ESMP and any RAP.

Training shall be imparted periodically to IAs (NBR, BLPA) officials and Staff on Environmental and Social risk management related issues, with further support from the Bank as relevant. This includes an introduction to the Bank's ESF along with related environmental, social, labor, occupational health and safety, community health and safety and security management aspects (e.g., OHS, Road Safety Management, GRM, Hazardous Waste Management, Stakeholder Engagement, Gender and SEA/SH, Security Management, L&FS, Traffic Management, Land Acquisition and Involuntary Resettlement, among others). As relevant/required, the IAs/PIUs will also engage third-party resources for capacity building as relevant/required.

ESMP Implementation Cost

Cost estimates will need to be prepared for all the mitigation and monitoring measures to be proposed in subproject specific ESIAs in accordance with the ESMF. The cost estimates for some of the mitigation measures identified in the C-ESMPs will be part of the civil works contract. Some of the suggested activities from ESIA will be implemented by hiring NGO/consulting firm for some specific IAs. Land Acquisition and Resettlement / Livelihood Restoration costs are excluded and the budget will come from client's own resources.

The following budget is the sum of the cost that would be incurred for E&S personnel of the PIUs, E&S training and capacity building (from Chapter 8), ESMP implementation, E&S monitoring, Communications (materials and campaign), OHS Materials (e.g., PEP, Mask/ Disinfectant Spray/ Handwash etc.), etc.

The Development Project Proposal (DPP)/Technical Assistance Project Proposal (TAPP) of BLPA/NBR for the proposed program should reflect the ESMP activities with budget for successful environmental and social management of the program. Total US\$ 2.2 million is estimated for implementation of ESMF which should be embedded in the proposed total project budget from IDA.

<u>NBR</u>

SI	Expert's Position
1	Environmental/OHS Expert (01)
2	Social Development, Gender and SE Expert (01)

<u>BLPA</u>

SI	Expert's Position
1	OHS and Labor Management Expert (01)
2	Land Acquisition and Resettlement Expert (01)
3	Environmental Expert
4	Gender and SEA/SH Expert
5	Social Development and Stakeholder Engagement Expert

Training/ Seminar

Cominer Tenie/	Budget (BDT)		
Seminar Topic/ Training Module	BLPA [3 Ports]	NBR	Time Frame
Introduction to World Bank ESF	1,500,000	500,000	Year 1
Labor and working conditions and OHS	1,500,000	500,000	Year 1
Community health and safety	1,500,000	500,000	Year 1
Grievance Redress Mechanism	1,500,000	500,000	Year 1
Stakeholder Engagement	1,500,000	500,000	Year 1
Gender, SEA/SH and Human Trafficking	1,500,000	500,000	Year 1
Review of RPF and RAP	900,000	0	Year 2
ESMP compliance monitoring	600,000	100,000	Annually
RAP compliance monitoring	600,000	0	Annually
OCHS and Labor Management audit	600,000	100,000	Annually
Contract and Consultant Management Module	600,000	100,000	Year 1
Safe Chemical and Laboratory Management	1,000,000	500,000	Year 1
Advanced Laboratory Techniques and Instruments Handling	2,000,000	500,000	Year 1
Training on OESMP	1,500,000	400,000	Year 1
Training on CESMP	2,000,000	500,000	Year 1
TOTAL (BDT)	18,800,000	52,00,000	26,100,000
TOTAL (USD)	219,223	61,176	307,059
	Budget		Time Frame
Other Items	BLPA	NBR	
Travel	600,000	100,000	Periodically
E&S Monitoring and Reporting	600,000	100,000	Periodically
ESIA Studies (lumpsum)	15,000,000	5,000,000	Year 1
Communications (materials and campaign)	1,500,000	500,000	Bi-annually
OHS Materials (e.g., Mask/ Disinfectant Spray/ Handwash etc.)	1,500,000	500,000	Annually
TOTAL (BDT)	19,200,000	6,200,000	26,400,000
TOTAL (USD)	225,882	72,941	298,823

(1 USD= 85 BDT)

Total cost of training and other E&S related expenditure is BDT 25,400,000 (USD 298,823).

Total estimated budget for E&S management of the ACCESS is BDT 187,500,000 (USD 2.2 million).

Conclusion

The activities that concern this ESMF are limited to extension or upgrading of infrastructure facilities of the existing institutes/campuses of the IAs. The activities will be carried out on the current E&S footprints and hence, are essentially located on human interference areas that are already subjected to the foreseen E&S impacts and risks. Most concerning impacts and risks relate to social aspects are resettlement and economic displacement, potential labor conflicts due to operating with a heavily unionized workforce, and security issues related to port operations in international borders. All other potential environmental, social, labor, occupational health and safety, impacts and risks are limited and incremental to existing ones and can be managed by applying standard GIIP and the relevant provisions in the ESMPs in compliance with the Bank's ESF and Bangladeshi laws.

INTRODUCTION

1.1 Background

The World Bank is preparing a regional connectivity program for the Eastern South Asian region. The proposed program, which utilizes the Multiphase Programmatic Approach (MPA), will seek to address the main drivers of high cost of trade and transport, namely low levels of technology adoption in trade facilitation, inadequate transport and logistics infrastructure, and policy, regulatory, and procedural impediments that constrain the cross-border movement of freight.

1.1.1 Accelerating Transport and Trade Connectivity in Eastern South Asia (ACCESS) in Bangladesh (Phase 1)

The ACCESS will help Bangladesh in modernizing regional transportation and trade infrastructure, systems, and procedures. The Project would fund infrastructure at the Benapole, Bhomra, Burimari Land Ports, custom house and training academy in Chattogram for better connectivity. The infrastructure will be built on digitization, contactless, and paperless processing principles. In addition, the project will assist in creating an automated border management system, procedural, regulatory, and legislative reforms, and accompanying capacity-building support in enabling modern trade facilitation practices. The Project will improve efficiency, climate resilience and safety of movement of goods and people along the corridor.

The program is anchored around the following three pillars that will be common across all projects in Eastern South Asian countries -- under the Program.

- i. Adoption and implementation of digital and automated systems to facilitate trade;
- ii. Upgrading of regional transport infrastructure, last mile and hinterland connectivity, and modernization of priority trade gateways (land ports and customs houses); and
- iii. Technical assistance and capacity building to enable reforms required for the adoption of contemporary trade facilitation environment in the sub-region.

In Bangladesh, the Phase 1 of the Program (Project) will have 4 components, as following-

Component 1: Digital Systems for Facilitate Trade

Component 2: Green and Resilient Regional Transport and Trade Infrastructure

Component 3: Institutional and Policy Strengthening for Transport and Trade

Component 4: Contingency Emergency Response Component (CERC).

Description of the project components and their typology are furnished in Chapter 2.

Implementing Agencies

The ACCESS - Bangladesh Phase 1 will have four (04) components to be implemented by Bangladesh Land Port Authority (BLPA), National Board of Revenue (NBR), and Roads and Highways Department (RHD). The BLPA, an autonomous body under the Ministry is Shipping that manages all land ports of Bangladesh. The NBR (Customs Wing) which is under the Internal Resource Division of the Ministry of Finance (MoF) functioning on collecting duties and taxes, protecting domestic industry, trade liberalization, and trade facilitation. And the RHD, an agency of the Road Transport and Highways Division of the Ministry of Roads, Highways and Bridges (MoRH&B), this department is responsible for constructing and maintaining major roads networks, including national highways, regional highways, and district roads.

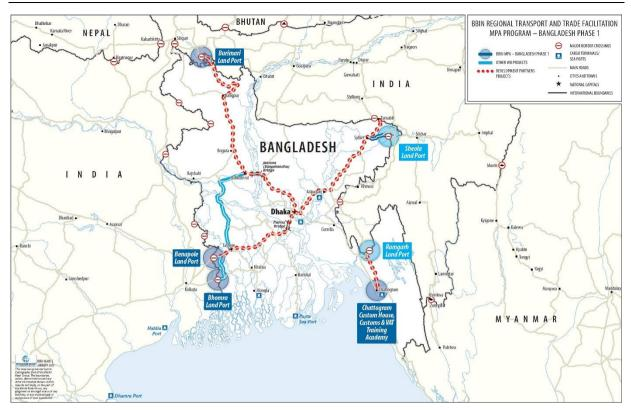


Figure 0.1: Location Map of ACCESS Regional Transport and Facilitation MPA Program

1.1 Purpose of the ESMF

This ESMF has been prepared to ensure environmental and social integration in the planning, performance, and monitoring of project-supported activities during the preparation and execution of the ACCESS-MPA Phase 1 activities in Bangladesh. The ESMF will guide pre-investment works/studies (such as environmental and social screening, environmental and social assessment, environmental and social management plans, etc.) as well as a set of steps, processes, procedures, and mechanisms for ensuring an adequate level of environmental and social consideration and integration in each investment in the project-cycle. While the purpose of this ESMF document is to identify the potential adverse effects of the specific subproject sites/activities whose design, location and scopes are yet to be identified under ACCESS-RTTF phase 01 project, the objectives are to -

- Ensure that all project interventions are environmentally sustainable and socially feasible, incorporate environmental and social issues into their identification, design, and execution;
- Ensure that all relevant environmental and social issues are incorporated into the design and implementation of the projects/sub-projects and the ACCESS MPA Program's succeeding phases;
- Consider the program's possible environmental and social risks, benefits, and consequences in a holistic approach, and devise strategies to prevent, mitigate, and manage risks and impacts while maximizing benefits;
- Ensure that national rules and regulations, as well as World Bank obligations, are followed. The ESMF details the ACCESS MPA Program's possible impacts, mitigation, enhancement, contingency, compensation measures, environmental and social management and monitoring plan, and an institutional framework for implementing the ESMPs, including inter-agency cooperation. The ESMF will make it easier for Bangladeshis to comply with the government's policies, actions, and rules, as well as the World Bank's environmental and social standards (ESSs) under the Environmental and Social Framework (ESF); and
- As suitable to the project phases, guide the preparation and conduct of the thorough IEE/ESIAs/ESMPs of the subsequent stages of the ACCESS MPA Program.

1.2 Rationale of the ESMF

Under ACCESS Phase 1 program not all sites are known (though broader area of interventions have been selected), therefore this ESMF intends to cover the sites that are yet to be identified. The component interventions' design and scope of resilient land port infrastructure of Benapole and Bhomra under BLPA (2a) and green customs infrastructure development of Chattogram Customs House and Training Academy under NBR (2b) are yet to be defined. Under these subcomponents beneficiary groups and location for infrastructures will be known during implementation. Although, an ESIA for upgrading the Burimari land port under BLPA (2a) have already been prepared and disclosed prior to the project appraisal, site-specific environmental social issues and impacts for the identified sub-components under BLPA (2a) and NBR (2b) could not be identified and specified for mitigation measures during the planning stage. Each IAs will screen project interventions at the implementation level and identify the target group beneficiaries to prepare and implement environment and social management plans. As a result, systematic guidance for addressing ES due diligence and management is required. Hence it is essential to develop and follow a framework approach of the project's ES assessment and management procedure. This ESMF has been prepared based on the overall assessment of the project components and the areas that might be covered. As soon as the exact location, site specific design and layout, detail activities of the identified subprojects under BLPA and NBR (2a and 2b) are known, site-specific ESIAs and ESMPs will be prepared during implementation in accordance with this ESMF.

1.3 Scope of the ESMF

Site specific ESIA have already been prepared for the Burimari land port (2a) under BLPA. Thus, this ESMF is prepared to focus on the extension and infrastructure development of the Benapole and Bhomra Land Ports, along with other necessary technical assistance respectively being implemented by BLPA (1a, 2a,3f), NBR (2b, 3e) and Contingency Emergency Response Component (CERC) (4). The preparation of the ESMF considered the following-

- Screening of all sub-projects, components, and activities to be implemented under the ACCESS based on feasibility study initial reports to make a preliminary assessment of the potential ES issues;
- Consideration of all applicable ESSs including guidelines and standards prescribed in the WBG's Environmental, Health and Safety Guidelines (EHSG) and existing GoB's environmental standards;
- Assessment of policy implications for the proposed project activities considering WB, GoB and International laws/conventions/practices, and identify policy gaps between WB and the GoB, and suggest options for gap minimization;
- Development of a framework and guidelines for preparation of subproject specific screening, Environmental and Social Impact Assessment (ESIA), Environmental and Social Management Plans (ESMPs) (measures to reduce, mitigate and/or offset adverse risks and impacts), Resettlement Action Plans (RAPs) that comply with local ES laws and the WB ESF and Environmental and Social Standards (ESSs);
- Recommendations on institutional implementation and monitoring arrangement including project-specific GRMs;
- Conduct of stakeholder mapping and subsequent consultations to cover groups/ communities/ stakeholders to elicit their views and suggestions on actions and measures for inclusion in the SEP to ensure inclusion of the potential project affected persons, vulnerable and marginalized groups and ethnic communities including women in the project preparation process;
- Development of ES capacity building plan that will include a broader ES capacity assessment of BLPA and NBR which will be incorporated as action points in the Borrower's Institutional ES capacity development plan which has been reflected in the ESCP.
- A cost table and budget to be adopted in the project budgetary provision to ensure

implementation of the ESMF and develop ES management capacity of the partners.

Once details of the project sites are available at later stages of the project, the need for and type of E&S assessments and management plans will be reviewed, according to WB policies and GoB legislation and will update accordingly.

1.4 Approach and Methodology

The ESMF has been prepared following the standard methodology consisting of the steps listed below-

- Review of the program details and meeting/discussions with the respective teams of BLPA, NBR, and WB;
- 2. Review of the policy and regulatory requirements;
- 3. Field visit by E&S experts with the respective team and initial scoping and identifying to determine the critical environmental and social parameters and aspects that are likely to be impacted by the program activities;
- 4. Collect and analyze the baseline environmental and social data with the help of primary and secondary field data collection and literature review;
- 5. Consult with the stakeholders, including beneficiary/neighboring and affected communities, and develop the consultation process;
- 6. Assess the potential and likely impacts of the program activities at different construction phases;
- 7. Prepare an outline of environmental and social management issues according to the requirements of the applicable ESSs of the ESF;
- 8. Prepare an outline of ESMP; and
- 9. Compile the individual thematic reports into ESMF.

The methodology for the preparation of the ESMF is presented in Figure 1.2.

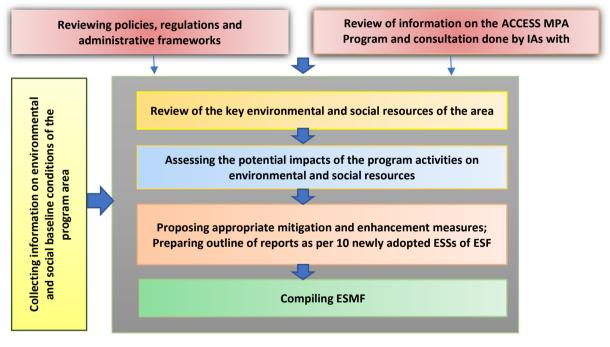


Figure 0.2: Approach of ESMF Preparation

PROJECT DESCRIPTION

As seen by an increasing number of sub-regional and bilateral connectivity agreements, the relationship between Eastern South Asian countries are developing, indicating momentum to advance the regional transport and trade facilitation agenda. The project will increase the efficiency, climate resilience, and safety of products and people moving along regional corridors.

Phase 1 (FY22) will provide an estimated US\$ 750 million in IDA funding for Bangladesh. **BLPA, RHD, and NBR are the three (03) implementing agencies responsible to carry out the phase-1 activities**. BLPA will be responsible for the expansion work of 03 land ports (Burimari, Bhomra and Benapole) including construction of administrative buildings along with boundary walls, warehouses, parking facilities, water supply facilities and other resource accommodation. NBR will be expanding the custom house and training academy at Chattogram.

2.1 Project Development Objectives (PDO)

The Project Development Objective (PDO) is to develop efficient and resilient trade and transport along selected corridors in Bangladesh.

- (i) Freight throughput at priority border points (percentage change)
- (ii) Average travel time along a section of the regional road corridor in Bangladesh (percentage change)
- (iii) Reduced variability in transport costs due to extreme climate events (percentage change)

1.6 Description of ACCESS Phase 1 in Bangladesh

As described in the Chapter 1, ACCESS Phase 1 in Bangladesh has four Components to be implemented by three different agencies i.e., BLPA, NBR, and RHD. It'll be an inter-ministerial "Project Coordination Committee" (PCC) between the 3 IAs (RHD, NBR, BLPA). Each of these components has the following sub-components.

Component 1: Digital Systems for Facilitate Trade

Subcomponent 1a: Automated border management system (ABMS) (US\$15 million, BLPA).

Component 2: Green and Resilient Regional Transport and Trade Infrastructure

Subcomponent 2a: Resilient land port infrastructure (US\$250 million, BLPA)

Subcomponent 2b: Green customs infrastructure (US\$170 million, NBR)

Subcomponent 2c: Regional connectivity infrastructure (US\$261 million, RHD)

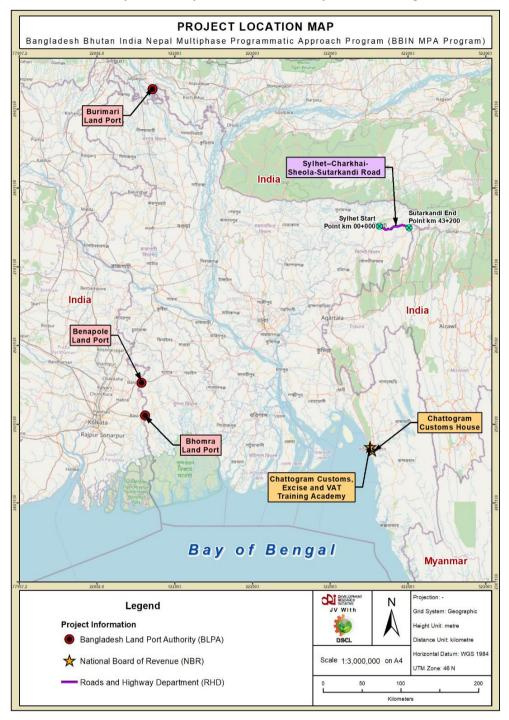
Component 3: Institutional and Policy Strengthening for Transport and Trade

Subcomponent 3a: Technical assistance for customs modernization (NBR)

Subcomponent 3b: Technical assistance to foster contemporary border management (BLPA)

Subcomponent 3c: Technical assistance for enhanced regional transport connectivity (RHD)

Component 4: Contingency Emergency Response Component (CERC) (US\$0.0, Zero allocation)



Location map of the major interventions are presented in Figure 2.1

Figure 0.1: Project Location Map

Description of the components/sub-components and typology of the sub-projects are described below:

COMPONENT 1: Digital Systems for Facilitate Trade

This component will support the transformation of the cross-border clearance process through the provision of digital and automated systems. The digital solutions will enhance cross-border data sharing, reduce touch points and human interaction, and enhance transparency, resulting in faster border clearance times. This will reduce the use of paper, truck idling time, and travel of government officials and traders, contributing to the reduction of greenhouse gas emissions.

Subcomponent 1a: Automated border management system (ABMS) (US\$15 million, BLPA). This subcomponent will support the development of a multiagency automated border management system

platform aimed at increasing the visibility of the trade chain and reducing costs and unnecessary interactions with cargo shipments. An automated system is especially relevant in the context of the COVID-19 pandemic, where it has become imperative to reduce face-to-face interactions and manual processes. It will seek to improve the processes of the Bangladesh Land Port Authority (BLPA) and other border management partners that fall within and outside of the regulatory requirements. More effective and efficient administrative and operational processes carried out by the BLPA, such as cargo handling, storage, tariff calculation, and levy payment procedures will contribute to the overall efficiency of cross-border trade flows. Thus, modernizing both regulatory and non-regulatory processes, automating them, and subsequently, looking for opportunities to share valuable data among border management partners (including with India) will contribute to trade flow efficiencies and trade chain health and security. The deployment of ABMS will contribute to reducing congestion and dwell time at border points, thereby reducing carbon emissions.

COMPONENT 2: Green and Resilient Regional Transport and Trade Infrastructure

This component will support resilient and green infrastructure development along corridors that serve as the backbone of Bangladesh's physical and economic integration with the ACCESS subregion. Trade infrastructure modernization will be premised on digitization, contact-free and paper-free processing, and revised workflows and patterns of interaction between trade agencies and traders.

Specific resilient norms for cyclones and flood risks will be incorporated in the design and construction of land ports and customs infrastructure, including resilient superstructures, raised platforms above flood level, rainwater harvesting, and on-site shelters for increased resilience and safety in case of heavy rainfall, cyclones, or other climatic events. Climate-resilient construction, incorporating resilient norms for cyclones and flood risks, will also be adopted for transport infrastructure.

Subcomponent 2a: Resilient land port infrastructure (US\$250 million, BLPA). This subcomponent will finance the upgrading of infrastructure, systems, and processes at Benapole, Bhomra, and Burimari land ports, the three largest land ports in Bangladesh, which are critical for trade with India, as well as with Bhutan and Nepal. The infrastructure will be developed as climate resilient, green, and sustainable with a focus on energy efficiency, waste and pollution reduction, water preservation, renewable energy.

Four hazards – flooding, cyclone, extreme heat and wildfire have been identified as highly likely at the land port sites in near future². Two of the land ports (Benapole and Bhomra) are in Bangladesh's Southwest region where the frequency of disasters is higher compared to the rest of the country, since the region is more vulnerable to cyclones³, tidal surges, waterlogging, flood, drought, and salinity. Natural hazards are expected to be more intense in the region in the future due to climate change. An additional 20 percent monsoon rainfall by 2050 is predicted for the Ganga-Brahmaputra-Meghna basin, suggesting more severe inland flooding in the southwest region.

The investment in infrastructure will follow a comprehensive reengineering of processes and systems and will be designed specifically to support the adoption of modern border management in order to reconcile the objectives of effective control and trade facilitation. The project will adopt a CBM approach to enhance border agency collaboration and coordination (including with India), contributing to improved border management.

- a) Benapole-Petrapole (US\$150 million) is the largest land border crossing in South Asia in terms of freight traffic and value of goods. The land port is located at Benapole, Sharsha, Jashore District in the southwest region of Bangladesh. It handles about 80 percent of Bangladesh's total trade with India through land routes. The modernization of Benapole land port would reduce congestion and enhance the capacity of truck flows from India's Petrapole Integrated Check Post.
- b) Bhomra-Ghojadanga (US\$50 million) is the second largest land border crossing between Bangladesh and India. The land port has seen increasing demand because of congestion at the Benapole-Petrapole border crossing. Demand is expected to increase with completion of the Padma Multipurpose Bridge,

² https://climateknowledgeportal.worldbank.org/

³ Between 1960-2015, 19 severe cyclones hit the country's coast

as Bhomra is on the shortest route from Kolkata to Dhaka. The port caters to about 650 trucks per day on average, which equates to a volume of more than 4 million tons of cargo per year. During 2005-2019, traffic grew at an average rate of 19 percent per year. Traffic forecasts indicate future annual growth of 8 percent. Traffic demand for trucks at Bhomra is forecasted at 1,650 per day by 2030, with the volume of goods expected to reach about 7.2 million tons per year by 2030.

c) Burimari-Changrabandha (US\$150 million) is the third largest land border crossing between Bangladesh and India. The land port is situated in the Rangpur Division in northern Bangladesh. It caters to 140,000 trucks per year and is unable to meet increasing freight flows, leading to congestion and delays in border crossing time. This border is the designated land port for trade to and from Bhutan.

Subcomponent 2b: Green customs infrastructure (US\$170 million, NBR). This subcomponent will support the resilient and green and resilient upgrading of the Chattogram customs house, which manages 90 percent of Bangladesh's import and export declarations (13,000 per day), servicing more than 7,000 traders per day. Rapidly growing trade volumes have overburdened the existing facilities that were initially constructed in 1920. The customs house will be modernized in line with international good practice with strictly controlled designated areas for trader/customs official interactions. The designs would reflect COVID-19 protocols aimed at reducing face to face interactions. The customs house will be developed as an iconic building with green features, including solar cogeneration combining photovoltaic (PV) and solar thermal technologies, a rainwater harvesting system, and energy and water efficient fixtures. The subcomponent also includes a state-of-the-art training academy at Chattogram to help institutionalize National Board of Revenue's (NBR's) capacity building programs and allow development of e-training modules, learning platforms, and planned courses for continuous human resource development. Both infrastructure facilities will be constructed to meet climate resilient standards to withstand climate risks which are especially severe at Chattogram. The city's lowlying coastal geographic features expose it to a range of hazards, including cyclones and tidal surges (primary risks), as well as waterlogging, saltwater intrusion, and flash floods. Due to the lack of flood control infrastructures and effective drainage systems, more than two-thirds of the city is affected by waterlogging from the River Karnaphuli during the monsoon season⁴.

The project will adopt engineering measures to improve the climate resilience of the road. As severe to moderate flash floods occur regularly at some locations along the project road (for example, near Sheola bridge on Kushiyara river), the project road will be built to a higher climate-resilience standard. A combination of vegetation, geotextile placement, and other bioengineering solutions will be used for slope and embankment protection. The pavement will be designed to withstand higher temperatures with adjustment of bitumen mix design (use of binders with a higher softening point, including polymer modified bitumen, selection of a stronger aggregate skeleton), pavement type selection (rigid instead of flexible), increase in the reflectance (albedo) of the road surface, etc. To enhance the functionality of the drainage structure, a specific inspection and maintenance schedule will be implemented alongside remote monitoring of drainage facilities with sensors.

Enhancement of public transportation will be ensured by the construction of separate bus stops at all traffic generation points. Slow vehicle lanes will be enhanced with bicycle riding facilities, bicycle parking stations, rickshaw parking stations, etc. in urban areas. Also, major pedestrian destinations will be equipped with continuous footpaths with sufficient crossing facilities. Deployment of Intelligent transportation system (ITS) features along the project corridor will help manage incidents, enhance safety, guide travelers during inclement weather conditions, and reduce congestion (and thus reduce carbon emissions). The project will explore piloting new technologies and alternative materials (local and recycled) for green and resilient road construction. This comprehensive set of measures, from the design to the construction to the maintenance phases, will substantially increase the readiness and resilience to natural hazard events of the infrastructure. The road will be designed and built to ensure at least a 3-star iRAP rating with adequate focus on safe geometric design, pedestrian facilities, signage,

⁴ Bangladesh Public Works Department

speed advisory/warnings through ITS devices, street lighting, and other site-specific safety enhancements, like reflective pavement markers and crash barriers.

COMPONENT 3: Institutional and Policy Strengthening for Transport and Trade

Subcomponent 3a: Technical assistance for customs modernization (NBR). This subcomponent will support the NBR to develop and implement a phased implementation plan for tariff rationalization, seeking to reduce the overall level of tariffs and dispersion as per the vision set out by the GoB in its 8th Five Year Plan. This will lead to the preparation and implementation of a prioritization plan for tariff rationalization and implementation by the NBR. The phased implementation plan will take into consideration export diversification, sector competitiveness, job creation, investment, LDC graduation, and economic recovery from the COVID-19 situation. Development of the tariff rationalization plan requires significant capacity improvement in simulation, revenue modeling, and other statistical analysis, which will be supported through this subcomponent.

Advancing risk management. The subcomponent will support the establishment and operationalization of the Customs Risk Management Commissionerate (CRMC) which will entail infrastructure, capacity building program, including e-learning, Training of Trainers (TOT) and On the Job (OTJ) programs, legal support and development of Standard Operating Procedure (SOP). The Automated Risk Management Software (ARMS) supported by the BRCP1 will support effective functioning of the CRMC. However, CRMC will also need a long-term Resident Adviser on RM to guide the team on rolling out their operationalization. The CRMC intends to develop a National Risk Targeting Center (NRTC)⁵ to coordinate and carry out risk management functions together with selected other border clearance agencies following good international practice. The project will support the CRMC to conduct a scoping assessment for NRTC- which agencies to be included, in what capacity, how many officials, readiness in terms of ICT and RM skills, modus operandi of the NRTC, and infrastructure development needs.

The Project will support institutional deepening of reforms. The subcomponent will support formation of a National Single Window (NSW) Commissionerate with visioning, and development of an organogram, job descriptions, and the roles and functions of officials as well as SOPs for a collaborative border management platform to sustain the Bangladesh Single Window. It will further support formulation of Customs Modernization Strategic Action Plan 2023-2026; visioning, strategy and curriculum development for Customs, Excise and VAT Training Academy (CEVTA); Time Release Studies at key ports; rolling out of Pre-Arrival Processing, uptake of Authorized Economic Operator and Post Clearance Audit and capacity building for FTA/RTA negotiations, project management, transit, transshipment and cruise ship (Coastal, Road and Rail) operations, accounting and financial management as well as financial crime analysis. Support will also be extended to conducting feasibility studies and detailed design for Dhaka Custom House, Benapole Custom House and CRMC/ NRTC infrastructure.

Subcomponent 3b: Technical assistance to foster contemporary border management (BLPA). This subcomponent will finance long-term master plans, feasibility design studies, and environmental and social safeguards studies for priority land ports that will be considered for financing in future projects (e.g., Banglabandha, Hili, Sonahat, Bilonia, Tamabil, Bholaganj, Darshana, and other land ports). Support will also be provided to build the capacity of BLPA staff on modern border management practices.

Subcomponent 3c: Technical assistance for enhanced regional transport connectivity (RHD). This subcomponent will provide technical assistance to help Bangladesh's preparedness and subsequent implementation of the Bangladesh-India-Nepal MVA. This will entail, inter alia, developing SOPs, ensuring regulatory alignment, provision of training and awareness programs (government and private sector), and assessment of infrastructure requirements along the MVA corridors. The subcomponent will also assess IT system requirements for the electronic issuance of permits to authorized operators, a tracking system, a temporary admission compliance monitoring system, and associated middleware/ Application Programming Interface (API) integration to connect and share data with other MVA signatories. The project may also provide support to establish a regional connectivity secretariat and

⁵ Also known as an Integrated Targeting Operations Center (ITOC)

provide ongoing support for organizing meetings, mapping, and information sharing within member countries.

Financing will also be extended to develop a pipeline of regional connectivity transport projects through the provision of feasibility studies, and detailed design and environment and social studies. The focus will be on priority transport corridors not captured under the SASEC umbrella. A comprehensive trade gateway connectivity assessment will be conducted to improve congested and less developed road sections towards ports, rail, inland water terminals, and international borders, and to explore if potential corridors can be developed as greenfield expressways to facilitate trade.

COMPONENT 4: Contingency Emergency Response (US\$0 Million)

The objective of the Contingent Emergency Response Component (CERC) is to cater to unforeseen emergency needs. In case of a major natural disaster, the GoB may request the Bank to reallocate project funds to this component (which presently carries a zero allocation) to support response and reconstruction. Disbursements under the CERC will be contingent upon the fulfillment of the following conditions: (1) the GoB has determined that an eligible crisis or emergency has occurred and the Bank has agreed and notified the GoB; (2) the Ministry of Finance has prepared and adopted the Contingent Emergency Response Implementation Plan that is agreed with the Bank; and (3) BLPA, NBR and RHD have prepared, adopted, and disclosed safeguards instruments required as per Bank guidelines for all activities from the Contingent Emergency Response Implementation Plan for eligible financing under the CERC.

Project Beneficiaries

The primary beneficiaries will be road users, consumers of tradable goods and services, and owners and employees of firms producing tradable goods and services in Bangladesh. The project will also focus on supporting policies and investments to remove bottlenecks experienced by women in trade and business, facilitate skills development, and bring in more women traders into formal trade networks and global value chains.

Small and medium-sized farmers and enterprises who typically suffer from inefficiencies (because of the high unit costs of their shipments) are likely to benefit most from improved trade and transport infrastructure. As the COVID-19 situation has placed additional strain on the supply chain for food and other essential goods, the benefits from reduced logistics costs are expected to be especially heightened. In addition, livelihoods created by civil works undertaken by the project will be especially beneficial for the most vulnerable segments of the population which usually work as manual laborers (for example in construction). Project beneficiaries will also include women and youth, all of whom are expected to have increased access to socioeconomic and job opportunities. Given the regional nature of the project, beneficiaries will extend beyond Bangladesh to road users, traders, and consumers from India, and in the longer-term, Nepal and Bhutan.

These direct and indirect users will benefit from the efficient transportation, logistics infrastructure and services and trade services to be provided at a lower cost. Furthermore, interventions aimed at making the project road safer will benefit the direct users and communities residing next to the corridor by reducing in loss of lives and injuries from road crashes. Given the current trends in road traffic deaths and injuries, such measures are expected to significantly benefit vulnerable road users (i.e., pedestrians, cyclists, and motorcyclists). In terms of gender analysis, the specific anticipated outcomes for women and other socially excluded groups in the project areas include improved opportunities for skilled employment and infrastructure designs that accommodate their requirements such as, for example, service lanes and crossings to reduce exposure to heavy traffic.

The project design and implementation will also benefit from insights and multiple ongoing parallel technical assistance and studies, which will complement the learning agenda and the rationale for involvement: Border Modernization, Process Review and Technical Innovation Audit for Bangladesh.

POLICY, LEGAL AND REGULATORY FRAMEWORK

3.1 General

This chapter presents a review of the national policy, legal, and regulatory framework relevant to the environmental and social aspects of the ACCESS MPA Program. In addition to the national environmental and social laws, regulations, and policy.

1.7 Review of Relevant National Environmental Law, Policy and Regulatory Framework

3.1.1 Relevant National Policies

Governance and management of the environmental and social sectors are molded largely by key specific policies. The below discussed significant policies directly bear the state of Bangladesh's environment and social aspects. The discussion also mentioned the applicability of the policies to the proposed program.

Policy	Key Features	Applicability
Bangladesh Climate Change Strategy and Action Plan (BCCSAP) 2009	The GoB prepared the Bangladesh Climate Change Strategy and Action Plan (BCCSAP) in 2008 and revised it in 2009. This is a comprehensive strategy to address climate change challenges in Bangladesh. Bangladesh Climate Change Strategy and Action Plan built on and expanded the NAPA. It is built around the following six themes-	Relevant as the country is vulnerable to climate change effect.
	 Food security, social protection, and health to ensure that the poorest and most vulnerable in society, including women and children, are protected from climate change and that all programs focus on the needs of this group for food security, safe housing, employment, and access to essential services, including health. 	
	 Comprehensive disaster management further strengthens the country's already proven disaster management systems to deal with increasingly frequent and severe natural calamities. Infrastructure ensures that existing assets (e.g., coastal and river embankments) are well maintained and fit for purpose. That urgently needed infrastructure (cyclone shelters and urban drainage) is put 	
	 in place to deal with the likely impacts of climate change. Research and Knowledge management predict that climate changes likely to scale and timing impacts different sectors of the economy and socioeconomic groups; to underpin future 	

Table 0.1: Summary of Relevant Environmental and Social Policies of the GoB

Policy	Key Features	Applicability
	 investment strategies and ensure that Bangladesh is networked into the latest global thinking on climate change. Mitigation and low carbon development to evolve low carbon development options and implement these as the country's economy grows over the coming decades. Capacity building and Institutional strengthening enhance government ministries, civil society, and the private sector to meet the challenge of climate change. 	
National Environment Policy 2018	 change. Bangladesh adopted the National Environmental Policy (NEP) in 1992 to chart a path towards the country's development. The NEP 2018 is a revision of the NEP 1992 in the new reality of climate change. The NEP 2018 also outlines a more up-to-date understanding of the extent and magnitude of environmental degradation that has become a fact of life in the world in general and in Bangladesh in particular. The NEP 2018 outlines the problems of population growth, poverty, illiteracy, lack of awareness and healthcare services, limitation of arable land, unplanned development and urbanization, and industrialization as the major impediments to conserving the environment. The NEP sets out the basic framework for environmental action and broad sectoral guidelines for action. Major elements of the policy are- (i) maintaining the ecological balance for ensuring sustainable development; (ii) protection against natural disasters; (iii) identifying and controlling activities that are polluting and destroying the environment. (iv) ensuring environment-friendly development in all sectors; (v) promoting sustainable and sound management of natural resources; and (vi) active collaboration with international initiatives related to the environment. The NEP, amongst other aims, seeks to ensure that transport systems, including roads and inland water transport, do not pollute the environment or degrade resources. 	During the different phases of sub- project development, sector specific action plan will be adopted based on the policy for air pollution control, water resource management, public health, ecosystem management, etc. The policy mentions that Environmental Impact Assessments (EIA) should be conducted before projects are undertaken.

Policy	Key Features	Applicability
	impact assessment should be conducted before undertaking projects. The NEP 2018 includes additional elements addressing climate change mitigation and adaptation as key environmental issues facing the country and integrating a comprehensive 3R approach to the massive and growing industrial and household waste problem that has swelled along with the country's urbanization.	
National Water Policy, 1999	The policy aims to guide the major water sector players to ensure optimal development and management of water. The policy emphasizes efficient and equitable management of water resources, proper harnessing and development of surface and groundwater, availability of water to all concerned, and institutional capacity building for water resource management. It also addresses issues like river basin management, water rights and allocation, public and private investment, water supply and sanitation, and water need for agriculture, industry, fisheries, wildlife, navigation, recreation, environment, preservation of wetlands, etc. The policy has several clauses related to the project for ensuring environmental protection.	Applicable for the preservation of water quality.
National Forest Policy, 1994	The National Forest Policy of 1994 is the amended and revised version of the National Forest Policy of 1977. The policy is designed to conserve the existing forest areas, bring about 20 % of the country's land area under the Forestation Programme, and increase reserve forests by 10 percent per year to 2015 through coordinated GoB- NGOs and active participation of the people.	Applicable when considering global warming and the protection of forests.
National Land Use Policy, 2001	The Bangladesh government adopted the National Land Use Policy in 2001, setting out guidelines for improved land-use and zoning regulations. The main objectives of this policy are to ensure criteria-based uses of land and provide guidelines for usage of land for agriculture, housing, afforestation, commercial and industrial establishments, rail and highway, and tea and rubber gardens. Overall, this policy promotes a sustainable and planned utilization of land. The main contents of this policy are: • Stopping the high conversion rate of agricultural land to nonagricultural purposes;	Applicable as land-use changes from agricultural to road/highway or its relevant facility

Policy	Key Features	Applicability
	 Utilizing agro-ecological zones to determine maximum land-use efficiency; Adopting measures to discourage the conversion of agricultural land for urban or development purposes; Improving the environmental sustainability of land-use practices. 	
National Land Transport Policy, 2004	 The Land Transport Policy has been formulated in light of the Government's pledge to establish a transport system that is safe, cheap, modern, technologically dependable, and environmentally friendly. The objectives of this policy are: To introduce long-term network planning. To maintain the road network at a level, this protects the value of the investment. To secure a sustainable means of funding road maintenance. To improve the management of traffic. Management of roadside activities. To develop an integrated planning approach in road construction. To sufficiently protect the environment from the road construction program All new roads and significant improvements will be subjected to an EIA Funding will be provided for mitigation measures The Government will publish environmental standards for new roads and new design standards addressing environmental issues 	According to the policy, all new roads and major improvements, tolled or otherwise, are subject to an Environmental Impact Assessment (EIA).
8 th Five-Year Plan of GoB (July 2020 - June 2025)	This 8 th Five Year Plan represents the first phase of the country's Perspective Plan 2041 (PP2041), which aims to bring Bangladesh closer to the goals of attaining Upper Middle-Income Country (UMIC) status, attaining major Sustainable Development Goal (SDG) targets, and eliminating extreme poverty by FY2031. In the backdrop of these factors, the 8th Plan centers on six core themes: 1. Rapid recovery for COVID-19 to restore human health, confidence, employment, income and economic activities; 2. GDP growth acceleration, employment generation, productivity acceleration and rapid poverty reduction; 3. A broad-based strategy of inclusiveness with a view to empowering every citizen to participate fully and benefit from the	The broad scale objective and purpose of the proposed ACCESS-RTTF phase 01 project under MPA program of the Word Bank is in line with the 8 th five- year plan of GoB among Eastern South Asian countries - requiring concerted efforts to develop a contemporary trade facilitation system, underpinned by a conducive policy environment for international and regional trade.

Policy	Key Features	Applicability
	development process and helping the poor and vulnerable with social protection- based income transfers; 4. A sustainable development pathway that is resilient to disaster and climate change; entails sustainable use of natural resources; and successfully manages the inevitable urbanization transition; 5. Development and improvement of critical institutions necessary to lead the economy to UMIC status; 6. Attaining SDG targets and coping up the impact of Least Developed Country (LDC) graduation.	
National Women Development Policy 2011	This policy was developed with the objective to establish equal rights of men and women in areas of state and public life, to ensure security and safety of women, to ensure the socio-economic, political, administrative and legal empowerment and to establish human rights of women.	Applicable for the all Component, where IAs need to comply with the requirement
National Information and Communication Technology (ICT) Policy 2015	The objective of the National ICT policy defines in the section D9 that steps will be taken for the reduction of risk on climate change. By the innovation of environmentally friendly green technology initiatives will also be taken for safe e-waste management, climate, and disaster management. In addition to that the policy in section E defines strategic themes. The section describes the five strategies for environment, climate, and disaster management. Of this provision under sub-section E9 clearly mentions about safe management of electronic waste.	Applicable for the all Component, where IAs need to comply with the requirement as stated in the policy for managing e-waste in the land ports and in the custom houses.
National Industry Policy 2016	Chapter 14 of National Industry Policy 2016 highlighted environment friendly Industry management. The policy stated that Government will provide all sorts of co-operation and incentives to the local and foreign entrepreneur for managing and processing industry waste. Besides, industry entrepreneur must be influenced to follow 3R (Reduce, Reuse and Recycle) strategy for waste management.	Applicable for the all Component, where IAs need to comply with the requirement as stated in the policy for managing different types of waste in the land ports and in the custom houses.
National Health Policy, 2019	We are ensuring quality healthcare facilities to everyone (including emergency health care), exclusively to the rural communities, without any discrimination on the basis of gender and economic status.	Applicable, PIUs (BLPA, NBR) will ensure compliance. People will be engaged directly with this project as both Project Affected Persons (PAPs) and workers. Their health issues are one of many key issues in consideration during the project implementation.

Policy	Key Features	Applicability
Child Labor Elimination Policy, 2010	The main objectives of the policy are as follows- They are withdrawing working children from different forms of occupations, e.g., hazardous work and the worst forms of child labor; Providing special emphasis for indigenous and physically challenged children to bring them back to the congenial environment; Planning and implementing different short-, medium-, and long-term strategies and programs to eliminate various forms of child labor.	Yes, PIUs (BLPA, NBR) should ensure that no child labor will be engaged at site for construction or operation works either directly or by the sub- contractors. PIUs should include a clause in the subcontractor agreements prohibiting employment of child labor.
Rights & Protection of Persons with Disabilities Act, 2013	Deals with disability issues from a human rights perspective and covers people with disabilities based on their impairments. Protection of people with disabilities from violence, abuse, and discrimination, as well as establishing their rights and freedoms.	Applicable, PIUs (BLPA, NBR) will ensure compliance with the law.
Hazardous Waste (E-Waste) Management Rules, 2021	 DoE has published the Hazardous Waste (E-waste) Management Rules, 2021 under the Bangladesh Environmental Protection Act, 1995. It covers the products listed in the Schedule (home appliances, monitoring and control equipment, medical equipment, automatic machines, IT and communication equipment), and establishes obligations for producer, dealers, assemblers, collectors, sellers, and consumers of the products. The main provisions of this regulation. Defines the roles of individual stakeholders involved in the E- waste management procedure Regulates the import export and handling of E-wastes Provides an appropriate documentation process in order to facilitate the overall waste Management implementation. 	Applicable for all the Components during construction and operation phase. During the construction, wastes, spent oils, lubes, will be used for the civil work involved. The operation phase of the ports, roads and buildings will result hazardous chemicals and metals.
National 3R Strategy for Waste Management, 2020	Deals with Sustainable Resource- Efficient Economy with zero waste policy with 3Rs practices (Reduce, Reuse and Recycling).	Yes, under the all four Components wastes will be generated.

3.1.2 Relevant National Environmental and Social Legislations

The main Acts and Regulations guiding environmental and social protection and conservation in Bangladesh are outlined in Table 3.2 below. The given lists only some most important applicable key GoB acts, rules, and regulations and their relevance to this project.

Table 0.2: Summary of Applicable Environmental Laws and Regulations of GoB

Act/Rules	Key Provisions and Purpose	Applicability
Constitution of the People's Republic of Bangladesh	Bangladesh's Constitution defines the rights of every citizen irrespective of their ethnicity and religion where the State is responsible for the provision of Basic Necessities for the citizens	This is applicable to ensure the health and safety of the laborers and project-related persons.
Environment Conservation Act, 1995	The Environment Conservation Act authorizes the DOE to undertake any activity to conserve and enhance the environment's quality and control, prevent, and mitigate the pollution. The DOE is designated as the regulatory body and enforcement agency for all environment-related activities. The Act enables the following critical components of DOE's remit:	Yes, NBR sub-components and BLPA sub-components shall take environmental clearance from DoE.
	i. declaration of Ecologically Critical Areas;	
	ii. administration of the procedure for obtaining Environmental Clearance Certificates for new industrial projects;	
	iii. regulation concerning vehicles emitting smoke harmful to the environment;	
	iv. environmental regulations for development activities;	
	 v. standards for quality of air, water, noise, and soils (including river bed materials) for different areas and different purposes; 	
	vi. acceptable limits for discharging and emitting waste; and	
	vii. formulation of environmental guidelines to control and mitigate environmental pollution, conservation, and improvement of the environment.	
	Amendments to the ECA in 2000, 2002, and 2010 added significant substantive and procedural scope, defining the following new areas of authority:	
	 ascertaining responsibility for compensation in cases of damage to ecosystems; 	
	 increased provision of preventive measures, including fines and imprisonment, and the authority to take cognizance of offenses; 	
	iii. restrictions on polluting automobiles;	
	 iv. restrictions on the production and sale of environmentally harmful items like polythene bags; 	
	 obtaining assistance from law enforcement agencies for environmental actions; 	
	vi. definition and enforcement of punitive measures;	
	vii. authority to try environmental cases;	
	viii. prohibition on hill cutting except where established to be in the national interest;	
	ix. authority to regulate the management of hazardous waste produced by shipbreaking yards;	
	 prohibition of filling or altering waterways except when judged to be in the national interest; and 	

Act/Rules	Key Provisions and Purpose	Applicability
	xi. additional powers to compel compliance with emissions standards.	
Environment Conservation Rules, 1997 and amendments		Yes, depending on the scope, design and location of the sub- project and for the construction of new buildings and other facilities some of the old buildings/establishments have to be demolished which poses substantial risk to the project site. As such NBR and BLPA project may fall under Red category which require to conduct both IEE, ESIA, and ESMP approved by the DoE and have to deposit prescribe fees according to the schedule 13 to obtain Environmental Clearance Certificate (ECC).
	 Classification of industries and projects into four categories; Procedures for issuing the Environmental Clearance Certificate (ECC); and 	
	• Determination of environmental standards. Rule 3 defines the factors to be considered in declaring an 'ecologically critical area' as per Section 5 of the ECA (1995). It empowers the Government to declare the area as an Ecologically Critical Areas (ECA) if it is satisfied that the site's ecosystem has reached or is threatened to reach a critical state or condition due to environmental degradation. The Government is also empowered to specify which operations or processes may be carried out or may not be initiated in the ecologically critical area. Under this mandate, the Ministry of Environment and Forest (MOEF) has declared Sundarbans, Cox's Bazar-Teknaf Sea Shore, Saint Martin Island, Sonadia Island, Hakaluki Haor, Tanguar Haor, Marzat Baor, Gulshan-Baridhara Lake, Buriganga River, Shitalakhya River, Balu River, Turag River, Jafflong-Dawki River as ecologically critical areas and prohibited certain activities in those areas.	
	 Rule 7 of the 1997 ECR categorizes industrial units and projects into four categories, depending on environmental impact and location. These categories are: Green; Orange A; Orange B; and Red. The categorization of a project determines the 	

Act/Rules	Key Provisions and Purpose	Applicability
	Certificate (ECC). All proposed industrial units and projects considered low polluting are categorized under "Green" and shall be granted Environmental Clearance. These are Orange B for work that requires Initial Environmental Examination (IEE) and Red for work that requires full environmental assessment.	
	A detailed description of those four categories of industries has been given in Schedule-1 of ECR'97. Apart from general requirements, for every Red category proposed industrial unit or project, the application must be accompanied with a feasibility report on Initial Environmental Examination, Environmental Impact Assessment based on approved TOR by DOE, Environmental Management Plan (EMP), etc.	
	Depending upon location, size, and severity of pollution loads, projects/activities have been classified in ECR, 1997 into four categories: Green, Orange A, Orange B, and Red respectively, to nil, minor, medium, and severe impacts on important environmental components (IECs). Corresponding categories of road projects are based on:	
	 <u>Red Category</u> Considering the project construction activities, this project falls under the Red category. 	
Environment Court Act, 2010	The Environment Court Act, 2010, has been enacted to establish environmental courts in each administrative district of Bangladesh. This Act sets out policy for effective pursuance and completion of legal proceedings related to environmental crimes. Under this Act, the Director General of the DOE has the power to impose heavy penalties on industrial polluters who are dumping untreated wastewater into the environment or not operating their legally mandated ETPs.	According to this Act, government can take legal actions if any environmental problem or irregularities occurs due to any sub-project interventions of NBR, BLPA.
Forest Act 1927 (Amended 2000)	The Act empowers the government to regulate the felling, extraction, and transport of forest produce in the country.	Yes, sub-projects may include feeling of trees and social forestry.
Forest Product Transit Rule 2011	If it is necessary to remove or transport forest products from such government owned land which is not under the control of the forest department, approval has to be obtained by applying to the forest department in a prescribed form.	Yes, respective proponents may have to apply to the local forest department if any trees need to be cut on the premises of the sub-projects.
The EIA Guidelines for Industry (1997)	The EIA Guidelines is a handbook defining procedures for preparing EIAs and reviewing them, ready for the benefit of the development partners, EIA consultants, reviewers, and academicians.	The Guidelines provide a step- by-step methodology for the completion of EIAs.
Road Transport Act, 2018	The new Road Transport Act 2018 has finally come into effect at the start of November. After the long- standing Motor Vehicle Ordinance of 1983, the new Act introduced a myriad of updated laws added new definitions for what constitutes an offense. Most of the fines and punishments received significant bumps.	Yes, sub-projects of NBR and BLPA will use heavy vehicles, deploy drivers and operators of machineries.
Bangladesh Labor Law, 2006 (amended in 2013, 2015 and 2018)	It is a comprehensive law covering labour issues such as: conditions of service and employment, youth employment, benefits including maternal benefits, compensation for injuries, trade unions and industrial relations, disputes, participation of workers in company's profits, regulation of safety of dock	Compliance to provisions on employment standards, occupational health and safety, welfare and social protection, labor relations and social dialogue, and enforcement.

Act/Rules	Key Provisions and Purpose	Applicability
	workers, penalty procedures, administration and inspection. This Act pertains to the occupational rights and safety of factory workers and the provision of a comfortable environment for working. It also includes rules on registration of labourers, misconduct rules, income and benefits, health and fire safety, factory plan. The amendment of 2018 further ensured the occupational health and safety rights of the worker by replacing some of the clauses of 2006 law, such as: paid leave and associated facilities, parental leave etc.	Prohibition of employment of children and adolescents.
Bangladesh Labor Rules, 2015	Includes rules on registration of laborers, misconduct rules, income and benefits, health and fire safety, factory plan	Contractors to implement occupational health and safety measures
Bangladesh National Building Code (BNBC), 2020	The Bangladesh National Building Code (BNBC) sets out the constructional responsibilities according to which the relevant authority of a particular construction site shall adopt some precautionary measures to ensure the safety of the workmen. The BNBC also stipulates the general duties of the employer to the public as well as workers.	Yes, it is applicable for NBR sub- project components which includes construction of new office buildings, residential buildings, substation generator, laboratory, warehouse, data center, multistoried buildings, public plaza , landing centers, improvement of road etc.
Medical Waste (Management and Treatment) Rules 2008	The Government of Bangladesh promulgated the Medical Waste (management and processing) Rule, 2008 for processing and management of MW in Bangladesh. It was prepared through the active participation of MOHFW to manage medical waste and protect the environment properly. The Medical Waste (Management and Treatment) Rules 2008 forms the management base of all medical waste. The rules are applicable only to waste management facilities/operators, i.e., those involved in the transportation, treatment, and medical waste disposal. The law provides for guidance on the collections, storage treatment, and disposal of medical waste for management facilities/operators. The institutions or agencies involved in collecting, transporting, and storage have to obtain authorization from the Department of Environment. The existing Environment Conservation Act, 1995 and the Environment Conservation Rules, 1997 had no specific laws directly related to management of MW management. According to Bangladesh Environment Conservation Act wastes are classified under section 2(1) as "any liquid, solid and radioactive substance that is discharged, disposed or dumped which may cause adverse/ negative change to the environment." All these procedures were very general for all kinds of establishments and not specific for the Management of MW. The shortcoming has been addressed by the new medical waste rules, 2008. Broadly the rule has classified the medical waste (schedule-1) with examples and environment-friendly management technologies. It also contains suggestions for using different color bins (schedule-3) for segregation of medical –waste at source and symbols to be used on the packaging of medical waste (schedule-4) for transporting. In schedule -6, the rule specifies the standard Incineration/ Autoclaving,	According to these rules, the government can take legal actions if any environmental problem occurs due to project interventions.

Act/Rules	Key Provisions and Purpose	Applicability
	standard of liquid waste with permissible limits, standard of microwaving, standard for deep burial, and standard for radioactive waste treatment and disposal, along with other issues related to MWM. The new medical waste rule has urged for 'formation of authority within three months of proclamation. The authority will be in charge of all activities related to MWM of their area. The regulation specified for different (6 nos.) color bins to be used for segregation of varying MW along with the specification of the container, standard for operation of equipment, effluent and emission standards.	
The Water Supply and Sanitation Act (1996)	Regulates the management and control of water supply and sanitation in urban areas.	Yes, sub-projects of NBR and BLPA will include construction of water supply and sanitation facilities
The Ground Water Management Ordinance (1985)	Describes the management of ground water resources and licensing of tube wells	Yes, construction sites of the sub-projects may require deep tube wells for meeting up water use.
Bangladesh Wildlife (Protection and Preservation) Act 2012	The Act (Schedule 1 and 2) protects 1,307 species of plants and animals, including 32 species of amphibian, 154 species of reptile, 113 species of mammal, 52 species of fish, 32 species of coral, 137 species of mollusk, 22 species of crustacean, 24 species of insect, six species of rodent, 41 species of plant and 13 species of orchid. Of these, eight amphibian, 58 reptile, 41 bird, and 40 mammal species are listed as endangered in the IUCN Red Data Book (2000, updated in 2015).	Yes, some of the listed endangered species may be present in the sub-component areas.
Biodiversity Act, 2017	It provides for creating the National Committee and the Biodiversity Management and Surveillance Committees at local levels (i.e., Districts, Upazilas, Municipalities, and Unions). In general, all these committees are mandated to assist the Government in implementing the National Biodiversity Strategy and Action Plan (NBSAP) and visiting the biodiversity enriched areas in their respective territories; and monitoring the progress of implementation NBSAP.	Yes, all sub-project components need to include local city corporation committees, so that they can monitor project impact on the local biodiversity.
Public Procurement Rules (2008)	Applies to the procurement of goods, works, or services by any government, semi-government, or any statutory body established under any law; includes measures regarding the safety, security, and protection of the environment in construction works; requires contractors to take all reasonable steps to safeguard the health and safety of all workers on site, protect the environment on and off the site, and avoid damage or nuisance to persons or property of the public or others	The PPR (2008) will be followed during the procurement process of the subprojects
Rules for Removal of Wrecks and Obstructions in inland Navigable Water Ways (1973)	Rules for removal of wrecks and obstructions	Yes, if obstruct natural canals/rivers or any other natural water ways (includes seasonal water bodies).

Act/Rules	Key Provisions and Purpose	Applicability	
Acquisition and Requisition of Immovable Property Act of 2017 Right to Information Act,	The principal legal instrument governing land acquisition in Bangladesh is the Acquisition and Requisition of Immovable Property Act (ARIPA) of 2017. The ARIPA 2017 requires that compensation be paid for (i) land and assets permanently acquired (including standing crops, trees, houses); and (ii) any other damages caused by such acquisition. The Act also provides for the acquisition of properties belonging to religious organizations like mosques, temples, pagodas and graveyards if they are acquired for public interest. The Act makes provisions for ensuring free flow of	Relevant to the sub-project components of BLPA. In case of NBR sub-components no land acquisition is required but, if Land Acquisition (LA) and rehabilitation is required then NBR will duly prepare a LAP and Resettlement Action Plan (RAP) following the ARIPA 2017 requirement and ESS-5 of the World Bank. Yes, provision for public	
2009	information and people's right to information. The freedom of thought, conscience and speech is recognized in Bangladesh Constitution as a fundamental right and the right to information is an alienable part of it. The right to information Act ensures that transparency and accountability in all public, autonomous and statutory organizations and in private organizations run on government or foreign funding shall increase, corruption shall decrease and good governance shall be established.	information disclosure will be ensured in all phases of the project development life cycle.	
Bangladesh Water Act 2013	As per this Act, all forms of water (e.g., surface water, ground water, sea water, rain water and atmospheric water) within the territory of Bangladesh belong to the government on behalf of the people. Without prior permission issued by the Executive Committee (EC), no individuals or organizations will be allowed to extract, distribute, use, develop, protect, and conserve water resources, nor they will be allowed to build any structure that impede the natural flow of rivers and creeks.	Applicable if the infrastructure reconstruction/rehabilitation activities impede the natural flow of rivers, canals or any seasonal water bodies. In such cases prior permission from the EC will be required.	
The Noise Pollution Control Rules, 2006	The Noise Pollution Control Rules have been established to manage noise-generating activities which have the potential to impact the health and wellbeing of workers and the surrounding communities.	Applicable since minor to substantial noise emission is expected from project activity during construction phase under the different components.	
The Antiquities Act (1968)	Describes the preservation of cultural heritage, historic monuments and protected sites. It	It may be applicable to the sub- projects areas in case it identifies elements of cultural, historic and protected values.	
The Acquisition and Requisition of Immovable Property Act 2017 (ARIPA)	It is the principal legislation governing eminent domain land acquisition in Bangladesh. The Act requires that compensation be paid for: (i) land and assets permanently acquired (including standing crops, trees, houses); and (ii) any other damages caused by such acquisition. The Act also provides the acquisition of properties belonging to religious organizations like mosques, temples, pagodas, and graveyards if acquired for the public interest. The Ministry of Land (MoL) is the authorized government agency to undertake the process of land acquisition. The MoL partly delegates its authority in relation to land acquisition to the Commissioner at Divisional level and to the Deputy Commissioner at the District level. The Deputy Commissioners (DC) is empowered by the MoL to process land acquisition under the Act and pay compensation to the legal owners of the acquired property. Khas (government-owned land) should be acquired first when a project requires both Khas and private land. If a project requires only khas land, the land will be transferred through an inter-	The nature of the civil works related to the project will entail the land acquisition and subsequent economic and physical displacement. ARIPA 2017 defines the land acquisition process and contains pertinent information related to a compensation payment to titleholders.	

Act/Rules	Key Provisions and Purpose	Applicability
	ministerial meeting following the acquisition proposal submitted to DC or MoL. The Government of Bangladesh does not have a national policy on involuntary resettlement. The new Act of 2017 has incorporated specific provisions to address social and economic impacts that were not previously included in the 1982 land acquisition ordinance. Therefore, these provisions under the new law would reduce the gaps between the national legislative framework of the government and WB policies.	
Bangladesh Labor Act, 2006 (amended in 2013, 2015 and 2018)	The Act provides guidance on employer's extent of responsibility and workers' extent of rights to compensation in case of injury by accident while working. It also gives a general framework for Occupation Health and Safety (OHS), welfare, and working conditions of workers. A number of sections provide the duties of employers, including conditions of service and employment (sections 3-33), working hours and leave (sections 100-119), payment of wages (sections 120-137), determination of minimum wage (sections 138-149), and compensation for injuries to workers (sections 150-174). The Act also specifies provisions on maternity benefits (sections 45-50), health (sections 51-60), safety (sections 61-88), and labor welfare (sections 89-99). This is a comprehensive legislation and addresses	Yes, the policy with the relevant acts and rules are applicable to the sub-project activities of NBR which involves demolition, construction /re-construction/ renovation/ widening of customs house, training academy, buildings, roads and other utility infrastructures requiring labor from local and external areas. In BLPA components also have some activities will require labour from local and external areas.
	 three area- (i) Conditions of service and employment including wages and payment, the establishment of Wages Boards, employment of young people, maternity benefits, working hours and leave; (ii) Health, safety, hygiene, and welfare, and compensation for injury; (iii) Trade unions and industrial relations. The law applies to all "establishments" which are 	
	defined broadly to include, shops, hotels, restaurants, factories (though these must employ more than five laborer's), plantations, docks, transport services, construction sites, and "any premises in which laborers are employed for the purposes of carrying on any industry". It covers contractors (and its operations at construction sites) however it is not clear if the law applies to development project organizations which are "ad hoc" and with co-terminus staff with the project.	
Constitutional Rights of the Tribal People	The Constitution of Bangladesh ensures affirmative action for small ethnic communities and prohibits discrimination inter alia on the grounds of race, religion, or place of birth, Article 23A of which provides, "the State shall take steps to protect and develop the unique local culture and tradition of the tribes, minor races, ethnic sects, and communities." It also spells out in Article 28 (4), "nothing in this Article shall prevent the State from making special provision in favor of women or children or for the advancement of any backward section of citizens."	Applicable, under the component 1, for the implementation of the construction work in different land port locations.
National Disaster Management Policy, 2008	The National Disaster Management Policy defines the national policy on disaster risk reduction and emergency response management, and describes the	Applicable for component 4, CERC. Once CERC is triggered during the project

Act/Rules	Key Provisions and Purpose	Applicability
	 strategic policy framework, and national principles of disaster management in Bangladesh. The overall national objectives in this regard are to reduce the underlying risks by integrating disaster risk reduction approaches and climate change adaptation in all ongoing and future development plans, programmes and policies Enhancing professional skills and knowledge of key personnel on risk reduction, preparedness, warning and forecasting system, climate change risk reduction and post-disaster activities Strengthening mechanisms to build capacities for the Community and Institutions at all levels Community based Programming for risk reduction Promote and facilitate the incorporation of longer-term disaster risk reduction due to climate change into disaster management Promote livelihood strategies and options for poor that incorporates disaster management and risk reduction practices o Strengthen capacities for risk assessment for flood, cyclone, drought, river bank erosion, pest attacks, earthquake, epidemics, including assessment of climate change risk to establish and strengthen the systems and procedures for effective response management Strengthening national capacity for response management with emphasis on preparedness and support to disaster management committees at district, upazila and union levels Improving the early warning and community alerting system Strengthening search and rescue capabilities of relevant agencies Introducing an effective response management logistic system to handle different levels of emergency response 	implementation, a separate ES management will be followed.
National Plan for Disaster Management, 2021-25	management system National Plan for Disaster Management (NPDM) 2021- 25 is the revised version of NPDM 2015-2020 implemented by the Ministry of Disaster Management and Relief (MoDMR), relevant other ministries and departments coordinated. NMDP 2021-25 is prepared based on wider consultations with the relevant ministries, departments, donors, academic institutions, NGOs, research organizations, private sector and development partners.	Applicable for component 4, CERC.
	NPDM 2021-25 is prepared based on the four key principles of Disaster Risk Management, adopted from Sendai Framework for Disaster Risk Reduction	

Act/Rules	Key Provisions and Purpose	Applicability
	(SFDRR) and Standing Order on Disaster (SOD) as follows,	
	Preparedness to ensure that adequate arrangements are made at national, regional and at community levels to combat adverse situation.	
	Early warning and Alert to prepare effective preparation in order to save life, property, valuables from the emerging hazards.	
	Emergency Response in order to attend the requirements in the areas affected by any natural hazard.	
	Rehabilitation, Reconstruction and Recovery to ensure that the adverse situation can be addressed in order to return back to normal situation.	
	Funding for the Activity/program identified under this plan will be from the concerned ministries and agencies as appropriate. Non-government agencies,	
	donor and private sectors will also fund for program implementation.	

3.2 Applicable International Treaties Signed by the GoB

Bangladesh has signed most international treaties, conventions, and protocols on the environment, pollution control, biodiversity conservation, and climate change, including the RAMSAR Convention, the Bonn Convention on Migratory Birds, the Rio de Janeiro Convention on Biodiversity Conservation, and the Kyoto Protocol on Climate Change. An overview of the relevant international treaties signed by GoB is shown in Table 3.3.

Treaty	Year	Brief Description/Relevance to NBR/BLPA	
Paris Agreement (under UNFCC) (Paris)	2015	Global temperature rises this century well below 2 degrees Celsius above pre-industrial levels.	
Convention on Biological Diversity, commonly known as CBD	1992	Promote the sustainable use of its components; and encourage fair and equitable sharing of benefits arising from genetic resources.	
Cartagena Protocol on Biosafety to the Convention on Biological Diversity	2000	To help protect the environment and ensure the safe handling, transport and use of living modified organisms (LMOs)	
Nagoya Protocol on Access to Genetic Resources and the Fair and Equitable Sharing of Benefits Arising from their Utilization to the Convention on Biological Diversity	2010	Nagoya Protocol is a supplementary agreement to the CBD. It provides a transparent legal framework for the implementation of one of the three objectives of the CBD	
Protection of birds (Paris)	1950	Protection of birds in wild state Broadly applicable for birds in and around the project influence area; mitigation measures included in ESMP address potential impacts on birds as well.	
Ramsar Convention	1971	Protection of wetlands. Broadly applicable for wetlands in and around the project influence area; mitigation measure included in ESMP address potential impacts on wetlands and associated resources as well.	
Protocol on Waterfowl Habitat	1982	Amendment of Ramsar Convention to protect specific habitats for waterfowl. Broadly applicable for wetlands in and around the project influence area; mitigation measures included in ESMP address potential impacts on wetlands and associated ecological resources as well.	

Table 0.3: International Conventions, Treaties, and Protocols Signed by Bangladesh

Treaty	Year	Brief Description/Relevance to NBR/BLPA
World Cultural and Natural Heritage (Paris)	1972	Protection of major cultural and natural heritages. Not applicable since no major cultural or natural monuments are known to exist in the project influence area.
CITES convention	1973	Ban and restrictions on international trade in endangered species of wild fauna and flora. Not directly relevant to the NBR since the project does not involve in any international trade of endangered species of wild fauna and flora. General restrictions have however been included in the Environmental Code of Practice.
Bonn Convention	1979	Conservation of migratory species of wild animals. Broadly applicable to the migratory birds in and around the project influence area. Project activities are not likely to have any significant impacts on these species; precautionary measures have nonetheless been included in ESMP.
Prevention and Control of Occupational hazards	1974	Protect workers against occupational exposure to carcinogenic substances and agents. Broadly applicable to the construction and O&M activities under the project. Appropriate mitigation and protective measures will be included in the ESMP.
Occupational hazards due to air pollution, noise & vibration (Geneva)	1977	Protect workers against occupational hazards in the working environment. Broadly applicable to the construction and O&M activities under the project. Appropriate mitigation and protective measures will be included in the ESMP.
Occupational safety and health in working environment (Geneva)	1981	Prevent accidents and injury to health by minimizing hazards in the working environment. Broadly applicable to the construction and O&M activities under the project. Appropriate mitigation and protective measures will be included in the ESMP.
Occupational Health Services	1985	To promote a safe and healthy working environment, broadly applicable to the construction and O&M activities under the project appropriate mitigation and protective measures will be included in the ESMP.
Convention on oil pollution damage (Brussels)	1969	Civil liability on oil pollution damage from ships. Not applicable since no oil carrying cargos are involved in the proposed project.
Safety in use of chemicals during work	1990	Occupational safety of use of chemicals in the work place. Broadly applicable to the construction and O&M activities under the project. Appropriate mitigation and protective measures will be included in the ESMP.
Convention on oil pollution	1990	Legal framework and preparedness for control of oil pollution. Broadly applicable to the construction and O&M activities under the project. Appropriate mitigation and protective measures will be included in the ESMP.
UN framework convention on climate change (Rio de Janeiro)	1992	Regulation of greenhouse gases (GHGs) emissions. Broadly applicable to the construction and O&M activities under the project. Appropriate mitigation and protective measures will be included in the ESMP to minimize emissions of GHGs.
International Convention on Climate Changes (Kyoto Protocol)	1997	International treaty on climate change and emission of greenhouse gases. Broadly applicable to the construction and O&M activities under the project. Appropriate mitigation and protective measures will be included in the ESMP to minimize emissions of GHGs.

3.3 World Bank's Environmental and Social Framework (ESF)

All ESSs will be relevant to many of the program sub-components, especially those involving new or significant upgrades of infrastructures. The only ESS which is not considered relevant is ESS 9 as no resources will be channeled through Financial Intermediaries. WB's legal policies for Projects on

International Waterways (OP 7.50), and Project Disputed Areas (OP 7.60) are not relevant to the project. None of the sites are located on disputed territory and as well as no transboundary waterways would be affected by the project's activities. The overall environmental and social risk rating for the first phase of the Program is 'High', due to social risks and impacts from land acquisition and involuntary resettlement at the Bhomra and Benapole land port. The environmental risks are assessed as 'substantial' as the civil works will be carried out on existing sites without any environmentally sensitive receptors such as natural and critical habitats. Overall, the environment and social impacts from the civil works are expected to be manageable as these are confined to the current sites. the following table has been discussed the ESF/ESSs requirements along with that relevance to the sub-projects. If the requirements of Bangladesh law differ from those of ESF, the more stringent requirements will apply.

World Bank ESS Policies, Standards, Directives	Objectives	Requirements	Relevance to the sub-project/ project
ESS-1 Assessment and Management of Environmental and Social Risks and Impacts	Identify, assess, evaluate, and manage the environmental and social risks and impacts in a manner consistent with the ESF. Adopt differentiated measures so that adverse consequences do not fall disproportionately on the disadvantaged or vulnerable, and they are not disadvantaged in sharing development benefits and opportunities	E&S risk and impacts should be considered in the environmental and social assessment. The use and strengthening of the Borrower's ESF of the evaluation, development, and implementation of World Bank financed projects where appropriate. Relevant GoB Laws/ Regulation (a) ECA 1995 (b) ECR 1997 and EIA guidelines for Industries	Relevant. 01 (One) ESIA of Burimari landport of BLPA) have already been prepared and disclosed during the appraisal stage. This ESMF has been prepared; which will provide guidelines for screening of remaining sub-project components for environmental and social risks and based on the E&S screening results, further sub-project specific ESIAs and ESMPs will be prepared during the implementation of the project. This ESMF also provides recommendations on the capacity building of the implementing agencies.
ESS-2 Labor-and- Working- Conditions	Promote safety and health at work. Promote fair treatment, non- discrimination, and equal opportunity for project workers. Protect project workers, with particular emphasis on vulnerable workers. Prevent the use of all forms of forced labor and child labor. Support the principles of freedom of association and collective bargaining of project workers in a manner consistent with national law. Provide project workers with accessible means to raise workplace concerns.	Requirements for the Borrower to prepare and adopt labor management procedures. Provisions on the treatment of direct, contracted, community, and primary supply workers. Requirements on terms and conditions of work, non- discrimination, equal opportunity, and workers' organizations. Provisions on child labor and forced labor. Requirements on occupational health and safety, in keeping with the World Bank Group's Environmental, Health, and Safety Guidelines (EHSG). Relevant GoB Laws/Regulation a) Labor Law 2006 (Amendment 2013) b) Occupational Health and Safety Policy 2013 c) Public Procurement Rule 2008	Relevant. During the construction and operation of different infrastructures and roads, the project will involve the employment of direct workers and contracted workers. The project has developed a separate Labor Management Procedure (LMP), which covers the issues and concerns of laborers and workers employed/likely to be employed by the PIUs and the contractors. The salient points will be addressed in the respective ESIAs and ESMPs and appropriate requirements will be incorporated in Management of Contractors documents. A separate workers GRM will be

Table 0.4: WB ESS Requirements and Relevance to the Project

World Bank ESS Policies, Standards, Directives	Objectives	Requirements	Relevance to the sub-project/ project
Policies, Standards,	Promote the sustainable use of resources, including energy, water, and raw materials. Avoid or minimize adverse impacts on human health and the environment caused by pollution from project activities. Avoid or mitigate project-related emissions of short and long- lived climate pollutants. Avoid or minimize the generation of hazardous and non-hazardous waste. Minimize and manage the risks and impacts associated with pesticide use. Requires technically and financially feasible measures to improve efficient energy consumption, water, and raw materials and introduces specific requirements for	Requires an estimate of gross greenhouse gas emissions resulting from project (unless minor), where technically and financially feasible. Requirements for managing wastes, chemical and hazardous materials, and provisions address historical pollution. ESS- 3 refers to national law and Good International Industry Practice, in the first instance the World Bank Groups' EHSGs. Furthermore, the sub-projects are expected to be in line with standards which is more stringent (GoB legislation vs WBG EHSGs)	subproject's implementation (BLPA part)covering traffic safety and construction/operation of the warehouses of chemical storage. ESIAs for the three land ports will include guideline for developing Site-Specific Management plans, including LMP & OHS Relevant. The ESMF will assess the potential pollution impact and provide recommendations for systemic improvement of solid waste management including e- waste and general construction waste. The implementing agency NBR, and BLPA will ensure the execution of the waste management plans throughout the project implementing agencies will also ensure green and resilient design for reconstruction/renovation of sub- project infrastructure along with an action plan to achieve expected outcomes in having safe running water; functioning and clean toilettes with adequate sewage management systems, liquid waste processed before discharge.
ESS-4 Community-Health- and-Safety	water efficiency where a project has high water demand. Anticipate or avoid adverse impacts on the health and safety of project-affected communities during project life-cycle from routine and	Communities' exposure to increased noise, dust and construction material and waste, increase in traffic accidents and incidents, increase in labor	With respect to Pollution Management, based on past project experiences by BLPA, and NBR, the project will develop, as part of the ESA process, prevention and management measures to offset risks and impacts of pollution from potentiOal sources such as dust and emission from operation of hot-mix and batching plants, crushers, construction and haulage vehicles, material and spoil stockpile; effluents and wastewater from labor camps, construction camp; spillage or leakage during handling of chemical admixtures, hazardous materials like bitumen, high strength diesel, used oil, battery wastes etc.; and disposal of non- hazardous wastes (municipal wastes) generated during project implementation period. The ESS is relevant. In the NBR/BLPA sub-project components there is likely to be i) road excavation, use of vibratory equipment, construction debris

World Bank ESS Policies, Standards, Directives	Objectives	Requirements	Relevance to the sub-project/ project
	Promote quality, safety, and climate change considerations in infrastructure design and construction, including dams. Avoid or minimize community exposure to project-related traffic and road safety risks, diseases, and hazardous materials. Have in place adequate measures to address emergency events. Ensure that safeguarding personnel and property are carried out to avoid or minimize risks to the project-affected communities.	 and SEA/SH incidents etc. requires putting in place mitigation measures to manage CHS risks. Requirements on traffic and road safety, including road safety assessments and monitoring. Addresses risks arising from impacts on provisioning and regulating ecosystem service. Measures to avoid or minimize the risk of water-related, communicable, and non- communicable, and non- communicable diseases. diseases along with SEA/SH issues. Requirements to assess these potential risks associated with security personnel and review and report unlawful and abusive acts to relevant authorities. GoB Laws and Regulation a) National Road Transport Act b) ECR 1997 c) BLA 2006 d) Public Procurement Rule,2008 e) Water Act 2013 	construction; ii) high likelihood of direct exposure to increased construction related traffic and equipment especially at road sections traversing settlement area with limited carriageway/roadway width, and sensitive receptors such as schools, religious place, health center/hospitals; iii) high dust levels from earthworks/slope cutting, high noise and emission level from traffic congestion and idling of vehicles; and iv) influx of migrant workers could potentially cause local discomfort or potential conflicts with local people. Sub-project specific ESIAs and ESMPs for BLPA, and NBR with relevant mitigation measures and monitoring plan will be prepared for the construction/operation phase of the project; Considering the potential SEA/SH risks of the project interventions Life and Fire Safety (LF&S) measures, Emergency Response and Evacuation Plan, Capacity Building and Training measures for in-house staff in accordance with IFC LF&S good practices and relevant GRM (in accordance with the project level GRM outlines in the SEP) will be included in the ESMF and executed by the PIU. Also, this ESS will include the risks of COVID-19 and their respective initiatives to limit its spread.
ESS-5 Land-Acquisition- Restrictions-on- Land-Use-and- Involuntary- Resettlement	Avoid or minimize involuntary resettlement by exploring project design alternatives. Avoid forced eviction. Mitigate unavoidable adverse impacts from land acquisition or restrictions on land use by providing compensation at replacement cost and assisting displaced persons in their efforts to improve, or at least restore, livelihoods and living standards to pre- displacement levels or to levels prevailing before the beginning of project implementation, whichever is higher. Improve living conditions of poor or vulnerable persons who are physically displaced by providing adequate housing,	Applies to permanent or temporary physical and economic displacement resulting from different types of land acquisition and restrictions on access. It does not apply to voluntary market transactions, except where these affect third parties. Provides criteria for "voluntary" land donations, sale of community land, and parties obtaining income from illegal rentals. Prohibits forced eviction (removal against the will of affected people, without legal and other protection including all applicable procedures and principles in ESS5). Requires that acquisition of land and assets is initiated only after payment of compensation and resettlement has occurred. Requires community engagement and	A separate RPF has been prepared per requirements of ESS5. The land will be required for widening, up-gradation works in identified sub-projects and possibly rehabilitation works, curve/geometric improvements, blind spots, construction of markets and other infrastructures, etc. Hence impacts on land, private, and community-owned assets, including structures, trees, and crops within existing and proposed ROW, are likely. Physical and economic displacement, too, is very likely. The guideline provided in the RPF associated with this ESMF will be followed for this project to provide appropriate compensation to title and non- title holders.

World Bank ESS Policies, Standards, Directives	Objectives	Requirements	Relevance to the sub-project/ project
	access to services and facilities, and security of tenure. Conceive and execute resettlement activities as sustainable development programs.	consultation, disclosure of information, and a grievance mechanism. GoB Laws and regulation Acquisition and Requisition of Immovable Property Act, 2017	The sub-components/activities of NBR that concern this ESMF may not need any acquired land. Government owned land will be used for NBR components. Some amount of land acquisition for BLPA under subcomponent 2a will be needed. In case the sub- project components cause any adverse impacts/displacement to squatters/informal settlers, restoration plan shall be prepared and adopted as per the RPF prepared for the sub-project.
ESS-6 Biodiversity- Conservation and Sustainable Management of Living Natural Resources	Protect and conserve biodiversity and habitats. Apply the mitigation hierarchy and the precautionary approach in the design and implementation of projects that could impact biodiversity. To promote the sustainable management of living natural resources.	Requirements for projects affecting areas that are legally protected designated for protection or regionally/internationally recognized to be of high biodiversity value. The requirements for sustainable management of living natural resources, including primary production and harvesting, distinguish between small-scale and commercial activities. Provisions relating to primary suppliers, where a project purchases natural resource commodities, including food, timber, and fiber.	Site clearance activities for constructions will involve removing vegetation and felling of trees. In such cases, site-specific plantation plan will be prepared in addition to the ESMP to compensate loss of trees. However, proposed construction works likely to have no such significant impacts on the natural habitats nor cause harm to the biodiversity. No Protected Area have been identified during the project preparation. However, sub-projects ES screening will further investigate presence of flora/fauna species of particular concern and significant natural habitats. Presence of such PA, threatened species or natural habitats will be managed through appropriate mitigation measures following the ESS6.
ESS-7 Indigenous- Peoples/Sub- Saharan African Historically Underserved Traditional Local Communities	Ensure that the development process fosters full respect for affected parties' human rights, dignity, aspirations, identity, culture, and natural resource-based livelihoods. Promote sustainable development benefits and opportunities accessible, culturally appropriate, and inclusive. Improve project design and promote local support by establishing and maintaining an ongoing relationship based on meaningful consultation with affected parties. Obtain the Free, Prior, and Informed Consent (FPIC) of affected parties in three circumstances. Recognize, respect, and preserve the culture, knowledge, and practices of Indigenous	Applies when the Indigenous Peoples are present or have a collective attachment to the land, whether they are affected positively or negatively regardless of economic, political, or social vulnerability. The option to use different terminologies for groups that meet the criteria set out in the Standard. The use of national screening processes, providing these meet World Bank criteria and requirements. Coverage of forest dwellers, hunter- gatherers, pastoralists, and other nomadic groups. Requirements for meaningful consultation tailored to affected parties and a grievance mechanism. Requirements for a free, prior and informed consent process in three circumstances.	Not relevant. The screening found no small ethnic communities in the impact zones of any project sites.

World Bank ESS Policies, Standards, Directives	Objectives	Requirements	Relevance to the sub-project/ project
	Peoples and provide them with an opportunity to adapt to changing conditions in a manner and in a timeframe acceptable to them.		
ESS-8 Cultural-Heritage	Protect cultural heritage from the adverse impacts of project activities and support its preservation—Address cultural heritage as an integral aspect of sustainable development. Promote meaningful consultation with stakeholders regarding cultural heritage. Promote the equitable sharing of benefits from the use of cultural heritage.	Requires a chance finds procedure to be established. Recognition of the need to ensure peoples' continued access to culturally important sites and the need for confidentiality when revealing information about cultural heritage assets that would compromise or jeopardize their safety or integrity. Requirement for fair and equitable sharing of benefits from the commercial use of cultural resources. Provisions of archaeological sites and materials, built heritage, natural features with cultural significance, and moveable cultural heritage.	No significant cultural heritages have been identified during the initial screening. However, this ESMF has suggested a guideline to address the ESS8. In case of any chance findings, chance find procedures will be incorporated in the ESMP and chance find clauses will be incorporated in work contracts with contractors.
		Relevant GoB Laws/ Regulation (a) National Culture Policies (b) Antiques law 1968	
ESS-9 Financial- Intermediaries	Sets out how Financial Intermediaries (FI) will assess and manage environmental and social risks and impacts associated with the subprojects it finances. Promote sound environmental and social management practices in the subprojects the FI finance. Promote good environmental and sound human resources management within the FI.	Financial Intermediaries (FIs) to have an Environmental and Social Management System (ESMS) - a system for identifying, assessing, managing and monitoring the environmental and social risks and impacts of FI subprojects on an ongoing basis. FI to develop a categorization system for all subprojects, with special provisions for subprojects categorized as high or substantial risk. FI borrowers to conduct stakeholder engagement in a manner proportionate to the risks and impacts of the FI subprojects.	Not relevant as there is no financial intermediary involved.
ESS-10 Stakeholder- Engagement-and- Information- Disclosure	Establish a systematic approach to stakeholder engagement that helps Borrowers identify stakeholders and maintain a constructive relationship with them. Assess stakeholder interest and support for the project and enable stakeholders' views to be considered in project design. Promote and provide means for effective and inclusive engagement with project-affected parties throughout the project life-	Requires stakeholder engagement throughout the project life cycle, and preparation and implementation of a Stakeholder Engagement Plan (SEP). Requires early identification of stakeholders, both project-affected parties and other interested parties, and clarification on how effective engagement takes place. Stakeholder engagement to be conducted in a manner proportionate to the nature, scale, risks and impacts of the project and appropriate to	A standalone SEP has been prepared per ESS10. Relevant as the project will involve a wide variety of stakeholders during the project cycle that are associated with activities under other components of the project. The project will ensure: I) Relevant stakeholders for the project are correctly identified. II) Stakeholders have been consulted during the preparation of the SEP for the duration of the project.

World Bank ESS Policies, Standards, Directives	Objectives	Requirements	Relevance to the sub-project/ project
	appropriate project information is disclosed to stakeholders in a timely, understandable, accessible, and appropriate manner.	what is required for information disclosure and to achieve meaningful consultation. Project level GRM is required for all IAs. The GRMs will be equipped to deal with labor and SEA/SH related grievances. GoB Laws/Regulation No Specific Policy or Legislation identified	 (III) Stakeholders' engagement plan has been prepared to follow during the implementation of the project. (iv) Project specific GRM for all IAs has been suggested in the SEP. The GRMs has been equipped to deal with labor and SEA/SH related grievances.
World Bank's Guidance note on managing the risks of adverse impacts on communities from temporary project induced labor influx, 2016	The document provides guidelines to address issues and risks arising from influx of migrant labor leading to Sexual Exploitation and Abuse (SEA) and Sexual Harassment (SH) in civil works sites.		Applicable to all activities of project, as civil works are envisaged in the subprojects by BLPA/NBR. However, risks of SEA/SH will be moderate due to the use of local workers.
ESF/Safeguards Interim Note: Covid-19 considerations in construction/civil works projects.	This note was issued on April latest guidance as of this date (19 situation is rapidly evolv important to check whether resources have been issued. provide guidance to teams of addressing key issues associated the advice that has already be As such, it should be used in been provided to date.	Applicable to all activities of project during COVID-19 pandemic if it intensifies during the design, construction and operation of the project.	
General EHS Guidelines, April 2007, IFC	The General EHS Guidelines contain information on cross-cutting environmental, health, and safety issues potentially applicable to all industry sectors.		Yes
EHS Guidelines for Construction Materials Extraction, April 2007, IFC	The EHS Guidelines contain the that are considered to constru- extraction activities such as ag gravel, clay, gypsum, feldspar,	Yes	

3.4 Classification of the Project According to the Environment Conservation Rules (ECR) and Requirement for Environmental Clearance Certificate (ECC)

The legislation relevant for environmental assessment for ACCESS components are the ECA 1995 and the ECR 1997, and subsequent amendments. In order to set an illustrative directive for abiding by the Act, Bangladesh Government through the ECR 1997 and its subsequent amendments, as specified in rule 7(2), lists the different types of industrial projects into four categories namely, Green, Orange A, Orange B, or Red, based on severity of its potential environmental impacts. Environmental clearance can be granted at various tiers depending on the category of project to which an industrial activity belongs. The procedure and required documents for obtaining environmental clearance in favor of each category have also been presented by the DoE. As part of a government entity, BLPA and NBR of the ACCESS are obliged to abide by all these Acts and rules, in addition to other GoB regulations.

As per ECR 1997 and its subsequent amendments, due to the planned project interventions and the nature of activities, the ACCESS, Phase 1 in Bangladesh falls under Red category but in BLPA previous practice development all land ports related structures are fallen under Orange B and ESIA/IEE will be required. It is the responsibility of the PIUs i.e., BLPA, NBR to conduct ESIA/IEE in accordance with the ESMF and fulfilling the requirements of the ESF and get ECC from DoE. The respective PIUs will obtain Environment Clearance Certificate (ECC) from the Directorate General (DG) of Department of

Environment (DoE). Obtaining environmental clearance from DoE is a prerequisite for any construction works under this project.

The environmental clearance procedure for Red Category projects can be summarized as follows:

Application to $DoE \rightarrow Obtaining$ Site Clearance \rightarrow Applying for Environmental Clearance \rightarrow Obtaining Environmental Clearance \rightarrow Clearance Subject to Annual Renewal.

3.5 Gap Analysis of World Bank Requirements and National Laws

A gap analysis between WB's ESF and GoB Regulations was conducted as part of the E&S capacity assessment of the ACCESS considering the Overview Assessment of Bangladesh's Country Framework for Addressing Environmental Risks and Impacts of Development Projects (September 2021). The gap analysis results indicated the Bangladesh EIA System has a few material gaps with respect to the WB ESS1.

Foremost among these are: (i) Bangladesh national laws does not cover several issues relating to other WB ESSs; (ii) the stakeholder engagement during the ESIA study is almost non-existent or very limited, needless to say, that there is no requirement to engage stakeholders during construction; (iii) it does not emphasize the application of mitigation hierarchy in selecting mitigation measures; (iv) it recognizes only Initial Environmental Examination (IEE) and Environmental Impact Assessment (EIA) and does not provide for other assessment instruments, particularly Strategic Environmental Assessment (SEA), Regional Environmental Assessment (REA), Cumulative Impact Assessment (CIA); and, (v) it does not require analysis of alternatives and associated facilities.

GoB has also a few gaps with regards to standard ESIA process applied following GIIP, including but not limited to: (i) it does not provide any formal definition of the projects that require Environmental Clearance--the law only refers to "industry" and "industrial units"; (ii) the screening process is inadequate--there is no procedure or criteria for determining which category a project would fall into; and (iii) it does not have formal procedure for compliance monitoring and reporting. Although there are suggestions in the EIA Guidelines on these issues, the Guidelines do not address stringent requirements for regulatory enforcement. There are no direct requirements for all relevant ESSs (1-8 and 10) to be covered in the ESIAs processes and final Reporting including ESMPs and monitoring / supervision measures. Although, the EIA requirements lean heavily towards the environmental aspects as per GoB requirements, social issues are being incorporated increasingly in the recent assessments. Moreover, under regular circumstances, the ES due diligence of GoB does not include any direct requirements for labor and OHS management issues. There are no provisions to formulate Labor Management Procedures/Plans (LMP) in the current ESIA process of GoB. Another critical gap pertains to the lack of requirements for the preparation of project specific ESMPs. Social regulatory requirements do not require the preparation of Resettlement Action Plan (RAP) for the eminent domain land acquisition system. Gaps are remaining between the regulatory requirements of land acquisition system of the country and the ESS5 on Land Acquisition and Involuntary Resettlement in terms of identification of affected persons, compensation packages, participation of community groups of diverse interests and vulnerabilities.

3.6 Guidance Related to COVID-19

Due to the ongoing COVID-19 pandemic, World Health Organization (WHO) and Directorate General of Health Services (DGHS) provided guidelines for infection prevention and control under the Ministry of Health and Family Welfare. The government has incorporated the life-threatening novel corona virus in 'The Communicable Diseases (Prevention, Control and Eradication) Act, 2018'. With the notification of the gazette the government has a legal basis to take action against the people not following the government's direction that relates to COVID-19.

ESF/Safeguards Interim Note: Covid-19 considerations in construction/civil works projects by WB is applicable to all activities of project during COVID-19 pandemic. This note was issued on April 7, 2020, and includes links to the latest guidance as of this date (e.g., from WHO). Given the COVID-19 situation is rapidly evolving, when using this note it is important to check whether any updates to these external

resources have been issued. This interim note is intended to provide guidance to teams on how to support Borrowers in addressing key issues associated with COVID-19 and consolidates the advice that has already been provided over the past month. As such, it should be used in place of other guidance that has been provided to date.

ENVIRONMENTAL AND SOCIAL BASELINE

The environmental and social baseline is the existing status of environment and society around the proposed sub project sites. It has been analyzed through assessment of environmental components like air, water, land, noise, soil, etc. and environmental characteristics like physical, biological and socioeconomic status of the study area, within the 5 km buffer zone (excluding the Indian area) of the sub project sites. This ESMF does not include the baseline information, impacts and mitigation measures of the RHD part as detail ESIA will be prepared for that sub project.

Thus, this chapter is prepared mainly focusing on the BLPA, , and NBR sub components. The ESMF for all the components include a general summary of the project's environmental and social baseline. However, the ESMF recommends a more thorough assessment before executing the sub-projects. Because the design and location of the sites are more advanced, the clients will prepare a more detailed E&S baseline as part of the ESIA for those sub-projects.

No significant cultural heritages have been identified during the field visit in the three (03) land port areas. However, some minor homestead trees may need to be removed in the suggested places. The estimated land acquisition for BLPA under Component 1 is 120 acres (25 acres for Burimari, but 20 acres are government land, so only 5 acres will need to be acquired) and will have significant involuntary resettlement impacts on both legal and informal landowners, businesses, tenants, homesteads, residential and commercial buildings, particularly in Bhomra. For NBR under Component 2b, no land acquisition is expected, and there are no informal occupants.

4.1 Baseline Environmental Status Description

4.1.1 Physical Environment

4.1.1.1 Climate and Meteorology

Climate and meteorological changes are more or less similar throughout Bangladesh. But there are some certain differences which are sated below based on the project locations.

The Burimari land port area falls in northern part of the northern region representing extreme climatological cases e.g.; the temperature in the project area the mean maximum temperature is well above 32°C, whereas in winter, the mean minimum is below 10°C. The summer is dry, with a scorching westerly wind, but the rainy season is very wet, with 2,000 to 3,000 mm of rainfall (BMD, 2019 & Bangladesh Summary of Rainfall in for the period of 2017 & 2018, http://www.hydrology.bwdb.gov.bd/img_upload/ongoing_project/756.pdf).

The Benapole land port fall in south western part of Bangladesh where the annual rainfall varies from 1,500 to 1,800 mm. During the monsoon the temperature varies between 39.34°C and 35.59°C here but, the temperature drops below 9°C in winter. In the month of October to January, the wind speed shows lower value. In this season, it shows 4.67 to 5.14 ms⁻¹ wind speed and in the month of April to July the wind speed shows 6.27 to 8.2 ms⁻¹ in Jashore station. Humidity remains high in summer and is remains low in the winter (BMD, 2019).

The Bhomra land port lies in the extremes of the zones to the north are somewhat tempered in the south-west zone. Rainfall varies from 1,500 mm to 1,800 mm. During the monsoon, the temperature varies between 28°C and 38°C but falls below 10°C in winter. The highest and lowest values of rainfall are usually observed during the months of July (358 mm) and December (9 mm) respectively. As per Bangladesh National Building Code (BNBC), the basic wind speeds1considered for structural design for Satkhira is 207.36 kph. A significant fluctuation has been observed as relative humidity values start to increase from April-May due to the increase in atmospheric water vapors coupled with temperature rise.

4.1.1.1.1 Climate Risks and Projection

Burimari Land Port

Mean temperatures across Bangladesh are projected to increase between 1.4°C and 2.4°C by 2050 and 2100, respectively. As the Burimari land port is located in the Lalmonirhat district closest weather station which is in Rangpur, where Projected Max-Temperature Anomaly for 2020-2039 (Annual) is 0.770 c (Ref. Period: 1995-2014), SSP1-8.5) have been considered. This can have potential heat stress impacts on workers in the sub-project area.

Bhomra Land Port

The Projected Precipitation Anomaly for 2020-2039 (Annual) is 49.01mm (Ref. Period: 1995-2014), SSP5-8.5, Multi-Model Ensemble). This can have potential flooding/water logging issues in the subproject area. Bhomra land port is in Satkhira divisions, where Projected Max-Temperature Anomaly for 2020-2039 (Annual) is 0.440 c (Ref. Period: 1995-2014), SSP1-8.5). This can have potential heat stress impacts on workers in the subproject area.

Benapole Land Port

The Projected Precipitation Anomaly for 2020-2039 (Annual); Khulna, Bangladesh is 19.11mm (Ref. Period: 1995-2014), SSP5-8.5, Multi-Model Ensemble). There is no severe flooding issue. Benapole land port is located in the Jashore district of the Khulna division. The closest weather station is Jashore where Projected Max-Temperature Anomaly for 2020-2039 (Annual) is 0.35°C (Ref. Period: 1995-2014, SSP1-8.5). This can have potential heat stress impacts on workers in the sub-project area. The Projected Precipitation Anomaly for 2020-2039 (Annual) is 0.19mm (Ref. Period: 1995-2014), SSP5-8.5, Multi-Model Ensemble). This can have potential drought issues in the sub-project area.

Chattogram Custom House

The Projected Precipitation Anomaly for 2020-2039 (Annual); Chattogram, Bangladesh is 11.55mm (Ref. Period: 1995-2014), SSP5-8.5, Multi-Model Ensemble). There is no severe flooding issue. The closest weather station is Chattogram where Projected Max-Temperature Anomaly for 2020-2039 (Annual) is 0.55°C (Ref. Period: 1995-2014, SSP1-8.5). This can have potential heat stress impacts on workers in the sub-project area.

4.1.1.2 Physiography

The sub-project (Burimari land port) falls into the Old Himalayan Piedmont Plain, consisting of gently sloping ground at the foothills with colluvial and alluvial deposits deposited by rivers and streams from the hills. The entire sub-project area (Bhomra land port) is in Ganges Floodplain physiographic unit. The Ganges channel is constantly shifting within its active floodplain, eroding and depositing large areas of new char land each flood season, but it is less braided than that of the Brahmaputra-Jamuna. The sub-project area (Benapole land port) is part of the physiographic unit Ganges River Floodplain. The active floodplain of the Ganges and the adjoining meander floodplain are comprised the Ganges River Floodplain.

4.1.1.3 Hydrology

Burimari land port is located beside the Dharla river, whereas the Bhomra land port is located beside the Ichamati river and for the Benapole land port, there is no waterbody adjacent to the land port area. Tap water and water collected from tube wells are the main sources of drinking water. Benapole land port lies beside Betna river and there is a water body, pechor baor lies beside the project area. The minimum and maximum water level of the Betna river is 56.69 m (2008) and 60.89 (2017). These data have been collected from BWDB. Ichamati river is located 3 km far from the Bhomra land port, and majority of the river falls in India, thus, the sub-project has no direct impact on the river.

4.1.1.4 Topography

The Burimari land port sub-project area mainly comprises plain agricultural land and is almost flat. In the central position, the elevation stands range between 30 -75 m a.m.s.l. The elevation of Burimari is 62 meters. Bhomra land port located in the south-west hydrological zone of the country, which is characterized by low/very low average elevation. Digital Elevation Model (DEM) infers that the Reduced Levels (RLs) inside the Bhomra Land port site vary from 1.80 to 2.60 m, PWD (from Mean Sea Level), with average RL of around 2.40 m, PWD. From the DEM it is found that around 65% lands of the areas have elevation between 1.8 to 2.1 m, PWD. Benapole is a land with mixed topography. The vegetation cover most of the sub project area. Then the commercial and homestead area covers most places. Waterbody and barren land cover less area comparing to others. The Homestead and Commercial area take places about 23% and 20%. And barren land covers 1% of the sub project area.

The subproject site (NBR part) lies under Agro Ecological Region (Zone)-23, Chattogram Coastal Plain.

4.1.1.5 Wind Hazard/Cyclone & Seismicity

The project areas are not subject to wind hazard or cyclones and no recent record have been found which may indicate the project areas are subject to wind hazard. The Burimari land port falls under Zone 3 having severe seismic intensity whereas Bhomra and Benapole land port areas fall under Zone 1 & 2 respectively.⁶ Bhomra land port is located inside the Faridpur Trough, which is situated adjacent to the Hinge Zone, and is characterized by a general gravity-low with the development of Neogene sequence. Therefore, it can be inferred that both in consideration of seismicity and stratigraphy, Bhomra Land port site falls on a relatively safer (seismically quiet and tectonically stable) side. The subproject area in Chattogram, under NBR fall in zone 2.

4.1.1.6 Solid Waste Management

Waste management practice is absent in all three land ports and as per the consultation, survey and secondary data it is being confirmed that at present the respective pourashava or municipality van or truck have been collecting the wastes from the land ports and being dumped in the designated areas. But the waste collection bins are not sufficient causing nuisance and odor. For the NBR part, the development activity will be undertaken within the existing facilities and at present the waste management of the subproject area is connected to the central waste management system run by the city corporation.

4.1.1.7 Environmental Quality

Environmental Quality Test have been performed at the three land ports for air, noise, surface water, groundwater and soil quality. No environmental quality assessment has been carried out in the custom house and training academy of NBR, as the development activity will occur within the existing facilities. Result tables are presented below.

Parameters	PM _{2.5}	PM ₁₀	SO ₂	NO _X	СО	O ₃	voc
Location & Sample ID	µg/m³	µg/m³	µg/m³	µg/m³	ppm	µg/m³	ppm
Burimari Land Port							
Beside Dharala River (AAQ_01)	53.49	88.65	63.87	47.77	1	0.56	32.67
North side of BGB Camp (AAQ_02)	61.34	97.54	58.65	45.54	1	0.52	38.43
Zero Point Bazar Area (AAQ_03)	73.21	141.03	72.32	56.98	3	0.68	57.35

Table 0.1:	Ambient	Air q	uality	test	Results

⁶ BNBC, 2020 (gazette)

Parameters	PM _{2.5}	PM 10	SO ₂	NO _x	со	O ₃	voc
Location & Sample ID	µg/m³	µg/m³	µg/m³	µg/m³	ppm	µg/m³	ppm
Bhomra Land Port							
Beside BGB Camp (AAQ_01)	56.20	105.32	65.30	49.65	2	38.93	48.93
Near Sub-Director's Office (AAQ_02)	57.59	120.29	62.15	37.39	<2	37.35	51.72
Lakshmidari Bazar Area – West side (AAQ_03)	43.77	88.94	35.73	39.43	<1	38.75	32.71
Near C&F Agent Association (AAQ_04)	35.41	73.73	41.55	43.66	<1	36.73	41.52
Lakshmidari Bazar Area – East side (AAQ_05)	35.37	70.77	29.39	36.33	<1	37.44	44.81
Benapole Land Port							
Starting Point of 3.36 Acre (East side) (AAQ_01)	69.73	147.69	85.77	67.11	2	63.26	57.36
Boro Anchra Aaam Bagan (AAQ_02)	32.84	68.96	57.37	51.84	<1	45.38	47.53
In front of Brac School, Gatipara (AAQ_03)	37.33	81.73	45.38	36.85	<1	29.68	31.92
Gatipara (West Side) (AAQ_04)	35.51	77.30	37.15	34.71	<1	28.71	27.98
Purbo Bhavarber (100 Acre East Side) (AAQ_05)	53.76	110.57	51.57	49.35	1	43.61	43.42
Near Taltola BGB Checkpost, Gatipara (AAQ_06)	59.76	93.76	67.61	68.74	2	49.66	49.72
Bangladesh Standard	65	150	365	100	9	157	NYS
WHO Standard	25	50	20	40	10	100	NYS
Duration	24	24	24	Annual	8	8	8

From the above result table, it is found that the parameters are within the national standard but exceed the Who standard except CO and O_3 . The dust particles are also found within the range except some locations due to the existing traffic volume.

				Day 1	Fime	Noise	Night	Time	Noise	
Sample ID	Sample Location	GPS Land Use Location Category S		Start	End	Level (dBA) (LAeq)	Start	End	Level (dBA) (LAeq)	
Burimari I	Burimari Land Port									
NM_01	North Side of BGB Camp	26.405437°N 88.923273°E	Residential	03:00 pm	04:00 pm	58.76	09:00 pm	10:00 pm	59.76	
NM_02	Zero Point Bazer Area	26.404541°N 88.925656°E	Commercial	12:00 pm	01:00 pm	71.60	09:05 pm	10:05 pm	58.80	
NM_03	Beside Darala River	26.406051°N 88.931064°E	Residential	10:00 am	11:00 am	50.56	09:03 pm	10:03 pm	45.20	
NM_04	BGB Check post 02	26.406898°N 88.923831°E	Residential	11:00 am	12:00 pm	71.00	09:15 pm	10:15 pm	48.16	
NM_05	BGB Check post 01	26.405292°N 88.924887°E	Commercial	10:00 am	11:00 am	77.30	09:27 pm	10:27 pm	61	
NM_06	Near Burir Hotel	26.403220°N 88.927400°E	Mixed Area	03:00 pm	04:00 pm	71.7	09:00 pm	10:00 pm	67.20	
Bhomra L	and Port									
NM_01	Beside BGB Camp	22.688936°N 88.953248°E	Commercial	11:00 am	12:00 pm	59.2	09:45 pm	10:45 pm	48.78	
NM_02	Near Sub- Director's Office	22.669078°N 88.958541°E	Commercial	10:40 am	11:40 am	55.9	10:20 Pm	11:20 Pm	48.80	
NM_03	NM_03 Lakshmidari Bazar 22.669707°N Area-West side 88.951570°E		Residential	10:57 am	11:57 am	51.2	09:10 Pm	10:10 Pm	40.15	
NM_04	Infront of 2nd gate of Land port	22.669076°N 88.950726°E	Commercial	01:16 pm	02:16 pm	62.3	10:15 pm	11:15 pm	41.02	

Table 0.2: Noise level measurement

				Day ⁻	Fime	Noise	Night	Time	Noise
Sample ID	Sample Location	GPS Location	Land Use Category	Start	End	Level (dBA) (LAeq)	Start	End	Level (dBA) (LAeq)
NM_05	Near C&F Agent Association	22.668011°N 88.956165°E	Commercial	10:05 am	11:05 am	50.3	10:08 pm	11:08 pm	47.6
NM_06	Lakshmidari bazar-East side	22.670193°N 88.955699°E	Residential	09:50 am	10:50 am	46.3	09:15 Pm	10:15 Pm	39.5
NM_07	Lakshmidari Middle	22.670162°N 88.954514°E	Residential	11:15 am	12:15 pm	48.1	10:20 Pm	11:20 Pm	35.1
NM_08	Bhomra Purba Para	22.667680°N 88.958818°E	Residential	10:05 am	11:05 am	53.5	09:03 Pm	10:03 Pm	37.5
NM_09	Infront of Near C&F Agent Association	22.668764°N 88.954891°E	Commercial	11:20 am	12:20 pm	60.7	09:14 Pm	10:14 Pm	50.1
NM_10	BGB Checkpost	22.669308°N 88.947779°E	Mixed Area	10:10 am	11:10 am	56.5	09:15 pm	10:15 pm	45.4
Benapole	Land Port								
NM_01	Starting Point of 3.36 Acre (East Side)	23.039333°N 88.890369°E	Mixed	11:30 pm	12:30 pm	69.58	09:00 pm	10:00 pm	61.50
NM_02	Near Railgate BGB CheckPost	26.037918°N 88.885063°E	Mixed	02:30 pm	03:30 pm	67.89	10:45 pm	11:45 pm	56.80
NM_03	Boro Anchra Aaam Bagan	26.035920°N 88.885228°E	Residential	04.00 pm	05.00 pm	46.23	10:00 pm	11:00 pm	41.22
NM_04	In front of Brac School, Gatipara, Benapole	23.031384°N 88.883885°E	Residential	10:20 am	11:20 am	50.62	09:30 pm	10:30 pm	40.31
NM_05	Gatipara (West Side)	23.031226°N 88.881695°E	Residential	10:15 am	11:15 am	53.83	09:20 pm	10:20 pm	37.82
NM_06	Purbo Bhavarber (100 Acre East Side)	23.040277°N 88.912336°E	Residential	10:45 am	11:45 am	62.96	09:15 pm	10:15 pm	49.82
NM_07	Pacchim Bhavarber (100 Acre West Side)	23.040277°N 88.912336°E	Residential	04.15 pm	05.15 pm	57.86	10.45 pm	11.45 pm	47.72
NM_08	Gatipara (East Side)	23.030025°N 88.883579°E	Residential	03.40 pm	04.40 pm	59.28	9.00 pm	10.00 pm	46.82
NM_09	Bhavarber Moddo 23 030075°N		Residential	11.00 am	12.00 pm	51.29	11.00 pm	12.00 am	43.29
NM_10 Notes	NM_10 Near Taltola BGB 23.0342 Checkpost (Gatipara) 23.0342		Commercial	10.00 am	11.00 am	65.93	9.20 pm	10.20 pm	53.04

<u>Notes</u>

Land use category is based on the classification provided in the Noise Pollution Control Rules (2006)

• The sound level standards for the commercial area are 70 at day and 60 at night.

• The sound level standards for the mixed area are 60 at day and 50 at night.

• The sound level standards for the residential area are 55 at day and 45 at night.

Noise Level is the average noise recorded throughout the monitoring period

The result table suggest that due to the existing traffic, the noise levels have exceeded the national standard at several sampling locations.

		Burimar	i Land Port	I	Bhomra Land P	ort		Benapole	Land Port	Pond Water (I Boro Anchra (I 10.21 27.5 236 216 3.65 339 -202 90 350 12.5	
		SW 01	SW 02	SW 01	SW_02	SW_03	SW 01	SW 02	SW_03	SW 04	Standards
		River Water	Pond Water	Pond Water	Pond Water	Pond Water	Pond Water	Pond Water	Pond Water	Pond	for Inland Surface
Parameters	Unit	Dharala River	Jholmohol / Adjacent to the Burimari Zero Point Bazar	Bhomra Purba Para	Lakshmidari village	Lakshmidari village (East side)	Bhavarber Moddo Para	Beside MP Market, Boro Anchra	Gatipara West Side	Anchra	Water** (Best fishing practice)
pH*	-	9.7	13.5	8.98	8.18	8.4	8.08	8.33	8.10		6.5-8.5
Temperature	°C	23.7	24.7	21.9	22.6	22.2	22.16	21.95	22.33	27.5	20-30
Electricity Conductivity	µs/cm	335	420	14.44	14.21	14.38	394	377	321	236	NYS
Salinity		155	205	8.5	8.36	8.37	156	174	163	216	
Dissolved Oxygen (DO)	mg/l	9.3	7.7	3.4	8.2	7.5	6.8	6.9	7.1	3.65	5 or more
Total Dissolved Solids (TDS)*	mg/l	206	285	9.50	9.36	9.45	283	267	231	339	NYS
Oxidation- Reduction Potential (ORP)	mg/l	- 241	-330	- 132.5	-141.4	-100.9	- 83.8	-97.57	-86.63	-202	NYS
Biological Oxygen Demand (BOD ₅)	mg/l	6	8	11	14	13	19	12	18	90	0.2
Chemical Oxygen Demand (COD)	mg/l	14	17	42	77	52	93	47	74	350	4.0
Iron (Fe)	mg/l	<0.5	<0.5	0.32	5.3	2.6	5.7	< 0.5	1.3	12.5	NYS
Chloride (Cl⁻)	mg/l	<10	<10	15.0	12.5	12.5	< 10	< 10	12.5	< 10	NYS
PO42-	mg/l	<0.1	<0.1	0.43	0.22	0.39	< 0.1	< 0.1	< 0.1	< 0.1	10
SO4 ²⁻	mg/l	<10	19.2	22	24	45	12	14	13	78	400

Table 0.3: Surface Water Quality Test Result

		Burimar	i Land Port	I	Bhomra Land P	ort	Benapole Land Port				
		SW_01	SW_02	SW_01	SW_02	SW_03	SW_01				Standards
		River Water	Pond Water	Pond Water	Pond Water	Pond Water Pond Pond Pond Pond Pond		Pond Water	for Inland		
Parameters	Unit	Dharala River	Jholmohol / Adjacent to the Burimari Zero Point Bazar	Bhomra Purba Para	Lakshmidari village	Lakshmidari village (East side)	Bhavarber Moddo Para	Beside MP Market, Boro Anchra	Gatipara West Side	Pond Water Boro Anchra	Water** (Best fishing practice)
Total Suspended Solids (TSS)	mg/l	15	17	59	308	73	230	48	57	226	NYS
Hardness	mg/l	48	63	0.20	2.32	0.63	0.28	0.00	0.06	0.24	10
Turbidity	NTU	<10	<10	6.18	25.1	49.5	14.3	< 5	20.7	28.6	10
Oil & Grease	mg/l	<0.5	<0.5	<0.5	<0.5	<0.5	< 0.5	< 0.5	< 0.5	< 0.5	10

*Onsite Test

Table 0.4: Groundwater Quality Test Result

		Burimari	Land Port	BI	homra Land	Port		Benap	ole Land Port		
		GW_01	GW_02	GW_01	GW_02	GW_03	GW_01	GW_02	GW_03	GW_04	
Parameters	Unit	Tube well Water	Tube well Water	Tube well Water	Tube well Water	Tube well Water	Pump Water			Standards for Potable	
		Infront of BGB Check post 02	Adjacent to Zero Point Bazar Area	Bhomra Purba Para	Lakshmi dari Bazar	Near BGB Camp	Bhavarber Moddo Para	Purbo Bhavarber (100 Acre East Side)	Near MP Market, Boro Anchra	Gatipara (West Side)	Water
pH*	-	6.73	8.65	7.22	7.44	8.65	7.43	7.58	7.40	7.54	6.5-8.5
Temperature	°C	27.2	26.5	22.5	24.8	26.5	25.16	23.72	23.11	23.94	20-30
Electricity Conductivity	µs/cm	124	365	14.23	13.6	365	212	254	273	323	NYS
Salinity		52.1	174	8.37	7.99	174	38.32	59.48	47.28	67.75	NYS
Total Dissolved	mg/l	73.5	230	9.38	8.98	230	121	74	117	154	5 or more

		Burimari	Land Port	BI	homra Land	Port		Benap	ole Land Port		
		GW_01	GW_02	GW_01	GW_02	GW_03	GW_01	GW_02	GW_03	GW_04	
Parameters	Unit	Tube well Water	Tube well Water	Tube well Water	Tube well Water	Tube well Water	Pump Water	Tube well Water	Tube well Water	Tube well Water	Standards for Potable
		Infront of BGB Check post 02	Adjacent to Zero Point Bazar Area	Bhomra Purba Para	Lakshmi dari Bazar	Near BGB Camp	Bhavarber Moddo Para	Purbo Bhavarber (100 Acre East Side)	Near MP Market, Boro Anchra	Gatipara (West Side)	Water
Solids (TDS)*											
Oxidation- Reduction Potential (ORP)	mg/l	-0.9	-84.2	48	-50.2	-84.2	-47.1	-58.9	-47.9	-56.4	NYS
Arsenic	mg/l	< 0.02	<0.02	< 0.02	< 0.02	< 0.02	< 0.02	< 0.02	< 0.02	< 0.02	NYS
Iron (Fe)	mg/l	<0.5	<0.5	<0.5	<0.5	0.5	3.4	4.0	11.9	2.3	0.2
Chloride (Cl-)	mg/l	<10	<10	30	25	25	< 10	< 10	< 10	< 10	4.0
PO4 ²⁻	mg/l	< 0.1	<0.1	<0.1	<0.1	<0.1	0.42	0.27	0.29	0.21	NYS
NO ₃ -	mg/l	<5	<5	<5	<5	<5	< 5	< 5	< 5	< 5	NYS
Manganese	mg/l	<0.5	<0.5	0.2	0.3	0.5	0.2	0.1	0.8	0.2	10
Total Coliform	mg/l	0	0	0	0	0	0	0	0	0	400
Fecal Coliform	mg/l	0	0	0	0	0	0	0	0	0	NYS
Color	mg/l	<5	<5	<5	<5	<5	< 5	< 5	< 5	< 5	10
Odor	mg/l	Odorless	Odorless	Odorless	Odorless	Odorless	Odorless	Odorless	Odorless	Odorless	10

*Onsite Test

pH in surface water has exceeded the national standard for some sampling location which may be due to the water being used for washing of dishes as well as washing cloths etc. which add to the increase alkalinity of these water bodies. In groundwater samples the iron and DO concentration are found higher than the national standard. High iron in water leads to an overload which can cause diabetes, hemochromatosis, stomach problems, and nausea. It can also damage the liver, pancreas, and heart. Availability of iron (Fe) does not depend on the type of water sources, but it depends on the aquifers or water table. If the aquifer contains Fe, then the tube-well water will contain Fe or vice versa. These higher Fe concentrations found in the study area may be harmful for those families who are consuming the water from these sources on regular basis. Thus, to overcome this problem the consumers should not drink these higher amounts of Fe, and they should find other sources or replace the tube-well or treat the water before drinking and other domestic and household purposes. Moreover, the chloride concentrations are found to be higher than the national standard level. However, based on the potential for undesirable tastes at concentrations above this level, and the increased risk of corrosion of pipes.

4.1.2 Biological Environment

The project areas are mostly in coastal regions having mostly rural homestead and roadside vegetations and no threatened species is found within the sub-project areas.

4.1.2.1 Flora

Since the sub-project regions are partly rural, much of the rural vegetation remains intact. Herbs, shrubs, and trees are among the many types of vegetation. The sub-projects are not likely to harm terrestrial flora because its activities have been substantially similar to those in the area over the last few decades. The ecological survey was conducted in two ways; i) Transect walk along the project intervention area ii) Quadrate method on a sample basis.

Homestead Vegetation

In Burimari land port area, common plants found in the backyards are *Mangifera indica, Spondias pinnata, Aegle marmelos, Averrhoa carambola* etc. In Bhomra land port, common homestead vegetation includes *Mangifera indica, Elaeocarpus robustus, Zizyphus mauritiana, Tamarindus indica, Musa acuminata, Swietenia macrophylla* etc. In the Benapole land port area, the homestead vegetations are more or less same than that of the Bhomra land port area. There are two ponds, inside the sub-project area of Chattogram Custom House. There may have some aquatic flora and fauna in the ponds. There are different types of trees on the proposed training academy site in Chattogram. The trees are mainly: Mehagoni and Acacia and some others. Therefore, these issues should be taken into consideration while making ESIA and ESMP so that the pond water is not contaminated and the plants and animals inside the pond are not disturbed during construction and operation phases. There may be a possibility of cutting down significant number of trees before construction. Therefore, this important factor must be taken into consideration while preparing ESIA and ESMP.




Figure 0.1: Homestead Vegetation of the Subproject Areas

Roadside Vegetation

Terminalia arjuna (Arjun), *Lannea coromandelica* (Jiol), *Delonix regia* (Krishsachura), *Tectona Grandis* (Segun) etc., are found as the most common roadside plantation in Burimari Land Port area. In Bhomra land port are, *Swietenia macrophylla* (Mahogony), *Dalbergia sissoo* (Shisoo), Cocos nucifera (Narikel) etc. are found as most common roadside plantation. *Terminalia arjuna* (Arjun), *Lannea coromandelica* (Jiol), *Delonix regia* (Krishsachura), *Tectona Grandis* (Segun) etc. are found as most common roadside plantation in Benapole land port area.



Figure 0.2: Roadside Vegetation of the Subproject Areas

Approximately 100, 1200, and 250 trees will need to be cut off in Burimari, Bhomra, and Benapole land port areas, respectively, to implement the subprojects.

4.1.2.2 Fauna

Burimari Land Port

Avifauna like Gugu/Dove (*Streptopelia chinensis*), Paira/Pigeon, Doyal (*Magpie Ribbon*), House sparrow/Choroi, Parrot/Tiya, Crow (*Corvus splendens*), Myna/Shalik, Babui/Baya Weaver (*Ploceus philippinus*), Dhooli Bawk, Sarosh/Eastern Great Egret (*Ardea modesta*), Kaali Bawk, Machranga/Kingfisher (*Halcyon smyrensis*), Duck (*Anatidae anatinae*), Dhar Bawk/Egret, Konch Bawk/Pond Heron (Ardeola Arayii) are found in the study area. Apart from these, as per discussion with local people, a few migratory birds also visit the port site.

Bhomra Land Port

As per discussion with local people, it was learned that fox is found in bushy areas, but none were spotted during the visit. In the forested or bushy area forest wild animals like Fox, Wild Cats, Kath Biral, Rabbits et were found. Crow (*Corvus splendens*), House sparrow/Choroi, Avifauna like Ghughu/Dove (*Streptopelia chinensis*), Paira/Pigeon, Doyal (*Magpie robin*), Parrot/Tiya, Sarosh/Eastern Great Egret (*Ardea modesta*), Duck (*Anatidae anatinae*) are found in the study area. Apart from these, as per discussion with local people, few migratory birds also visit port site.

Benapole Land Port

As per discussion with local people, it was learned that fox is found in bushy areas, but none were spotted during the visit. In the forested or bushy area forest wild animals like Fox, Wild Cats, Otter/Udbiral (*Lontra Canadensis*), Kat Biral, Rabbits et were found.

Detail assessment have already been done for Burimari land port and same will be followed for the other two (02) land ports in Benapole and Bhomra and incorporated in the respective ESIAs.

Chattogram Custom House and VAT Training Academy

Some small mammals like squirrels, small birds like butterflies, grasshoppers etc. and some insects are found in the sub project area. A detailed assessment of flora and fauna species with reference to the IUCN categories needs to be carried out during the preparation of the sub-project ESIA.



Burimari Land Port

Bhomra Land Port

Figure 0.3: Faunal Species in the Subproject Area

4.1.3 Socio-Economic Environment

4.1.3.1 Demography

The survey team interviewed 50 households (HHs) across Burimari land port project area. Gender Ratio of male/female was close to 1.214. The 50 sample households have 237, consisting of 130 male and 107 female. Household members with average household size of 3 meaning that the sample households in

Burimari, had larger household size than national average 4.4 and that of 145 PAP households 4.29. Among the sample households (total 50 samples), 21.5% are males above age 45, and 21.4% are females above 45%. The average age of each HH is approximately 28.86 years, with maximum age being 80 years for male and 70 for female.

In the case of Bhomra land port area, the 190 sample households have 893 household members with average household size of 4.70 meaning that it has larger household size than national average 4.4 and that of 145 PAP households 4.29. Out of 190 respondents 140 are men and 50 are women, 35.3% are adult male, 34.6% are adult female, 15.7% are boys and 14.4% are girls. Sex Ratio of male/female is very close to 1.0.

Benapole land port is situated under Sharsha upazilla. Area of the Sharsha upazilla is 336.39 sq. km (BBS, 2011). Population density of Sharsha Upazila and of Jessore Sadar was 4247 and 14765 respectively. Sex Ratio of male/female was very close to 1.0 (1.023 in the Upazila, and 1.02 in Jessore Sadar).

For NBR part, the customs buildings are situated in Chattogram, with a population of 25,81,643. In 2011, male to female ratio for Chattogram was 96.1 males per 100 females. Male to female ratio of Chattogram fell gradually from 105.6 males per 100 females in 1991 to 96.1 males per 100 females in 2011.

Table 0.5: Demographic Information of the sub-projects area (BLPA)

(Household-wise Sex Disaggregation)

Districts	нн	Individuals residing in the HH	Male	Female
Burimari	50	237	130	107
Bhomra	251	1007	479	528
Benapole	376	1591	806	785

(Household-wise Family Size)

Family Size (Number of Members)	Aggregate	Burimari
Burimari Land Port		
Ν		237
Up to 3	145	145
4 to 6	78	78
>6	14	14
Bhomra Land Port		
Ν		251
Up to 3	85	85
4 to 6	155	155
>6	11	11
Benapole Land Port		
Ν		376
Up to 3	138	138
4 to 6	201	201
>6	37	37

(Area wise Vulnerability)

	Mean [1]	0-45	46-60	>60 (Vulnerable category)	Min	Max		
N				237				
Burimari	28.86	186	32	19	1	80		
Male	28.72	102	15	13	1	80		
Female	29.05	84	17	6	1	70		

N	1007							
Burimari	38.63	809	137	61	0	95		
Male	38.27	381	59	39	1	95		
Female	34.06	428	78	22	0	80		
N		1591						
Benapole	28.73	1295	210	86	0	105		
Male	28.63	654	104	48	0	95		
Female	28.83	641	106	38	0	105		

4.1.3.2 Literacy

Literacy rate of sample respondents was 44.6% in Burimari union including 47.9% male and 41.2% female. The literacy rate is increasing with time due to positive change after 2011 as the literacy rate of Burimari was close to that of the national average (51-52%). For Bhomra land port area, literacy rate of sample respondents was 54.1 in Bhomra Upazilla including 53.7% male and 49.2% female. Literacy rate is increasing with time due to positive change after 2011 as literacy rate of Bhomra was close to that of national average (51, 52%). it was revealed that highest proportion (30.34%) of the affected household members can only sign own name followed by less than junior school passed (17.24%), primary school passed (9.66%), HSC passed (8.97%), SSC passed (8.97%), less than SSC (7.59%), masters (4.83%) and 2.07% college graduates. For Benapole land port area, literacy rate and educational institutions Average literacy 51.29%; male 56.15%, female 46.09%.

Table 0.6: Literacy Rate (%) of the sub project Area (BLPA)

	Literacy Rate (%)				
Reference Area	Both Sex Male Female				
Burimari	44.6	47.9	41.2		
Bhomra	52.1	56.1	48.2		
Benapole	51.29	56.15	46.09		

4.1.3.3 Employment Status

In Burimari land port area One of the major professions is shop/hotel owners having highest percentage of 20%. Followed by agriculturists (18.95%) and labors (16.84%). The lowest percentage (1.05%) is of farmers, teachers and home businesses.24.21% are other professions like helping hand, rickshaw puller, NGO and Govt employee etc.

In Bhomra land port area, 95% of professions reported in the survey HH where 527 respondents participated. In professions 21.25% are labors which is the major profession there, agriculturists (12.23%, 9.68% are private employee, 7.02% are small business holders, 8.54% students 5.69% is raising livestock and rest of the 35.52% are from other professions.

In Benapole land port area, the major profession is Labor (7.42%) and Agriculturists (3.45%), private employee (4.93%) and running small businesses (5.10%). 24.75% of the respondents are House wife and 19.99% are students. The lowest percentage (0.19%) is of NGO employee, Hawker and Poultry farm owner.

Table 0.7: Existing Profession Status of the Peoples around the Land Port Areas

Profession	Percentage
Burimari Land Port	
Ν	95
Agriculturist	18.95
Farmer at others cultivation	1.05
Labor (construction, road repair)	16.84
Employee at shop/hotel	3.16
Household helping hand	3.16

Profession	Percentage
Rickshaw puller/truck/bus driver	5.26
Home business	1.05
Owner of shop/hotel	20.00
Business, wholesale/industry	4.21
Teacher/home tutor	1.05
NGO (non-government/NGO employee)	4.21
Government employee;	4.21
Leasing/renting out land	1.05
Renting out property other than land (shop/tractor);	1.05
Retail seller (fish/vegetable/clothing/wood etc.)	1.05
other small businesses)	7.37
Housewife	1.05
unemployed/ retired/ disable/child	1.05
Other (Specify)	4.21
Bhomra Land Port	
N	527
Agriculturist	12.33
Farmer at others cultivation	3.23
Labor (construction, port labor etc.)	21.25
Fisherman	1.71
Raising livestock	5.69
Poultry farm	2.47
Vegetable cultivation/nursery	0.19
Employee at shop/hotel	0.57
Household helping hand	0.57
Sewing/ cottage industry/ handmade job	1.52
Rickshaw puller/truck/bus driver	4.55
Hawker	0.19
Owner of shop/hotel	1.90
Business, wholesale/industry	3.04
Skilled labor (carpenter/potter/blacksmith/jeweler/mechanic)	2.47
Teacher/home tutor	0.95
Private employee	9.68
Government employee;	1.14
Imam, priest;	0.57
Leasing/renting out land	1.33
Renting out property other than land (shop/tractor);	2.47
picking leftover paddy	0.38
other small business	7.02
Student	8.54
Housewife	1.52
NGO employee	0.19
Unemployed/ retired/ disable/child	3.23
Other (Specify)	1.33
Benapole Land Port	
Ν	1766
Agriculturist	3.45
Farmer at others cultivation	1.08
Labor (construction, port labor etc.)	7.42
Fisherman	0.40
Worker in industry (garments worker)	0.17
Raising livestock	2.49
Poultry farm	0.28
Employee at shop/hotel	0.51

Profession	Percentage
Household helping hand	0.62
Sewing/ cottage industry/ handmade job	0.96
Rickshaw puller/truck/bus driver	2.38
Hawker	0.23
Owner of shop/hotel	1.02
Business, wholesale/industry	1.76
Skilled labor (carpenter/potter/blacksmith/jeweler/mechanic)	1.02
Community health worker, nurse	0.06
Teacher/home tutor	0.62
Professionals (doctor/engineer/lawyer)	0.06
Private employee	4.93
Government employee;	0.45
Politician, ward member, chairman;	0.06
Leasing/renting out land	0.57
Renting out property other than land (shop/tractor);	2.27
Picking leftover paddy	0.06
Retail seller (fish/vegetable/clothing/wood etc.)	0.06
other small business	5.10
Student	19.99
Housewife	24.75
NGO employee	0.17
Unemployed/ retired/ disable/child	15.40
Others	1.70

4.1.3.4 Religion

The Burimari, Bhomra and Benapole land ports area, Upazila, UP and village comprise mainly of two religious' groups- the Muslims and Hindus. There are no ethnic groups identified which will be affected.

Name of the	М	uslim	Hindu		ndu Total	
Subproject Area (BLPA)	No. HH	Population	No. HH	Population	No. HH	Population
Burimari						
Total	49	230	1	7	50	237
Percentage (%)	98.00	97.05	2.00	2.95	100.00	100.00
Bhomra						
Total	224	893	27	114	251	1,007
Percentage (%)	89.24	88.68	10.76	11.32	100.00	100.00
Benapole						
Total	356	1486	20	105	376	1591
Percentage (%)	94.68	93.40	5.32	6.60	100.00	100.00

 Table 0.8: Religious Status of the Subproject Areas (BLPA)

4.1.3.5 Project Affected Peoples (PAPs)

In Burimari land port area, most affected groups are landowners (17%) and people owning land close to the road (17.0%) who will be most adversely affected by the implementation of the project. But the whole community (88.0%) will benefit from the project. In Bhomra land port area, landowners (54.98%) and people owning land close to the road (19.12%) will be most adversely affected by the implementation of the sub-project. According to most people the whole community (133%) will be benefited by the sub-project. In Benapole land port area, according to the people's perception, 46.28% land owners will be affected whereas the community development will be 59.84%. As per the social survey in the land port areas it is identified that in most cases the respective land owners are in state of such vulnerability.

In case of the NBR part, there is no issue regarding such groups.

Table 0.9: List of Project Affected Peoples around the Subproject Areas (BLPA)

Who do you think would most benefit from the project in the community?	Percentage
Burimari Land Port	
Ν	50
Elderly person	2.00
Female	2.00
Whole community	88.00
Transport business/ entrepreneur	8.00
Bhomra Land Port	
N	251
Female	1
Disable	2
Whole community	133
Transport business/ entrepreneur Other (Specify)	57
Benapole Land Port	50
N	376
Children	0.53
Elderly person	0.53
Female	0.27
Disable	0.27
Whole community	59.84
Transport business/ entrepreneur	4.79
Others	33.78
Who do you think would be most affected by the project in the community?	Percentage
Burimari Land Port	
Ν	50
Elderly person	3
Whole community	12
Transport business/ entrepreneur	1
Who has land close to the road	17
Land owner	17
Bhomra Land Port	
	251
Ν	0.00
N Children	0.80
	0.80
Children	
Children Female	0.80
Children Female Whole community	0.80
Children Female Whole community Transport business/ entrepreneur	0.80 16.73 1.20
Children Female Whole community Transport business/ entrepreneur Who has land close to the road	0.80 16.73 1.20 19.12
Children Female Whole community Transport business/ entrepreneur Who has land close to the road Land owner	0.80 16.73 1.20 19.12 54.98
Children Female Whole community Transport business/ entrepreneur Who has land close to the road Land owner Other (Specify)	0.80 16.73 1.20 19.12 54.98
Children Female Whole community Transport business/ entrepreneur Who has land close to the road Land owner Other (Specify) Benapole Land Port	0.80 16.73 1.20 19.12 54.98 6.37
Children Female Whole community Transport business/ entrepreneur Who has land close to the road Land owner Other (Specify) Benapole Land Port N	0.80 16.73 1.20 19.12 54.98 6.37 376

Who do you think would most benefit from the project in the community?	Percentage
Whole community	8.51
Who has land close to the road	12.77
Land owner	46.28
Others	29.26

4.1.3.6 In Migration Issues

Several peoples are coming from both India to Bangladesh and Bangladesh to India. The locals are actively earning their livelihoods by working in jobs close to the borders. For this, a few Indian peoples are coming to Bangladesh and vice versa. These issues also create risk of transmitting sexual diseases and especially in the time of COVID-19 pandemic, the port areas especially are in vulnerable conditions. As the three selected land ports have their own medical team to monitor but it is not enough to render appropriate services. In fact, three land ports may face different issues like air, noise, water, labor risks, pollution problems and so on. These issues will be mitigated with a proper solution which may not be enough for further action.

4.1.3.7 Safety & Security Issues

As per the consultations and secondary data analysis at the three land ports it is found that, the land port areas do not have huge risks for theft or snatching, looting or harassment of women. However, road accidents are very often in the land port areas as large number of vehicles moving around within the narrow roads. There is also possibility of human trafficking especially of women and children.

4.1.3.8 Health Services

In Burimari land port area, people are dependent on mainly Upazila health complex, Quack, District hospital, union health complex. Rest of the services are not so much available in the local community. A hospital with modern health facilities needs to be built for the local people. In Bhomra land port area, people mainly dependent on district hospital, quack, community health clinic and private clinic. The availability of other services is rare. A hospital with modern facilities needs to be built. In case of NBR, the nearby hospital is the port hospital. But there are no kits in case of emergency situations stored at this subproject location. The people around the sub-project area (Benapole land port area) are mainly dependent on District hospital, Quacks, community health clinic. Union and Upazilla health complex, some private health clinics with limited facilities are available in the area. Typical health services are available in the hospital. No significant and critical treatment are available there. The local people urged the plant authority should have support or build a hospital with modern health facilities.

	Availability				
Name of the health service provider	Yes	No	Don't know	Total	
Burimari Land Port					
Ν	246	168	44	458	
Community health clinic	2.44	21.43	18.18	10.92	
District hospital	19.11	0.00	6.82	10.92	
Maternity clinic	2.85	22.02	13.64	10.92	
NGO run health center	2.44	17.86	31.82	10.92	
Others (Rangpur Medical College)	0.41	0.00	0.00	0.22	
Others (specify)	0.00	4.17	0.00	1.53	
Private Clinic	7.72	15.48	11.36	10.92	
Quack	19.11	1.79	0.00	10.92	
Qualified Private physician	10.57	10.12	15.91	10.92	
Union health complex	15.04	7.14	2.27	10.92	
Upazilla health Complex	20.33	0	0	10.92	
Bhomra Land Port					

Table 0.10: Health Service Status (BLPA)

Nows of the bookst constant of the	Availability				
Name of the health service provider	Yes	No	Don't know	Total	
Ν				2317	
Community health clinic	8.24	0.43	2.16	10.83	
District hospital	10.14	0.09	0.60	10.83	
Homio doctor	0.04	0.00	0.00	0.04	
Maternity clinic	3.11	1.68	6.04	10.83	
NGO run health center	0.52	2.07	8.24	10.83	
Others (Homio)	0.04	0.00	0.00	0.04	
Others (specify)	0.35	1.29	1.04	2.68	
Private Clinic	6.43	1.34	3.06	10.83	
Quack	10.10	0.26	0.26	10.62	
Qualified Private physician	2.59	2.76	5.44	10.79	
Union health complex	4.88	0.99	4.96	10.83	
Upazila health Complex	6.21	0.69	3.93	10.83	
Benapole Land Port					
Ν	1802	1018	758	3578	
Community health clinic	5.83	18.07	11.48	10.51	
District hospital	20.59	0.20	0.40	10.51	
Maternity clinic	3.27	17.49	18.21	10.48	
NGO run health center	5.55	12.48	19.53	10.48	
Private Clinic	13.76	6.58	7.92	10.48	
Quack	20.64	0.20	0.26	10.51	
Qualified Private physician	8.93	12.97	10.95	10.51	
Union health complex	2.39	19.16	18.21	10.51	
Upazila health Complex	18.92	0.39	4.09	10.51	
Others	0.11	12.48	8.97	5.51	

4.1.3.9 Labor Issues

In Burimari land port area, there are several NGO's working for the labor union community. They provide health and safety services when there arises a need. NGOs mostly provide services when there is a safety issue. Labors will get paid for their treatment and cost will be bearded by the NGO's and labor community. In Bhomra land port area, NGO will pay for medicine and other treatments. Several labor unions are working for health and safety concerns. The interest is being grown among the workers for upcoming work as health and safety services will be provided. In Benapole land port area, there is no provision for safety of workers in the port area. No safety equipment has been provided for the safety of the present port labors. Although these issues have been raised many times, the contractors and port officials have not listened to them. There are not even enough toilets, bathrooms or first aid facilities for the labors. However, the workers involved in these toxic substances do not have adequate security measures. They think that there should be at least one medical center for first aid in the vicinity of this port. There is no medical center near the port. Locals have to be taken to Navarone or Jessore Sadar Hospital to get their expected medical support. Due to severe traffic jams, people have to stay on the road for a long time.

POTENTIAL KEY ENVIRONMENTAL AND SOCIAL RISKS AND IMPACTS

5.1 Risk Assessment of the Project

The Project will finance infrastructure facilities at Benapole, Bhomra, and Burimari Land Ports and Chattogram, Customs Houses. The infrastructure will be premised on digitalization, contact-free and paper-free processing. The Project will also support the development of an automated border management system coupled with support for procedural, regulatory and legislative reforms, and associated capacity building support to enable contemporary trade facilitation practices. The proposed buildings include customs houses, warehouses, transshipment sheds, truck sheds, export sheds, office and residential buildings, etc. Therefore, the anticipated environmental and pollution risks are typical for construction works- air, water and land impacts, and health and safety issues of workers and communities. In the operations phase, there will be normal waste management issues related to operation of offices and land port activities: general wastes, e-wastes and spoiled perishable goods discarded by importers/exporters, and typical occupational health and safety issues. Under this project, there is scope of enhancement measures such as using renewable energy in the new buildings, reusing wastewater, and composting biodegradable wastes.

Overall, the proposed activities are assessed to have substantial environment risk given that most of the works are rehabilitation and improvement of existing infrastructure. Furthermore, there appears to be no environmentally sensitive areas that will be affected by the sub-project activities under NBR. During construction, roadside settlements will be exposed to noise, dust, air pollution, landslide risk and traffic-related safety risks. BLPA has demonstrated under the project that it could manage environmental risks and impacts satisfactorily. With training and capacity building and specialist support, it is expected that the anticipated environmental risks can be managed.

Under NBR, the proposed rehabilitation and improvement of existing infrastructure will occur within the building footprint inside the project area with no land acquisition requirements and physical and economic displacement of the local community. Therefore, the social risks for NBR are assessed to be Substantial. Under BLPA, works will require an estimated 120 acres for three land ports in peri-urban and urban settings and could displace commercial and residential properties. BLPA, the key implementing agency, has had considerable experience of land acquisition. However, considering the scale of land acquisition and displacement of commercial and residential properties, social risk rating for the BLPA activities is assessed to be high. This is because of the land acquisition and involuntary resettlement at Bhomra and Benapole land ports.

Overall study suggests that 'Substantial' SEA/SH rating for BLPA, while 'Moderate' for NBR sub-project components. This is due to the project sites being in peri-urban and urban areas which are not hard to supervise. Most of the unskilled and semi-skilled labor are expected to be locally sourced with only highly skilled and some semi-skilled labor sourced from outside sub-projects' areas of influence.

However, the construction works of the proposed land ports will inevitably lead to greater mobility of peoples, which could contribute to raising several social problems; namely, greater exposure to communicable (i.e., COVID-19) and sexually transmitted diseases (including HIV/AIDS) due to influx of outsiders such as traders, businesspersons, skilled and unskilled migrant laborers, transport workers, etc. all of which may also potentially lead to social tensions among the local communities. FGDs with various groups, including women, show that they do not expect the SEA/SH incidents to worsen due to the influx of labor. But when construction starts, the risk should be re-assessed due to labor influx and increased volume of activities.

Human and sex trafficking targeting girls and women is common in South Asia where immigration points at the land ports could potentially serve as conduits for cross-border trafficking. Even though during the stakeholder consultations in all three land ports none of the stakeholders mentioned of any such incidents. A Gender and SEA/SH Action Plan has been prepared for the project that details the relevant

mitigation measures both preventive and curative, and as well includes specific actions to promote gender and women empowerment.

Environmental and Social Risk Classification (ESRC) of the ACCESS has been rated as "High" Environmental and Social Assessment (ESA) study i.e., ESIA should further assess the exact depth of risks and impacts, based on the evidence, professional judgment and public consultations.

The projected impacts of the ACCESS on the key ES parameters that have been identified as part of the ESMF are listed in **5.1**, which has also been analyzed according to the ESS1 risk categories based on the significance of each impact. In the subsequent sections, these impacts are discussed and guidelines for mitigation included for the ESMF of the ACCESS. The potential ES impacts and mitigating measures is given in **5.2**.

5.2 Anticipated Potential Environmental and Social Impacts

It is important to identify the potential impacts related with project location, design, construction, and operation phases of the project on the physical, biological and socioeconomic domains. An impact is defined as any change to an existing condition of the environment. Identification of potential impacts is based on data analyses and stakeholder discussions. Environmental and social impacts can be broadly classified as those taking place during pre-construction, construction and operational phases of the project. Activities involved affecting environmental components at different phases of the project implementation as well as potential environmental impacts are discussed in the following sections and also in below table 5.2 mention the ESSs which may relevant in the subprojects (BLPA, NBR,).

5.2.1 Pre-Construction Phase/Project Siting

5.2.1.1 Site Specific Land Cover and Land Use Changes

Reconstruction of the NBR building (will include, inter alia, office, residential, dormitory, Training center and laboratories buildings) projects may change existing land use and land cover at the local level, although potential negative impacts would be limited within the construction site and reversible. Expansion of the 3 land ports may change the existing land use pattern but would be limited within the construction yard. Land acquisition and involuntary resettlement at Bhomra and Benapole land port will be completed prior to the start of the construction work and also the construction area will be demarcated. Thus, the contractors will carry out their activities within this demarcated area.

5.2.1.2 Loss of Trees

Siting of proposed infrastructure for the reconstruction of ports and buildings of the project may require cutting of trees and removal of natural vegetation, if realignment is necessary. Tree felling will affect timber and bio-mass production potential directly at local level. Ecological impacts can be reversed planting site specific tree species as per the directives of Social Forestry Act (2004).

5.2.1.3 Loss of Habitat

Any loss of trees will impact on other flora and may affect wildlife, particularly birds and mammals that rely on trees their food source. In addition, the loss of tree may increase soil erosion from rain cut. Apart from trees and undergrowth other vegetation affected will be agricultural crops, bamboo bush and other native vegetation. Excavation of borrow pits will add to the destruction of flora.

5.2.1.4 Drainage congestion and water logging

Proposed infrastructure for the subproject's activities under all IAs may cause drainage congestion and water logging at the local area, if not properly considered the local drainage of runoff.

5.2.1.5 Impacts on Vulnerable and disadvantage groups/communities/ individuals

The sub-projects intend to ensure effective and efficient transit of goods, creating jobs and improving the safety of communities enabling access to livelihoods and economic activities using improved communication and connectivity towards national highway and land port, etc. Project's inclusive approach will result in benefits to households and individuals, especially the most disadvantaged like female-headed households, widows, the poorest, and the elderly peoples in the rural communities.

5.2.2 Construction Phase

1.9.1.1 Air Pollution

For land port areas, air quality may be affected for short duration in and around the construction site due to various construction activities and construction vehicular movement. The pollutants of primary concern include SOx and Suspended Particular Matter (SPM). The construction equipment/vehicles, using fuel and diesel and movement of vehicles will also contribute to air pollution releasing hazardous air emissions such as NO_x, SO₂, etc. This will impact the air quality affecting the immediate vicinity (especially governmental institutions) of the working area. For component 2b of the NBR, the construction vehicles may contribute to air pollution.

1.9.1.2 Noise and Vibration Pollution

Excessive noise and vibration have been generated due to high traffic load—inadequate facilities like unpaved roads, and other reasons in the land port areas. The principal noise source would be equipment, machinery, and vehicles during the construction activities. Earthmoving machinery, e.g., excavators, graders, and vibratory rollers, may generate a noise level of more than 70 dB (A). The vibration produced by rollers can be transmitted along the ground. In Burimari, the central part of the proposed area is vacant land, and there are no kutcha structures located along the project intervention area, so there will be no possibility of damages. The noise levels may rise during the operation phase due to vehicular movement. This will be limited to the adjacent area. In Bhomra land port, the vibration produced by rollers can be transmitted along the ground. This may cause damage to kutcha structures located along the alignment. The noise generated during the construction would cause inconvenience to the population especially within 50m of the alignment after which it would be attenuated to acceptable levels Since, the settlement along the road alignment would be sparse the severity of the impact is expected to be moderate. A number of vehicles and equipment will be required for the construction of the proposed infrastructures and will depend upon the construction methodology for various types of works. However, the equipment will broadly consist of mixture machine, concrete vibrator, brick/boulder breaking machine, crane etc. and construction vehicles will consist of dump trucks, transport vehicles, etc. which will cause noise pollution. Especially as the land ports are already being noisy, the construction activities may add to it and this may result in health hazard of the labourers specifically if proper measures would not be taken.

1.9.1.3 Water Pollution

1.9.1.3.1 Surface Water

During the construction activities, ponds/canals/water streams-rivers can potentially cause some localized increase in water turbidity due to poor waste management. However, this increase in turbidity is not likely to have any significant impact on overall water quality and the aquatic fauna primarily because of its temporary and localized nature. The accidental leakage or spillage of fuels, oils, and other chemicals may also generate considerable quantities of waste effluents. These effluents can potentially contaminate the water sources of the area and can also be harmful for the natural vegetation, cultivation fields, water bodies, and aquatic flora and fauna.

1.9.1.3.2 Groundwater

Increased demand of groundwater is anticipated during the construction phase for construction activities and domestic purposes. Since groundwater is likely to be contaminated with arsenic at large places, consumption of arsenic contaminated groundwater may have adverse health effect on workers. Uncontrolled extraction of water may also affect availability of waters to locals. In addition to that, construction waste, if left unattended will result in forming leachate which will percolate through the soil strata and will reach underground water table and hence, will end up contaminating it. Construction of building and bridges may cause impact to groundwater level and quality. The piles driven into the ground with multi layers to the depth of about $40 \sim 50$ m (bottom of the quaternary deposits), would penetrate the aquiclude/aquitard and then cause the risk to pollute the water quality of the aquifer.

1.9.1.4 Impacts of Land Filling (at construction site)

Potential impacts that can arise from the proposed construction of NBR/BLPA facilities, if not very carefully planned and monitored the collection of land filling materials. Land filling activity must avoid collection of topsoil from crop fields, hills cuttings and illegal sand mining from river beds. In Burimari land port area, the nature of the intervention is linear and will require land acquisition. 3.51 acres of land will need to be acquired for the proposed project. Landowners are unwilling to sell their lands as they earn a good amount by renting them. So, they suggested providing a better relocation and job opportunities to avail of this loss. Land acquisition will lead to loss of land for both title and non-titleholders and cause disruption in income and livelihood streams for individuals and groups of people. In Bhomra land port area, total 42 acres of land will need to acquire for the proposed sub-project. Land acquisition will lead to loss of land for both title and non-titleholders and cause disruption in income and livelihood streams for the proposed sub-project. Land acquisition will lead to loss of land for both title and non-titleholders and cause disruption in income and livelihood streams for the proposed sub-project. Land acquisition will lead to loss of land for both title and non-titleholders and cause disruption in income and livelihood streams for the proposed sub-project. Land

1.9.1.5 Soil Contamination

Much like water pollution discussed above, soils in the construction or expansion area and nearby lands may be prone to pollution from the construction activities, construction yards, workers camps and other construction areas. Fuel and hazardous material storage sites and their handling are also the potential sources for soil and water pollution. Improper siting, storage and handling of fuels, lubricants, chemicals and hazardous materials, and potential spills from these will severely impact the soil and water quality and also cause safety and health hazards.

1.9.1.6 Drainage congestion and water logging

Run off from storage of construction material near water bodies, or uncontrolled disposal may cause temporary drainage congestion, especially near the locations of small bridges, culverts, service areas, and construction sites. Hence, no significant impact is anticipated on these water bodies during this phase. The project area is not prone to flood. As per assessment and considering the existing road levels some parts of the road stretch is likely to be affected by flood respectively.

1.9.1.7 Generation of Solid Waste and Hazardous Waste

Solid waste generated during the construction phase will include excess construction materials such as sand and soil, faulty/damaged parts, metal scraps, cardboard boxes, containers, and cotton swaths from workshops, and domestic solid waste from construction offices and camps. In addition to the above, small quantities of hazardous waste will also be generated mainly from the vehicle maintenance activities (liquid fuels; lubricants, hydraulic oils; chemicals, such as anti-freeze; contaminated soil; spillage control materials used to absorb oil and chemical spillages; machine/engine filter cartridges; oily rags, spent filters, contaminated soil, and others). The above-mentioned waste needs to be properly managed to adverse environmental, human health and aesthetic impacts. Inappropriate disposal of these wastes can lead to soil and water contamination as well as health hazards for the local communities, livestock, and aquatic as well as terrestrial fauna.

1.9.1.8 Occupational Health and Safety

Campsites for construction workers and Safety are the important locations that have significant impacts such as health and safety hazards on local resources and infrastructure of nearby communities. Lack of proper infrastructure facilities, such as housing, water supply and sanitation facilities will increase pressure on the local services and generate substandard living standards and health hazards. Management of wastes is crucial to minimize impacts on the environment. Risks of diseases to be transmitted including malaria, exacerbated by inadequate health and safety practices. Risk of work crews spreading sexually transmitted infections and HIV/ AIDS. Health and safety risks to the construction workers and site visitors leading to severe injuries and deaths. Lack of first aid facilities and health care facilities in the immediate vicinity will aggravate the health conditions of the victim.

1.9.1.9 Impact on labor, working Conditions and labor risks, including risks of child labor and forced labor, human trafficking

The proposed sub-projects will entail employment of a significant number of labors especially during construction. Most of the labor will be locally hired, with the exception of skilled workers who may not be found in the program areas. However, potential risks engaged both for the hired skilled and non-skilled workers especially during construction period includes health hazards, poor living condition, accidental hazards risks, etc. Similarly, hiring labor from external area may increase social risks on the local communities includes SEA/SH, price hiking of daily used products/foods, etc. A consolidated LMP has been prepared including all IAs covering each component which will guide to manage the risk associated with labor related issues. The labor, occupational health and safety and security issues will also be typical of operation of these types of facilities and are expected to improve once the sub-projects are finalized and ESMP measures are implemented.

1.9.1.10 Impacts Related to Community Health and Safety

Accidents on the approach road and construction site along with noise and dust pollution will be an issue considering community health and safety. Furthermore, communicable diseases can spread among the local community as well as risk of SEA/SH.

1.9.1.11 Impacts Related to Waste Management

Improper storage and handling of construction & general liquid waste such as fuels, lubricants, chemicals and hazardous liquid onsite, and potential spills from these liquid materials may harm the environment and health of construction workers. Improper storage and handling of construction & general solid wastes may lead to health hazard as well as environmental pollution.

1.9.1.12 Involuntary Resettlement Impacts

The proposed activities are expected to require land acquisition with physical and economic displacement which may impact rural low-income communities. The project will try to avoid take any private land through involuntary acquisition and avoid any physical displacement of residents for activities under the project. Most of the sub-projects that this ESMF covers will be carried out within the existing available lands. However, acquisition of private lands would be required in the sub-project location of Bhomra and Benapole land ports under BLPA with the likelihood that infrastructures construction may involve displacement of formal and informal private users. For all these reasons and as the project is expected to involve significant land acquisition and involuntary resettlement at the Bhomra and Benapole land port, and largely as a precautionary measure, the project triggers ESS5 on involuntary resettlement, for the respective sub-projects that involve resettlement, a stand-alone RPF has been prepared. The purpose of the RPF is to mitigate the adverse effects on the living conditions and livelihoods of the affected people because of the project. RAP to be prepared in accordance with the RPF before execution of the civil construction ensuring proper calculation and recording of the

involuntary displacement impacts as well as identification of the affected people and mitigation of their loss and impacts.

1.9.1.13 Impact on Cultural Heritage

No significant cultural heritages have been identified during the initial screening. If they are found during the preparation of the ESIA/ESMP, they will have to be relocated and will be included in the RAP prepared for the program. Chance Find Procedures will be included in the ESMP and chance find clause will be included in works contracts requiring contractors to stop construction, if cultural heritage is encountered during construction. NBR/BLPA will also have to notify and closely coordinate with the relevant mandated country authority for the salvaging and restoration of such cultural heritage. In addition, a chance find procedure will be included in the bid documents which the contractor will need to comply.

1.9.1.14 Impact of Labor Unrest

Especially for land port development activities, as the construction works progress, the labor unrest as a result of collective demand under the banner of the labor unions could be a potential concern e.g.; demand for wage reviews, insufficient use of safety equipments (PPEs), insufficient supply of health kits, SEA/SH issues, issues related to enforcement of the labor law, etc., which might hinder construction activities. As the respective labor unions would speak for the workers and thus prior to the start of the work thus an agreement needs to be maintained between the respective IAs and leaders of labor union.

1.9.1.15 Security Management Issues

As the sub project areas are very sensitive especially the land ports, it is very important to maintain the security properly. Otherwise, accident may occur which may affect the peoples as well as the resources may also be affected. Continuous security setups are required at the construction sites to avoid any unwanted incidents.

1.9.1.16 Sexual Exploitation, Abuse (SEA) and Sexual Harassment (SH)

The Bank's SEA/SH risk assessment methodology for projects reveals that BLPA has a 'Substantial' SEA/SH grade. The proposed land port construction projects will inevitably increase people's mobility, potentially leading to several social issues, including increased exposure to communicable (e.g., COVID-19) and sexually transmitted diseases (e.g., HIV/AIDS) as a result of an influx of outsiders such as traders, businesspeople, skilled and unskilled migrant laborers, transport workers, and others, all of which could exacerbate social tensions. SEA/SH events are not expected to worsen as a result of the influx of labor, according to focus groups with diverse groups, including women. However, once building begins, the risk should be re-evaluated due to the influx of workers and increasing number of activities. Human and sex trafficking aimed at girls and women is frequent in South Asia, where immigration checkpoints at land ports could possibly function as cross-border conduits. Even though none of the stakeholders mentioned any such incidents during the stakeholder consultations in all three land ports, a Gender and SEA/SH Action Plan for the project is being prepared as a precautionary measure that details the relevant mitigation measures, both preventive and curative, as well as specific actions to promote gender and women empowerment. The NBR sub-projects are located in the Chattogram municipal areas, Bangladesh's second largest metropolis with a population of about 5 million people. NBR is not expecting a labor influx.

1.9.1.17 Impacts Related to Stakeholder-Engagement-and-Information-Disclosure

A wide category of stakeholders will be engaged during the project cycle. A consolidated SEP is prepared and disclosed which identifies the different categories of stakeholders, details the relevant methods and approaches of engagement including a grievance management setup, mechanisms for receiving feedbacks from the stakeholders and closing the feedback loops along with methods for disclosure of information.

1.9.2 Operation Phase

1.9.2.1 Loss of Vegetation and Wildlife Biodiversity

Dust will hinder vegetation growth at the land port sites. Heavy traffic movement may cause accidental cause of wildlife. Avifauna will be affected by the movement of vehicles; Fish and other aquatic animals will be affected.

1.9.2.2 Generation of Solid Waste and Hazardous Waste

Solid waste will be generated from landing sites, during regular operation and maintenance activities of the constructed road. Hazardous waste will also be generated from access road maintenance. This waste if not appropriately disposed has a potential to contaminate soil and water resources, thus negatively affecting communities as well as natural habitat. Improper management of solid wastes may lead to soil and ground water contamination through the generation of leachate. Bad odor due to non-removal of waste regularly will also cause unhealthy conditions in the surrounding area including attracting nuisance animals such as flies and mosquitoes. Wastes will also cause human health diseases. Overall, negative impacts are predicted due to wastes during the operation stage if handling and disposal of solid wastes are not carried out in accordance with a proper waste management plan (WMP). Hence, the WMP needs to be prepared and implemented by the IAs during the operation stage of the project.

1.9.2.3 Noise Generation

In the land ports, during operation, noise levels will be increased due to the higher traffic volume and mass people gathering especially for port areas. Traffic noise will be a significant nuisance to the sensitive receptors such as schools and religious places located very close to the roads, housing facilities and also to the children and aged persons.

1.9.2.4 Water Pollution and Drainage

In land port areas, during the operation phase, some localized increase in turbidity may take place during any maintenance works of the constructed/renovated sites. Similarly, the maintenance works can also generate a limited quantity of waste effluents.

1.9.2.5 Impacts on local livelihoods

In land port areas, while effort will be exerted for livelihood improvement of the farmers and local dependent communities, yet some of the project activities may have reversible and mitigable impacts on them. The probable impacts on income and livelihoods are minor since project will try to avoid acquisition of land and involuntary displacement of people. However, temporary economic displacement of some vendors and businesses along the roads and in market areas where the proposed road and port facilities will be constructed, expanded and/or rehabilitated. If so, impacted persons will be compensated following the criteria as outlined in the RPF. The major aim is to improve livelihoods of the poor rural community as well to expand the export-import facilities with the capacity to better manage local resources and expand their participation in more exclusive and sustainable development. The beneficiaries and their location will be selected by the IAs and the program will be designed and implemented by PIU.

1.9.2.6 Increased risk of road accidents

One of the key potential risks associated with the sub-projects is increased risk of road accidents due to higher traffic. However, substantial road safety measures and facilities will be installed under the BLPA/NBR sub-project components to minimize the accidents.

1.9.2.7 Impact of Labor Unrest

Labor unrest as a collective act of the labor unions may lead to arise issues which will affect the operation of the ports especially. To minimize these issues, regular monitoring along with monthly meeting session may help to ease the condition. As the labor unions will play vital roles, they must be consulted time to time to resolve issues regarding labor management for simultaneous port operation.

1.9.2.8 Sexual Exploitation and Abuse, and Sexual Harassment (SEA/ SH)

The anticipated risk of SEA/SH during operation phase is low. However, BLPA will set up coordination platform involving other relevant government agencies (police, BGB, immigration) together with local civil society against potential human trafficking.

1.9.2.9 Security Management Issues

Specially, the land ports are very crucial points as everyday a number of people cross these points and without proper security managements there might be incidents affecting the national security issues apart from local accidents.

1.9.2.10 Impacts on Occupational and Safety

Lack of proper infrastructure facilities, such as housing, water supply and sanitation facilities will increase pressure on the local services and generate substandard living standards and health hazards. Management of wastes is crucial to minimize impacts on the environment. Risks of diseases to be transmitted including malaria, exacerbated by inadequate health and safety practices. Risk of work crews working in different departments of the land ports may spread sexually transmitted infections and HIV/ AIDS. Health and safety risks to the construction workers and site visitors leading to severe injuries and deaths. Lack of first aid facilities and health care facilities in the immediate vicinity will aggravate the health conditions of the victim.

1.9.2.11 Impacts on Community Health and Safety

Accidents on the approach road and construction site may occur which will have negative impact over the surrounding community. Noise and dust pollution will be occurred due to higher traffic. Communicable diseases can spread among the local community. Risk of SEA/SH Risk of human trafficking is another concern. Road kills of wild animals is also another risk during operation of the land ports which may occur due to the increase in traffic in these land ports.

Potential Impacts	Duration of Impact	Spatial Extent	Reversible or not	Likelihood	Magnitude	Sensitivity	Significance after Mitigation
			Impacts related to Pro	ject Siting		•	
Land cover and land use changes	Long term	Local	No	Certain	Moderate	Moderate	Low
Loss of trees	Long term	Local	Yes	Certain	Moderate	Moderate	Low
Loss of habitat	Long term	Local	No	Likely	Moderate	Substantial	Low
Drainage congestion and water logging	Long term	Local but beyond project footprint	Yes	Likely	High	Moderate	Low
		Impac	ts during Project Implei	mentation Phase			
Air pollution	Short term	Local	Yes	Certain	Substantial	Substantial	Substantial
Noise	Short term	Local	Yes	Likely	Moderate	Moderate	Low
Water pollution	Long term	Local but beyond project footprint	No	Certain	Moderate	Moderate	Low to moderate
Land Filling	Long term	Local but beyond project footprint	No	Certain	Moderate	Moderate	Low to moderate
Soil contamination	Short term	Local	Yes	Certain	Moderate	Moderate	Moderate
Solid wastes and hazardous wastes	Short term	Local	Yes	Certain	Moderate		Low
Impacts on homestead biodiversity	Long term	Local but beyond project footprint	No	Certain	Moderate	Moderate	Low
Site clearance and restoration	Short term	Local	Yes	Certain	Moderate		Low
Waste Management	Long term	Local	Yes	Certain	Moderate	Moderate	Moderate
Occupational health and safety	Short term	Local	Yes	Certain	Moderate	Moderate	Low to moderate
Labor Impacts and risks of child labor, forced labor, human trafficking	Short term	Local	Yes	Certain	Substantial	Substantial	Substantial
SEA/SH	Long Term	Local	Yes	Certain	Moderate	Moderate	Moderate
nvoluntary Resettlement	Short term	Local	Yes	Certain	Moderate	Moderate	Moderate
Impact on Cultural Heritage	Short term	Local	Yes	Certain	Moderate	Moderate	Low to moderate
Impact of Labor Unrest	Long term	Local	Yes	Likely	Substantial	Substantial	Substantial
Security Issues	Long term	Local	Yes	Likely	Moderate	Moderate	Moderate
		Impact	ts during Post Project O	perational Period			
Loss of Rural Homestead Vegetation and Wildlife Biodiversity	Long term	Local	No	Certain	Moderate	Moderate	Low
Generation of Solid Waste and Hazardous Waste	Long term	Local	Yes	Certain	Moderate	Moderate	Low

Accelerating Transport and Trade Connectivity in Eastern South Asia (ACCESS) – Bangladesh Phase 1

Potential Impacts	Duration of Impact	Spatial Extent	Reversible or not	Likelihood	Magnitude	Sensitivity	Significance after Mitigation
Noise generation	Long term	Local	Yes	Likely	Moderate	Moderate	Moderate
Water pollution and drainage	Long term	Local	No	Certain	Moderate	Moderate	Low to moderate
Changes in land use pattern	Long term	Local	No	Certain	Moderate	Moderate	Low
Impacts on local livelihoods	Long term	Local	No	Certain	Moderate	Moderate	Low
Increased risk of road accidents	Long term	Local	No	Likely	Negligible	Moderate	Low
Impact of Labor Unrest	Long term	Local	Yes	Likely	Moderate	Moderate	Moderate
Security Issues	Long term	Local	Yes	Likely	Moderate	Moderate	Moderate
Occupational Health and Safety	Long term	Local	Yes	Likely	Moderate	Moderate	Moderate
Community Health and Safety	Long term	Local	Yes	Likely	Moderate	Moderate	Moderate

Component	Sub- Component	Activities/ Investments	Potential Impacts	ESSs Requirement
Component 1: Digital Systems for Facilitate Trade	Subcomponent 1a: Automated border management system (ABMS) (BLPA)	This sub-component will support the development of a new multi-agency Automated Border Management System platform aimed at increasing visibility of the trade chain, reduce costs and unnecessary interactions with cargo shipments.	No physical activities under component 1a. This component will cover modernizing both regulatory and non-regulatory processes, automating them and subsequently share valuable data amongst border management partners.	E&S Screening, Integration of E&S requirements in the ToRs, SEP, GRM, COVID-19 safety protocol
	Subcomponent 2a: Resilient land port infrastructure (BLPA)	Office buildings, residential buildings, land filling, boundary wall, water supply system, watch towers, Electric system, warehouses, stock yard, transshipment sheds, pavement, internal road network, RCC draining network, solid waste management and automation premised on digitalization, contact-free and paper- free processing.	Component 2a will have potential ES impacts because of construction activities, impacts include, among others, noise, vibration and air pollution; water pollution & drainage congestion; Land filling and soil contamination; Solid waste generation; traffic / mobility / access; impacts to physical cultural resources; Impact on disposing accidental chemical waste from sheds/warehouses; Labor related risk (Occupational and Community health and safety; issues related to the COVID-19 pandemic); The civil works may need private land acquisition and may cause resettlement, relocation and other issues associated with land acquisition.	E&S Screening, ESIA, ESMP, LMP, SEP, OHP, EHS (GIIP); GRM, SEA/SH, RPF/RAP, C-ESMP, COVID- 19 safety protocol and Integration of E&S requirements in the ToRs.
Component 2: Green and Resilient Regional Transport and Trade Infrastructure	Subcomponent 2b: Green customs infrastructure (NBR)	Upgrading of physical facilities at the Chattogram Customs House In addition, Dhaka and Benapole customs houses will also be modernized. These physical setups will include different types of residential and office buildings, laboratory, warehouse, data centre, etc. And development of a state-of-the-art Training Academy to help institutionalize NBR's capacity building programs and allow development of e-Training modules and planned courses for continuous Human Resource Development. This TA will include admin building, conference room, labs, gallery, library, multipurpose hall, cafeteria, prayer house, rest house, dormitory,	Component 2b will have potential ES impacts because of construction activities, impacts include, among others, Noise, vibration and Air pollution; water pollution, Land filling and soil contamination; Solid waste generation; Labor associated risk (Community health and safety; community health and safety and issues related to the COVID- 19 pandemic); Operation of laboratory may generate laboratory wastes; The civil works may need private land acquisition and may cause resettlement, relocation and other issues associated with land acquisition. Labor related risk Occupational and Community health and safety; and issues related to the COVID-19 pandemic;	E&S Screening, ESIA, ESMP, LMP, SEP, OHP, EHS (GIIP); GRM, SEA/SH, RPF/RAP, C-ESMP, COVID- 19 safety protocol and Integration of E&S requirements in the ToRs.

Table 0.2: Categorization of ACCESS Activities (Phase 1 Bangladesh) Based on Key Predicted Impacts and ESS Requirements

Accelerating Transport and Trade Connectivity in Eastern South Asia (ACCESS) – Bangladesh Phase 1

Component 3: Institutional and Policy strengthening Policy and regulations for bond license, renewal, management, audit and reconciliation removing the disparities between Ready Made Garments and non-RMG sectors It may also support change management for Customs Bond Management System (CBMS), proposed automation of Duty Drawback and Exemption Office and addressing reconciliation challenges. This sub-component will build on the reform momentum in Risk Management supported through ACCESS Jobs DPC Series of the Bank and IFC advisory project TraCED (602137). The activities building and job creation. protocol.	Component	Sub- Component	Activities/ Investments	Potential Impacts	ESSs Requirement
Iter trade will cover the following: (a) Capacity Building: A competency based human resource strategy and succession plan will be required to ensure that the CRMC is appropriately staffed to carry out a full range of duties. This will include development of e-learning modules as well as Training of Trainers (ToT) for continuous capacity development program. There will be provisions for learning from benchmark countries as well; (b) detailed Standard Operating Procedures (SOP) for the CRMC including	Component 3: Institutional and Policy Strengthening for Transport and	Subcomponent 3a: Technical assistance for customs	residential buildings, relocation of school, pump house, water tank, mosque, pond, playground, water treatment plant, Rainwater harvesting system, Sewerage treatment plant, solar power, draining network, internal roads, etc. This sub-component will be to support NBR in streamlining Bonded Warehouse Policy and regulations for bond license, renewal, management, audit and reconciliation removing the disparities between Ready Made Garments and non-RMG sectors It may also support change management for Customs Bond Management System (CBMS), proposed automation of Duty Drawback and Exemption Office and addressing reconciliation challenges. This sub-component will build on the reform momentum in Risk Management supported through ACCESS Jobs DPC Series of the Bank and IFC advisory project TraCED (602137). The activities will cover the following: (a) Capacity Building: A competency based human resource strategy and succession plan will be required to ensure that the CRMC is appropriately staffed to carry out a full range of duties. This will include development of e-learning modules as well as Training of Trainers (ToT) for continuous capacity development program. There will be provisions for learning from benchmark countries as well; (b) detailed Standard Operating	No environmental or social impacts are envisaged. Rather this sub-component will have positive impact on NBR's capacity	E&S Screening SEP, GRM, COVID-19 safety

Accelerating Transport and Trade Connectivity in Eastern South Asia (ACCESS) – Bangladesh Phase 1

Component	Sub- Component	Activities/ Investments	Potential Impacts	ESSs Requirement
	Subcomponent 3f: Technical assistance to foster contemporary border management (BLPA)	support operationalization; (c) feasibility and detailed design of proposed National Risk Targeting Center with SOP for coordinated border management; and (d) for NSW Commissionerate, TA will be provided for stakeholder consultation, visioning, development of organogram, job description, roles and functions of officials as well as SOP for such collaborative border management platform to sustain Bangladesh Single Window. This sub-component will finance long- term master plans, feasibility design studies and environmental and social safeguard studies for priority land ports that will be considered for financing in subsequent MPA phases (e.g., Banglabandha, Hili, Sonahat, Bilonia, Tamabil, Bholaganj, Darshana and other land ports). Support will also be provided to build	Component 3f will have no physical activities, thus have no potential ES impacts, rather will contribute to the capacity building of the IAs staff in managing ES compliances during project implementation and operation.	E&S Screening, Integration of E&S requirements in the ToRs, SEP, GRM, COVID-19 safety protocol
Component 4: Contingency Emergency Response Component (CERC)	N/A	capacity of BLPA staff in modern border management practices. In case of a major natural disaster, the GoB may request the Bank to reallocate project funds to this component (which presently carries a zero allocation) to support response and reconstruction. Disbursements under the CERC will be contingent upon the fulfillment of the following conditions: (1) the GoB has determined that an eligible crisis or emergency has occurred and the Bank has agreed and notified the GoB; (2) the Ministry of Finance has prepared and adopted the Contingent Emergency Response Implementation Plan that is agreed with the Bank; and (3) BLPA, NBR,	Not assessed at this stage.	Once CERC triggered, E&S Screening, EA (IEE/ESIA), SEP, GRM, SEA/SH, COVID-19 safety protocol.

Accelerating Transport and Trade Connectivity in Eastern South Asia (ACCESS) – Bangladesh Phase 1

Component	Sub- Component	Activities/ Investments	Potential Impacts	ESSs Requirement
		and RHD have prepared, adopted, and disclosed safeguards instruments required as per Bank guidelines for all activities from the Contingent Emergency Response Implementation Plan for eligible financing under the CERC.		

5.3 Mitigation Measures to Address Environmental and Social Impacts

The ESMF identifies the generic E&S risk and impacts for the project and provides the relevant mitigation measures. More specific E&S impacts and risks associated with subprojects will be identified during the preparation of ESIA/ESMP. The identified E&S risks and impacts are categorized as pre-construction, construction, commissioning and operational phases along with suggested mitigation measures which will be further assessed and detailed in the site-specific ESIA/ESMP.

Good International Industry Practice (GIIP) will be applied to mitigate all identified E&S impacts and risks associated with each sub-project activity and phase and will be described in their C-ESMP and O-ESMPs. A set of standard mitigation measures against the typical E&S impacts and risks expected on this program's subprojects at their different phases are proposed in the Table 5.3 below.

Issues/ Activities	Potential E&S Impacts	Proposed Mitigation Measures	Responsit	oility
issues/ Activities	Potential E&S Impacts	Proposed Willigation Measures	Implementation	Supervision
Preconstruction Ph	ase			
Land Acquisition/ Requisition (if required)	 Encroachment of agricultural land, cultural sites, fish habitat etc. Loss of agricultural production, fish resources; Loss of income and livelihoods; Social conflict. 	 Avoid agricultural land, social/religious establishments, fish habitat during finalization of the alignment of the approach road and location of the bridge; Prior to start construction adequate compensation should be given to the PAPs in-time according to RAP. Adequate compensation should be given for standing crops; Avoid agricultural land, if possible; Create job opportunities for the PAPs. 	PIU E&S consultant, RAP Implementation NGO	PIU/ <u>ACCE</u> <u>SS</u>
Road, Office, Training Center, Housing	 Loss of housing and commercial structures; Loss of income and livelihoods. Dust pollution. 	 Avoid the housing and commercial structure during the finalization of the alignment and location of the road/bridge; Proper compensation shall be provided to the affected peoples prior to construction. Create job opportunities for the PAPs. Water spraying on the bear surface or dust pollution source; 	Contractors	PIU/ <u>ACCE</u> <u>SS</u>
Loss of vegetation/ tree	 Accident risk during removal of trees/vegetation's in the project sites; Birds and others species can migrate from the trees/vegetation's ; Impacts on the local climatic condition. 	 Prior to start construction, all vegetation should be removed from the proposed construction sites with the consultation of the local relevant authorities and stakeholders; Avoid disturbance and follow all safety measures during construction vehicle and equipment movement; Proper H&S measures (use of appropriate PPE such as hand gloves, safety shoes and helmet) for the workers should be taken during removal of trees, bushes & crops; To mitigate the ecological impact, tree plantation plan can be considered in the design & accordingly tree plantation will be done in an appropriate location to be determined by the PIU/ACCESS-RTTF1 after consultation with the concerned authority and stakeholders; 	Contractors	PIU/ <u>ACCE</u> <u>SS</u>

 Table 0.3: Potential E&S Impacts and Risks and Mitigating Measures at Different Phases of the ACCESS (Phase 1)

Issues/ Activities	Potential E&S Impacts	Proposed Mitigation Measures	Responsib	
			Implementation	Supervision
		 The engineer shall approve such felling; only when the proponent secures receive a "clearance" for such felling from the PIU/<u>ACCESS</u>-RTTF 1 as applicable; Tree felling, if unavoidable, shall be done only after compensatory plantation of at least five saplings for every tree cut is done; During the tree removal from the bridges and approaches construction sites diameter at best height of the trees is 6 inches, only such trees should be considered by the contractor for compensation and plantation; Tree plantation at the suitable locations after completion of the construction activities at the 1:5 ratio. 		
Removal of Utilities	 Risks for workers health and safety; During movement of heavy Construction machineries equipment's can damage the utility services if not previously removed; Due to carelessness or incautiousness death from sudden electric shocks may occur. 	 Prior to start of construction, the utility services (electrical cables, telephone line, water supply pipeline, gas supply pipeline and internet line) should be shifted with the consultation of the relevant organizations; Inform the local community before starting removal or demolishing work; Carefully remove the utilities that are connected to any structures; Proper Health and safety measures for the workers should be taken during shifting of these lines to avoid any incidents. 	Contractors	PIU/ <u>ACCE</u> <u>SS</u>
Archaeological/ Historical/ Social/ Cultural/ Religious Sites	 Encroachment of Archaeological/ Historical/ Social/ Cultural/ Religious sites Air and dust pollution; Noise level may create uncomfort for the local community; Vibration can effect on social/ cultural/ religious site. 	 Avoid Archaeological/Historical/Social/Cultur al/ Religious sites during the site selection and improvement works; Spraying water on the dry surface to reduce dust pollution; Follow strictly the chance finds procedures Vehicles transporting construction material to be covered; Create noise barrier around the construction sites; Limit the speed of vehicles; Stop the demolition work for short time like prayer time. Realignment of bridge approach road (in case of bridge) if required. 	Contractors	PIU/ <u>ACCE</u> <u>SS</u>
Setting up labor camps	 Land encroachment; Solid and liquid waste from the labor camp Potential community health including SEA/SH risks 	 Include E&S/ESMP provisions on labor, GRM, SEA/SH etc. in the bidding documents and C-ESMP/O-ESMP with payment milestones Labor camp will follow GIIP as those described in <u>Worker</u> <u>Accommodations: Process and</u> <u>Standards (IFC/EBRD 2006); Please</u> <u>see:</u> <u>https://www.ifc.org/wps/wcm/connec</u> 	Contractors	PIU/ <u>ACCE</u> <u>SS</u>

			Responsib	oility
Issues/ Activities	Potential E&S Impacts	Proposed Mitigation Measures	Implementation	-
		 t/topics ext content/ifc external cor porate_site/sustainability-at- ifc/publications/publications_gpn_wor kersaccommodation Avoid productive land and away from the settlement during the selection of land for the setup of labor camp; No solid and liquid waste discharge into the water bodies; Instruct workers to maintain clean environment in the camps. Enforce a Code of Conduct for all workers Raise awareness among the communities on STDs, SEA/SH and the project GRM 		
Construction Phase	2			
Air Pollution	 Construction vehicular traffic: Air quality can be affected by vehicle exhaust emissions and combustion of fuels Construction equipment: Air quality can be adversely affected by emissions from construction machineries and combustion of fuels; Construction activities: Dust generation from earth excavation, earth & sand stockpiles during dry period. 	 Fit vehicles with appropriate exhaust systems and emission control devices; Maintain vehicles and construction equipment in good working condition including regular servicing; Operate the vehicles in a fuel-efficient manner; Impose speed limits at 30 km/hour on vehicle movement at the worksite to reduce dust emissions; Control the movement of construction traffic in the access road; Focus special attention on containing the emissions from generators; Construction equipment causing excess pollution (e.g., visible smoke) will be banned from construction sites immediately prior to usage; Water spray to the dry earth/material stockpiles, access roads and bare soils as and when required to minimize the potential for environmental nuisance due to dust; Increase the watering frequency during periods of high risk (e.g., high winds); Stored materials such as: excavated earth, dredged soil, gravel and sand shall be covered and confined to avoid their wind drifted; Restore disturbed areas as soon as possible by vegetation; Establish adequate locations for storage, mixing and loading of construction materials, in a way that dust dispersion is prevented because of such operations; The contractor should carry out the Air quality monitoring following the National Air Quality Standard (Schedule-2: Standards for Air Quality, ECR, 1997 and Amendment in 2005). 	Contractors	PIU/ <u>ACCE</u> <u>SS</u>

Issues/ Activities	Potential E&S Impacts	Proposed Mitigation Measures	Responsib	
	Potential EQ3 impacts		Implementation	
Noise Pollution	 Construction vehicular traffic: Vibration and Noise quality will be deteriorated due to vehicular traffic. Construction equipment: Noise and vibration will have an impact on adjacent surrounding residents. Construction activity: Noise will have an impact on adjacent residents. 	 Strict measures for noise pollution control need to be undertaken during construction activities; Create noise barrier and consider the minimum noise levels at sensitive receptor sites (e.g. dense residential area, schools, mosques, health centers etc.); Stone breaking machine should be confined within a temporary shed so that noise pollution could be kept minimum; Protection devices (ear plugs or ear muffs) shall be provided to the workers operating in the vicinity of high noise generating machines during construction; Construction equipment and vehicles shall be fitted with silencers and maintained properly; Instruction to the drivers to avoid unnecessary horn; The contractor should carry out the Noise level monitoring following the National Noise Pollution (control) rules 2006). The contractor should carry out 	Contractors	PIU/ACCE SS
Ground Water Pollution	 Contamination of groundwater due to Pollution lack of septic tanks or mobile toilets; Accidental spillage of hazardous liquid from the construction camps. 	 vibration monitoring. The contractor will make arrangement for water required for construction in such a way that the water availability and supply to nearby communities remain unaffected; Handling and storage of the potential contaminants has to be organized under strict condition to avoid water pollution during construction; Handling of hazardous liquid should be done carefully by the designated experienced person; The experienced workers should do handling and storage of the potential contaminants. The experienced person should do proper monitoring; The contractor should conduct the Ground water quality monitoring following the National Water Quality Standard (Schedule-3: Standards for Water, ECR, 1997). 	Contractors	PIU/ <u>ACCE</u> <u>SS</u>
Surface Water Pollution	 Construction & general wastes from the construction sites; Oil spill from the construction vehicles and construction camp can effect on fishes 	 Water, ECR, 1997). Contractor should prepare waste and Wastewater Management Plan and follow it properly during the construction period; Any wastes should not be throwing into the river/khal/canal other than disposing to the designated waste dumping area; 	Contractors	PIU/ <u>ACCE</u> <u>SS</u>

Issues/ Activities	Potential E&S Impacts	Proposed Mitigation Measures	Responsib	
	and aquatic wildlife	 Store the oil and petroleum product in 	Implementation	Supervision
	(such as snakes, frogs etc.)	 a separate location cover by a concrete structure; Handling of hazardous liquid should be 		
		done carefully by the designated experienced person; – Monitor the surface water by testing		
		in designated laboratory should be done by the Contractor following the National Water Quality Standard (Schedule-3: Standards for Water, ECR, 1997).		
Land/ Soil Pollution	 Decrease the production capacity of agricultural land; Land or soil erosion from water or wind; 	 Avoid the productive land, agricultural land, archaeological sites, protected area, forest area, natural habitat etc.; The contractor should ensure land/soil quality to fill the abutment area and 	Contractors	PIU/ <u>ACCE</u> <u>SS</u>
	 Sediment pollution and increase the turbidity; 	 approach road; Soil from fallow land should be used in earthwork in approach road; Re-vegetation the exposed area as 		
	 Reduction the microorganism. 	 early as possible to reduce the soil erosion; Create barrier for reducing the sedimentation into the water bodies; 		
		 The contractor should carry out the Land or soil quality test. 		
Waste (Solid, Liquid and Hazardous) Pollution	 Improper storage and handling of construction & general liquid waste such as fuels, lubricants, chemicals 	 The contractor will minimize the generation of sediment, oil and grease, excess nutrients, organic matter, litter, debris and any form of waste (particularly petroleum and chemical wastes); 	Contractors	PIU/ <u>ACCE</u> <u>SS</u>
Organic waste: remaining foods, leaves, papers, straw, fruit cover etc.	and hazardous liquid onsite, and potential spills from these liquid materials may harm the environment and	 Any wastes should not be throwing into the river/khal/canal other than dump into the designated waste dumping area; Handling of hazardous liquid should be done carefully by the designated 		
Inorganic waste: Polythene,	health of construction workers.Improper storage	 experienced person; Organic waste should be managed by composting method. A concrete chamber with 3 rooms is needed to be 		
Glasses, Synthetic paper, plastic etc.	and handling of construction & general solid wastes.	provided. Organic waste should be dumped in one room, and inorganic waste should be dumped in another room. When the room will be filled		
Hazardous waste: Paint, fuel, chemicals, oil, petroleum	 Improper storage and handling 	then covered by earth. Then dump to the third room. After 6 month organic waste will be converted into fertilizer and will be used by the farmers;		
products, bitumen etc.		 Inorganic waste should be given to the authorized vendor for free of cost for recycling; Accidental spillage of hazardous waste should be managed by preading wood 		
		should be managed by spreading wood powder on the surface of the oil and this powder mixed with oil must store in a designated concrete room;		

Issues/ Activities	Potential E&S Impacts	Proposed Mitigation Measures	Responsib	oility
issues/ Activities	rotential EQS Impacts		Implementation	Supervision
		 Make sure all containers, drums and tanks that are used for storage are in good condition; Take all precautionary measures when handling and storing fuels and lubricants, avoiding environmental pollution; 		
		 Wastewater monitoring should be carried out by the contractor, following the national standard (Schedule-10: Standard for waste from Industrial units or Projects waste). 		
Hydrological Regime	 Drainage congestion and flood at the site; Erosion and siltation at the site. 	 A detailed hydrological and morphological study of the site (in case of bridge or other water related structures) should be conducted; Proper design and construction accordingly to accommodate design flows; Provision of sufficient sizes of drains to take design flows; 	Contractors	PIU/ <u>ACCE</u> <u>SS</u>
		 Wastes should not be disposed near any water body. All waste depending on its characteristics, should be disposed of in a controlled manner. 		
Sand Extraction/River dredging/Canal Re-excavation	 Impact on river ecology Changes in the river morphology including erosion of banks and loss of agricultural land, etc. 	 Material sourcing will be thoroughly assessed in the project ESIA. Contractors will be prohibited from opening new areas in local Rivers for extracting and/or sourcing sands, especially areas in local rivers that remain in relatively good natural conditions and areas that support fish of conservation importance. 	Contractors	PIU/ <u>ACCE</u> <u>SS</u>
		 Community adjoining local rivers will be mobilized in the monitoring of contractors. 		
Drainage Congestion	 Construction of diversion road on the river/ Khal/canal create drainage congestion; Stockpiling of 	 Pier of the existing bridge structures and other construction waste should be clearly removed from the construction site during dismantling of existing structure; Construct diversion road on the river/khal/canal by keeping provision of open space so that water flow 	Contractors	PIU/ <u>ACCE</u> <u>SS</u>
	construction materials in the river/khal/canal also create drainage congestion.	 cannot hamper by the construction activities; Immediately remove all the construction debris from the construction site as well as from the water bodies in a planned way; Duration of stockpiling should be minimized as much as possible; Avoid the encroachment of the water bodies; Protect water bodies from sediment loads by silt screen or bubble curtains 		

			Responsik	vility
Issues/ Activities	Potential E&S Impacts	Proposed Mitigation Measures	Implementation	
		 Construction activity should be recommended during the dry season; Construction workers shall be instructed to protect water resources; 		
Road Traffic and Accidents	 Increased traffic use of narrow access road by construction vehicle will affect the movement of normal road traffics and the safety of the road users specially the students 	 The contractor should prepare proper Traffic Management Plan (TMP) during starting of construction & follow it strictly; In this TMP, the road safety measures such as speed breakers, warning signs/lights, road safety signs, flagman etc. should be included to ensure uninterrupted traffic; Movement specially at nearby the educational (Schools, colleges, Madrasha etc.), community infrastructure (mosques, graveyards, Prayer Ground etc.) and health complex; In addition, BRTA traffic rules and regulations should be strictly followed; Divert traffic to follow alternative routes to avoid traffic jams; All construction drivers will undergo 	Contractors	PIU/ <u>ACCE</u> <u>SS</u>
		Defensive Driving training and talking with mobile phones during driving will be forbidden.		
Landscape and Aesthetics	 Excavation of borrow pits, stock piling of construction materials, placing of construction equipment and parking of construction vehicles; Presence of construction camps, equipment and their activities; Movement of construction vehicles on the existing road network and temporary haul roads; Closure of existing bridges by construction of diversion road. 	 Parking of construction vehicles and stockpiling of construction materials/excavated earth should be done in systematic way to avoid the damaging of aesthetics of the site; Duration of stockpiling should be minimized as much as possible; Vegetation plantation after completion of the construction work; Completely remove the construction camp facilities, equipment's and their activities; Limit the speed of the vehicles and cover the vehicles during the movement or transportation of materials on the existing road network and temporary haul road; Plantation of trees at the construction site after completion of the construction site immediately. 	Contractors	PIU/ <u>ACCE</u> <u>SS</u>
Occupational Health and Safety	 Campsites for construction workers and Safety are the important locations that have significant impacts such as health and safety hazards on local resources and 	 Construction workers camp shall be located at least 500 m away from the nearest habitation and follow GIIP such as those described on <u>Worker</u> <u>Accommodations: Process and</u> <u>Standards (IFC/EBRD 2006)</u>;: Please find: <u>https://www.ifc.org/wps/wcm/conne</u> <u>ct/topics ext content/ifc external c</u> 	Contractors	PIU/ <u>ACCE</u> <u>SS</u>

Issues/ Activities	Potential E&S Impacts	Proposed Mitigation Measures	Responsib	
	-		Implementation	Supervision
	infrastructure of nearby communities.	orporate_site/sustainability-at- ifc/publications/publications_gpn_wo rkers accommodation		
	 Lack of proper infrastructure facilities, such as housing, water supply and sanitation facilities will increase pressure on the local services and generate substandard living standards and health hazards 	 Adequate housing for all workers should be provided avoiding over crowing; Safe and reliable water supply; Hygienic sanitary facilities and sewerage system. 	Contractors	PIU/ <u>ACCE</u> <u>SS</u>
	 Management of wastes is crucial to minimize impacts on the environment. 	 Ensure proper collection and disposal of solid wastes within the construction camps; Insist waste separation by source; organic wastes in one container and inorganic wastes in another container at sources; Dispose organic wastes in a designated safe place on daily basis; The organic wastes should be always covered with a thin layer of sand so that flies, mosquitoes, dogs, cats, rats, etc. are not attracted; 	Contractors	PIU/ <u>ACCE</u> <u>SS</u>
		 Locate the garbage pit/waste disposal site minimum 500m away from the resident area so that people are not disturbed with the odor likely to be produced from anaerobic decomposition of wastes at the waste dumping places. 		
	 Risks of diseases to be transmitted including malaria, exacerbated by inadequate health and safety practices. Risk of work crews spreading sexually transmitted 	 Provide adequate health care and sanitation facilities within the construction sites; Train all construction workers in basic sanitation and health care issues and safety matters and on the specific hazards of their work; Provide HIV awareness programming, including STI (sexually transmitted infections) and HIV information, education and communication for all 	Contractors	PIU/ <u>ACCE</u> <u>SS</u>
	infections and HIV/ AIDS.	 workers on regular basis; Covid-19 protocols will be adopted by contractors and all IAs Regular mosquito repellant spraying during monsoon periods. 		
	 Health and safety risks to the construction workers and site visitors leading to severe injuries and deaths. 	 Develop detailed OHS Management Plan for each site which shall include, but not be limited to: Task-specific risks assessments; Standard Operating Procedures (SOPs) associated with each task which will include capacity / skill requirements as 	Contractors	PIU/ <u>ACCE</u> <u>SS</u>

			Responsib	oility
Issues/ Activities	Potential E&S Impacts	Proposed Mitigation Measures	Implementation	-
		 well as required Personal Protection Equipment associated with the task; Daily 10 minute safety talks to every working crew for awareness and refreshing of the OHS risks associated with the tasks to be performed as well as procedures / chain of command in case of incidents or accidents; Key Performance Indicators (KPI) tracking man-hours without incidents and an objective os zero tolerance / zero fatalities; Periodic Safety Audit / Inspections; and Permanent capacity building for workers. 		
		 Provide the workers a safe and healthy work environment; Provide appropriate PPE for workers, such as safety boots, helmets, masks, gloves, protective clothing, goggles, full-face eye shields and ear protection; Maintain the PPE properly by cleaning dirty ones and replacing them with the damaged ones; Appoint an environment, health and safety manager to look after the health and safety of the workers; 		
		 Inform the local authorities responsible for health, religious and security before commencement of civil works and establishment of construction camps so as to maintain effective surveillance over public health, social and security matters. Prepare and enforce a Life and Fire Safety protocols consistent with GIIP as part of the C-ESMP. 		
	 Lack of first aid facilities and health care facilities in the immediate vicinity will aggravate the health conditions of the victim. 	 Provide health care facilities and first aid facilities are readily available; Document and report occupational accidents, diseases, and incidents and actions taken; Identify potential hazards to workers, particularly those that may be life threatening and provide necessary preventive and protective measures; Provide awareness to the construction drivers to strictly follow the driving rules; Provide adequate lighting in the construction area and along the roads in the construction site. 	Contractors	PIU/ <u>ACCE</u> <u>SS</u>
Community Health and Safety	 Accidents on the approach road and construction site; Noise and dust pollution; Communicable diseases can spread 	 Include the related E&S provisions in the C-ESMP/O-ESMP with payment milestones; Prior to start the construction activities contractor will inform the local community; Instruct the drivers and limit the speed of the vehicles; 	Contractors	PIU/ <u>ACCE</u> <u>SS</u>

	Dotontial E&S Impacts	Drongood Mitigation Massures	Responsib	oility
Issues/ Activities	Potential E&S Impacts	Proposed Mitigation Measures		Supervision
	among the local community. • Risk of SEA/SH	 Regular health checkup of the workers and awareness training about the communicable diseases; Proper lighting at the project site during the night time; Avoid unnecessary noise pollution; Spraying water in the dry surface to reduce the dust pollution Provide proper access control to the project site and unauthorized entry to the project site will be controlled by deploying security personnel. Enforce a Code of Conduct for all the workers including the security personnel Set up and run a SEA/SH compliant GRM Raise awareness among the workers, communities and stakeholders on 		
		SEA/SH, human trafficking, and the project GRM		
Operation Phase				
Air Pollution	 Dust emission from the increasing number of vehicles in the site area; Vehicular emission from burning fuels. 	 Establish the speed breaker to limit the speed of the vehicle near the site; Strictly follow the BRTA rules and regulations; Increase number of plantations by adding new species of trees on the appropriate locations after consultation with the concern authority. 	BLPA / NBR	Relevant Ministries with the assistance of DoE
Surface Water Pollution	 Remaining construction materials may be washed by the rainfall into the water sources and lead to sedimentation and increase turbidity; Hazardous materials spilled by accidents; Soil erosion during rainy season can contaminate nearby surface water. 	 Remaining construction materials will be completely removed from the proposed project site after completing of the construction activities; Cover the bare surface by plantation of trees/vegetation to reduce the surface soil erosion; Speed control measures close to the site to reduce the occurrence of accidents; Bank protection work can be done at the site; Avoid rainy season for continuing any development activities. Permanent maintenance and cleanup of drainage works, specially prior to monsoon to remove potential road trash and other pollutants that could be washed down with heavy rains or cause clogging. 	BLPA / NBR	Relevant Ministries with the assistance of DoE
Ground Water Pollution	 Accidental spillage of hazardous chemicals and materials. 	 Cause clogging. EPR Plan, including contingency plans in case of accident spills. Well defined area within Ports for isolation of leaky cargo, including a SOP for containment compliant with GIIP. 	BLPA / NBR	Relevant Ministries with the assistance of DoE

Issues/ Activities	Potential E&S Impacts	Proposed Mitigation Measures	Responsit	
issuesy Activities			Implementation	Supervision
		 Speed control measures close to the site to reduce the occurrence of accidents; Inform to the concern authority to take necessary action to reduce the contamination of groundwater. 		
Hydrology and Flood pattern	 Increase flood/ water logging/ drainage condition; Encourage for erosion and siltation. 	 From planning stage and site selection local hydrology and flooding level will be considered which will needs to be followed at the operation stage; Vertical navigation clearance should be kept in design and planning at the operation stage; A separate and details hydro- morphological study should be conducted before starting construction activities; Site should be clean properly after completion of the construction activities so that the natural drainage system may not hampered. 	BLPA/ NBR	Relevant Ministries with the assistance of DoE
Noise Pollution	 Faulty engine and hydraulic horn may increase the noise level. 	 Ensure a designated area for traffic waiting to clear customs, with adequate noise abatement to avoid nuances to potential nearby receptors. Noise will be periodically monitored through the facilities' perimeter and at sensitive receptors. Necessary instruction for the drivers; Establishment of signboard near the sensitive receptors like mosques, schools, temple, bazar etc. 	BLPA / NBR	Relevant Ministries with the assistance of DoE
Flora and Fauna	 Dust will hinder vegetation growth; Increase number of death of wildlife and collision with the vehicles; Avifauna will be affected by the movement of vehicles; Fish and other aquatic animals will be affected. 	 Re-plantation of various suitable local trees can be done on the slopes of the roads or the suitable locations around the project site; Establish monitoring system to avoid road kills of animals from traffic at the nearby port connecting roads; movement in the port areas No disturbance for aquatic animal and keeps provision for the fish and other aquatic animals movement; Diversion road should be removed properly as soon as possible; Construction workers shall be instructed to protect natural resources, flora and fauna, including wild animals; Natural river/khal/canal will be reinstated after completion of construction works; Fingerling (fish) can be released to the river/khal/canal near the waterbodies/rivers/canals to the sites to boost up the fish resources. 	BLPA / NBR	Relevant Ministries with the assistance of DoE
Landscape and Aesthetics	 Land use of the proposed project area will be changed; Improper removal of construction camp facilities and 	 to boost up the fish resources. Tree/vegetation plantation at the suitable site; Proper removal of construction camp facilities and construction wastes from the site after completion of the works; 	BLPA / NBR	Relevant Ministries with the assistance of DoE

Issues/ Activities	Potential E&S Impacts	Proposed Mitigation Measures	Responsil	
			Implementation	Supervision
	other construction waste will affect landscape and aesthetics.	 The contractor will properly manage excavated borrow pit area, it will be preferred to use dredging materials after quality testing, so that it doesn't left off blank at the operation stage. 		
Management of refrigeration units, hazardous materials and cargo	 Lack of related safety and security protocols and skilled personnel 	 Ensure strict protocols with appropriate equipment Place the hazardous materials and cargo in a contained place away from the normal materials/cargos and ensure that the place is designed with appropriate civil and structural engineering 	BLPA / NBR	Relevant Ministries with the assistance of DoE
Labor unions and labor rights	 Lack of proper enforcement of the government's labor rights/rules 	 Labor Management Procedures to be enforced guaranteeing freedom of association and collective bargain, no discrimination and compliance with the relevant ILO Conventions including honoring the <u>Fundamental Principles</u> and Rights at Work 	BLPA / NBR	Relevant Ministries with the assistance of DoE
Community health and safety	Accidents on the approach road and construction site Noise and dust pollution Communicable diseases can spread among the local community Risk of SEA/SH Risk of human trafficking	 Enforce and traffic management plan and instruct the drivers and limit the speed of the vehicles; Regular health checkup of the workers and awareness training about the communicable diseases; Proper lighting at the project site during the night time; Avoid unnecessary noise pollution; Spraying water in the dry surface to reduce the dust pollution Provide proper access control to the project site and unauthorized entry to the project site will be controlled by deploying security personnel. Enforce a Code of Conduct for all the workers including the security personnel and set up and run a SEA/SH compliant GRM Raise awareness among the workers, communities and stakeholders on SEA/SH, human trafficking and the project GRM 	BLPA /NBR	Relevant Ministries with the assistance of Police
Occupational Health and Safety	 Lack of proper infrastructure facilities, such as housing, water supply and sanitation facilities will increase pressure on the local services and generate substandard living standards and health hazards 	 Project GRM Adequate housing for all workers should be provided avoiding over crowing; Safe and reliable water supply; Hygienic sanitary facilities and sewerage system. 	BLPA /NBR	Relevant Ministries
	 Management of wastes is crucial to minimize impacts 	 Ensure proper collection and disposal of solid wastes within premises Insist waste separation by source; organic wastes in one container and 	BLPA /NBR	Relevant ministries

	Detential F8 C Imposte	Dreneed Mitigation Massures	Responsib	ility
Issues/ Activities	Potential E&S Impacts	Proposed Mitigation Measures		Supervision
	on the environment.	 inorganic wastes in another container at sources; Dispose organic wastes in a designated safe place on daily basis; The organic wastes should be always covered with a thin layer of sand so that flies, mosquitoes, dogs, cats, rats, etc. are not attracted; Locate the garbage pit/waste disposal site minimum 500m away from the resident area so that people are not disturbed with the odor likely to be produced from anaerobic decomposition of wastes at the waste 		
	 Risks of diseases to be transmitted including malaria, exacerbated by inadequate health and safety practices. Risk of work crews spreading sexually transmitted infections and HIV/ AIDS. 	 dumping places. Provide adequate health care and sanitation facilities within the construction sites; Train all construction workers in basic sanitation and health care issues and safety matters and on the specific hazards of their work; Provide HIV awareness programming, including STI (sexually transmitted infections) and HIV information, education and communication for all workers on regular basis; Covid-19 protocols will be adopted by contractors and all IAs Regular mosquito repellant spraying 	BLPA /NBR	Relevant Ministries
	 Health and safety risks to the construction workers and site visitors leading to severe injuries and deaths. 	 Regular mosquito repenant spraying during monsoon periods. Develop detailed OHS Management Plan for each site which shall include, but not be limited to: Task-specific risks assessments; Standard Operating Procedures (SOPs) associated with each task which will include capacity / skill requirements as well as required Personal Protection Equipment associated with the task; Daily 10 minute safety talks to every working crew for awareness and refreshing of the OHS risks associated with the tasks to be performed as well as procedures / chain of command in case of incidents or accidents; Key Performance Indicators (KPI) tracking man-hours without incidents and an objective os zero tolerance / zero fatalities; Periodic Safety Audit / Inspections; and Permanent capacity building for workers. Provide the workers a safe and healthy work environment; Provide appropriate PPE for workers, such as safety boots, helmets, masks, 	BLPA /NBR	Relevant ministries

	Deterrich FOC have a to		Responsil	bility
Issues/ Activities	Potential E&S Impacts	Proposed Mitigation Measures	Implementation	Supervision
	• Lack of first aid	 gloves, protective clothing, goggles, full-face eye shields and ear protection; Maintain the PPE properly by cleaning dirty ones and replacing them with the damaged ones; Appoint an environment, health and safety manager to look after the health and safety of the workers; Prepare and enforce a Life and Fire Safety protocols consistent with GIIP Provide health care facilities and first 	BLPA /NBR	Relevant
	 Lack of first ald facilities and health care facilities in the immediate vicinity will aggravate the health conditions of the victim. 	 Provide iteratin care facilities and first aid facilities are readily available; Document and report occupational accidents, diseases, and incidents and actions taken; Identify potential hazards to workers, particularly those that may be life threatening and provide necessary preventive and protective measures; Provide awareness to the drivers to strictly follow the driving rules; Provide adequate lighting in the premises and along the roads in the construction site 	DLPA /INDK	Ministries

ENVIRONMENTAL AND SOCIAL MANAGEMENT PROCEDURES

1.10General

This chapter outlines the framework for assessing and managing environmental and social issues in different sub-projects. It also provides necessary procedures and tools for screening and assessing environmental and social impacts. Each phase-wise development's environmental and social assessment need to be carried out based on the provisions of the Environment Conservation Acts and Rules of GoB, ES Management Principles and the relevant World Bank's Environmental and Social Standards (ESSs).

1.11E&S Management Principle

Due to the nature of some of the proposed project activities of <u>ACCESS</u>- RTTF 1 and their potential environmental and social risks and impacts, the project falls under 'RED' category according to ECR, 1997 and also rated as 'HIGH' as per the World Bank ESS1 risk category. This requires detailed ESIAs and execution of environmental and social management plans for relevant sub-projects. Therefore, the ESMF is prepared based on the following principles that can lead the planning and implementation of the project activities.

- 1. The PCC/ACCESS at the national level and Project Directors (PD) of PIUs of the IAs at the project level are responsible for the compliance with national policies, regulations, and WB ESSs and Guidelines, as mentioned in this ESMF report. The ESMF will serve as the basis for ensuring ES compliance.
- 2. PDs of the respective PIUs/ACCESS- MPA program, is responsible for obtaining environmental clearance from DoE, local government agencies and World Bank, as required. IEE, ESIA and ESMP need to be prepared for activities as determined by DoE. In case, requirements of DoE's ESIA guideline differ from those of WB ESF, the more stringent standards and requirements will apply. Planning and design of the any additional activities should ensure ES screening, based on which further ES assessment will be carried out to develop ESMPs.
- 3. Environmentally Sensitive areas, cultural sites, restricted or disputed lands (of identified during project implementation) should be taken care of with appropriate mitigation or compensation measures during implementation.
- Participation of stakeholders (especially local communities) should be ensured by PIUs/<u>ACCESS</u>-MPA program in planning, implementation and monitoring of each sub-components and associated activities.
- 5. PIUs will inform project stakeholders about project interventions and its potential impacts on the surrounding ES elements. PIUs/ACCESS- MPA program will ensure appropriate institutional set up for implementing environmental and social management plan and inter-agency coordination. PIUs should also ensure that bidding documents for construction contractors have specific clauses to ensure implementation of ESMPs, as required.
- 6. Contractors to be engaged for construction/renovation/expansion/repair and maintenance and equipment installation under the project will ensure provision of First Aid Kit at camp/work site with proper drinking water and sanitation facilities. Laborers' health and safety measures shall be ensured and use of personal protective equipment shall be at place.
- 7. PIU/<u>ACCESS</u>- MPA program, will ensure safety provision has been provided to all the sub project construction sites.
- 8. PIU/<u>ACCESS</u>- MPA program will undertake public disclosure of information about the project interventions and potential impacts.
- 9. In case co-financing PIU/<u>ACCESS</u>- MPA program by other development partners, apply ESF to all activities throughout the project cycle. All E&S assessments, instruments and documents will be

prepared in accordance with the ESF and the Bank will conduct its due diligence of these instruments and documents. During implementation, the GoB will supervise and monitor E&S risks and impacts of the entire project activities, in accordance with the E&S instruments and documents and will ensure all supervision records and project sites are accessible to both WB and DPs. WB and DPs may also conduct joint supervision missions. However, there will be a single Grievance Redress Mechanism (GRM) covering the PIU/<u>ACCESS</u>- MPA program.

10. The principles of CERC, as provided by the World Bank's policies and procedures, are: (i) it represents bridge financing for immediate emergency recovery needs while other more medium term support is made available; and as such, (ii) it should focus on activities that help minimize emergency impacts on affected communities (for instance, reconnecting roads temporarily; repairs to water systems, schools, etc.), and (iii) it should not include medium term institutional development, capacity building and reconstruction of infrastructure requiring complex engineering assessments, designs and execution. Where risks and impacts of planned CERC activities overlap in nature and geographic scope with those identified in the existing ESMFs, the environmental and social provisions for mitigating risks and impacts in the existing ESMFs should apply. In event overlap is not established, new environmental and social provisions for mitigating risks and impacts will be advanced under the present CERC-ESMF.

1.12 Environmental and Social Assessment and Management Process

- PIUs in coordination of the ES experts of the 4 PIUs will provide technical backstopping and coordination support to the PCC to perform the ES screening of the respective components of the ACCESS. The relevant ES experts of PIUs will start the task during the initial stage of the project implementation.
- If ES Screening would identify any activities that requires further ES Assessment, respective PD of that PIU in coordination of other relevant staff will engage an independent ESIA consulting firm to generate a detail ES baseline of the project, conduct initial scoping (or IEE) and prepare a ToR for ESIA study.
- PIUs will share the scoping/IEE report along with the draft ESIA ToR to respective clearance office of DoE.
- PCC with support of the respective PIU will review, and clear screening and environmental assessment reports made by Environmental consultant before submitting for DoE clearance and provide necessary technical inputs.
- PCC through 4 PIUs will conduct verification of some screening and assessment through field visit.
- PIUs through relevant ES staff will ensure that environmental considerations are given enough attention, weight, and influence over selection of construction sites and improvement of infrastructures.
- Bid documents will be prepared by the respective PIU. ES consultants of PIUs will make sure necessary ES clauses are included in the bidding documents and ESMP implementation should be done by Contractors. PIUs consultants and other technical and M&E experts will supervise ESMP implementation and ES compliance. Furthermore, preparation of ESIA and ESMPs should be added as a separate item before bidding document references.
- All the activities of ACCESS will follow existing Environmental and Social Code of Practices (ESCoPs) prepared under ESMF.
- The project will ensure that ESIA addresses all potential ES direct and indirect impacts of the project throughout its life: pre-project, during project and operation stages; and suggest appropriate mitigation measures. If any additional impacts are identified, ESIA and ESMP should be reviewed and updated.
- Good International Industry Practice (GIIP) will be applied to mitigate all identified E&S impacts and risks associated with each sub-project activity and phase and will be described in their construction (C-ESMP) and operations (O-ESMPs) Environmental, Social, Labor, Occupational

Health and Safety, Community Health and Safety and Security Management Plans.

- A separate ES Assessment will be done, if CERC triggered. Disbursements under the CERC will be contingent upon the fulfillment of the following conditions: (1) the GoB has determined that an eligible crisis or emergency has occurred and the Bank has agreed and notified the GoB; (2) the Ministry of Finance has prepared and adopted the Contingent Emergency Response Implementation Plan that is agreed with the Bank; and (3) BLPA, NBR, and RHD have prepared, adopted, and disclosed safeguards instruments required as per Bank guidelines for all activities from the Contingent Emergency Response Implementation Plan for eligible financing under the CERC. In addition, any of the proposed activities, if induce the following potential impacts, will not be implemented under the CERC:
 - involve the significant conversion, clearance or degradation of critical natural habitats, forests, environmentally sensitive areas, significant biodiversity and/or protected conservation zones;
 - will cause, or have the potential to result in, permanent and/or significantly damage to nonreplicable cultural property, irreplaceable cultural relics, historical buildings and/or archaeological sites;
 - will negatively affect rare or endangered species;
 - will result in involuntary land acquisition or resettlement;
 - require or involve purchase, application or storage of pesticides or hazardous materials and use of land that has disputed ownership, tenure or user rights.

A negative list of CERC component is furnished in Annex K.

1.13Environmental and Social Management Procedure

1.13.1 Overall Procedure

The overall environmental and social management procedure is shown in the figure below. After the sub-project has been developed with outline design and location/alignment options, screening of environmental and social risks can be done. It is expected that most of the sub-projects will require some form of feasibility study. This will help in the preparation of E&S documents such as IEE/ESA, ESIA, RAP and ESMP. The recommendations from these E&S documents need to be incorporated by the detailed design team and also incorporated into the tender (bidding) documents. PMU would then need to implement the proposed mitigation measures, monitor and report compliance.

1.13.2 **Project Screening**

The formal environmental and social assessment starts with proposed interventions' environmental and social screening (Annex A). The purpose of the




Figure 0.1: Overall Procedure of Environmental & Social Management

environmental screening is to get relevant concerns addressed in the project's design phase. Environmental and Social Screening will determine whether sub-project interventions will require an IEE/ESA or a full scale ESIA. Using the screening forms, the proposed sub-projects interventions will be screened by PIU/PMC to identify any potential adverse impacts/effects from the sub project activities and stage of further assessment with preparation of separate environmental management plan to be required for the PIU under ACCESS MPA program.

The environmental and social screening would involve: (i) reconnaissance of sub-project area and its surroundings; (ii) identification of major sub-project activities; and (iii) preliminary assessment of the impacts of these activities on the ecological, physio-chemical and socio-economic environment of the sub-project surrounding areas and considerations that need to be further investigated through IEE/ESA or ESIA.

1.13.3 Preparation of E&S Documents

As per the procedures provided in the table below, for High and Substantial Risk Category sub-projects, detailed ESIA will be required. These should include site-specific information (e.g., environmentally sensitive areas, or need to better define and understand potential issues, brief description of impacts specifying well defined mitigating measures and adopting accepted operating practices and monitoring). The BLPA subcomponents (1a, 2a, and 3f) are categorized as substantial.

Sub-Project Phase	Procedure	Responsibility
Project Identification	Environmental and Social Screening of sub-project (Annex A)	PIU
/ Pre-Feasibility	Consultations with key stakeholders (as per SEP)	PIU
	Preparation of ToR for ESIA	Prepared by E&S Consulting Firm, reviewed and cleared by IAs and the WB
Feasibility Study / Design	Conduct ESIA	Prepared by E&S Consulting Firm, reviewed and cleared by IAs and the WB
	Public consultations (as per SEP)	PIU
	If required, prepare RAP following the RPF prepared for the project.	PIU
	Review and modify ESCOPs (provided in Annex G)	PIU
	If required, prepare Cultural Heritage Management Plan.	PIU
Detailed Design & Tendering	Ensure Mitigation measures (from ESMP) are included in Design	PIU
	Ensure ESMP and LMP aspects are included in Bidding Documents	PIU
Construction Works	Implement and monitor ESMP	PIU
	Update ESIA (and ESMP) as required	PIU
Post-Construction	Environmental and Social Monitoring	IAs, third party (E&S Consulting Firm) (BLPA)

Table 0.1: Procedures for High and Substantial Risk Sub-Projects

1.13.4 Environmental and Social Impact Assessment

The purpose of ESIA is to give the environment and people its due importance in the decision-making process by clearly evaluating the environmental and social consequences of the proposed study before action is taken. Early identification and characterization of critical environmental and social impacts allows the public and the government to form a view about the environmental viability and social acceptability of a proposed development project and what conditions should apply to mitigate or minimize those risks and impacts.

The ESIAs will utilize a well-planned and all-inclusive communication and consultation strategy and include a baseline survey covering the prevailing status of income, employment, education, age, skills and other socio-economic aspects along with cultural and community aspects in the areas. The assessment will feed into the individual Resettlement Plans prepared for each site and will be incorporated, along with consultation feedback from those identified in the PAP census and all other relevant stakeholders, in the development of mitigation measures, especially livelihood strategies.

IAs will undertake a survey for identification of the persons and their families likely to be affected by the project. Every survey shall contain the following information of the project affected families-

- Members of families who are residing, practicing any trade, occupation or vocation in the project affected area;
- Project Affected Families who are likely to lose their immovable assets, commercial establishment, agricultural land, employment or are alienated wholly or substantially from the main source of their trade occupation or vocation;
- Families belonging to indigenous categories;
- Vulnerable persons;
- Families that are landless (not having homestead land, agriculture land or ether homestead or agriculture land) and are below poverty line, but residing in the affected area;
- Losing access to private property or common property resources.

IAs on completion of the assessment will disseminate the results among the affected community. Based on the assessment, the project will prepare an action plan to mitigate or minimize the adverse impacts identified during the survey. The draft mitigation plan in form of a RAP will be again disseminated among the affected individuals/ community. The feedback received from the affected groups will be incorporated to the extent possible before finalization of the RAPs. Procedure of RAP has been separately discussed in detail in the Phase 1 Resettlement Policy Framework (RPF).

The initial screening carried out as part of preparation of this ESMF has not found any indigenous communities as potential project affected persons (PAPs). However, additional in-depth screening and assessment will be carried out during site-specific ESIA/ESMP preparation and if at that time, such indigenous communities are found, relevant mitigation measures will be put forward with relevant small ethnic community development plan, with "free, prior and informed consent" as relevant.

According to the project implementation planning, the activities that need ESIA will be implemented at different periods and hence, site-specific ESIAs will be required prior to the actual intervention start. In the preparation phase, the ESIA shall achieve the following objectives-

- To establish the environmental and social baseline in the study area (a guideline to establish the baseline is given in Section 4.4), and to identify any significant environmental issue;
- To assess these impacts and provide for measures to address the adverse impacts by the provision of the requisite avoidance, mitigation and compensation measures;
- To integrate the environmental issues in the project planning and design;
- To develop appropriate management plans for implementing, monitoring, and reporting the environmental mitigation and enhancement measures suggested.

The impact assessment will be conducted using major stages as shown in the Figure 6.2.

Stage 1: Planning

Soon after the commencement of project, based on desk study, reconnaissance survey and experience of earlier similar projects, detailed

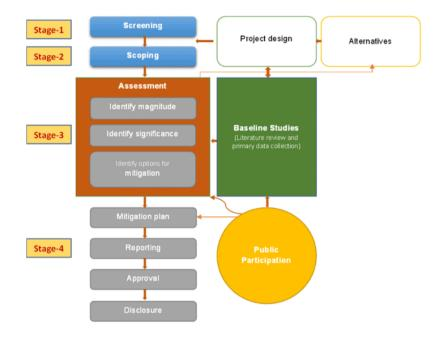


Figure 0.2: Process of Impact Assessment

methodology and schedule should be prepared for the effective and timely execution of the Environmental and Social Impact Assessment.

- **Desk Study:** To collect the secondary information and checking out the methodology for carrying out the ESIA study and fixing of responsibilities of the EA team members for preparing a complete, addressing all issues, Environmental and Social Management Plan.
- **Reconnaissance survey:** To collect the first-hand information about the project area and develop a perspective of the entire team and revise the methodology and work program.
- Experience from Earlier Project:
 - Focus on the main issues: The ESIA must not try to cover too many topics in too much detail.
 Effective scoping can save both time and money by focusing the ESIA studies on the key issues.
 - ESIA requires the formation of a multidisciplinary team and the leadership of a strong Coordinator. The range of effects considered in the ESIA requires the skills of technical experts to be employed on an assessment team, led by a Team Leader. It is important to involve the right people (e.g., scientists, engineers, policymakers, government representatives, representatives of public interest groups and the local community) and

agencies (e.g., the developer, the aid agency, regulatory authorities and politicians) in the ESA process. Selection will be made through consultation at different stages.

- \circ Make maximum use of existing information before engaging expensive field studies.
- **Determination of Project influence Area**. The project influence area will be finalized based on the reconnaissance survey and desk study and technical assessment.
- Present clear and appropriate options for mitigation of impacts and for sound environmental and social risk management. Mitigation is an integral part of impacts assessment. Application of appropriate mitigation can eliminate or reduce negative impacts, and improve the net overall environmental performance of a project. Hence, public consent and practical viability will be considered in proposing mitigation measures.
- **Post-ESIA** audits and monitoring programs are essential to ensuring that ESIA commitments are carried out and that future ESIA improve. An effective monitoring plan will be proposed in consultation with the client and the World Bank. Proper budgeting will be ensured for smooth functioning of monitoring plan proposed.

Stage 2: Scoping

Scoping will identify which of the activities has a potential to interact with the environment. Scoping will be conducted early in the ESA process so that a focus on the priority issues (i.e., those that have the greatest potential to affect the natural and/or environment) can be established for the rest of the ESA process. After scoping, necessary consultation with stakeholders will be made to incorporate any unattended issues. Key elements/inputs to the scoping exercise will be as follows:

- Gathering and reviewing existing environmental data like atmosphere, climate, topography, congestion area, alternative requirement, land use pattern, hydrology and drainage pattern, major River and waterways, religious, cultural and archaeological sites and sensitive areas.
- Identifying project stakeholders; including PAPs, marginalized and vulnerable groups, women, poorest of the poor, Government and nongovernment agencies (utilities), Bangladesh Water Development Board, LGED, Agricultural Department, Department of Environment (DoE), local government institutions, other relevant government department and ministries, etc.
- Assemble and review relevant legislative requirements, environmental and social standards and guidelines (national and international) associated with the proposed development, and the World Bank's operational policies and standards.
- Gathering existing information sources and local knowledge;
- Informing stakeholders of the project and its objectives and get input on the ESA;
- Identifying the key environmental concerns (community and scientific) related to a project and the relative importance of issues;
- Defining/preparing the ESA work program, including a plan for public and stakeholder involvement;
- Carrying out monitoring of natural environment including air, water, soil, noise etc.
- Defining the range of project alternatives to be considered.
- Obtaining agreement/consensus on the methods and techniques to be used in ESA studies and document preparation;
- Determining/freezing the spatial and temporal boundaries for the ESA studies.

The following issues will be addressed through scoping, but will not be limited to.

- To improve the quality of ESA information by focusing scientific efforts and ESA analysis on truly significant issues;
- To ensure environmental concerns identified and incorporated early in the project planning process, at the same time as cost and design factors are considered;

- Reducing the likelihood of overlooking important environmental issues;
- Thinning the chance of prolonged delays and conflicts later in the ESA process by engaging stakeholders in a constructive participatory process early in the ESA process.

Stage 3: Environmental and Social Impact Assessment

After conducting ESA/IEE, if necessary, the ESIA should be conducted, as per ToR for ESIA suggested in ESA/IEE and cleared by DoE. The process of ESIA study is briefly described below:

- Analysis of the Project Components: All the RHD, BLPA, NRB components and design specifications will be analyzed to get insight into the project activities. This will guide detail environmental baseline survey and particular investigations.
- Data collection on Environmental and Social Baseline: The proposed subprojects' environmental and social baseline conditions will be collected through field visits, surveys, and intensive consultation with local people. Intensive consultation with the stakeholders should be carried out to update the baseline condition to obtain their perceptions of the proposed activities and the possible impacts. A guideline to establish the baseline is given in Section 4.4.
- **Major Field investigations:** At this stage, detailed field survey (social and environmental) will be carried out to obtain information on the possible impact of the interventions on the environmental parameter.
- Assessment of Impacts: The impacts of the proposed subprojects on the environmental and social components will be identified through consultation with experts and local community. The impacts will be analyzed and graded qualitatively (e.g., high, medium, low) in order to identify the major impacts. The future-without-project (FWOP) condition will be generated through trend analysis using information collected. The future-with-project (FWIP) condition will be predicted using professional judgment of the multi-disciplinary team members based on information collected. Difference between the two (FWIP-FWOP) conditions will be taken as impact of the proposed interventions. The impact will also be monitored. Moreover, cumulative impacts of the project inside or outside the project area will be analyzed. Possible mitigation measures for alternatives of the project will be identified in this stage. For true impacts prediction following questionnaire will be

attempted to Very High (-) -5 answer: High (-) -4 How will 0 а Medium (-) -3 particular project Low (-) -2 activity give Very Low (-) -1 rise to an No Change 0 impact? How likely is it 0 Very Low (+) +1 that an impact Low (+) +2 will occur? What will be Medium (+) +30 the High (+) +4consequence Very High (+) +5 of each impact? Figure 0.3: Quantification of Environmental Impact

What will be

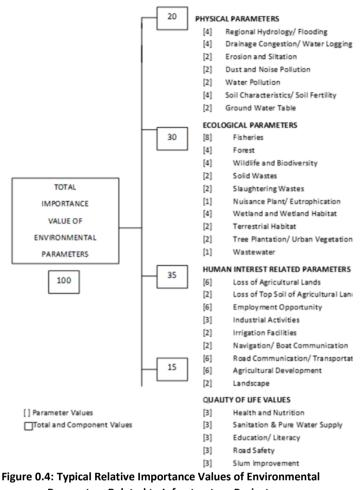
the spatial and temporal extent of each impact?

• **Evaluation of impacts:** Impact assessed on different parameters will be evaluated for both positive (+) and negative (-) impacts considering magnitude, immediacy, reversibility and

sustainability. Phase I ESIA studies will be used to understand the impact assessment for subsequent phases. Impacts can also be quantified for the infrastructure projects; a typical subproject can evaluate the impact using the formula described below:

• Preparation of Environmental and Social Management Plan (ESMP): The ESMP will be

prepared suggesting mitigation measures for minimizing the effect of the negative impacts, compensation measures for the negative impacts which cannot be mitigated, enhancement measures for increasing the benefits of the positive impacts, emergency plan for taking care of natural hazards and accidental events. An environmental and social monitoring plan will also be suggested in the ESMP. Each component of the ESMP will be divided into pre-project, during project, post project and operation and maintenance phases. Responsibilities of the institutions in the implementation of the ESMP will be suggested to ensure efficient utilization of all the parties involved. The ESMP should also include institutional



Parameters Related to Infrastructure Projects

capacity assessment and capacity building plan.

- ESIA Report Preparation: All the findings would be presented in the ESIA reports as per ToR. A preliminary ToR for ESIA is given in Annex E. Annex F is an indicative guideline on preparing ESIA report.
- Environmental Assessment and Management for Resettlement Sites: Environmental assessment and management principles and requirements described above will be equally applicable for the construction of the resettlement sites (if any). If necessary, a generic guideline to conduct ESIA of resettlement site/s will be prepared during the detail ESIA.
- The contingency plan will be developed in consultation with national and local healthcare facilities, to ensure that arrangements are in place for the effective containment, care and treatment of workers who have contracted COVID-19. The contingency plan will also consider the response at the events of infections among the workforce, community transmission is taking place and when it is likely that access to and from a target area will be restricted to avoid spread of COVID-19.
- The contingency plan will be lucid to SEA/SH risks screening and putting in the corresponding measures to prevent and mitigate the SEA/SH risks. The contingent incidents will be duly registered with the GRM with observations of anonymity protocol. The Emergency Action Plan

(EAP) will have contingency budget for any possible referral services available in the beneficiary areas.

• Contingency Plan for COVID-19: ACCESS- MPA Program will develop a contingency plan following the WHO guidelines and the World Bank requirements for each district to put in place procedures in the event of COVID-19 reaching the area or already there. The contingency plan will be developed in consultation with national and local healthcare facilities, to ensure that arrangements are in place for the effective containment, care and treatment of workers who have contracted COVID-19. The contingency plan will also consider the response at the events of infections among the workforce, community transmission is taking place and when it is likely that access to and from a target area will be restricted to avoid spread of COVID-19. The contingency plan will be articulate to SEA/SH risks screening and putting in the corresponding measures to prevent and mitigate the SEA/SH risks. The contingency Plan will be duly registered with the GM with observations of anonymity protocol. The Contingency Plan will be developed in consideration of the potential challenges with the project staff and workers in COVID-19 situations including health and safety of the workforce as well as the beneficiary communities.

Stage 4: Stakeholder Consultation and Public Disclosure

"Public consultation" refers to the process by which the concerns of affected persons and other stakeholders who have plausible stake in the environmental and social impacts of the project or activity are ascertained with a view to taking into account all the material concerns in the project or activity design as appropriate. As part of the stakeholder consultation process, all the relevant stakeholders will be identified with particular focus on directly affected persons and the disadvantaged and marginalized groups and peoples.

The consultations will ensure participation of all the relevant stakeholders and where necessary separate consultations will be organized for the women and disadvantaged and marginalized groups. After completion of the public consultation, the feedback on environmental and social risks and impacts will be addressed and appropriate mitigation measures will be included in the ESIA and ESMP. The final ESIA report, so prepared, shall be submitted by the client to the concerned authority for appraisal.

1.13.5 Environmental and Social Management Plan (ESMP)

This section presents the project's outline environmental and social management plan (ESMP). A more detailed version of ESMP must be included in the ESIA of the ACCESS MPA Program subprojects.

1.13.5.1 Scope and Objectives of ESMP

The basic objective of the ESMP is to manage adverse impacts of program interventions in a way that minimizes the possible adverse impact on the environment and people of the program influence area. The specific objectives of the ESMP are to-

- Identify the mitigation measures during ESMF and ESIA; and facilitate implementation of those during implementation of the project
- Maximize and sustain potential program benefits and control negative impacts;
- Draw responsibilities for program proponent, contractors, consultants, and other members of the program team for the environmental and social management of the program;
- Define a monitoring mechanism and identify monitoring parameters in order to:
 - Ensure the complete implementation of all mitigation measures,
 - Ensure the effectiveness of the mitigation measures,
 - Maintain essential ecological process, preserving biodiversity and where possible restoring degraded natural resources and habitats; and
 - Assess environmental training requirements for different stakeholders at various levels.

 The ESMP will be managed through a number of tasks and activities and site-specific management plans. One purpose of the ESMP is to record the procedure and methodology for managing mitigation identified for each negative impact of the program. The management will clearly delineate the responsibility of various participants and stakeholders involved in the program's planning, implementation, and operation.

1.13.5.2 Inclusion of Relevant Components of ESMP in Contract Documents

The specific ESIA should include a section on special environmental clauses (SECs) to be incorporated in the Tender Document under General/Particular Specification. These clauses aim to ensure that the Contractor carries out his responsibility of implementing the environmental and social management plan (ESMP), monitoring plan, and other environmental and safety measures. Such clauses may specify, for example, penalties for non-compliance as well as incentives to promote strong compliance. The various contractors must be made accountable to implement the plans and mitigation measures which pertain to them through contract documents and/or other agreements of the obligations and importance of the environmental and social components of the program. In addition, the specific ESIA will ask to submit an Environment Management Action Plan (EMAP) to encompass all of the detailed plans, measures and management systems they are required to develop and implement, to be based on the ESMF recommendation and ESIA findings, their work methodology, work force involvement, equipment's standard, and work scheduling.

1.13.5.3 Payment Milestones

Payments to contractors would be linked to environmental performance, measured by completion of the prescribed environmental and social mitigation measures. Contractors would be required to join forces with the executing agency, project management unit, supervising consultants and local population for the mitigation of adverse impacts of the program. Effective implementation of the proposed mitigation and monitoring measures would attract trained and experienced environmental management staff.

1.13.5.4 Guideline to Incorporate Environmental and Social Management in Bid Documents

The PIU consultants will be responsible for incorporating environmental management requirements in the bidding documents, with the assistance of the environmental and social consultants. The generic guidelines to incorporate environmental and social aspects in the bidding documents are listed below. These are examples only and shall be further elaborated and expanded upon based on the findings and recommendations of the specific ESIAs.

- Prepare cost estimates, to be incorporated in Bid Documents.
- Contractor version of the Environmental Management Plan along with the ESCoPs to be incorporated in the bid document's work requirements.
- Penalty clauses for not complying with ESMP requirements to be incorporated.
- Indicative penalty clauses are presented below (Addendum to Clause 17.2 Contractor's Care of the Works of FIDIC).
 - The contractor has to follow all traffic safety measures as defined in the technical specification. A specific amount shall be determined to handle the damage issue for non-conformity of traffic safety measures as per the decision of the PIU officials.
 - The contractor has to follow all environmental mitigation and management measures as defined in the technical specification read along with the Environmental and Social Management Plan for the specific project activities. A specific amount shall be determined to handle the damage issue for non-conformity of traffic safety measures as per the decision of the PIU officials.

- The contractor has to ensure that prior to every monsoon season, during the construction period; all the temporary and permanent cross drainage structures are free from debris as defined in the Technical Specifications read along with the ESMP. A specific amount shall be determined to handle the damage issue for non-conformity of traffic safety measures as per the decision of the PIU officials.
- The contractor has to ensure that a comprehensive Health and Safety program is in place for the duration of construction. Implementation of the program will include, among other aspects, ensuring that sufficient numbers and good quality Personnel Protective Equipment (PPE), should be provide to staff and labor all time as defined in the labor codes read along with the ESMP. . A specific amount shall be determined to handle the damage issue for non-conformity of traffic safety measures as per the decision of the PIU officials.
- In addition, for any non-compliance causing damages or material harm to the natural environment, public or private property or resources, the contractor will be required to either remediate / rectify any such damages in a timeframe specified by and agreed with the engineer, or pay PIU for the cost (as assessed by NPIU) of contracting a third party to carry out the remediation work.
- Since many contractors do not have clear understanding the need of environmental management, some quote very low price for implementation of ESMP and eventually cannot implement ESMP as per specific requirement of ESMP and project design. To avoid this problem, fixed budget may be assigned for ESMP implementation. The contractors may need orientation on the requirement of the ESMP in the pre-bidding meeting.

1.13.5.5 Environmental and Social Codes of Practice (ESCoPs)

The environmental and social codes of practice (ESCoPs) are generic, non-site-specific guidelines. The ESCoPs consist of environmental and social management guidelines and practices to be followed by the contractors/ implementation organizations for sustainable management of all environmental and social issues. The contractor will be required to follow them and also use them to prepare site-specific management plans. Details of the ESCoPs listed below are in **Annex D**.

- ESCoP 1: Waste Management
- ESCoP 2: Fuels and Hazardous Substances Management
- ESCoP 3: Water Resources Management
- ESCoP 4: Drainage Management
- ESCoP 5: Soil Quality Management
- ESCoP 6: Top Soil Management
- ESCoP 7: Topography and Landscaping
- ESCoP 8: Air Quality Management
- ESCoP 9: Noise and Vibration Management
- ESCoP 10: Protection of Flora
- ESCoP 11: Protection of Fauna
- ESCoP 12: Protection of Fisheries
- ESCoP 13: Road Transport and Road Traffic Management
- ESCoP 14: Construction Camp Management
- ESCoP 15: Cultural and Religious Issues
- ESCoP 16: Workers Health and Safety
- ESCoP 17: Security Management

1.13.6 Required Site Specific Management Plans (ESS 1-10)

The contractors of the sub-projects will prepare site Specific Management Plans. Selection of the management plan required by the sub-projects will be determined by the ESS requirements, applicable ESCoPs and recommendation of ESMP. WB will review and clear plans for substantial risk sub-projects. Those lower than substantial risk will be reviewed and cleared by PIU/PMC.

i. Contractor's Environmental and Social Management Plan (C-ESMP): will be prepared and implemented by the contractor. This document will be reviewed by the IAs as well as by the WB. The plan shall be submitted prior to the start of the construction activities. The contractor will be responsible to implement this plan appropriately. As part of the C-ESMP, Sand or soil borrowing plan (if required from river bed, agriculture land and wetlands), Pollution Prevention Plan, Waste Disposal and Effluent Management Plan, Drinking Water Supply and Sanitation Plan, Occupational Health and Safety (OHS) Plan, Traffic Management Plan, Construction Camp Management Plan, Fuel and Hazardous Substances Management Plan, Emergency Preparedness Plan, Plantation Plan, Environmental Management of Resettlement Sites, Health, Safety and Environment Plan, a Communication Strategy, Biodiversity conservation and monitoring and Pest management plan canbe prepared, as required.

1.13.7 **Consultation and Participation Plan (ESS10)**

A separate SEP for all IAs has been prepared which discussed this ESS10 requirements elaborately. The overall framework for consultation is provided in the Chapter 7.

1.13.8 Labor Management Procedures (ESS2)

A standalone LMP for all IAs has been prepared to fulfill the requirement of ESS2 and will be disclosed by PIU/IAs.

Besides the LMP, separate OHS management plan will be developed and implemented at the project activities.

1.13.9 COVID-19 Health and Safety of the Workforce

The project will require construction workers that may raise issues with manual labor employment, particularly regarding potential transmission risks for COVID-19 both within the worksite and for nearby communities. These risks are not only from workers that are mobilized locally but also workers moving from other regions/countries. The national COVID-19 response protocol along with the World Bank relevant guidelines will be adopted by the contractors and any consulting firms of such workers.

1.13.10 Implementation of the Solid and Hazardous Waste Management and Disposal

Solid and hazardous wastes (including water, reagents, infected materials, etc.) from facilities that are supported through the project can have a substantial impact on the environment and human health. Wastes that may be generated from lab facilities could include liquid contaminated waste, chemicals, and other hazardous materials, and other waste from labs and quarantine and isolation centers including sharp objects, used in diagnosis and treatment. Each recipient sub-project facility will follow the requirements of this ESMF, national legislation, WHO COVID-19 guidance documents, WBG EHS guideline for general facility design and waste management and any other relevant best international practices. The PMU will ensure the following-

- a. Hazardous waste is handled according to the regulatory requirements (i.e the Hazardous Waste Management Rules, 2011 etc.) and it covers all aspects of hazardous waste collection, storage, transportation and disposal;
- b. Each facility is operated in accordance with the ICWMP prepared based on the template attached in the ESMF and WHO COVID-19 Guidelines;
- c. Waste segregation, packaging, collection, storage disposal, and transport is conducted in compliance with the ICWMP and WHO COVID-19 Guidelines;
- d. Onsite waste management and disposal will be reviewed regularly and training on protocols contained in the ICWMP conducted on a quarterly basis;
- e. The PMU will audit any off-site waste disposal (including transportation of hazardous wastes) required on a quarterly basis and institute any remedial measures required to ensure

compliance; and

- f. Waste generation, minimization, reuse and recycling are practiced where practical in the COVID-19 context;
- g. All relevant staff regularly undergoes refresher training on solid and hazardous waste management. Additionally, information posters will be provided for all location where such waste might be generated (laboratories, stores, warehouse, dormitories, commercial/ residential unit etc.).

Measures shall be put into place to ensure the separate collection of the different categories of waste. In particular, staff will be trained and informed on the mechanisms for safe collection of hazardous wastes. All wastes shall be managed by authorized waste operators/handlers and recovered or disposed of in an environmentally friendly manner. All wastes shall be disposed at appropriate landfill sites, burrow pits or incinerators (if available). Pending collection of hazardous wastes, they shall be temporarily stored in appropriate, safe and secure areas marked with appropriate warning labels. Staff shall be trained for the safe use of such equipment.

The contractor will minimize the generation of sediment, oil and grease, excess nutrients, organic matter, litter, debris and any form of waste (particularly petroleum and chemical wastes). Any wastes should not be throwing into the river/khal/canal other than dump into the designated waste dumping area. Handling of hazardous liquid should be done carefully by the designated experienced person. Organic waste should be managed by composting method. A concrete chamber with 3 rooms is needed to be provided. In one room organic waste should be dumped and another room inorganic waste will be dumped. When the room will be filled then covered by earth. Then dump to the third room. After 6 month organic waste will be converted into fertilizer and will be used by the farmers. Inorganic waste should be given to the authorized vendor for free of cost for recycling. Accidental spillage of hazardous waste should be managed by spreading wood powder on the surface of the oil and this powder mixed with oil must store in a designated concrete room. Make sure all containers, drums and tanks that are used for storage are in good condition. Take all precautionary measures when handling and storing fuels and lubricants, avoiding environmental pollution. Wastewater monitoring should be carried out by the contractor, following the national standard (Schedule-10: Standard for waste from Industrial units or Projects waste).

1.13.11 Gender, women, children, person with disability/excluded groups' needs

Advancement of gender equality, transforming traditional gender roles and progressive changes in power relationships between women and men are essential to the success of any development initiative. Therefore, ACCESS-RTTF phase 1 will ensure that gender inclusiveness as well as chance to benefit as equally as possible from the project interventions. Women's and excluded group's involvement in decision-making should be a genuine and meaningful participation. Because, their development has always been lagging behind due to socio-political discrimination, geographically in disadvantaged position and paternalistic attitude of the state and powerful social actors. Therefore, the sub-projects will give a special attention to creating an enabling environment for women, adolescent girls, children, elderly physically challenged people and excluded groups for their empowerment.

The project seeks to develop the following approaches towards mainstreaming gender and equality with the sub-projects at BLPA/MoS, MoF and MoRTB and community level for more strategic inclusiveness.

a. Approaches at BLPA/MoS, MoF/level:

- ➢ Gender Policy.
- > Staffing ratio following existing government policy.
- > Equal logistical and capacity building support.

> Internalization of learnings and experiences into policies and practices

b. Approaches at Project level:

- ➢ Fixed the gender indicator.
- Gender audit provision.
- ➤ Gender training.
- Disaggregated data management system.
- > Integrated monitoring system.
- > Transparent decision-making provision in GRM.

c. Approaches at community level:

- > Equal decision-making power.
- > Equal access to, control over resources & benefits of trade and transport services
- > Priority to most vulnerable on resource allocation of services
- > Provision of transparency and accountability.
- > Mainstreaming women to access and control of trade and transport service benefits.

The project with its inclusive approach will target to reduce gender gaps. More productive and better performing institutions will ensure participation of women over time, which will eventually lead more women to actively take part in trading that are highly male dominated at this point. Reservations for women in every possible area of infrastructure will ensure their safety, hence enabling a women friendly environment.

1.13.12 Occupational Health and Safety (OHS)

Good International Industry Practice (GIIP) will be applied to mitigate all identified E&S impacts and risks associated with each sub-project activity and phase and will be described in their construction (C-ESMP) and operations (O-ESMPs) Environmental, Social, Labor, Occupational Health and Safety, Community Health and Safety and Security Management Plans.

Detential ERS Impacts	Droposed Mitigation Measures	Respons	sibility
Potential E&S Impacts	Proposed Mitigation Measures	Implementation	Supervision
Construction Stage			
 Campsites for construction workers and Safety are the important locations that have significant impacts such as health and safety hazards on local resources and infrastructure of nearby communities. 	 Construction workers camp shall be located at least 500 m away from the nearest habitation and follow GIIP such as those described on <u>Worker</u> <u>Accommodations: Process and Standards (IFC/EBRD 2006);</u> Please find: <u>https://www.ifc.org/wps/wcm/connect/topics ext content/ifc ext ernal_corporate_site/sustainabilit y-at- ifc/publications/publications_gpn_workersaccommodation</u> 	Contractors	PIU/ <u>ACCESS</u> - MPA
 Lack of proper infrastructure facilities, such as housing, water supply and sanitation facilities will increase pressure on the local services and generate substandard living standards and health hazards 	 Adequate housing for all workers should be provided avoiding over crowing; Safe and reliable water supply; Hygienic sanitary facilities and sewerage system. 	Contractors	PIU/ <u>ACCESS</u> - MPA

Potential E&S Impacts	Proposed Mitigation Measures	Responsibility			
		Implementation Supervision			
 Management of wastes is crucial to minimize impacts on the environment. 	 Ensure proper collection and disposal of solid wastes within the construction camps; Insist waste separation by source; organic wastes in one container and inorganic wastes in another container at sources; Dispose organic wastes in a designated safe place on daily basis; The organic wastes should be always covered with a thin layer of sand so that flies, mosquitoes, dogs, cats, rats, etc. are not attracted; 	Contractors	PIU/ <u>ACCESS</u> - MPA		
	 Locate the garbage pit/waste disposal site minimum 500m away from the resident area so that people are not disturbed with the odor likely to be produced from anaerobic decomposition of wastes at the waste dumping places. 				
 Risks of diseases to be transmitted including malaria, exacerbated by inadequate health and safety practices. Risk of work crews spreading sexually transmitted infections and HIV/ AIDS. Risk of human trafficking especially women and children. 	 Provide adequate health care and sanitation facilities within the construction sites; Train all construction workers in basic sanitation and health care issues and safety matters and on the specific hazards of their work; Provide HIV awareness programming, including STI (sexually transmitted infections) and HIV information, education and communication for all workers on regular basis; Covid-19 protocols will be adopted by contractors and all IAs Regular mosquito repellant 	Contractors	PIU/ <u>ACCESS</u> - MPA		
	 spraying during monsoon periods. Awareness sessions with relevant stakeholders will be arranged periodically. 				
 Health and safety risks to the construction workers and site visitors leading to severe injuries and deaths. 	 Develop detailed OHS Management Plan for each site which shall include, but not be limited to: Task-specific risks assessments; Standard Operating Procedures (SOPs) associated with each task which will include capacity / skill requirements as well as required Personal Protection Equipment associated with the task; Daily 10 minute safety talks to every working crew for awareness and refreshing of 	Contractors	PIU/ <u>ACCESS</u> - MPA		

Potential E&S Impacts	Proposed Mitigation Measures	Responsibility			
		Implementation Supervisio			
Lack of first aid facilities and health care facilities in the immediate vicinity will aggravate the health conditions of the victim.	 the OHS risks associated with the tasks to be performed as well as procedures / chain of command in case of incidents or accidents; Key Performance Indicators (KPI) tracking man-hours without incidents and an objective os zero tolerance / zero fatalities; Periodic Safety Audit / Inspections; and Permanent capacity building for workers. Provide the workers a safe and healthy work environment; Provide appropriate PPE for workers, such as safety boots, helmets, masks, gloves, protective clothing, goggles, full-face eye shields and ear protection; Maintain the PPE properly by cleaning dirty ones and replacing them with the damaged ones; Appoint an environment, health and safety manager to look after the health and safety of the workers; Inform the local authorities responsible for health, religious and security before commencement of civil works and establishment of construction camps so as to maintain effective surveillance over public health, social and security matters. Provide health care facilities and first aid facilities are readily available; Document and report occupational accidents, diseases, and incidents 	Implementation	Supervision Supervision		
	 and actions taken; Identify potential hazards to workers, particularly those that may be life threatening and provide necessary preventive and protective measures; Provide awareness to the construction drivers to strictly follow the driving rules; Provide adequate lighting in the construction area and along the roads in the construction site. 				
Operation Phase					
Lack of proper infrastructure facilities, such as housing, water supply and	 Adequate housing for all workers should be provided avoiding over crowing; 	BLPA and NBR	Relevant Ministries		

Dotontial E&S Impacts	Droposed Mitigation Measures	Responsibility			
Potential E&S Impacts	Proposed Mitigation Measures	Implementation	Supervision		
pressure on the local services and generate substandard living standards and health hazards	 Safe and reliable water supply; Hygienic sanitary facilities and sewerage system. 				
Management of wastes is crucial to minimize impacts on the environment.	 Ensure proper collection and disposal of solid wastes within premises Insist waste separation by source; organic wastes in one container and inorganic wastes in another container at sources; Dispose organic wastes in a designated safe place on daily basis; The organic wastes should be always covered with a thin layer of sand so that flies, mosquitoes, dogs, cats, rats, etc. are not attracted; Locate the garbage pit/waste disposal site minimum 500m away from the resident area so that people are not disturbed with the odor likely to be produced from anaerobic decomposition of wastes at the waste dumping places. 	BLPA and NBR	Relevant ministries		
 Risks of diseases to be transmitted including malaria, exacerbated by inadequate health and safety practices Risk of work crews spreading sexually transmitted infections and HIV/ AIDS. Risk of human trafficking especially women and children. 	 Provide adequate health care and sanitation facilities within the construction sites; Train all construction workers in basic sanitation and health care issues and safety matters and on the specific hazards of their work; Provide HIV awareness programming, including STI (sexually transmitted infections) and HIV information, education and communication for all workers on regular basis; Covid-19 protocols will be adopted by contractors and all IAs Awareness campaigns/sessions on human trafficking and SEA-SH among general public and relevant stakeholders 	BLPA and NBR	Relevant Ministries		
Health and safety risks to the construction workers and site visitors leading to severe injuries and deaths.	 Develop detailed OHS Management Plan for each site which shall include, but not be limited to: Task-specific risks assessments; Standard Operating Procedures (SOPs) associated with each task which will include capacity / skill requirements as well as required Personal Protection Equipment associated with the task; 	BLPA and NBR	Relevant ministries		

Detential 585 Immedia	Dreposed Mikigation Managuras	Respons	sibility
Potential E&S Impacts	Proposed Mitigation Measures	Implementation	Supervision
	 Daily 10 minute safety talks to every working crew for awareness and refreshing of the OHS risks associated with the tasks to be performed as well as procedures / chain of command in case of incidents or accidents; Key Performance Indicators (KPI) tracking man-hours without incidents and an objective os zero tolerance / zero fatalities; Periodic Safety Audit / Inspections; and Permanent capacity building for workers. Provide the workers a safe and healthy work environment; Provide appropriate PPE for workers, such as safety boots, helmets, masks, gloves, protective clothing, goggles, full-face eye shields and ear protection; Maintain the PPE properly by cleaning dirty ones and replacing them with the damaged ones; Appoint an environment, health and safety manager to look after the health and safety of the workers; Prepare and enforce a Life and Fire Safety protocols consistent with GIIP 		
Lack of first aid facilities and health care facilities in the immediate vicinity will aggravate the health conditions of the victim.	 Provide health care facilities and first aid facilities are readily available; Document and report occupational accidents, diseases, and incidents and actions taken; Identify potential hazards to workers, particularly those that may be life threatening and provide necessary preventive and protective measures; Provide awareness to the drivers to strictly follow the driving rules; Provide adequate lighting in the premises and along the roads in the construction site 	BLPA and NBR	Relevant Ministries

1.13.13 Guideline for preparation of Environmental and Social Monitoring Plan

The monitoring plan is the key element of ESMP to be prepared based on impact assessment described in earlier section. The Plan describes each program activity's potentially negative impacts, lists mitigation and control measures to address the negative impacts, and assigns responsibilities for implementation and monitoring of these measures. The Plans for the all the subproject will be prepared and included in the ESIA. Table 6.6 presents the sample format of these plans. An overview of

monitoring requirement of the key environmental and social impacts described in Chapter 5 is given in Table 6.2.

Environmental Impact/Issue	Actions	Respor Execution	nsibility Monitoring	Key Performance Indicator	Timing	Cost Allocation
	n / pre-constructio					
1.1 Changes in land use, loss of properties, cultivated land and grazing land, relocation of settlements and amenities	The RAP will be implemented for permanent land acquisition and loss of assets/ livelihood and other similar impacts	Contractor	PIU, PMC	 Documentary evidence of RAP implementation Establishment of resettlement sites Payment of compensation amounts People resettling in new villages Income levels of displaced households Number of public grievances re resettlement and compensation 	Before construction	Included in Overall program Cost
	Contractors will lease the land for construction facilities on temporary basis. Proper documentation will be carried out for this leasing. Site selection will be carried out in consultation with the community and local officials; approval from DSM will also be required for the selected sites.	Contractor	PIU, PMC	 Documentary evidence of land leasing for temporary facilities PMC approval for the selected site(s) Absence of grievances regarding temporary facilities 	Before contractor mobilization	Included in contractors' costs
10.2 Borrowing construction material	A material (particularly river sand and soil from agricultural land/wetlands, if required) borrowing plan will be prepared	Contractor	PIU, PMC	 Approved plan Plan itself will outline appropriate KPIs for its implementation. 	Before construction	Included in Contractors' costs

Table 0.2: Format of Monitoring Plan-During Project Implementation Period (Sample)

Impacts/Issues	Mitigation Measures	_	Cost	Responsibility			Monitoring
		Time Frame	(USD x 10 ⁶)	Implementation	Supervision	Key Monitoring Indicators	Frequency
ENVIRONMENTAL & SOCIAL IN	IPACTS DUE TO PROJECT SITING					-	
Land cover and land use changes	Relevant ESCoPs of site selection. Integrated Pest Management Plan; Linkages with ongoing pest management programs	2022-2026	In budget of ESMP	Contractor	PIU, PMC	-to be developed under IPM	Six-monthly
Loss of natural vegetation and trees	Compensatory tree plantation along reconstructed embankment	2022-2026	In budget of ESMP	Contractor	PIU, PMC	-trees cut and trees planted	Monthly
Loss of aquatic habitat	Organic shrimp firming/aquaculture expansion Fish sanctuaries/MPA in BoB	2022-2026	In budget of ESMP	Contractor	PIU, PMC	-abundance of fishes and species diversity in MPA/sanctuaries	Quarterly
Drainage congestion and water logging	Installation of regulators and culverts	2022-2026	Project design	Contractor	PIU, PMC	-User committees are formed and trained; area water logged	Quarterly (Monthly during flood season)
Removal of Utilities	 Prior to start construction, the utility services (electrical cables, telephone line, water supply pipeline, gas supply pipeline and internet line) should be shifted with the consultation of the relevant organizations; Inform the local community before starting removal or demolishing work; Carefully remove the utilities that are connected to any structures; Proper Health and safety measures for the workers should be taken during shifting of these lines to avoid any incidents. 	2022-2026	Project design	Contractor	PIU, PMC	-User committees are formed and trained;	Monthly
Archaeological/ Historical/ Social/ Cultural/ Religious Sites	 Avoid Archaeological/Historical/Social/Cul tural/ Religious sites during the site selection and improvement works; Spraying water on the dry surface to reduce dust pollution; 	2022-2026	Project design	Contractor	PIU, PMC	-User committees are formed and trained;	Quarterly

Table 0.3: Overview of Impacts, Mitigation and Monitoring Plan

Accelerating Transport and Trade Connectivity in Eastern South Asia (ACCESS) – Bangladesh Phase 1

luon onto /loov.oo		Time Freedor	Cost	Respons	ibility		Monitoring
Impacts/Issues	Mitigation Measures	Time Frame	(USD x 10 ⁶)	Implementation	Supervision	 Key Monitoring Indicators 	Frequency
	- Follow strictly the chance						
	finds procedures						
	- Vehicles transporting						
	construction material to be covered;						
	- Create noise barrier						
	around the construction sites;						
	- Limit the speed of						
	vehicles;						
	- Stop the demolition work						
	for short time like prayer time.						
	- Realignment of bridge						
	approach road (in case of bridge) if						
	required.						
Setting up labor camps	- Include E&S/ESMP	2022-2026	Project design	Contractor	PIU, PMC	-User committees are	Monthly
	provisions on labor, GRM, SEA/SH					formed and trained;	
	etc. in the bidding documents and C-						
	ESMP/O-ESMP with payment						
	milestones						
	- Labor camp will follow						
	GIIP as those described in Worker						
	Accommodations: Process and						
	Standards (IFC/EBRD 2006); Please						
	see:						
	https://www.ifc.org/wps/wcm/con						
	nect/topics_ext_content/ifc_extern al_corporate_site/sustainability-at-						
	ifc/publications/publications_gpn_						
	workersaccommodation						
	- Avoid productive land and						
	away from the settlement during the						
	selection of land for the setup of						
	labor camp;						
	- No solid and liquid waste						
	discharge into the water bodies;						
	- Instruct workers to						
	maintain clean environment in the						
	camps.						
	- Enforce a Code of Conduct						
	for all workers						

Impacts/Issues	Mitigation Measures	Time Frame	Cost	Responsibility			Monitoring
			(USD x 10 ⁶)	Implementation	Supervision	Key Monitoring Indicators	Frequency
	 Raise awareness among the communities on STDs, SEA/SH and the project GRM 						
Human trafficking	 Periodic awareness sessions with relevant stakeholders 	2022-2026	PIU to recruit a NGO/Firm	PIU/Contracted NGO/Firm	PIU, PMC	Session plan approved and implemented with reports	At the beginning and end of the 1 st year
ENVIRONMENT & SOCIAL IMP/	ACTS DURING IMPLEMENTATON PERIO	D			•		,
Impacts of burrowing of material from river beds, agriculture land and wetlands (if required)	Compliance with relevant ESCoPs of sand extraction, agricultural top soil management and wetland digging	2022-2026	In budget of Contractor	Contractor	PIU, PMC	Sites approved, ongoing visual inspection of sand extraction	At the beginning of works and through sand extraction
Air pollution	Pollution prevention and implementation of ESCoPs	2022-2026	In budget of Contractor	Contractor	PIU, PMC	Plan approved and implemented; community complaints	Quarterly
Noise	Noise control measures and relevant ESCoPs	2022-2026	In budget of Contractor	Contractor	PIU, PMC	Plan approved and implemented; community complaints	Quarterly
Water pollution	Pollution prevention and control plan	2022-2026	In budget of Contractor	Contractor	PIU, PMC	Plan approved and implemented	Quarterly
Soil contamination	Pollution prevention and control plan	2022-2026	In Contractors budget	Contractor	PIU, PMC	Plan approved and implemented	Quarterly
Solid wastes and hazardous wastes	Waste management and pollution control plan	2022-2026	In budget of Contractor	Contractor	PIU, PMC	Plan approved and implemented	Quarterly
Impacts on aquatic habitat	Treatment of waste effluents	2022-2026	In budget of Contractor	Contractor	PIU, PMC	Sites approved and ongoing monitoring of plan implementation	Before and during construction
Impacts on wildlife habitats	No construction related activities on sensitive wildlife habitat, use of low wattage lights at construction sites	2022-2026	In budget of ESMP	Contractor	PIU, PMC	Biodiversity monitoring studies	Semi annually
Site clearance and restoration	Site restoration and landscaping	2022-2026	In budget of Contractor	Contractor	PIU, PMC	Sites established and cleared	After construction
Occupational health and safety	Implement health and safety, and emergency response plan	2022-2026	In budget of Contractor	Contractor	PIU, PMC	Plan will be prepared for implementation	Quarterly
Labor unrest and labor rights	Labor Management Procedures to be enforced guaranteeing freedom of association and collective bargain,	2022-2026	IA's annual budget	IA	IA	to be developed	Semi Annually

Accelerating Transport and Trade Connectivity in Eastern South Asia (ACCESS) – Bangladesh Phase 1

1		T '	Cost	Responsibility			Monitoring
Impacts/Issues	Mitigation Measures	Time Frame	(USD x 10 ⁶)	Implementation	Supervision	Key Monitoring Indicators	Frequency
	no discrimination and compliance with the relevant ILO Conventions including honoring the Fundamental Principles and Pights at Work						
Sand Extraction/River dredging/Canal Re- excavation	 Principles and Rights at Work Material sourcing will be thoroughly assessed in the project ESIA. Contractors will be prohibited from opening new areas in local Rivers for extracting and/or sourcing sands, specially areas in local rivers that remain in relatively good natural conditions and areas that support fish of conservation importance. Community adjoining local rivers will be mobilized in the 	2022-2026	In budget of Contractor	Contractor	PIU, PMC	Plan will be prepared for implementation	Quarterly
Drainage Congestion	 monitoring of contractors. Pier of the existing bridge structures and other construction waste should be clearly removed from the construction site during dismantling of existing structure; Construct diversion road on the river/khal/canal by keeping provision of open space so that water flow cannot hamper by the construction activities; Immediately remove all the construction debris from the construction site as well as from the water bodies in a planned way; Duration of stockpiling should be minimized as much as possible; Avoid the encroachment of the water bodies; Protect water bodies from sediment loads by silt screen or 	2022-2026	In budget of Contractor	Contractor	PIU, PMC	CESMP will be prepared and implemented	Quarterly

Accelerating Transport and Trade Connectivity in Eastern South Asia (ACCESS) – Bangladesh Phase 1

Impacts/Issues	Mitigation Measures	Time Frame	Cost	Responsibility			Monitoring	
			(USD x 10 ⁶)	Implementation	Supervision	Key Monitoring Indicators	Frequency	
	bubble curtains or other barrier;							
	- Construction activity							
	should be recommended during the							
	dry season;							
	- Construction workers							
	shall be instructed to							
	protect water resources;							
Road Traffic and Accidents	- Proper Traffic	2022-2026	In budget of	Contractor	PIU, PMC	CESMP will be prepared	Quarterly	
	Management Plan (TMP) should be		Contractor			and implemented		
	prepared by the contractor during							
	starting of construction & follow it							
	strictly;							
	- In this TMP, the road							
	safety measures such as speed							
	breakers, warning signs/lights, road							
	safety signs, flagman etc. should be							
	included to ensure uninterrupted							
	traffic;							
	- Movement specially at							
	nearby the educational (Schools,							
	colleges, Madrasha etc.),							
	community infrastructure							
	(mosques, graveyards, Prayer							
	Ground etc.) and health complex;							
	- In addition, BRTA traffic							
	rules and regulations should be							
	strictly followed;							
	- Divert traffic to follow							
	alternative routes to avoid traffic							
	jams;							
	-All construction drivers will							
	undergo Defensive Driving training							
	and talking with mobile phones							
	during driving will be forbidden.							
Community health and safety	Implement community health and	2022-2026	In budget of	Contractor	PIU, PMC	Plan will be prepared for	Quarterly	
-	safety, and emergency response		Contractor			implementation		
	plan							

Accelerating Transport and Trade Connectivity in Eastern South Asia (ACCESS) – Bangladesh Phase 1

//			Cost	Responsibility			Monitoring	
Impacts/Issues	Mitigation Measures	Time Frame	(USD x 10 ⁶)	Implementation	Supervision	Key Monitoring Indicators	Frequency	
Generation of solid waste	Implementation of Health Safety	2022-2026	IA's annual	IA	IA	Plan prepared and	Semi annually	
	Environment Plan		budget			implemented		
Air and noise pollution	Air and noise quality and	2022-2026	IA's annual	IA	IA	to be developed	Quarterly	
	appropriate measures		budget					
Water pollution	Organic aquaculture, water	2022-2026	IA's annual	IA	IA	to be developed	Quarterly	
	treatment, etc.		budget					
Hydrology and Flood Pattern	- From planning stage and	2022-2026	IA's annual	IA	IA	to be developed	Quarterly	
	site selection local hydrology and		budget					
	flooding level will be considered							
	which will need sto be followed at							
	the operation stage;							
	- Vertical navigation							
	clearance should be kept in design							
	and planning at the operation stage;							
	- A separate and details							
	hydro-morphological study should							
	be conducted before starting							
	construction activities;							
	- Site should be clean							
	properly after completion of the							
	construction activities so that the							
	natural drainage system may not							
	hampered.							
Flora and Fauna	- Re-plantation of various	2022-2026	IA's annual	IA	IA	to be developed	Quarterly	
	suitable local trees can be done on		budget					
	the slopes of the roads or the							
	suitable locations around the							
	project site;							
	- Establish monitoring							
	system to avoid road kills of animals							
	from traffic at the nearby port connecting roads; movement in the							
	_							
	 port areas No disturbance for aquatic 							
	animal and keeps provision for the							
	fish and other aquatic animals							
	movement;							

Accelerating Transport and Trade Connectivity in Eastern South Asia (ACCESS) – Bangladesh Phase 1

Impacts/Issues	Mitigation Measures	Time Frome	Cost	Respons	ibility	Kay Manitaring Indicators	Monitoring
impacts/issues	Mitigation Measures	Time Frame	(USD x 10 ⁶)	SD x 10 ⁶) Implementation Sup	Supervision	Key Monitoring Indicators	Frequency
	- Diversion road should be						
	removed properly as soon as						
	possible;						
	- Construction workers shall						
	be instructed to protect natural						
	resources, flora and fauna, including						
	wild animals;						
	- Natural river/khal/canal						
	will be reinstated after completion						
	of construction works;						
	- Fingerling (fish) can be						
	released to the river/khal/canal near						
	the waterbodies/rivers/canals to the						
	sites to boost up the fish resources.						
	- In such cases, site-specific						
	plantation plan will be prepared in						
	addition to the ESMP to compensate						
	loss of trees.	2022 2026		14	1.0	to be developed	
Management of refrigeration	- Ensure strict protocols	2022-2026	IA's annual	IA	IA	to be developed	Semi Annually
units, hazardous materials	with appropriate equipment		budget				
and cargo	- Place the hazardous						
	materials and cargo in a contained place away from the normal						
	materials/cargos and ensure that						
	the place is designed with						
	appropriate civil and structural						
	engineering						
Labor unrest and labor rights	Labor Management Procedures to	2022-2026	IA's annual	IA	IA	to be developed	Semi Annually
	be enforced guaranteeing freedom	2022-2020	budget	IA		to be developed	Seriii Annualiy
	of association and collective bargain,		budget				
	no discrimination and compliance						
	with the relevant ILO Conventions						
	including honoring the Fundamental						
	Principles and Rights at Work						
Community health and safety	- Enforce and traffic	2022-2026	IA's annual	IA	IA	to be developed	Monthly
	management plan and instruct the		budget				,
	drivers and limit the speed of the						
	vehicles;						

Accelerating Transport and	Trade Connectivity in Eastern	South Asia (ACCESS) – Bangladesh Phase 1

lucio e ete /lecio e		Time France	Cost	Respons	ibility		Monitoring
Impacts/Issues	Mitigation Measures	Time Frame	(USD x 10 ⁶)	Implementation	Supervision	Key Monitoring Indicators	Frequency
	 Regular health checkup of the workers and awareness training about the communicable diseases; Proper lighting at the project site during the night time; Avoid unnecessary noise pollution; Spraying water in the dry surface to reduce the dust pollution Provide proper access control to the project site and unauthorized entry to the project site will be controlled by deploying security personnel. Enforce a Code of Conduct for all the workers including the security personnel and set up and 		(USD x 10°)	Implementation	Supervision		Frequency
Occupational Health and Safety	run a SEA/SH compliant GRM - Adequate housing for all workers should be provided avoiding over crowing; - Safe and reliable water supply; - Hygienic sanitary facilities	2022-2026	IA's annual budget	IA	IA	to be developed	Monthly
Human trafficking	 and sewerage system. Public awareness raising campaigns on human trafficking and SEA-SH at land ports 	2023-2026	In BLPA budget as a separate procurement package	NGO/Firm	BLPA	Session plan approved and implemented with reports	At the beginning and end of the 2nd year

1.13.14 Monitoring Program

As one of the key elements of the ESMP, a three-tier monitoring program is proposed comprising compliance monitoring, effects monitoring, and external monitoring. The main purpose of this monitoring program is to ensure that the various tasks detailed in the ESMP particularly the mitigation measures, are implemented effectively and evaluate program impacts on the key environment parameters. Various types of ESMP monitoring are discussed below.

1.13.14.1 Compliance Monitoring

The purpose of the compliance monitoring is to ensure that the contractor implements the mitigation measures given in the ESMP are effectively and timely implemented. This monitoring will generally be carried out by the PMC with the help of checklists to be prepared on the basis of the Mitigation Plan.

1.13.14.2 Effects Monitoring During Project Implementation

Effects monitoring is a very important aspect of environmental and social risk management. After the preparation of the site-specific ESIA, this program will be revisited and revised. The monitoring will comprise surveillance to check whether the contractor is meeting the provisions of the contract during construction and operation of the program including the responsible agencies for implementation and supervision.

		Means of		Responsible Agency		
Parameter / Activity	Location	n Monitoring Frequency		Implemented By	Supervised By	
During Project Implementation	1					
Sand extraction/soil collection	At all sand extraction points	Ecological inspection of the site prior to development; and extraction carried out not in long stretches	Weekly	Contractor	PIU	
	Construction site, camp & RS	Visual inspection that filling is through several compartments	Beginning of earth filling works	Contractor	PIU	
Soil Pollution	Construction, RS and material storage sites	Ensure no contaminated effluent is leaving from the filling area to the nearby agricultural lands	Weekly	Contractor	PIU	
Hydrocarbon and chemical storage	Construction camps and yards	Visual Inspection of storage facilities	Monthly	Contractor	PIU	
Traffic Safety	Construction Access Roads	Visual inspection to see whether proper traffic signs are placed and flag-men for traffic	Monthly	Contractor	PIU	

Table 0.4: Effects Monitoring Plan

		Means of		Responsible Agency		
Parameter / Activity	Location	Monitoring	Frequency	Implemented By	Supervised By	
		management are engaged				
Air Quality (dust, smoke)	Construction sites	Visual inspection to ensure good standard equipment is in use and dust suppression measures (e.g., spraying of waters) are in place.	Daily	Contractor	PIU	
	Material storage sites	Visual inspection to ensure dust suppression work plan is being implemented	Monthly	Contractor	PIU	
Air quality	Sensitive receptors along construction corridor	24 hours continuous monitoring with the help of appropriate instruments and analyzers (particulate matter, carbon dioxide, sulphur and nitrogen oxides)	Quarterly	Contractor	PIU	
Noise	Construction sites	Noise measurement using noise meter; Ensure work restriction between 21:00- 06:00 close to the sensitive locations	Weekly	Contractor	PIU	
Surface Water Quality	At the baseline monitoring sites	Sampling and analysis of surface water quality (TDS, Turbidity, pH, dissolved oxygen, biological and chemical oxygen demand)	Quarterly	Contractor through a nationally recognized laboratory	PIU	
Groundwater quality	Locations of tube-well installation (for workers camps and RS), Other buildings	Depth of tube well should be more than 30m. Test water for arsenic iron and manganese before installing of casing. If the quality is found not suitable further	During drilling of wells	Contractor trough a nationally recognized laboratory	PIU	

		Means of		Responsible Agency		
Parameter / Activity	Location	Monitoring	Frequency	Implemented By	Supervised By	
		deepening will be done.				
	Water wells to be used by contractors for drinking	Laboratory analysis of all drinking water parameters specified in national standards	After developme nt of wells	Contractor trough a nationally recognized laboratory	PIU	
Plantation	Building construction sites, affected vegetation sites	Visual inspection to ensure plantations are taken care of.	Monthly	Contractor	PIU	
Waste Management	Construction camps and construction sites, other infrastructure sites, laboratory, etc.	Visual inspection that solid waste is disposed at designated site	Monthly	Contractor	PIU	
Drinking water and sanitation	Construction camps and construction sites, other infrastructure sites, laboratory, etc.	Ensure the construction workers are provided with safe water and sanitation facilities in the site by checking drinking water quality	Weekly	Contractor	PIU	
Flora and Fauna	Sensitive habitats in Project influence area	Survey and comparison with baseline environment Ensure use of lighting at construction sites conforms with requirements to limit impacts to wildlife	Six-monthly	Biodiversity Conservation and Monitoring Consultant	PIU	
Restoration of Work Sites	All Work Sites	Visual Inspection	After completion of all works	Contractor	PIU	
Safety of workers Monitoring and reporting accidents	At work sites	Usage of Personal Protective equipment and implementatio n of contractor OHS plan	Monthly	Contractor	PIU	
Grievances (environmental issues)	In the project area	Number of grievances registered and addressed	Monthly	PIU	PIU	
During Operation and Mainter	nance Period	Viewel				
Stability of protection works	Resettlement Sites (if any)	Visual inspection of erosion prevention	Monthly	PIU/ <u>access</u> - RTTF1	PIU	

		Means of		Responsible	e Agency
Parameter / Activity	Location	Monitoring	Frequency	Implemented By	Supervised By
		measures and occurrence of erosion			
Plantation	Construction sites, etc.	Visual inspection to ensure plantations are taken care of.	Monthly	Contractor	PIU
Waste effluents	Construction camps and construction sites, other infrastructure sites, laboratory, etc.	Visual inspection that solid and liquid waste effluents are properly managed during post project period	Six-monthly	EMU of PIU/ <u>ACCESS</u> - RTTF1	PIU

1.13.14.3 Performance Indicators

For evaluating the performance of the environmental management and monitoring plan, performance indicators are identified to for efficient and timely implementation of measures/actions proposed in ESMP. The indicators are defined both for implementation phase and for post project period. Project Supervision Consultant (PSC) will be responsible for compiling the information on these indicators and report to PIU.

Separate performance indicators for each environmental issue will be specified in the mitigation plans for the project and included in the associated ESIA. To measure the overall environmental performance of the program, an additional list of performance indicators is given below.

- Number of inspections carried out by PSC per month.
- Number of non-compliances observed by PSC.
- Availability of environmental specialists in PIU.
- Availability of environmental specialists in PIU.
- Availability of environmental specialists with contractors.
- Timely reporting of documents (as defined in ESMP and monitoring plan).
- Number of trainings imparted to stakeholders/other capacity building initiatives.
- Timely disbursement of compensation/ timely resettlement of program affected.
- Timely implementation of resettlement schedule.
- Number of grievances received.
- Number of grievances resolved.
- Number of constructions related accidents.

1.13.14.4 ESMP Implementation Cost

Cost estimates will need to be prepared for all the mitigation and monitoring measures to be proposed in the specific ESIA in accordance with the ESMF. The cost estimates for some of the mitigation measures identified in the ESMP will be part of the civil works contract. Some of the suggested activities from ESIA will be implemented by hiring NGO/consulting firm for some specific IAs. Land Acquisition cost is excluded and the budget will come from client's own resources. The following budget is the sum of the cost that would be incurred for ES personnel of the PIUs, ES training and capacity building **(from Chapter 8)**, ESMP implementation, ES monitoring, Communications (materials and campaign), OHS Materials (e.g., Mask/ Disinfectant Spray/ Handwash etc.), etc. Human resource cost for recruitment of ES personnel to provide implementation support, monitoring and supervision and cost for all the mitigation and monitoring measures including reimbursables (such as travels, communication, ESIA studies, OHS materials, monitoring and reporting) will be finalized after the completion of the sub-project ESIAs. The necessary budgetary provision for implementation of ESMF/ESMP should be made in the DPP by the PIUs.

The Development Project Proposal (DPP)/Technical Assistance Project Proposal (TAPP) of BLPA/NBR for the proposed program should reflect the ESMP activities with budget for successful environmental and social management of the program. Total US\$ 2.2 million is estimated for implementation of ESMF which should be embedded in the proposed total project budget from IDA.

<u>NBR</u>

SI	Expert's Position
1	Environmental/OHS Expert (01)
2	Social Development, Gender and SE Expert (01)

<u>BLPA</u>

SI	Expert's Position
1	OHS and Labor Management Expert (01)
2	Land Acquisition and Resettlement Expert (01)
3	Environmental Expert
4	Gender and SEA/SH Expert
5	Social Development and Stakeholder Engagement Expert

Training/ Seminar

Sominar Tonic/	Bu	udget		
Seminar Topic/ Training Module	BLPA	NBR	Time Frame	
	[3 Ports]			
Introduction to World Bank ESF	1,500,000	500,000	Year 1	
Labor and working conditions and OHS	1,500,000	500,000	Year 1	
Community health and safety	1,500,000	500,000	Year 1	
Grievance Redress Mechanism	1,500,000	500,000	Year 1	
Stakeholder Engagement	1,500,000	500,000	Year 1	
Gender, SEA/SH and Human Trafficking	1,500,000	500,000	Year 1	
Review of RPF and RAP	900,000	0	Year 2	
ESMP compliance monitoring	600,000	100,000	Annually	
RAP compliance monitoring	600,000	0	Annually	
OCHS and Labor Management audit	600,000	100,000	Annually	
Contract and Consultant Management Module	600,000	100,000	Year 1	
Safe Chemical and Laboratory Management	1,000,000	500,000	Year 1	
Advanced Laboratory Techniques and	2,000,000	500,000	Year 1	
Instruments Handling				
Training on OESMP	1,500,000	400,000	Year 1	
Training on CESMP	2,000,000	500,000	Year 1	
TOTAL (BDT)	18,800,000	52,00,000	26,100,000	
TOTAL (USD)	219,223	61,176	307,059	
Other Items			Time Frame	
Other items				
Travel	600,000	100,000	Periodically	
E&S Monitoring and Reporting	600,000	100,000	Periodically	
ESIA Studies (lumpsum)	15,000,000	5,000,000	Year 1	

Seminar Topic/	Bu		
Training Module	BLPA	NBR	Time Frame
	[3 Ports]		
Communications (materials and campaign)	1,500,000	500,000	Bi-annually
OHS Materials (e.g., Mask/ Disinfectant Spray/	1,500,000	500,000	Annually
Handwash etc.)			
TOTAL (BDT)	19,200,000	6,200,000	26,400,000
TOTAL (USD)	225,882	72,941	298,823

(1 USD= 85 BDT)

Total cost of training and other E&S related expenditure is BDT 25,400,000 (USD 298,823). Total estimated budget for E&S management of the ACCESS program is BDT 187,500,000 (USD 2.2 million).

6.4 Environmental Codes of Practice (ECoPs)

The environmental codes of practice (ECoPs) are generic, non-site-specific guidelines. The ECoPs consist of environmental and social management guidelines and practices to be followed by the contractors/ implementation organizations for sustainable management of all environmental and social issues. The contractor will be required to follow them and also use them to prepare site-specific management plans. Details of the ECoPs listed in Annex D.

STAKEHOLDER ENGAGEMENT, GRIEVANCE MECHANISM AND DISCLOSURE

7.1 Stakeholder Engagement, GRM and Information Disclosure

Stakeholder consultation is a crucial element, particularly to solicit, collect and document the opinions of project affected people and interested parties to ensure that project design reflects the stakeholders' collective views. A detail Stakeholder Engagement Plan has been prepared and followed out throughout the project life cycle and will be the main guiding document stakeholder engagement for the project. The SEP identifies the "project affected parties", "other interested parties" and the "vulnerable and disadvantaged groups" specific to all 4 IAs (BLPA, NBR and RHD) of the project and includes the relevant provisions to engage all the stakeholders from the inception to the project to all through the project cycle, till completion and post-construction/operational phase. The SEP is a living document and will be revised as necessary if the project context requires so with clearance from the Bank. The SEP will elaborate a project-specific GRM for all the 4 IAs. The following sections are summarizing the ESMF requirements for stakeholder's consultations and disclosures.

7.2 Objectives of the Consultations

The World Banks's Environmental and Social Framework (ESF) underscores the importance of open and transparent engagement between the borrower and project stakeholders as an important pillar of engagement. Effective stakeholder engagement through robust consultation and information disclosure mechanism promotes environmental and social sustainability of the project, enhances its acceptance, makes important contributions to design, and aids in smooth implementation of the project. Stakeholder engagement is an inclusive process and is carried out throughout the project's life cycle. ESS10 refers to Stakeholder Engagement and Information disclosure requirements of the ESF. The following are the objectives of ESS10:

- Establish a systematic approach to stakeholder engagement that will enable borrowers to identify and form constructive relationships with the relevant stakeholders, including Project Affected People (PAP).
- To assess the level of interest and support stakeholders have for the project and ensure that through this mechanism, the views of the stakeholders are incorporated into the project design.
- Encourage and facilitate methods of effective, meaningful consultation and engagement with PAPs throughout the project cycle on issues that could potentially have an impact on them
- Ensure that project information related to environmental and social risks and impacts is disclosed to stakeholders in a timely, understandable, accessible and appropriate manner and format.

ESS10 promotes meaningful consultation and communication with all stakeholders, and the process of stakeholder engagement involves the design and implementation of a Stakeholder Engagement Plan (SEP). The SEP covers the following aspects:

- (i) Stakeholder identification and analysis;
- (ii) planning how stakeholder engagement will take place;
- (iii) disclosure of information;
- (iv) consultation with stakeholders;
- (v) consultation with stakeholders;
- (vi) addressing and responding to grievances;
- (vii) reporting to stakeholders.

The SEP for ACCESS MPA program has been prepared. The coordination and monitoring mechanisms established in the SEP are overseen by committees comprising of staff from BLPA, NBR, RHD. As part of the process, five FGDs and three stakeholder consultation meetings were conducted on different

days and locations, and the participants included officials from port authority of Burimari, Patgram, Chattogram Custom House, local importers, community representatives, female laborers and entrepreneurs, local traders and truck labor association representative. During the consultation the people were informed about:

- A background of the program and sub-projects
- Likely E&S impacts and risks and proposed mitigation measures
- The ESF of World Bank
- Other possible impacts, risks, benefits and opportunity associated with the program.

The Consultations elicited from the participants are the following:

- Grievance Redress Mechanism (GRM)
- Their views on the project especially the likely adverse E&S impacts and risks;
- Possible mitigation measures in case of adverse impacts and risks;
- Means to better delivery of compensation and assistance, and benefit from potential opportunities (e.g., temporary / permanent employment, traffic safety measures);
- The assurance from the project authority not to marginalize people by depriving them from their livelihood.
- Provision of infrastructure related to safety.

Through public participation, stakeholder's viewpoints and suggestions were captured as an input to the technical design, which were duly considered, and all the suggestions were incorporated in the project design to the extent feasible and /or warranted.

7.3 Methodology and Tools of the Consultation

The consultation and participation process in preparing and disclosing the ESMF was limited to three public consultation meeting and five FGDs. Stakeholders' consultation and engagement at the individual household level was not carried out during the preparation of the ESMF. However, this will be done at the sub-projects level once they are identified and will be more inclusive irrespective of gender, profession, religion and age groups. The various tools identified in the SEP will be used for consultations including household level interviews, participatory rural appraisal, FGDs, stakeholders' consultation meetings, issue specific consultation meetings, open meetings, and workshops at both local and national levels. During preparation of RPF, consultation meetings and workshops with different stakeholders at the initial stage and a disclosure workshop to share findings of the draft ESMF at the later stage of project preparation will be conducted. The discussion, concerns and responses are extensively documented in SEP. A summary of consultation meetings is given below:

Date	Name of the IA	Meeting & Place	Participant s (Male)	Participa nts (Female)	Total
10 December 2021	BLPA	FGD at Burimari Land Port with local community (Zero Point) (males only)	13	-	13
11 December 2021	BLPA	FGD at Conference Hall, Burimari Land Port with Importers and C&F Agents	10	-	10
11 December 2021	BLPA	FGD at Tatipara, Burimari Land Port with Community Elite Persons	10	-	10
11 December 2021	BLPA	FGD at Burimari Bazar with Truck Labor Association	07	-	07
11 December 2021	BLPA	FGD at Burimari Land Port with local community (Zero Point) (females only)	-	13	13
13 December 2021	BLPA	Consultation Meeting with stakeholders at Burimari Land Port	39	01	40

Table 0.1: Summary of Consultation Meetings and FGDs

Date	Name of the IA	Meeting & Place	Participant s (Male)	Participa nts (Female)	Total
24 January 2022	BLPA	Tower mor, Purbo para Jam-E Masque, Bhomra, Sadar, Satkhira	08	-	08
24 January 2022	BLPA	Labor Association Office, Bhomra	09	-	09
25 January 2022	BLPA	Jahangir Market, Bhomra Bazar, Sadar, Satkhira	09	-	09
26 January 2022	BLPA	Golam Eazuddin's house, Majherpara, Lakshmidari, North side of Bhomra zero point, Sadar, Satkhira	-	08	08
27 January 2022	BLPA	Golam Eazuddin's house, Majherpara, Lakshmidari, North side of Bhomra zero point, Sadar, Satkhira	10	-	10
06 February 2022	BLPA	Mst. Papiya Khatun's house yard, Near terminal gate no. 9, Benapole Land port, Boro Anchra, Benapole, Sharsha, Jessore	-	21	21
06 February 2022	BLPA	Nazmul Islam's house, Gatipara, Benapole, Sharsha, Jessore	22	-	22
07 February 2022	BLPA	Mr. Aminur Rahman's House, Terminal Para, gate 9, Benapole, Sharsha, Jessore	07	-	07
09 February 2022	BLPA	Benapole Labor Union Office	10	-	10
9 December, 2021	NBR	Online (Zoom); Consultations with the participants from IAs (focal person), government officials based in Dhaka Headquarters of relevant departments.	24	04	28
20 December, 2021			18	04	22

A detail discussion with photographs and participants list are presented in Annex B and C respectively.

7.4 Outcomes of consultation meetings

During preparation of the ESMF, BLPA and NBR have engaged with the stakeholders and collected their opinion and those are incorporated with the entitlement matrix preparation. A summary of consultation outcomes and disclosure workshop is given below. The following table summarizes the stakeholder consultation outcomes of Chattogram Customs House:

Table 0.2: Summary of Sta	keholder Consultation Meeting (NBR	ł)
---------------------------	------------------------------------	----

Issues	Discussion
Environmental Risks and Management	Due to the nature and size of the project, the participants were more interested to discuss on the infrastructural design and environmental aspects of the project. Followings are some key environmental factors that were identified and asked to take into consideration during implementation of the project:
	 Air and Noise pollution would be one of the vital issues, particularly during the period when the existing building would be demolished to build new ones. There should be a proper plan in place to minimize air and noise pollution during the implementation period.
	 One of the major environmental risks is air pollution from the vehicles. It is seen that vehicles have to wait in a long que at the existing VICs and gas emission from the vehicles is a concern of air pollution. Noise level is also higher around the VICs which creates nuisance to the local environment (From SCM with RHD).

Issues	Discussion
	 Another concern was on the species of trees planted in road sides. Though it is known that some exotic species like eucalyptus, acacia are not good for our environment but the arboriculture department of RHD is planting those species along the highways; for an example the Rajshahi-Naogaon highway (From SCM with RHD). Custom House, Chattogram discard huge amount of paper every day. They usually store those papers in a warehouse and then sell those off later. During the site visit, the World Bank team observed a huge amount of waste paper stored in the corners of the balconies those are waiting to get disposed in the proper way. However, a paper recycling center or/and waste treatment plant can be considered to build so that they can dispose them immediately to maintain a clean working environment. Sound pollution management system in the new buildings; this needs to take into consideration by installing sound proof windows and other ventilation systems. The Custom House, Chattogram has a decent number of trees inside their compound. During the implementation of the project, need to minimize the number of trees will be cut down. Custom House, Chattogram chemical laboratory is one of the crucial laboratories in the country, where 90% of the chemicals are tested that are imported in Bangladesh. The lab is severely understaffed (it has only 4 people and among them 3 are assistants) and the lab technically operates only in two rooms. The ESMF should propose a "Hazardous Material Management Plan" before implementation of the project. The HCMP should clearly mention probations on how to transfer the chemicals from one place to another. Water logging during the rainy season. This temporary yet hazardous problem makes lives miserable for the people who live and work in that area. Custom Excise and VAT Training Academy (CEVTA) produces significant amount of waste every day and the representative of the CEVTA suggested a waste treatm
Social Risks and Management	 Sometimes there are accidents and even fatalities during construction. Proper measures have to be taken to avoid these kinds of incidents. Temporary resettlement of the NBR employees/workers living in the compound of both sites; proper compensation and related issues has to be considered with utmost care. There are no squatters/informal occupants at both sites. People visiting Custom House, Chattogram mostly have their lunch in the compound in an existing canteen. During the reconstruction of the compound, the canteen will not be there and that may create some inconveniences for the people visiting Custom House. An alternative of this system needs to be considered during the implementation. Mosquitoes and pesticides control measures; mostly forgotten but one of the crucial issues since serious health issues like dengue, chikungunya, etc. are associated with this. Traffic congestion: During the construction period, the amount of usable land will be reduced, hence creating traffic congestion inside the compound. An alternative plan needs to put in place to minimize the congestion.
Infrastructural Design Related Feedback for Custom House, Chattogram	 Everyday around 2000 people come visit Custom House, Chattogram and the number of incoming people will go up in next decades, given the growth trajectory of Bangladesh. Hence, the design of the building has to be foresightful and it is important that the building is designed in a way that would be sustainable with green engineering design, remain relevant to time, and most importantly, can accommodate any changes in demand of time. The new buildings need to be built in a way that they have enough probation to use daylight during the day time as a source of light. Enough open space and green building need to take into consideration to minimize the use of Air Conditioner. The buildings need to have wide stair case to manage fire hazard; and the lift and stair can't be side by side.

Issues	Discussion	
	 The building must have an emergency exit and the staircase of the exit has to be wide enough to accommodate enough people at a time during fire or any other disaster. The building must have a separate prayer room and washroom for ladies. Also, a separate rest room for child care or can be used as a rest room. The building must have two to three seminar halls of different capacity and an auditorium. Also, the present stakeholders suggested considering a gym/yoga center, a library and dining halls as of needs. The building must have three to four lifts and each lift should have a capacity to lift 20 people or more. Proper parking space is of high importance and it has to be properly managed to accommodate all incoming vehicles. The compound must have proper toilet facilities outside for the visitors. 	
Planning and Operational Management	 During the project implementation, there will be temporary arrangement for issues, like resettlements, labor sheds, server reinstallation, and many more. It needs to make sure that the temporary operational issues are smooth and not interrupting the daily activities. Custom House, Chattogram server reinstallation is supremely important; sincere attention is needed here during implementation The existing Custom House building will not be broken initially; the rest of the complex will be rebuilt first and then the official activities will be moved to those new buildings temporarily. There is a grave, that has to be preserved. NBR needs to apply to the forest department for clearance for cutting down the trees of the compound. 	
Suggestions (Not related to ES)	 Alternative connecting road from Bangladesh to Agartala: People living in Agartala need 36 hours to reach Kolkata, whereas they can reach to the nearest Bangladesh districts within 3-4 hours. There is a huge untapped trade potential for both counties in that area. An alternative smooth road connectivity can ease the process and can facilitate trading in that area. Custom House and port connectivity: To mitigate traffic congestion, an underpass connecting the Custom House and Port would be helpful. 	

The following table summarizes the stakeholder consultation outcomes of BLPA; the meeting was conducted at Burimari Land Port.

Table 0.3: Summary of Stakeholder	Consultation Meeting (BLPA)
-----------------------------------	-----------------------------

SI	Key Issues Raised	Participant/S Type	Response
1 Brief on the project		AD, Burimari Land Port Environmental and Social consultants	The AD of Burimari Land Port welcomed and thanked all the participants for their presence in the public consultation meeting. Then he gave a brief on the project. The consultants discussed to the participants what environmental and social standards will be maintained throughout the project like, preparing separate documents on Environmental and Social Management Framework (ESMF), Environmental and Social Impact Assessment (ESIA), Stakeholder Engagement Plan (SEP), Labor Management Procedure (LMP), Resettlement Policy Framework (RPF), Resettlement Action Plan (RAP), Sexual Exploitation & Abuse and Sexual Harassment (SEA/SH), Gender Action Plan (GAP), Environmental and Social Commitment Plan (ESCP)
		Company Commander, Border Guard Bangladesh (BGB)	The BGB company commander then said that his organization would try to provide all possible assistance in implementing the project.
2	How the price is determined in case of land acquisition?	AD, Burimari Land Port	Social consultants firstly said that, for the development or expansion of the existing land port, according to the World Bank's Environmental and Social Framework (ESF) the project Implementing Agency's primary target is to avoid any kind of private property/ land acquisition. If it is not avoidable then the project will go following the Resettlement Policy Framework and Resettlement Action Plan for land acquisition where policy from both the Government of Bangladesh and The World Bank will be followed. It was also discussed that, to

SI	Key Issues Raised	Participant/S Type	Response	
		Mr. Sayed, President, C&F Agents Union	determine the price of land or any kind of loss (e.g., structures, crops, tress, business etc.) there will be Property Valuation/Market Survey. He said that, if possible, there would be about 25 acres of vacant land on the east side of the present port. That space can be acquired and used for project work.	
3	If someone runs a floating business on other's land or Government- owned land (Khas) and if that business is affected, how will that person be paid compensation?	Md. Anowar Hossain (In- Charge, Immigration Police, Burimari land port)	Answering the question raised by the Immigration Police consultants discussed in the meeting that any business, whether small, medium or large, permanent or temporary, would be compensated if affected by the project. The participant also wanted to know, if land acquisition takes place, compensation will be determined for the lands on the front side of the road and that are away from the main road. Consultants informed that by evaluating the market survey and government rate land price, all affected person/s should get a fair price for their land parcel.	
4	If land acquisition takes place what will the community living very close to the land port do	From representatives that are living in the proposed land area adjacent to the existing land port (near zero point)	Consultants assured them again that if land acquisition is unavoidable, then th project will follow the RAP and accordingly affected persons will b compensated and provided support for their resettlement.	
5	Education system and children's security	zero point)Mst. Rahena Sultana, Head Teacher of primary school, andStone is the most important of the various products imported through i port. The stone crushing business around this port area is currently in huge contribution to the economy of Burimari. But due to the business primary school, area around 5/8 km near Burimari port. All the citizens living here are in a dusty and sandy environment. As a result, people are suffering from sl of breath, asthma, cold and cough. The headmistress drew the attentic authorities to keep in mind reducing the environmental pollution by ex and modernizing the port area. The participants agreed with what she said and they suggested Par suggested that a particular area with boundary be set up in an uninhabi for the stone related businesses and that the companies regularly sprinklers on their behalf and abide by those rules. Nearly one third of the participant said that the education system in thi poor. In addition, it is plagued with various problems due to which nu school dropout is also high. More than 15 primary school is located in this area contrarily only 1 hig and 1 college which is 6 kilometers away from this area. The Head Teacher again said, 'A country is bigger than the ind Therefore, in the interest of development of the country, we have to t kind of action positively. But the project will be implemented by giving to the 6 basic needs of the people - that is what they hope. Burimari green as before. All the trees in the area are now covered in dust. If the of Environment initiates a tree planting program here, it is very good area. Excessive load-sheading has resulted in students not being able t properly.		
6	Labor related issues	Mst. Rahena Sultana, Head Teacher of primary school President, Landport labor union	All workers who come to the area to work on the project must ensure that they are provided with the Covid-19 vaccine. The use of gloves, helmets, boots, etc. should be ensured to avoid the risk of accidents and safety of those who will work as laborers. About 3000 workers are involved in various activities of the port. They do not have restrooms, toilets, overnight accommodation etc. in the port area.	

SI	Key Issues Raised	Participant/S Type	Response			
		Mr. Sayed, President, C&F Agents Union	There is no accommodation for the drivers of freight vehicles arriving in the port area. Most of the incoming drivers spend the night in freight cars or trucks. Which is very risky for them to do their job properly. So, accommodation needs to be arranged for them.			
7	Communication facilities	All Participants	Getting students to school is challenging as they have to sit in traffic jams for a long time almost every day. In addition, Heavy mud in rainy days and extensive dust in normal times creates a tremendous suffering to the school-college going children. Furthermore, road accident happens very often there, driving of over loaded tracks in less width road is responsible for accidents. Accidents often happen because of narrow roads, broken roads. In addition, dust, severe traffic congestion has made communication in this area difficult. Communication will be much easier if a bypass road can be made from Burimari Land port zero point aligning with the rail way line. Undoubtedly it will be a tremendous support for local residence.			
		Mr. Sayed, President, C&F Agents Union Company Commander, Border Guard Bangladesh (BGB)	The highway that started from Burimari Zero Point area and passed through Burimari Bazar towards Patgram is quite narrow considering the number of rehicles currently plying in the area. This road needs to be at least 6 lanes. This will almost completely alleviate the severe traffic congestion in the area. The said if the port is developed, the country will develop. First, the allocation of GB's security needs to be expanded. The existing highways need to be widened a separate walkway has to be built for people to walk. In this project, all the infrastructural development has to be done considering Burimari port, but infrastructural development has to be done keeping in view the common man.			
8	Health system of this area	All Participants	Nearly all the participants said that the health system of this area is terrible. Community clinic, upazila health complex, even in Sadar hostipal don't have sufficient medical facility, and nowadays they don't even expect to get adequate service. Consequently, critical patients are taken to rangpur medical where they get proper treatment. At least 70 people in this area have died of silicosis due to excessive air pollution, and 100 more people are still infected. A large number of residences of this area suffer from Asthma, silicosis, shortness of breath and other critical diseases due to open stone crushing miles.			
9	Environmental awareness of stone crushing company	All Participants	Majority of the participants blame 'Stone traders' for environmental pollution as crushing rocks in the open air, the dust of the rock spreads in the air and pollutes the air. After being washed by rain water, this dust goes into rivers or reservoirs and causes water pollution. As there is a possibility of air pollution by the project, the authority should take necessary steps to reduce the environmental pollution. Wastes of this project should be kept or managed away from localities. If the stone crushing traders water regularly, the dust will be reduced in this area. Regular monitoring by law enforcement agencies will reduce such irregularities.			
		Mr. Sayed, President, C&F Agents Union	At present, the volume of Burimari land port-centric business has increased many times over. The area of Burimari land port is presently approximately 11 acres. Even if the size of the port is increased 10 times more than it is now, it will not be enough to run port-based businesses. Neither the traders nor the appropriate authorities are responsible for reducing the environmental pollution by the stone business. The stone workers are risking their lives to earn a living. The stone business is one of the major contributors to the region's economy. According to the government policy, all the stone crushing businesses are supposed to operate within 3 km of the port area, but at present the stone business establishments are spread over an area of about 8 km. Therefore, administrative monitoring is very important for sustaining the business and keeping the environment safe.			
10	Development of Land Port Immigration related issues	Md. Anowar Hossain (In- Charge, Immigration	The current situation of rest, toilets, food intake for our immigrant passengers is very inadequate compared to other countries in the international arena. Since they have to face immigration first by crossing the border from a neighboring country, their first impression of our country will be positive once immigration meets international standards. So, we want a tidy, tidy, clean immigration.			

SI	Key Issues Raised	Participant/S Type	Response
	and other facilities	Police, Burimari land port)	
11	What should be kept in mind for this project?	All Participants	There are no residence facilities for drivers and staff from India or other countries, and even there are no toilet or bathing facilities. These issues must be kept in mind planning this project. A mosque should be built within port boundary so that workers can pray in time properly. To reduce road accident a foot over bridge needs to be installed in the land port area. The labors are often victims of accidents. Contrarily, there is no insurance facilities for them. There should be an insurance facility so that they can get support from.

7.5 Consultations and Communication Framework

Consultations with the key stakeholders will need to be carried out throughout the program life. These will include consultations and liaison with communities and other stakeholders during the project implementation and also extensive consultations with the local people as well as institutional stakeholders during the ESA studies. The framework for future consultations is presented in Table 7.4.

Description	Objective/Purpose	Responsibility	Timing	Frequency
Consultations with communities and other stakeholders during ESA	Sharing ESIA ToR	PIUs and ESA team	During scoping stage of ESA	Consultation Meeting at all Districts and Urban areas
study	Dissemination of information on program and its key impacts and proposed mitigation measures; soliciting views, comments, concerns, and recommendations of stakeholders	PIUs and ESA team	During ESA study (once draft analysis is available for discussion and feedback) before submission to DoE for clearance	Consultation Meeting at all Districts and Urban areas; National Stakeholders Consultation.
Consultations with communities and other stakeholders during project implementation	Information dissemination; public relation; confidence building; awareness about risks and impacts; minimizing conflicts and frictions.	PIUs; Contractors; PMC	During Project Implementation	Project Specific Location of interventions and impacted areas.
Consultations with communities during project operation	Liaison with communities and program beneficiaries	IAs	Post Project Period	As and when necessary

Table 0.4: Future Consultation Framework

7.5.1 Community Engagement and Stakeholders Participation

A detailed standalone Stakeholders Engagement Plan (SEP) has been prepared and disclosed following the ESS 10 requirements.

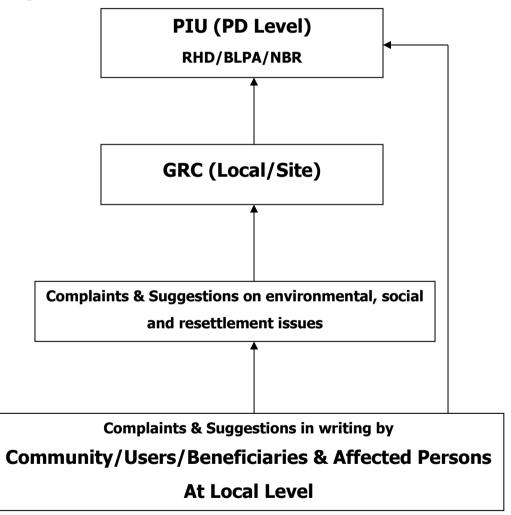
7.6 Grievance Redress Mechanism

The IAs will establish a procedure to deal with and resolve any queries as well as address complaints and grievances for assessment and mitigation of social and environmental risks and impacts. The GRM will deal with complaints and grievances related to both social/resettlement and environmental issues in this Project. Grievance redress committees (GRC) will be formed in each PIU to receive and resolve complaints as well as grievances from aggrieved persons from the local stakeholders including the project-affected persons. Based on consensus, the procedure will help to resolve issues/conflicts amicably and quickly, saving the aggrieved persons from having to resort to expensive, time-consuming legal actions. The procedure will, however, not pre-empt a person's right to go to the courts of law. The GRM will also be adapted to deal with concerns related to labor management (separately as elaborated in the LMP) and SEA/SH related incidents and grievances.

7.6.1 Objectives of GRM

The fundamental objectives of the GRM, implemented through the GRC serving as a para-legal body, are to resolve any project-related grievances locally in consultation with the aggrieved party to facilitate smooth implementation of the social and environmental action plans. Another important objective is to democratize the development process at the local level and to establish accountability to the affected people. The procedures will however not pre-empt a person's right to go to the courts of law. The GRM will be two-tiered: site level and PIU level.

All the local level complaints will be received at the site level through the related GRC. All cases at the local level will be heard within four weeks of their receipt. PIC with the support of INGO/Consulting firm will inform all affected stakeholders and interested group about the program GRM.



7.6.2 Composition of GRC

7.6.2.1 Composition of the site-level GRC

First level GRC will be formed in the local level where community people will be able to complaint / raise grievances directly to the field level project office. INGO /Consulting firm together with Project Implementation Committee (PIC) will inform all affected people and local community about the project grievance Redress Mechanism in local language. This local GRC will ensure easy accessibility by the PAPs, local communities and interested stakeholders, so that any grievances can be solved directly or within a very short period of time. The members of the local GRC will be the site Engineer/representative as

convener; Safeguard Specialist from INGO / consulting firm as members secretary; and as members representative from local chairman, teacher from Local Educational Institution, representative from Local Women's Group; and representative from the PAP Group.

The membership of the GRCs will ensure proper presentation of complaints and grievances as well as impartial hearings and investigations, and transparent resolutions. Where grievances are among the affected persons, the membership composition of the GRCs will take into account any traditional conflict resolution arrangements that communities may practice. If the aggrieved person is a female, BLPA will ask the concerned female UP Member or Municipal Ward Councilor to participate in the hearings. Members of the GRCs will be nominated by the Upazila Engineer/ Designated Person.

1. SDE/PD representative	Convener
2. Social Specialist from INGO / consulting firm	Member-Secretary
3. Local UP Member/Ward Councilor	Member
4. Teacher from Local Educational Institution	Member
5. Representative from Local Women's Group	Member
6. Representative from the PAP Group	Member

Table 0.5: GRC Membership at Local Level

All complaints will be received at the Office of the site Engineer/ Designated Person through the INGO/ Consulting firm. All cases at the local level will be heard within four weeks of their receipt. Grievances received through any channel will be registered and a notification of receipt with assurance of necessary review and resolution given in writing to the aggrieved persons.

7.6.2.2 Composition at PIU level

If a decision at site level is found unacceptable by the aggrieved person(s), IAs can refer the case to the PIU with the minutes of the hearings at local and district levels. PD will be the convener and social specialist will be the member secretary at PIU level. All the unsolved cases at the PIU level, decisions on unresolved cases, if any, will be made in no more than four weeks by an official designated by the Secretary of respective ministries. A decision agreed with the aggrieved person(s) at any level of hearing will be binding upon IAs. There will be budgetary allocation for local and district committee members for participating meetings and refreshments during meeting.

To ensure that grievance redress decisions are made in formal hearings and in a transparent manner, the Convener will apply the following guidelines:

- Reject a grievance redress application with any recommendations written on it by a GRC member or others such as politicians and other influential persons.
- Remove a recommendation by any person that may separately accompany the grievance redress application.
- Disqualify a GRC member who has made a recommendation on the application or separately before the formal hearing: Where a GRC member is removed, appoint another person in consultation with the Project Director.
- The Convener will also ensure strict adherence to the impact mitigation policies and guidelines adopted in this RPF and the mitigation standards, such as compensation rates established through market price surveys.

The affected persons and their communities will be informed of the project's grievance redress mechanism in open meetings at important locations and in PAP group meetings. Bangla translations of the RPF in the form of information brochures will be distributed among the affected persons. The PAPs will also be briefed on the scope of the GRC, the procedure for lodging grievances cases and the procedure of grievance resolution at the project level.

To ensure impartiality and transparency, hearings on complaints will remain open to the public. The GRCs will record the details of the complaints and their resolution in a register, including intake details, resolution process and the closing procedures. IAs will maintain the following three Grievance Registers:

Intake Register: (1) Case number, (2) Date of receipt, (3) Name of complainant, (4) Gender, (5) Father or husband, (6) Complete address, (7) Main objection (loss of land/property or entitlements), (8) Complainants' story and expectation with evidence, and (8) Previous records of similar grievances.

Resolution Register: (1) Serial no., (2) Case no., (3) Name of complainant, (4) Complainant's story and expectation, (5) Date of hearing, (6) Date of field investigation (if any), (7) Results of hearing and field investigation, (8) Decision of GRC, (9) Progress (pending, solved), and (10) Agreements or commitments.

Closing Register: (1) Serial no., (2) Case no., (3) Name of complainant, (4) Decisions and response to complainants, (5) Mode and medium of communication, (6) Date of closing, (7) Confirmation of complainants' satisfaction, and (8) Management actions to avoid recurrence.

Grievance resolution will be a continuous process in subproject level activities and implementation of those. The PIU will keep records of all resolved and unresolved complaints and grievances (one file for each case record) and make them available for review as and when asked for by Bank and any other interested persons/entities. The PIU also prepare periodic reports on the grievance resolution process and publish these on the IAs website.

The IAs program intends to strengthen the GRM through information and communication technology to ensure that all complaints including those of sexual exploitation and abuse are immediately reported to the Government. IAs will integrate the GRM on a web-based dashboard, to adequately and promptly address any potential grievance related to SEA/SH. The complaints registered in this system will be managed by a dedicated administrator that will liaise immediately any SEA/SH complaints with the contractors, consultant and IAs/PIU for immediate measures. If the GRM receives a case on sexual exploitation and abuse related to the project, it will be recorded, and the complainant will be referred to the relevant assistance, if needed, for referral to any other service providers.

The supervision consultant will keep the information confidential to protect privacy of SEA complainants. In cases, where the perpetrator(s) is linked to project activities then the contractor will take appropriate actions as per the Code of Conduct signed by the particular person and under the effective law in Bangladesh. IAs will report activities and outcomes of SEA/SH surveillance and management to the World Bank on a regular basis. For further details, please refer to the SEA/SH action plan at https://www.worldbank.org/en/news/press-release/2017/11/08/new-action-plan-addresses-gender-based-violence-in-world-bank-operations.

To ensure that grievance redress decisions are made in formal hearings and in a transparent manner, the Convener will apply the following guidelines:

- i. A standard application format will be used for receiving grievances which will be available at the office of INGO /Consulting firm. This application format would be concurred by the PD.
- ii. Reject a grievance redress application with any recommendations written on it by a GRC member or others such as politicians and other influential persons.
- iii. Remove a recommendation by any person that may separately accompany the grievance redress application.
- iv. Disqualify a GRC member who has made a recommendation on the application separately before the formal hearing.
- v. Where a GRC member is removed, appoint another person in consultation with the Project Director.
- vi. The Convener will also ensure strict adherence to the impact mitigation policies and guidelines adopted in this RAP and the mitigation standards, such as compensation rates establishedthrough market price surveys.

7.6.2.3. GRM FOR DEALING SEA/SH RELATED ISSUES

The GRM will be tailored to receive SEA/SH related grievances which will be handled following a

survivor-centric approach. All such grievances will ensure strict confidentiality in line with the World Bank guidelines provided in the WB good practice note on gender-based violence. The IA/PIU will nominate a focal point to receive and deal with SEA/SH related grievances, assisted by the Gender/SEA-SH Expert in the PIU. Grievances related to SEA/SH will be reported by the PIU and the nature of the complaint will be recorded along with the other relevant information of the complainant such as: age of the victims, nature of the case incidence, relation to the project, etc. PIU will assist the victim with necessary support, including psycho-social counseling, medical treatment, legal remedies as necessary, for which it will assess the case and may also refer to relevant service providers, including qualified NGOs, health facilities, law enforcement agencies or others pertinent government agencies using the information on available services.

7.6.2.3 GRM FOR DEALING FOR DEALING WITH LABOR ISSUES

The two-tier GRM will be sensitized to receive labor related complaints so that any potential dissatisfaction, concerns, or notice can be raised by anyone employed by the contractor. This may include issues related to wages, occupational health and safety, community cohesion and labor relations. The contractor will run the labor GRM under the supervision and technical guidance of the PIUs. Detailed information on the labor GRM are provided in the project Labor Management Procedures (LMPs).

7.7 Information Disclosure

All E&S related documents and information of the program and sub-projects will be disclosed in English and the local languages by the implementing agencies on their website and hard copies will be made available at project office throughout the project life cycle. Given the 'high' overall E&S rating of the program, the ESIA of the Sylhet-Charkhai-Sheola highway along with the ESMF focusing on the 3 other IAs/Components were disclosed by the IAs and on the external website of the World Bank on 25 January 2022, to comply with the legal requirements of the US Government's "Pelosi Amendment. In addition, the following other E&S instruments are being developed and will be disclosed before appraisal:

- Environmental and Social Commitment Plan (ESCP);
- Stakeholder Engagement Plan (SEP) with a Grievance Redress Mechanism (GRM);
- Labor Management Procedures (LMP [with labor specific GRM]);
- Resettlement Policy Framework (RPF);
- ESIAs of the Burimari Land Port and

Information disclosure procedures are mandated to provide citizen centric information as well as all documentation necessary for addressing any queries. Disclosure of information will enhance governance and accountability specifically with respect to strengthening of monitoring indicators to help the World Bank monitor compliance with the agreements and assess impact on outcomes

Table 0.6: Disclosure Requirements

Торіс	Documents to be Disclosed	Frequency	Where
Environmental	Environmental and Social	Once in the entire project	World Bank's website;
and Social Impact Assessment;	Management Framework (ESMF),	cycle. But to remain on the website and other disclosure	On the website of IA's (NBR, BLPA and RHD):
Resettlement, Rehabilitation	Environmental and Social Impact Assessment	locations throughout the project period.	ESMF will be prepared by borrower and
and Land	(ESIA); Environmental	project period.	disclosed in the website of the IAs and
requirement	and Social Management		WB in both English and Bangla language.

Торіс	Documents to be Disclosed	Frequency	Where
	Plan; Resettlement Action Plan (RAP).		The site-specific ESIA/ESMP will be prepared prior to the project intervention and disclosed in both Bangla and English languages in the websites of IA's as well as WB. The client would make the ESA Report, ESMP, RAP available at a place accessible to displaced persons and local NGOs, in a form, manner, and language that are understandable to the stakeholders and PAPs in the following offices: UP Office Municipality Office City Corporation/Councilor Office Public Library if any
	Resettlement Policy Framework translated in local language Information regarding	Once in the entire project cycle.	Project Office Distributed among Project Affected Persons (PAP) Through one-to-one contact with PAPs.
	impacts and their entitlements in local language	project and as and when demanded by the PAP.	Community consultation List of PAPs with impacts and entitlements to be pasted in the project office and website of IA's (NBR, BLPA, and RHD),
	R&R monthly progress report.	10th day of every month	Website of IA's (NBR, BLPA and RHD). Hard copy in the project office
	RAP Impact Assessment Report	At midterm and end of the RAP implementation	IA's (NBR, BLPA and RHD) website in local language.
Small ethnic communities (if any)	Small Ethnic Community Development Framework and Plans	Identification, design and implementation, monitoring and evaluation	IA's (NBR, BLPA and RHD) websites Hard copies in local language in the following offices: UP Office Municipality Office City Corporation/Councilor Office Public Library if any Project Office SECs to be informed on one-to-one contact
Public Consultation	Minutes of Formal Public Consultation Meetings	Within two weeks of meeting	On the web sites of IA's (NBR, BLPA and RHD) Hard copies in local language in the following offices: UP Office Municipality Office City Corporation/Councilor Office Project Office
Grievance redressed process	Proceedings of grievance process/ monitoring reports	Continuous process throughout the project cycle.	On the web sites of IA's (NBR, BLPA and RHD) Hard copies in local language in the following offices: UP Office Municipality Office

Торіс	Documents to be Disclosed	Frequency	Where
Beneficiary identification and engagement	Approach and proceedings/long and short list of beneficiaries	Continuous process throughout the project cycle.	City Corporation/Councilor Office Project Office Beneficiaries and affected persons to be informed on one-to-one contact On the web sites of IA's (NBR, BLPA and RHD) Hard copies in local language in the following offices: UP Office Municipality Office City Corporation/Councilor Office Project Office Potential target group beneficiaries to be informed on one-to-one contact

7.8 Access to Information

The draft ESMF of the project will be disclosed to the local and national level stakeholders through different methods as described below.

Workshop: A national workshop will be held at Dhaka to present the detailed project including safeguard aspects of the project to the key stakeholders. In addition, stakeholders' meetings will be held at all selected administrative areas to disclose the ToR and results of the ESIA. Representative of implementing authority, the study team, government officials from different departments, NGOs, local communities of different occupation, journalists, and local elite/civil society may attend the workshops. The participants will share their observations, views, and remarks with the study team in the workshops. Appropriate suggestions and recommendations on different issues from the stakeholders of the meeting would be incorporated in the program specific ESIA. The workshops will also help to resolve conflicting issues among stakeholders. Besides, FGDs and personal interviews will be carried out at the all selected administrative areas of the project area to generate communities' views and concerns. IAs could develop respective Communication Plans based on the nature of the sub-projects. For example: BLPA and RHD would require comprehensive Communication Plans. They both need to reach a larger community

Publication in electronic and print media: The information on program interventions and the findings of environmental assessment would also be disclosed through newspapers and electronic media (e.g., internet, TV, radio, etc.). The report would be disclosed in Bengali language.

Availability of the Document: Summary of the ESIA and ESMF report along with ESMP will be translated into Bengali language and disseminated locally. The full report (in English) and the summary (in Bengali) will also be uploaded in the website of IA's (BLPA, RHD, NBR) and World Bank. Hard copy of the ESIA and ESMF will also be available at District, Upazila offices of the program area.

INSTITUTIONAL ARRANGEMENT

Implementing agencies (IAs), The Bangladesh Land Port Authority (BLPA) and National Board of Revenue (NBR) are currently implementing the Bank-funded Bangladesh Regional Connectivity Project (BRCP), using the Bank's safeguards policies as E&S management framework. All these IAs have experience in implementing Bank-funded projects and are familiar with the Bank's financial management, procurement and environment and social safeguards policies and have adequate institutional knowledge of institutional E&S risk management.

However, the proposed project will be the first under ESF for these three IAs, suggesting the need for upfront technical support to the project teams towards adequate assessment and management of environmental and social impacts of the program. All three IAs will have Project Implementation Units (PIUs) with dedicated E&S specialist by BLPA. However, in general, all the IAs will require further institutional E&S risk management capacity building given the expanded scope of E&S management under ESF. There will be an inter-ministerial "Project Coordination Committee" (PCC) among the 3 IAs (RHD, NBR, BLPA).

Further, given the duration of the Program, potentially spanning over 10-12 years, scope of setting up an institutional E&S Risk Management Unit will be explored at BLPA in Bangladesh. For subprojects that involve resettlement of people or displacement of their livelihoods, an employee with expertise and adequate rank will be assigned responsibility for coordination of the RAP and ESF implementation, and best efforts will be used to seek support from qualified NGOs on the implementation of the resettlement plan and income restoration activities.

In order to strengthen the existing institutional capacity of BLPA and NBR for E&S impact and risk management, the program will develop and implement relevant E&S systems and measures. Each of the Project Implementing Units (PIU) will include a Social, Environmental and Communication Cell (SECC) headed by a Deputy Director which will be staffed by qualified specialists (consultants). The PIUs/IAs will also engage project supervision consultants (PSC) to supervise the contractors including their execution of construction related ESMPs and ECOPs. The PSC will be responsible for reviewing overall CESMP implementation by the contractor and report to the PIU/IAs based on monitoring the implementation progress of the CESMP and environmental and social management and monitoring reports prepared by the contractor; The E&S Specialist within the E&S Cell will assist the PIUs/IAs on issues related to E&S management, including contractors and field staff to C-ESMP and O-ESMP implementation requirements, reviewing PSC monthly monitoring reports, and compiling required monitoring reports (such as, quarterly/interim progress reports) on ESMP compliance for the Project Director and the World Bank throughout the implementation period.

1.14 Bangladesh Land Port Authority (BLPA)

The Chairman is the executive head of BLPA. He is assisted by Member, Traffic; Member, Development and Member, Finance and Administration and others are part time Members. Chairman is the head of the organization. BLPA has a total of strength 310 employees of which 46 are Class I officers, 18 are Class II officers, 203 are Class III staff and 43 are Class IV staff.

The project will have two Monitoring Committees. The upper-level committee will provide overall guidelines and cooperation for project implementation especially for the disbursement of fund provided in the RAP and liaise with various stakeholders including Development Partner, different governmental organizations and other relevant agencies. The upper-level committee will comprise-

- Representative from Ministry of Shipping (MoS);
- Representative from Local Administration (DC/Upazila Nirbahi Officer (UNO) or authorized representative);
- Representative from Local Government (Chairman/Ward member);

- Representative from BLPA;
- Representative from Project Affected Persons.

The PIU will also engage an independent organization to carry out external monitoring and evaluation on implementation of RAP; however, this component will not involve monitoring and evaluation of EMP due to limited nature of impacts.

The field level committee will be established one for each port is the same as local level and align with the GRM and will comprise-

- Concerned Port Officer as representative of BLPA- Chairman;
- Local UP Chairman-member;
- Concerned UP woman member- member;
- Representative of business community working in the port area (importer, exporter, Clearing and Forwarding (C&F) agent etc.) member;
- Representative of PAPs- member;
- Sub-Assistant Engineer (SAE) of the port- Member Secretary.

The field level committee will be responsible for direct implementation of RAP especially making disbursement of payment of compensation to individual PAPs together and in coordination with the DC. They will facilitate the disbursement process though dissemination of Land Acquisition (LA)/RAP related information to PAPs and other stakeholders; assist the PAPs getting mutation and other documents needed for submission to DC to get payment of compensation; assist DC/UNO offices to identify suitable guardian to receive cheque on behalf of underage children; assist weaker segments among the PAPs (women, uneducated, lacking competence to deal land related issues) to get proper compensation in time; and cooperate and coordinate with DC/UNO offices to arrange disbursement of cheques to individual PAPs at local level.

1.14.1 Institutional Setting and Implementation Arrangement

BLPA will arrange for RPF/RAP implementation and monitoring mechanism. The PIU will have an Environmental and Social Cell in the PIU. At overall project level all RPF/RAP oversight will be ensured by BLPA. Executive Engineer of BLPA will head the Environmental and Social Cell of BLPA. One Assistant Project Director & one Project Manager each in charge for Environment and Social aspects of the project. The Deputy Director including Assistant Project Director & Project Manager of the Social cell will be assisted by a Senior Social Specialist-ACCESS who is in-charge for Community Engagement and Gender. The Supervision Consultants and Contractors will have Environmental and Social Specialists to supervise and implement the RAP provisions. M&E Consultants (here Supervision Consultant) will do regular monitoring with periodic reporting as necessary. At the end of the project, an end-line evaluation will be carried out. The all of the monitoring and evaluation reports will be shared with Bank for their feedback. The BLPA considers that they can carry out midterm review and end line evaluation internally and does not intend to engage any third party. The third party may be engaged for impact evaluation at a later stage after two- or three-years project execution. There is no need to include any budget here for the midterm review or end line evaluation as third-party involvement is not required. At the time of impact evaluation, the project execution period is already over, and the budget cannot be included under the project.

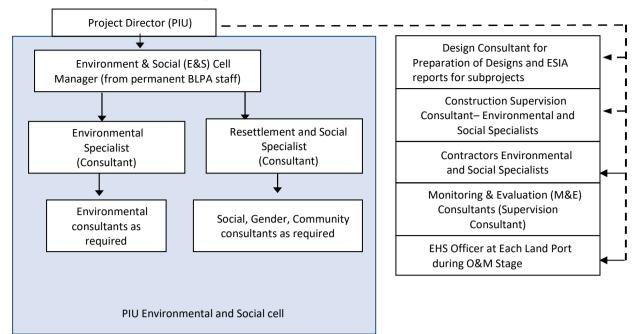


Figure 0.1: PIU Environmental and Social Cell



Name	Organization	Functions
Project	BLPA Environment and social cell	 Orientation and training to Field Units on RPF/RAP and providing oversight on the SIA process and its outputs Assisting in fulfilling requirements for all Category sub- projects Review of monitoring reports submitted by the M&E Consultants on RAP implementation Regularly visiting sub-project sites to review RPF compliance during sub-project planning and implementation Providing guidance and inputs to the Field Units on social management aspects Managing Monitoring Evaluation of RPF/RAP implementation Preparing half yearly and yearly Compliance Reports and sharing them with The World Bank All the actions related to ensure compliance with RPF.
Field	BLPA at port- level	 Managing RAP implementation and monitoring Collecting data for monitoring Providing assistance to local communities Coordination with the other agencies for RAP

8.1.2 Consultant Support

The CSC functioning under the BLPA will be directly responsible for contract administration and day-today project supervision including environmental and social management. The CSC will consist of an environmental and social unit with 1 environmental expert and 1 social expert. The CSC will advise the BLPA and the PIUs on ESMP implementation and monitor the work of the contractors in the field. The consultants will also help the PIU prepare quarterly progress reports to be submitted to the BLPA, who in turn will submit semi-annual reports to co-financier for review. The CSC will, inter alia, be responsible for the following-

- Engage international/national environment specialists to ensure proper implementation of ESMP provisions;
- Undertake regular monitoring of the contractor's environmental performance, as scheduled in the ESMP;

- Conduct periodical environmental audits;
- Prior to construction, review and approve CESMPs/method statements prepared by the contractors;
- Supervise site environmental management system of the contractors, and provide corrective instructions;
- Monitor the implementation of the CESMP and review the environmental management and monitoring reports prepared by the contractor;
- Review and report on CESMP implementation by the contractor.

Overall, CSC is responsible for ensuring the proper and timely implementation of all their tasks specified in the ESMP.

8.1.3 Contractors

An ESMP has been prepared to mitigate Project's environmental and social risks and impacts. It includes mitigation measures, monitoring plan, capacity building, responsibilities and reporting system and budget. In addition, the ESMP provide measures to address SEA/SH issue at project level. The ESMP obligates the contractor, upon mobilization, to prepare the C-ESMP, which shall be approved prior to the commencement of construction activities. The Contractor's CESMP shall include OHS plan, Water and Waste Management Plan, Influx management Plan, Worker's camp management plan, CHS Plan, Traffic management and road safety management Plan, Quarry/borrow area management plan, Procedure to compensate for damages caused to structures while using heavy machineries, and Site restoration Plan among others in accordance with the GoB and IFC & WB workers accommodation guidelines. All such plans will be reviewed and approved by the PMU of RHD prior to commencement of construction works. The approved C-ESMP shall be reviewed periodically (but not less than every six (6) months), and updated in a timely manner.

The contractor will be primarily responsible for preparing implementing the CESMP. Each contractor will be recommended to have one Environmental Specialist and one Occupational, Health and Safety (OHS) Specialist and one Social Specialist who will be working in close coordination with the environmental staff of CSC and PIU. The main functions of the contractor with regard to environmental and social management and monitoring are to-

- Prior to the start of construction, prepare the CESMP and other method statements and management plans according to requirements of ESMP and get them approved by CSC.
- Recruit qualified environmental and social safety officers (ESO) to ensure compliance with environmental and social contractual obligations and proper implementation of CESMP;
- Provide sufficient funding and human resources for proper implementation of CESMP;
- Prepare monthly reports related to environmental and social management and monitoring for review and verification by the CSC;
- Prepare and implement an Environmental Management system according to the requirement specified in ESIA/ ISO 14001.

1.14.4 Roles and Responsibilities

The BLPA will be responsible for implementation of the project. The BLPA will establish a Project Implementation Unit, headed by the Project Director at the Project office which will be responsible for the overall execution of the project. The PIU consists of Engineering service unit, environmental management consultant and social specialist for total implementation of the project. The Chairman, BLPA, will oversee the project PIU activity.

Organizations	Responsibilities
PIU/BLPA E&S Cell within PIU/BLPA	 Ensure that all project activities are well-managed and coordinated. Procurement of works and goods. Payment of compensation to the project affected people Recruitment and supervision of Construction Supervision Consultants (CSC) Recruitment and supervision of external monitor and independent Panel of Experts Carry out environmental assessment of sub projects in Component 1A implementation. Quarterly reporting on RAP implementation to BLPA. All the actions related to ensure compliance with RPF as directed by BLPA and preparatory studies in Component 1C in compliance with the World Bank and Government of Bangladesh requirements Responsible for assisting PD with developing TORs and hiring of consultants to carry out any required environmental assessment work for subprojects and also
	 for preparatory studies in Component 1C, reviewing consultant deliverables related to environmental assessment, reviewing bid documents for inclusion of ESMP measures, supervising construction activities, producing periodic monitoring reports, Ensuring inclusion of ESMP in bidding documents Providing training on ESMP principles and requirements to CSC, contractors, BLPA field staff, and others as needed to ensure effective implementation of ESMP Supervising CSC for the implementation of ESMP Closely coordinate with other concerned agencies, local governments and communities to support implementation of ESMP Preparation of progress reports on implementation of ESMP. Ensure effective implementation of ESMP components not directly tasked to the contractor including components dealing with indirect, induced and cumulative effects, as well as operations and maintenance stage plans and measures. Commissioning and oversight/review of consultant reports for ESIAs/ESMPs to be developed for the subcomponents of the Project Ensure compliance of the studies on Component 1C (Component 1C: Preparation Studies and Activities to Enhance Connectivity of Land Ports and Project Implementation Support) comply with World Bank and Government of Bangladesh requirements. Responsible for developing standard environmental code of practices during operation stage of land ports
EHS Officer at each Land port	 Responsible for implementing standard environmental code of practices during operation stage of land ports Implementation of mitigation and monitoring measures during operation stage of the land ports (monitoring of dust, traffic, solid waste collection and disposal, OHS issues, etc.)
ESIA Consultant	 Carrying out ESIA studies in compliance with the GoB and World Bank guidelines following the ESMF. Preparing ESMP for inclusion in the bid documents.
Contractor	 Responsible for implementation of mitigation and monitoring measures proposed in the ESMP Each contractor will recruit an Environmental, Health, and Safety (EHS) Manager, who will be responsible for implementing the contractors' environmental, health and safety responsibilities, and liaising with government agencies. S/he will have adequate number of staff to support him/her for these tasks.
M&E Consultant	External Monitoring and evaluation of RAP

1.15 National Board of Revenue (NBR)

Institutional Arrangement for NBR under MoF:

Bangladesh Customs is working under the umbrella of National Board of Revenue (NBR), the apex body for direct and indirect tax revenue in Bangladesh. NBR is the major organ of Internal Resources Division (IRD) under the ministry of Finance, Government of Bangladesh. The MoF will be leading implementation of component 2 of the project and a project implementation unit (PIU) will be setup in the Department of Customs under NBR. A Project Coordination Committee (PCC) normally include the agency's Head (Chairman, Director General, or Secretary), relevant members, the Project Director and sub-project/field managers, representatives of the Economic Relations Division (ERD) under the Ministry of Finance, Planning Commission, Implementation Monitoring and Evaluation Division (IMED) of the Planning Ministry, and the parent technical ministry (Ministry of Finance for NBR, Ministry of Shipping for BLPA). The PCC will be responsible for strategic discussions and decisions, inter-agency coordination, and overall project monitoring and oversight. The PCC would be expected to meet on a six-monthly basis or on an as-needed basis. The PIU incudes- Project Director, Deputy Project Director, a procurement consultant, a project management/monitoring and evaluation (M&E) consultant, environmental specialist, social development and stakeholder engagement specialist (full time to support ES monitoring unit) for the following core functions: grant administration including disbursement, ES management, waste management, compliance monitoring, monitoring and evaluation, financial, procurement management, and reporting. Besides, one professional laboratory analyst with two laboratory technicians will be hired for capacity building and modernization of the chemical laboratory facility inside Chattogram Customs house under the project. In addition, the PIU will ensure coordination of project implementation, including supervision of and support for the implementation of the sub-project (Figure 8.3).

1.16Project Implementing Units (PIU)

The Project Implementation Unit will be established under the RHD and will include an Environmental and Social unit (ESU). The ESU will consist of one Executive engineer, one sub-divisional engineer and two assistant engineers to monitor environmental compliance. Similarly, the social unit will comprise of one Executive engineer, one sub-divisional engineer and two assistant engineers who will be tasked with ensuring and monitoring compliance related to the social dimensions of the project. The ESU will be responsible for overseeing the monitoring activities conducted by the CSC on behalf of RHD. It will also be monitoring the activities of the contractor through the activities of PIU. The main activities of the ESU with regard to environmental and social safeguards are:

- Planning and implementation of ESMP
- Ensuring that the social and environmental protection and mitigation measures in the ESMP are incorporated in the Construction Environmental and Social Management Plan (CESMP);
- Ensuring that the CSC commits and retains dedicated staff as social and environmental managers to oversee CEMP implementation
- Supervision and monitoring of the progress of activities of the consultants and contractors for the implementation of different components of ESMP
- Provide guidance to PIU, CSC and contractors in conducting subsequent monitoring and reporting and in undertaking corrective options
- Responsible for modifications to the ESMP when unforeseen changes are observed during implementation.
- Ensure submission of periodical environmental and social management and monitoring reports to the steering committee and co-financers through RHD;
- Submit semi-annual monitoring reports on ESMP implementation for co-financiers review through RHD;
- Ensure the establishment and implementation of an environmental and social management system;

- Implementation of environmental monitoring measures (such as environmental quality monitoring, tree plantation, landscaping, wildlife monitoring) during the O/M stage of the Project.
- Promote improved social and environmental performance through the effective use of management systems;
- External communications with other government, semi-government and non-government organizations, universities, research institutes in the country on the matters of mutual interest related to environmental management and filming of activities to be carried out under the project development.

1.17 Capacity Assessment of IAs

The Bangladesh Land Port Authority (BLPA) and National Board of Revenue (NBR) are currently implementing the Bank-funded Bangladesh Regional Connectivity Project (BRCP), using the Bank's safeguards policies as guiding frameworks. All IAs have experience in implementing Bank-funded projects and are familiar with the Bank's financial management, procurement and environment and social safeguards policies and have adequate institutional knowledge of institutional E&S risk management. However, the proposed project will be the first under ESF, except RHD who are currently implementing the Bank-funded WeCARE MPA program, suggesting the need for upfront technical support to the project teams towards adequate assessment and management of environmental and social impacts of the program. All four IAs have Project Implementation Units (PIUs) with dedicated E&S specialist by BLPA. However, in general, all the IAs will require further institutional E&S risk management capacity building given the expanded scope of E&S management under ESF.

1.17.1 National Board of Revenue (NBR)

The national board of revenue (NBR) are taking steps towards strengthening the existing efforts of the government of the people's republic of Bangladesh (GoB) in the area of public financial management reforms. The World Bank performed a capacity assessment of the NBR on the implementation of environmental and social safeguards in donor-assisted projects. Some of the initiatives supported by the World Bank are, VAT Online Project (VOP), Strategic Action Plan for Customs Modernization, Conduct TRS of Chattogram, Benapole, Dhaka Custom House and Dhaka ICD, VAT improvement program, Revenue Mobilization program. Most of the NBR's current projects are related to infrastructure development, including construction of revenue building in the city's Agargaon area.

The Consultants will work under direct control of the Project Director under the supervision of relevant Deputy Project Director. Consultants will report directly to the Project Director/relevant Deputy Project Director with close collaboration with other officials of the Project. They shall be accountable to the Project Director/ relevant Deputy Project Director for his/her day-to-day activities. NBR will provide the expert working space and office consumables at PIU premises in Dhaka. All international travel, city transportation arrangements, and accommodation will solely be the Consultant's own responsibility. If necessary, NBR will assist in finding accommodation during his stay in Bangladesh. NBR may provide further reasonable assistance for Visa and other activities in connection with carrying out his responsibilities under the project scope, upon the request. The ITS will be paid a negotiable consolidated remuneration inclusive of all applicable Tax and VAT as per law of Bangladesh. The language of the project and all reports shall be English and translation or interpretation to/from Bangla will be provided, if necessary, by the PIU. The ITS will submit a brief monthly Progress Report (applicable only if his/her input is provided to the project in that month) to the PIU and the designated team detailing the progress of all activities and any impediments encountered that may jeopardize the good progress of the project. PIU will provide the ITS with access to documents relevant to the assignment, including previous studies, legal texts and regulations, etc., and will facilitate meetings with key counterparts.

1.17.2Bangladesh Land Port Authority (BLPA)

The BLPA has implemented a variety of initiatives supported by the World Bank, the Asian Development Bank, Japan International Cooperation Agency, and other donors. Within the BLPA, there is an in-house social and environmental circle (SEC). Delegated officers are also responsible for bringing environmental and social issues to the attention of high management. Currently, SEC engineering officers are tasked with reviewing environmental and social assessments submitted by consultants, but they are not tasked with reviewing the ESMP's adequacy. The DOE of the Ministry of Environment, Forests, and Climate Change (MoEFCC) reviews and approves the IEEs/EIAs and EMPs. The BLPA SEC is not directly involved in project delivery, but instead has administrative responsibilities for ensuring environmental compliance and a broader role in raising environmental awareness for BLPA. BLPA authority will train up their existing staffs for monitoring during operation and maintenance period and they will periodically perform these monitoring and evaluations during operation phases.

1.18Action Plan to Strengthen Staffing, Capacity, Systems and Implementation

Project Co-ordination Institutional Arrangements and capacity Building for environmental and social management:

A number of institutions will be involved during the construction and operation phase of the sub-project to achieve the environmental compliance goal set by ESMP. In order to strengthen the existing institutional capacity of NBR and RHD for environmental and social management the Project will develop and implement systems and measures. Each of these Project Implementing Units (PIU) will include a Social, Environmental and Communication Cell headed by a Deputy Director which will be staffed by gualified specialists (consultants) as mentioned earlier under the Project. The PIU will also engage project management consultants (PMC) to supervise the contractors including their execution of construction-related ESMPs and ECoPs. The Environmental and Social Specialist within the E&S Cell will assist the PIU on issues related to environmental and social management, including overseeing the PMC and contractors with respect to environmental issues, orientating contractors and field staff to ESMP requirements, reviewing PMC monthly monitoring reports, and compiling quarterly monitoring reports on ESMP compliance for the Project Director and the World Bank throughout the construction period. Prior to completion of construction, each PIU will appoint permanent Environment Specialist, Social Specialist, Gender Specialist, Occupational, Health and Safety specialists as required for overseeing the sub-project activities, who will be responsible for overseeing the environmental and social mitigation measures during operation and maintenance period. The proposed staffing plan for all three (3) IAs is given below:

NBR

SI	Expert's Position	Man-months
1.	Environmental/OHS Expert (01)	60
2.	Social Development, Gender and SE Expert (01)	60

<u>BLPA</u>

SI	Expert's Position	Man-months
1.	OHS and Labor Management Expert (01)	60
2.	Land Acquisition and Resettlement Expert (01)	60
3.	Environmental Expert (01)	60
4.	Gender and SEA/SH Expert (01)	60
5.	Social Development and Stakeholder Engagement Expert (01)	60

With particular reference to the proposed master plan of Chattogram Customs House, a full-fledged chemical laboratory will be setup in a three storied building occupying 5,500 sft area for which professional lab analyst trained on modern lab facilities, equipment handling, bio-safety and waste

management protocols with two lab technicians will be hired. These positions will be included in the fims bidding documents which will be supply the lab equipment, along with training expenses for the positions. These specialists will be trained enough throughout the project to effectively transfer the adequate skills and knowledge to the workforce and carry out their roles even after the Project closes. An environmental and a social specialist under the PIU who will be responsible for:

- Preparation and consultation for required ES instruments
- Addressing ES risks and impacts including monitoring of the implementation of all ES instruments, community health and safety measures, the functioning of the grievance redress mechanism (GRM), etc.
- Screening of subprojects (Annex A) for ES issues, disclosure, review and clearance of subprojects to monitoring the implementation of the ESMP
- Prepare relevant ESMP and ensure implementation and monitoring

Environmental and Social specialists will be full time consultants for each of the PIUs to monitor ESMF, ESCP, SEP and LMP implementation and ensure compliance with both World Bank and Government E&S requirements.

Capacity building training is needed for BLPA, NBR officials. The project will finance sub-project level officers and staff training related to RAP implementation, gender and vulnerability for BLPA, etc. The PIUs will have their own capacity building plan and the tentative budget provided here is supplementary to it.

Capacity building for effective implementation of the ESSs requirements is a key element of the ESMP. Capacity building for environmental and social safeguard management will need to be carried out at all tiers of the ACCESS-RTTF phase 01 project, including PIUs and contractors. At the construction site, PIUs will take the lead in implementing the capacity building plan, though the contractors will also be responsible to arrange trainings for their own staff and workers. The various aspects that are covered under the capacity building will include general environmental and social awareness, key environmental and social sensitivities of the area, key environmental and social impacts of the project, ESMP requirements, OHS aspects, and waste disposal. Hence, a separate Capacity Building Plan for the ACCESS-RTTF phase 01 has been prepared which will guide to build capacity of the PIUs for implementing this ESMF. Following paragraphs provide summary of the capacity building requirements as assessed in this report.

Training on Environmental & Social Management

Capacity building for effective implementation of the ESSs requirements is a key element of the ESMP. Capacity building for environmental and social standards management will need to be carried out at all tiers of the program, including IAs (NBR, BLPA), Project Management Consultant (PMC), and contractors. PMC will take the lead in implementing the capacity building plan at the construction site, though the contractors will also be responsible for conducting training for their own staff and workers. The various aspects that are covered under the capacity building will include general environmental and social awareness, key environmental and social sensitivities of the area, key environmental and social impacts of the program, ESMP requirements, OHS aspects, and waste disposal.

all PIU staff and Land Port level staff will receive training and capacity support from the PMC safeguard specialists to ensure learning and development and smooth and effective implementation of the ESMP and resettlement plan.

Training shall be imparted, on a regular interval, to the IAs (NBR, BLPA) officials and Staff on Environmental and Social Issues. The ESMF document will be used as training material for IAs officials/ staff capacity building, and the Environmental & Social Specialist will act as facilitators for the capacity building sessions. If the Consultants, ES & SS, do not feel confident on their subjects, the ESIA consultants will initiate training for the IAs (NBR, BLPA) officials as a TOT course on ESS issues. Later on, the IAs officials and Consultants will train the Contractors' people on safeguard compliance.

BLPA authority will train up their existing staffs for monitoring during operation and maintenance period and they will periodically perform these monitoring and evaluations during operation phases apart from their general tasks.

A typical training list has been provided in the following table to estimate the cost of the training needs by the IAs, whereas a total E&S budget has been given in the section 6.4.13.4 (ESMP Implementation Cost).

Training/ S	<u>Seminar</u>
-------------	----------------

Cominer Terris/	Requ	irement	Time
Seminar Topic/ Training Module	BLPA [3 Ports]	NBR	Frame
Introduction to World Bank ESF	Yes	Yes	Year 1
Labor and working conditions and OHS	Yes	Yes	Year 1
Community health and safety	Yes	Yes	Year 1
Grievance Redress Mechanism	Yes	Yes	Year 1
Stakeholder Engagement	Yes	Yes	Year 1
Gender and SEA/SH and Human Trafficking	Yes	Yes	Year 1
Review of RPF and RAP	Yes	NA	Year 2
ESMP compliance monitoring	Yes	Yes	Annually
RAP compliance monitoring	Yes	NA	Annually
OCHS and Labor Management audit	Yes	Yes	Annually
Contract and Consultant Management Module	Yes	Yes	Year 1
Safe Chemical and Laboratory Management	Yes	Yes	Year 1
Advanced Laboratory Techniques and Instruments	Yes	Yes	Year 1
Handling			
Training on OESMP	Yes	NA	Year 1
Training on CESMP	Yes	NA	Year 1

1.19Conclusion

The activities that concern this ESMF are limited to extension or upgrading of infrastructure facilities of the existing institutes/campuses of the IAs. The activities will be carried out on the current E&S footprints and hence, essentially consist of modified habitat. The potential impacts are limited and can be easily managed by applying standard GIIP and the relevant provisions in the ESMPs in compliance with the Bank's ESF and Bangladeshi laws.

ANNEXES

Annex A: Sample Checklist for Environmental and Social Screening of Sub-Projects

Subproject Name	
Implementing Agency	
Subproject Location	
Estimated Investment	
Start and Completion Date	

Sub-project Description and Key Activities: Please fill the table below

Name of the sub- project	Type of Intervention/s	Key stakeholders	Brief description of the design				

		Response to the Question		ES Impact						
SI					ب	Negative Impact				
No	Screening criteria		No	No Impact	Positive Impact	Low	Moderate	Substantial	High	Remarks
ESS-1:	Assessment and Management of Envi	ronme	ntal & S	ocial Ri	sk and I	mpacts	5			
1	Does the subproject carry risk that disadvantaged and vulnerable groups may have unequitable access to project benefits?									
2	Will the project contribute to any long- term significant adverse (negative), large scale, irreversible, sensitive impact at a regional scale or area broader than the project sites?									
3	Whether accessibility of differently able people have been made in the project design?									
ESS-2: Labor and Working Conditions										
4	Does the subproject involve recruiting workers, including direct, contracted, primary supply, and/or community workers?									7
5	Will there be migrated labor in the project?									8

⁷ If yes, please provide the tentative numbers here. Such as: 1. number of Local laborers, migrated labors,

community labors, supply workers and number of contractors

⁸ Answer should be linked above

		Response to the Question		ES Impact						
						Negative Impact				
SI No	Screening criteria	Yes	No	No Impact	Positive Impact	Low	Moderate	Substantial	High	Remarks
6	Will there be any labor camp for the accommodation of the labors?									9
7	Will there be separate facilities for women workers?									
8	How severely the project activities can impact the OHS of the workers?									10
9	Is there a possibility of employing vulnerable workers, including women and child labor?									11
10	Does the project area present considerable Sexual Exploitation and Abuse (SEA) as well as Sexual Harassment (SH) risk?									12
11	Is there possibility that activities and deployment of labor would cause potential SEA/SH cases?									
12	Will the activities cause interaction between laborers and communities in view of COVID-19 situation?									
13	Is there any potential for conflict between construction workers and local peoples (and vice versa)?									
14	Does the subproject have a GRM in place, to which all workers have access, designed to respond quickly and effectively?									
ESS-3:	Resource Efficiency and Pollution Prev	ventior	n and M	anagem	nent					
14	Will the activities use or generate substances that will cause pollution of water bodies (groundwater/surface water) during the construction or use of the facilities?									
15	If the sup-project is located by the side of a river, is there any drinking water source upstream and downstream of the project location that can be affected?									
16	Are there any low-lying areas prone to water logging/flooding due to project activities?									

⁹ Labor camp, rented house etc.? If a labor camp is required, should a location be mentioned?

¹⁰ Accidents, safety, Covid-19

¹¹ Engaging vulnerable women is preferred but adequate safety measures must be taken

¹² Answer should be linked with question 8. Also, community based SEA/SH should be considered including previous history.

		Response to the Question		ES Impact						
						Negative Impact				
SI No	Screening criteria		No	No Impact	Positive Impact	Low	Moderate	Substantial	High	Remarks
17	Is there necessity of substantial removal of Top Soil?									
18	Will the project / any of its component might contaminate or pollute the Land?									
19	Will the project result in stagnation of water flow or pondage or weed growth									
20	Will the project use or store dangerous substances (e.g., massive quantities of hazardous chemicals/ materials like Chlorine, Diesel, Petroleum products; any other?									
21	Will the project produce solid or liquid wastes; including construction/demolition wastes (including de-weeding wastes, muck/silt, dust); polluted liquids?									
22	Will the project cause or increase air pollution or odor nuisance?									
23	Will the project cause or increase noise pollution or vibration level?									
24	Is there any potential for release of toxic gases or accident risks (e.g., potential fire outbreaks)									
ESS-4:	Community Health and Safety									
25	Will the project result in Health & Safety Risks in the neighborhood?									
26	Is there possibility of potential disruption to common property, accessibility, traffic system etc. due to project activity?									13
27	Will the activities affect other communities who rely (or might become dependent) on the same resources that the proposed activity will be using?									
28	Will the activities create a situation that may threaten the livelihood of people who have been providing similar types of services in the community?									
29	Are there any sensitive ES receptors such as residences, schools, hospitals etc. which the project might impact?									

¹³ If common properties are affected or disrupted, please link with ESS5 as well.

SI No	Screening criteria		stion							
	Screening criteria					N	Vegativ	e Impac	t	
	Screening criteria	Yes	No	No Impact	Positive Impact	Low	Moderate	Substantial	High	Remarks
30	What types of precautions have been	taken t	to limit 1	the spre	ad of CC	OVID-19) pande	emic?		
	(i) Wearing Mask									
	(ii) Maintaining PPE									
	(iii) Using sanitizer									
	(iv) Regular temperature checkup									
	(v) Disinfection facilities									
	Land Acquisition, Restrictions on Land	l Use a	nd Invo	luntary	Resettle	ement				
30	Will the proposed activities potentially involve resettlement and displacement, land acquisition, restrictions and economic displacement of persons and communities?									
31	answer below and write detailed		Please write detailed here							
31a	here. Will there be any land acquisition or requisition?	Pleas	e write	the purp	oose of a	acquisit	tion or	requisi	ition he	re
31b	Is the ownership status of the land known? If yes, please provide details here.									14
31c	Is there a possibility of voluntary land donation? If yes, please provide details here.									15
31d	Will there be any loss of residential, commercial or community structures?									16
31e	Is there any presence of squatters who may be affected due to interventions?									
31f	Will there be any loss of trees, crops, or any fixed assets?									17
31g	Would the resettlement site culturally sensitive?									
ESS-6:	Biodiversity Conservation and Sustain	able N	lanager	nent of	Living N	atural	Recou	rses		
32	Will the activities be located within or close to protected areas and areas of ecological significance including critical habitats, key biodiversity areas and internationally recognized conservation sites?									

¹⁴ Government/private or owned? by other entities

¹⁷ Numbers and types

¹⁵ If yes, who will donate?

¹⁶ Please provide numbers here, if the answer is yes

			oonse the stion	ES Impact						
SI					ъ	Negative Impact				
No	Screening criteria	Yes	No	No Impact	Positive Impact	Low	Moderate	Substantial	High	Remarks
33	Is there any possibility of degradation of land / eco-systems due to the project activities?									
34	Is there any possibility of tree cutting that may have impact on local ecology?									
35	Will the activities cause any degradation to the nearby aquatic environment?									
ESS-7:	Indigenous/Tribal Peoples									
36	Will the activities affect tribal peoples affected by the project interventions?									18
ESS-8:	Cultural Heritage									
37	Loss or impacts on Cultural/heritage properties									
ESS-10): Stakeholders Engagement and Inform	nation	Disclos	ure						
38	Has the screening team conducted any consultations with the different stakeholders during screening?									
39	Do the local people aware of the proposed project?									
40	Were there any information shared in print with the stakeholders during consultations?									

Conclusions

Sub-Project Category	🗆 Low 🗆 Moderate 🗆 Substantial 🗆 High
Key Reasons	
E&S Instruments Required	Detailed ESIA and ESMP
	Resettlement Plan
	Site-specific ESMP

¹⁸ If yes, please provide details here. Also communicate with Bank's E&S team.

Annex B: Details of Public Consultation Meeting and Focus Group Discussions

Burimari Land Port

SI	Key Issues Raised	Participant/S Type	Response
1	Brief on the project	AD, Burimari Land Port	The AD of Burimari Land Port welcomed and thanked all the participants for their presence in the public consultation meeting. Then he gave a brief on the project.
		Environmental and Social consultants	The consultants discussed to the participants what environmental and social standards will be maintained throughout the project like, preparing separate documents on Environmental and Social Management Framework (ESMF), Environmental and Social Impact Assessment (ESIA), Stakeholder Engagement Plan (SEP), Labor Management Procedure (LMP), Resettlement Policy Framework (RPF), Resettlement Action Plan (RAP), Sexual Exploitation & Abuse and Sexual Harassment (SEA/SH), Gender Action Plan (GAP), Environmental and Social Commitment Plan (ESCP)
		Company Commander, Border Guard Bangladesh (BGB)	The BGB company commander then said that his organization would try to provide all possible assistance in implementing the project.
2	How the price is determined in case of land acquisition?	AD, Burimari Land Port	Social consultants firstly said that, for the development or expansion of the existing land port, according to the World Bank's Environmental and Social Framework (ESF) the project Implementing Agency's primary target is to avoid any kind of private property/ land acquisition. If it is not avoidable then the project will go following the Resettlement Policy Framework and Resettlement Action Plan for land acquisition where policy from both the Government of Bangladesh and The World Bank will be followed. It was also discussed that, to determine the price of land or any kind of loss (e.g. structures, crops, tress, business etc.) there will be Property Valuation/Market Survey.
		Mr. Sayed, President, C&F Agents Union	He said that, if possible, there would be about 25 acres of vacant land on the east side of the present port. That space can be acquired and used for project work.
3	If someone runs a floating business on other's land or Government-owned land (Khas) and if that business is affected, how will that person be paid compensation?	Md. Anowar Hossain (In- Charge, Immigration Police, Burimari land port)	Answering the question raised by the Immigration Police consultants discussed in the meeting that any business, whether small, medium or large, permanent or temporary, would be compensated if affected by the project. The participant also wanted to know, if land acquisition takes place, compensation will be determined for the lands on the front side of the road and that are away from the main road. Consultants informed that by evaluating the market survey and government rate land price, all

Summary of Consultation Meeting with Officials (I)

SI	Key Issues Raised	Participant/S Type	Response
			affected person/s should get a fair price for their
4	If land acquisition takes place what will the community living very close to the land port do	From representatives that are living in the proposed land area adjacent to the existing land port (near zero point)	land parcel. Consultants assured them again that if land acquisition is unavoidable, then the project will follow the RAP and accordingly affected persons will be compensated and provided support for their resettlement.
5	Education system and children's security	Mst. Rahena Sultana, Head Teacher of primary school, and Community representatives	Stone is the most important of the various products imported through this land port. The stone crushing business around this port area is currently making a huge contribution to the economy of Burimari. But due to the business of stone crushing, stone powder, etc., the environment has become much polluted in the area around 5/8 km near Burimari port. All the citizens living here are moving in a dusty and sandy environment. As a result, people are suffering from shortness of breath, asthma, cold and cough. The headmistress drew the attention of the authorities to keep in mind reducing the environmental pollution by expanding and modernizing the port area. The participants agreed with what she said and they suggested Participants suggested that a particular area with boundary be set up in an uninhabited area for the stone related businesses and that the companies regularly set up sprinklers on their behalf and abide by those rules. Nearly one third of the participant said that the education system in this area is poor. In addition, it is plagued with various problems due to which number of school dropout is also high. More than 15 primary school is located in this area contrarily only 1 high school and 1 college which is 6 kilometers away from this area. The Head Teacher again said, 'A country is bigger than the individual'. Therefore, in the interest of development of the country, we have to take any kind of action positively. But the project will be implemented by giving priority to the 6 basic needs of the people - that is what they hope. Burimari is not as green as before. All the trees in the area are now covered in dust. If the Ministry of Environment initiates a tree planting program here, it is very good for the area. Excessive load-sheading has resulted in students not being able to study properly.
6	Labor related issues	Mst. Rahena Sultana, Head Teacher of primary school	All workers who come to the area to work on the project must ensure that they are provided with the Covid-19 vaccine. The use of gloves, helmets, boots, etc. should be ensured to avoid the risk of accidents and safety of those who will work as laborers.
		President, Landport labor union	About 3000 workers are involved in various activities of the port. They do not have restrooms,

SI	Key Issues Raised	Participant/S Type	Response
			toilets, overnight accommodation etc. in the port area.
		Mr. Sayed, President, C&F Agents Union	There is no accommodation for the drivers of freight vehicles arriving in the port area. Most of the incoming drivers spend the night in freight cars or trucks. Which is very risky for them to do their job properly. So accommodation needs to be arranged for them.
7	Communication facilities	All Participants	Getting students to school is challenging as they have to sit in traffic jams for a long time almost every day. In addition, Heavy mud in rainy days and extensive dust in normal times creates a tremendous suffering to the school-college going children. Furthermore, road accident happens very often there, driving of over loaded tracks in less width road is responsible for accidents. Accidents often happen because of narrow roads, broken roads. In addition, dust, severe traffic congestion has made communication in this area difficult. Communication will be much easier if a bypass road can be made from Burimari Land port zero point aligning with the rail way line. Undoubtedly it will be a tremendous support for local residence.
		Mr. Sayed, President, C&F Agents Union	The highway that started from Burimari Zero Point area and passed through Burimari Bazar towards Patgram is quite narrow considering the number of vehicles currently plying in the area. This road needs to be at least 6 lane. This will almost completely alleviate the severe traffic congestion in the area.
		Company Commander, Border Guard Bangladesh (BGB)	He said if the port is developed, the country will develop. First, the allocation of BGB's security needs to be expanded. The existing highways need to be widened. A separate walkway has to be built for people to walk. In this project, all the infrastructural development has to be done considering Burimari port, but infrastructural development has to be done keeping in view the common man.
8	Health system of this area	All Participants	Nearly all the participants said that the health system of this area is terrible. Community clinic, upazila health complex, even in Sadar hostipal don't have sufficient medical facility, and nowadays they don't even expect to get adequate service. Consequently, critical patients are taken to rangpur medical where they get proper treatment. At least 70 people in this area have died of silicosis due to excessive air pollution, and 100 more people are still infected.

SI	Key Issues Raised	Participant/S Type	Response
			A large number of residences of this area suffer from Asthma, silicosis, shortness of breath and other critical diseases due to open stone crushing miles.
9	Environmental awareness of stone crushing company	All Participants	Majority of the participants blame 'Stone traders' for environmental pollution as crushing rocks in the open air, the dust of the rock spreads in the air and pollutes the air. After being washed by rain water, this dust goes into rivers or reservoirs and causes water pollution. As there is a possibility of air pollution by the project, the authority should take necessary steps to reduce the environmental pollution. Wastes of this project should be kept or managed away from localities. If the stone crushing traders water regularly, the dust will be reduced in this area. Regular monitoring by law enforcement agencies will reduce such irregularities.
		Mr. Sayed, President, C&F Agents Union	At present, the volume of Burimari land port- centric business has increased many times over. The area of Burimari land port is presently approximately 11 acres. Even if the size of the port is increased 10 times more than it is now, it will not be enough to run port based businesses. Neither the traders nor the appropriate authorities are responsible for reducing the environmental pollution by the stone business. The stone workers are risking their lives to earn a living. The stone business is one of the major contributors to the region's economy. According to the government policy, all the stone crushing businesses are supposed to operate within 3 km of the port area, but at present the stone business establishments are spread over an area of about 8 km. Therefore, administrative monitoring is very important for sustaining the business and keeping the environment safe.
10	Development of Land Port Immigration related issues and other facilities	Md. Anowar Hossain (In- Charge, Immigration Police, Burimari land port)	The current situation of rest, toilets, food intake for our immigrant passengers is very inadequate compared to other countries in the international arena. Since they have to face immigration first by crossing the border from a neighboring country, their first impression of our country will be positive once immigration meets international standards. So, we want a tidy, tidy, clean immigration.
11	What should be kept in mind for this project?	All Participants	There are no residence facilities for drivers and staff from India or other countries, and even there are no toilet or bathing facilities. These issues must be kept in mind planning this project. A mosque should be built within port boundary so that workers can pray in time properly. To reduce road accident a foot over bridge needs to be installed in the land port area.

SI	Key Issues Raised	Participant/S Type	Response
			The labors are often victims of accidents. Contrarily, there is no insurance facilities for them. There should be an insurance facility so that they can get support from.



Figure: Consultation Meeting, Burimari Land Port, Burimari, Patgram, Lalmonirhat

Summary of FGD with Burimari Local Importers/ C&F Agents (II)

The FGD with Local Importers/ C&F Agents was conducted on 13th December 2021.

Date	Location	Participants
13/12/21	Conference hall, Burimari Land Port Office, Burimari, Patgram, Lalmonirhat	10 (men)

Summary of Queries, Concerns and Suggestions Raised by Local Importers/ C&F Agents during FGD	Responses
Sessions (II)	
1) Development activities of Burimari Land Port are	Respondents said they did not know anything about
going to start in your area under Bangladesh	land port development activities. At present, the
Land Port Authority. What do you know about	perimeter of the land port is not sufficient for trade,
this project? If you know, tell us the details of	they said. If the modernization of the port is done and
what you know about the project. (Tell us in	perimeter of the land port is increased, it will bring
detail about the project's start time, about the	positive change for the people of the port area. The size
land acquisition, how you know about the	of the port yard needs to be increased. According to
project.)	them, they conduct business properly by paying
	revenue / port charges etc. to the port authorities, but
	they are not getting the kind of trade-friendly benefits
	they are supposed to get from the port. Therefore, they
	think that the port development activities will bring
	opportunities for improvement in their area.
2) What are the advantages and disadvantages of	They believe that the development of land ports will
the project in the area? Who do you think could	increase the dynamism of trade. They said that the yard
be directly affected by the project and who could	(car park field in the local language) should be
be indirectly affected? Whose interest do you	increased in the port during the discussion. At present
think is involved in land port development?	the number of cargo vehicles entering the port is
What are your comments / suggestions for	approximately 400/500 daily. Increasing the size of the
problem solving?	yard will almost double the number of cargo vehicles
	entering. They expressed the view that a better
	banking system needs to be formulated in the port
	area. As no banking system is available inside the port,
	they need to move away from the port to complete
	their banking activities. As a result, their time is wasted.
	Moreover, in order to develop the port, the roads
	adjacent to the port will also have to be developed, as
	a result of which the port-centric traffic congestion will
	be eliminated, more cargo vehicles can enter, which
	will also increase the revenue of the government.
	The current weight scale of the port is flawed. If the
	port is developed, a weight scale that provides accurate
	measurements will be established, which will reduce
	the amount of losses to traders.
	When the respondents were asked about the
	inconvenience caused by the project, they said that if the port is to be expanded as part of its development
	activities, land will be required. In that case if the land
	is acquired in a place where there is privately owned
	land then the land owners will face loss. But if the
	government compensates them for the land at a
	reasonable price, they think the acquisition will not
	cause much trouble.
	Besides, the environment of the huge area adjacent to
	the port is unsuitable for human health. Many people
	suffer from respiratory problems due to dust and sand.
	suner nom respiratory problems due to dust and sand.

	Summary of Queries, Concerns and Suggestions aised by Local Importers/ C&F Agents during FGD Sessions (II)	Responses
		Once the project starts, the level of environmental pollution will increase.
3)	Please discuss in detail what issues should be given priority in land port development project planning and why. (E.g., port infrastructure, what can be linked to modernization, what needs to be considered for residents and business groups living in the port and related areas, etc.)	They mentioned that some issues should be given priority in the formulation of the development plan. Such as: 1) Port area size should be increased 3 times more than at present 2) The highway adjacent to the port has to be upgraded to 4 or 6 lane roads, starting from Zero Point to at least 10 km. 3) In order to reduce the amount of dust, regular water sprinkling should be done by water truck 4) Parking area should be increased 5) A bypass road should be constructed along the railway line 6) Planned sewerage system should be maintained 7) Stone-breaking businesses scattered over a wide area should be given the opportunity to conduct business by enclosing the boundaries in a certain place. 8) The bank is located about 3 km. away from the port. Therefore, it is important to set up bank branches inside the port to prevent wastage of time for traders. 9) It is necessary to set up a mosque inside the port. 10) Modern fire service system is required. 11) It is necessary to increase the skilled manpower in different institutions or departments of the port.
4)	What will be the impact on the women in your area due to the difficulties that may/will occur as a result of the project? Please provide us with a detailed idea of how safe the environment in your area is for the movement of women and children.	They believe that the project will not have a specific impact on women and children, but on all the people living in and around the project area. They said the Burimari area is safe enough for everyone, men and women alike.
5)	If there have been any incidents of violence /	There have never been any incidents of violence or
	torture against women in the area before, please tell us about it. Please tell us in detail if there have been any conflicts / conflicts with women workers / women workers groups who have come to work under any project or participated in any work before.	torture against women in the area. Women workers are working in the agricultural sector and in stone breaking businesses without any hindrance.
6)	In the interest of the project there is a large section of workers who will come to your area from different districts and stay here for the sake of work. What could be the problem due to workers coming from elsewhere in the project? What are your comments / suggestions for solving this problem? What percentage of local people in your area do you think could participate in the project as workers? Provide an idea of the state of child labor in the area. Do you think that women as workers can / will participate in various activities of the project? What is your advice in this regard? Please let us know if there are any subsequent workers' grievances, abuse or any kind of untoward	They said workers coming to work on the project will not have any problem working or staying in the area. But local people should also be employed as laborers according to their qualifications in the project. Local people will be interested in working if there is an opportunity to be involved in any kind of project work. Women will also be able to work as workers in different stages of the project. Women workers are working in stone breaking business establishments. There is no fear among the workers. However, in case of any unwanted incident, a committee consisting of local administration, elected representatives, local businessmen may be formed to resolve the grievances. They said there are separate organizations for C&F employees in their area. This organization is trying to

S	ummary of Queries, Concerns and Suggestions	
	ised by Local Importers/ C&F Agents during FGD Sessions (II)	Responses
i	incident. (SEA/SH, child labor, forced labor, inequality in wages or other employment opportunities for female workers, etc.)	solve any problem of the employees at any time. Apart from this, such committees can be formed with importers, C&F Staff Association etc.
	What kind of problems do you think might arise if land is acquired in the interest of the project? Explain the details of the compensation process when an acquisition is made. If you have any previous acquisition experience in your area, discuss it with us. If the acquisition is done, discuss what you think would be better to compensate for the loss.	They said that if land was acquired in the interest of the project in the port area, there would be no special problem if the land owners were given proper compensation. Privately owned land was acquired before the port was established on the present Burimari land port site. Many of those who lost land in the acquired area later bought land near the Zero Point area on the north side adjacent to the port and settled there. All those whose land has been acquired were compensated for the land as far as they know. However, it is best to use demesne land without acquiring privately owned land.
	To whom/ where will you go to resolve any kind of complaint/problem arising out of the project? Do you know if there is any effective committee/arrangement in resolving the complaint? If so, tell us about the working style of that committee. (Whether there should be a committee, with whom this committee should be consisted of, what kind of work should be done, etc.)	A committee consisting of concerned authorities and local people's representatives may be formed to report any grievances or problems related to the project.
	Do you think any special aspect should be taken into consideration while using different resources (such as fuel, gas, water, sand, stone, road construction raw material etc.) used in the project? Can the use of the mentioned resources cause environmental pollution? If so, what are the measures that can be taken to prevent pollution?	Respondents have previously suggested that the project could increase environmental pollution. They suggest that the materials or construction materials used in the project should be kept in a designated place and covered with tarpaulin material when the work is stopped to prevent the spread of such materials on the roads.
	Will the project have any impact on roads, environment and canals / rivers? If so, what kind of impact? What are your comments / suggestions for problem solving?	Due to the project, the highway used at present may be further damaged or the movement of people may be disrupted. However, they think that it is a temporary effect. They do not think that any kind of canal or river is likely to be damaged
	Give an idea about the existing educational institutions in your area. (Number of primary, secondary, higher secondary educational institutions / your satisfaction with the quality of education provided in the educational institutions / infrastructural condition of the educational institutions etc.). Do you think any school / college / madrasa / cultural heritage / historical place in your area will be affected by the impact of this project? If this happens, what is your advice to avoid or compensate for the loss?	Excessive dust, noise, busy roads, etc. make children reluctant to go to school. Stone-crushing machines are supposed to be installed at least 300 yards away from the school, but the stone-crushing businesses are scattering them in an unplanned manner. Even if no educational institution is likely to be directly affected due to the project, it may worsen the existing situation.
-	Do you think that the local area's religious institutions, historical and traditional	They said no religious institutions, historical structures are likely to be damaged due to the project.

Summary of Queries, Concerns and Suggestions Raised by Local Importers/ C&F Agents during FGD	Responses
Sessions (II) establishments will be damaged due to the project? What are your comments / suggestions for problem solving?	
 13) Describe in detail the state of healthcare in your area. (What are the names of the health care providers in the area, whether they have adequate manpower, adequate medicine or medical equipment, what level of organization do you usually visit to receive healthcare etc.) 14) State which media might be most effective in 	In this regard, they said, Patgram Upazila Health Complex is located about 15 km away from Burimari. Besides, there is no other medical service provider nearby in their area. People usually go to the local pharmacy or village doctors for any ailment early. There is no first aid facility inside the port. Miking, giving notices to local newspapers to get
conveying any information about the project. (Miking, leaflets, magazines, etc.)	information about the project can be fruitful.
15) What percentage of houses in this area have an electricity connection? Describe the current state of load shedding.	All the houses in this area have electricity connection. However, due to the high level of load shedding, people are not able to enjoy that benefit despite having an electricity connection.
16) Name some of the NGOs operating in your area. Tell us what programs these NGOs run. Please discuss about the local people's level of involvement and the reason for such involvement with the NGOs. What kind of organization is working / has done in the past to raise awareness about environmental pollution?	NGOs like BRAC, Grameen Bank, TMSS, RDRS etc. are conducting their loan, education related activities in the area.



Figure: FGD with Importer and C&F agent representatives

Summary of FGD with Burimari Community Male (III)

Date	Location	Participants
10/12/21	North side of the Land Port boundary wall, Burimari, Patgram, Lalmonirhat	13 (men)

Summary of FGD Sessions with community males (III)	Responses
1. Development activities of Burimari Land Port are going to start in your area under Bangladesh Land Port Authority. What do you know about this project? If you know, tell us the details of what you know about the project. (For example, details about when the project will start, about land acquisition, how you know about all these things etc.)	Participants present in the meeting said, they did not know of any projects related to the development activities of Burimari land port. One said he had heard from a person working at the port that the port would be expanded, separate parking would be provided, there would be a fire service, and a weight bridge (weight scale) would be built, but he did not know when that work would begin. He doesn't know anything. He added that he had heard that no land would be acquired on the port's north side.
2. What are the advantages and disadvantages of the project in the area? Who do you think could be directly affected by the project and who could be indirectly affected? Whose interest do you think is involved in land port development? If any problem arises, what are your comments / suggestions for solving the problem?	One of the respondents thinks that the project's impact will be economic development of the area, which means that the socio-economic condition of the people of the area will also be better. He said, "Coming of people from other areas to work in the project will actually increase the sales of food hotels, grocery stores, etc. in our area which will be good for us." However, he said that expanding the port could be started on the land lying fallow next to the existing port. By using the amount of space available there, the port can be increased 3/4 times more than the current one. Talking about the inconvenience, the respondent said that due to lack of proper management/ monitoring, the authorities are not able to manage the activities of the port properly. If the port is enlarged, it will be more difficult to manage its activities properly. The environment of their area is already much polluted due to the stone crushing businesses that import the stone through the port. He added that 90% of the people in the area have
 3. What will be the impact on the women in your area due to the difficulties that may / may not occur as a result of the project? Please provide us with a detailed idea of how safe the environment in your area is for women and children. 4. If there have been any incidents of violence / 	dry cough. Respondents said the project would not significantly impact women and children in the area. The Burimari area is completely safe for women and children to move around. However, they believe that once construction begins, environmental pollution in the area may increase, which could increase health risks for people of all walks of life, not just women and children. All the respondents present said that no incident of
abuse against women in the area before, please tell us about it. Please tell us in detail if there have been any conflicts / conflicts with women workers / women workers groups who have come to work under any project or participated in any work before.	violence against women has taken place in the area before. No untoward incident has ever taken place with a female worker.

Summary of FGD Sessions with community males (III)	Responses
5. In the interest of the project a large number of workers that will come to your area from different districts and stay here in the interest of work. What could be the problem due to workers coming from elsewhere for the purpose of working in the project? What are your comments / suggestions for solving if there is any problem regarding that? What percentage of local people in your area do you think could participate in the project as workers? Provide an idea of the state of child labor in the area. Do you think that women as workers can / will participate in various activities of the project? What is your advice in this regard? Please let us know if there has been any previous worker dissatisfaction, abuse or any kind of untoward incident. (e.g., SEA/SH, Child Labor, Forced Labor, Inconsistencies in Wages or other work opportunities for women workers, etc.)	They said a large portion of the workers intended to work on the project would come from other areas, but there would be no particular difficulty for their area. However, if the supply of all the workers is brought from elsewhere, many people in the area will be deprived of working as laborers. This may cause dissatisfaction among the locals. All those present at the discussion said that there are skilled workers in their area who are skilled in many kinds of work like cutting soil, working on stone breaking machine, working on stone to powder making machine, etc. Earlier, two workers had fallen to their deaths while working at the port, they said, adding that there were no major workers' accidents or grievances in the port area.
6. Do women in your area face any obstacles in getting education, engaging in income generating activities, etc.? What is women's participation rate / opportunity in local government and other government organizations? What kind of income-generating work do widows / divorced women usually engage in to support their families? Do they have the opportunity to earn enough?	Attendees said that 70% of the girls in the Burimari area are involved in education, but in the case of boys, the rate is lower, at 30%. The reason for this, they said, is that most of the families, driven by scarcity, take their children away from education and engage them in various income-generating activities. However, they said that they are very careful about their children's education because the girls will not be able to work outside the home and earn a living, so the girls are more involved in education. They know that there are 2 government primary schools in almost every ward in the area and 1 high school in the union. There is a college in Patgram. Besides, there are 7/8 more private educational institutions at pre-primary and primary level. Widows or divorced women in the area usually work as laborers and make a living by sewing.
 7. Do men and women enjoy the wealth they deserve in the distribution of wealth and land in your area? What is the ratio of female land owner to male land owner in this area? 8. Is there a practice of child marriage in the area? If so, what is the percentage of child marriage? What are the causes of child marriage? Is there a dowry system in marriage? Please give us a detailed idea about all these. 9. What kind of problems do you think might arise if the land is acquired in the interest of the project? Explain the details of the compensation process when an acquisition is made. Does the 	In most families, women do not get the resources they deserve. In some families, it may be seen that a woman is being paid by her brother the same amount of property as she deserves. Respondents said that 10% of child marriages are prevalent in their area at present. And this practice is more common in extremely poor families. However, the practice of exchanging dowry in marriage is seen in 100% of the families in the area. Dowry is a social custom in the area, they said. In this regard, the participants said that today's land port has been built in the place where almost every one of the communities on the north side of the port used to live. The government has already acquired

Summary of FGD Sessions with community males (III)	Responses
 Summary of FGD Sessions with community males (III) 12. Do you think any special aspect should be taken into consideration while using different resources/ materials used in the project (such as fuel, gas, water, sand, stone, road construction raw material etc.)? Do you think that using the abovementioned resources/ materials can cause environmental pollution? If so, what are the steps that can be taken to prevent environmental pollution? 13. Will the project have any impact on roads, environment and canals / rivers? What kind of impact can it have? What are your comments / suggestions for problem solving? 	Respondents said that while using the construction materials used in the project, care should be taken not to pollute the environment. Because the environment of this area is already in a very bad condition. They further suggested that when the construction work for the development of port infrastructure starts, if the concerned people make arrangements for regular sprinkling of water on the roads, then the rate of dust and sand spreading in the air can be controlled to a great extent. Participants all felt that the project would impact roads and the environment. They said that the current size of the highway adjacent to the port is not enough for the movement of vehicles and people in the port. It is necessary to increase the size of this highway in view of the number of vehicles currently used in the import-export activities of the port. Due to the severe traffic congestion for the cargo trucks, the cargo vehicles arriving at the port have to spend an unusual amount of time unloading the goods and returning. Ordinary passenger autos, vans, motorcycles, etc., often do not have space for movement. They feared that the traffic congestion could increase further when work on the project begins. They said the severe traffic congestion caused by
	the lack of adequate space could make the environment in the area even direr. Some people think that the Dharala River beside the port may be further damaged due to the project. According to them, the sewerage system of the port is inadequate, due to lack of proper sewerage system inside the port, muddy water enters the main road adjacent to the port and the roads are almost always dirty. They think that this situation
14. Do you think any school / college / madrasa / cultural heritage / historical place in your area will be affected by the impact of this project? What is your advice on how to avoid or compensate if something like this happens?	may become more evident when the project starts. They believe that the project will not harm any educational institution or any cultural or traditional place in the area.
15. Do you think that the project will damage the religious institutions and historical sites in the area adjacent to the project? What are your comments / suggestions for solving such problems?	They think no religious institution or any traditional installation in the area will affect the project.
16. Explain in detail the state of healthcare system in your area. (e.g., the type of health care providers in the area, whether they have adequate manpower, adequate medicine or medical equipment, what type of organization you usually visit, etc.?)	Discussions on healthcare in the area revealed that the number of quality healthcare providers is almost non-existent. People of the area have to rely on Lalmonirhat Sadar or Rangpur Sadar to get good medical care. They said that Lalmonirhat district proper is about 100 km from Burimari. It is difficult and time consuming for people to go to Lalmonirhat for medical treatment due to its remoteness and unavailability of transportation. Most people

Summary of FGD Sessions with community males (III)	Responses
	depend on trains to travel from Burimari to Lalmonirhat. However, the departure schedule of the train is indefinite and the time required for the journey is not less. If you want to go to Lalmonirhat by road, first you have to go to Patgram, then you have to go to Lalmonirhat by bus from there, it takes more cost and time. Respondents said they receive medical services mainly from local pharmacies. However, if the illness is more, they travel to Lalmonirhat or Rangpur as needed.
 17. Give an idea about the existing educational institutions in your area. (E.g., number of primary, secondary, higher secondary education institutions, your satisfaction with the quality of education offered in educational institutions / infrastructural condition of educational institutions, scholarship system, etc.). 18. Which media can be most effective in getting any information about the project to the masses? (e.g., miking, leaflets, magazines, etc.) 	Respondents said that although the number of primary schools in their area is adequate, the number of secondary and higher secondary level educational institutions is insufficient. While the standard of education at the primary level is quite satisfactory, the standard of education at the secondary level is not so satisfactory. The participants said that it would be more effective to conduct area-wide miking, notice and door-to-door meetings to reach the public with any information about the project. They also said that it is also help to inform the people in their respective areas about the project through local public
19. How is the communication system in your area? Is there a road that breaks or disrupts travel? Is there enough road? If not, where is the new road needed? What type of vehicle is used as means of communication in your area?	representatives/ local government leaders. Participants said that the condition of roads in the area is not good. The road from Burimari port to Patgram through Burimari market is almost broken. Attempts to repair the road have not been made as long as heavy freight vehicles are exceeded. The stone breaking business is spread in a scattered or unplanned way upto about 5/6 km from the port area. Until then. In the month of November 2021, three heavy trucks carrying stones overturned. Such accidents often happen. Respondents said that a bypass road is needed along the highway from Burimari port, taking people directly to Patgram road. They think that if this bypass road is built along the railway line, it will be good for the people. Engine driven vans, rickshaws, autorickshaws, motorcycles, bicycles, Mahindra (large size autos), buses and trains are used as vehicles in the area. There is no direct train from Burimari to Dhaka. From Burimari you have to reach Lalmonirhat first and then catch another train for Dhaka. They said that the importance and busyness of Burimari land port is increasing day by day, so launching a direct train from Burimari to Dhaka to improve the communication system of Burimari would be very beneficial for further improving the socio-economic condition of the area.
20. Since there is a lot of freight trucks / vehicles plying in the port area, do you have any problem with this? How is the safety of travel? For example, whether there is any theft at night? If yes, in which	The participants unanimously stated that there is no security risk in the area. They said that anyone can move around safely with a few lakhs of cash in hand. There is no risk of theft or robbery.

Summary of FGD Sessions with community males (III)	Responses
point or area such incidents happens mostly? What is	
your advice to solve such problems?	
21. What is the type of land in the project area	Double crop lands are commonly seen in the project
(mouza area of the project) (one crop / two crop)?	area. The main crops grown here are Amon, Maize
What crops are usually produced on the land? What	and Tobacco. At present large portion of land in
kind of crop is produced in which season / month? If a	Burimari area is leased to stone traders where they are conducting stone crushing business.
land does not produce any crop all year round, what is	are conducting stone crushing business.
the use? When is the land vacant? Are fallow / vacant	
lands used for work?	
22. What kind of trees do you usually have in your	Mango, Jackfruit, Litchi, Coconut, Betel nut,
area? How is the tree's price determined / at what	Mahogany, Guava, Kadam, Blackberry etc. trees are
price is it bought and sold?	more common in the area. The value of a tree is
	usually determined based on its size.
23. What type of ownership of the trees can be	Respondents said that the trees along the roadside
seen on the side of the road? How are these trees	include government trees as well as privately owned
sold? Who gets the money if sold?	trees. The tree owner bears the selling price of privately owned trees.
24. If there are ponds / lakes in this area, for what	They said that ponds / lakes are less visible in
purpose are they used? Is fish farmed in the ponds	Burimari area. It goes without saying that there are
throughout the year? What fish is farmed? What is the	almost no ponds where fish are farmed.
price of fish?	
25. What is the percentage of mobile usage of	According to the discussion, 30% women and 80%
women and men in this area?	men in the area use mobile phones.
26. What percentage of households in this area	Hundred percent of the houses in this area have
have electricity connection? Describe the current load	electricity connection. But loadshedding is plentiful.
shedding situation in the area.	There is an average of 8 to 14 hours of electricity in 24 hours
27. What percentage of people in this area use	About 60% of the people in the area use the
internet? Who uses the Internet more and what is the	Internet. Internet usage is more prevalent among
purpose of using internet?	relatively young people. They use the internet for
	Studying, Facebooking, YouTube, playing games,
	communicating with expatriates. There are about 2-
28. Name some of the NGOs operating in your	3% expatriates in this area. NGOs like BRAC, Grameen Bank, Asha, Popi, TMSS,
area. Tell us what programs these NGOs run. Discuss	Padakshep, RDRS etc. are conducting their activities
in detail how much the area's people are involved	in the area. A large part of the activities of NGOs are
with the NGO and for what reason. What kind of	related to microcredit. About 90% of the people in
organization is working / has worked in the past to	the area are involved in loan or savings activities of
raise awareness about environmental pollution?	NGO organization.

Accelerating Transport and Trade Connectivity in Eastern South Asia (ACCESS) – Bangladesh Phase 1



Figure: FGD with community male

Summary of FGD with Burimari Community elite persons (IV)

Date	Location	Participants
11/12/21	Roqun's House (Rowshon Villa), Tatipara, Burimari, Patgram, Lalmonirhat	10 (men)

Summary of FGD Sessions with community elite persons(iv)	Responses
1. A development initiative of Burimari Land Port are going to start in your area under Bangladesh Land Port Authority. Do you know about this project? If you know about the project, tell us in details. (Tell us about the project's starting time and land acquisition, how did you know?)	Almost all the respondents answered that they had been hearing this issue in public for a few days. However, they said that they had no specific idea regarding this issue. Some added that, they didn't hear anything from adjacent authority. Notwithstanding, all the respondents wanted a proper development therein. When they were asked about starting time and acquisition process, they responded that they had no idea when the project would start. But majority of them had expressed perturbation over land acquisition. According to them, the land owners had to face a huge financial loss in acquiring the land of the present port.
2. What are the advantages and disadvantages of this project you think? Who do you think could be directly affected by the project and who could be indirectly affected? Whose interest do you think is involved in land port development? What are your suggestions for problem solving in this project?	After giving a brief idea about the project and then asked them about its advantages and disadvantages, nearly all the respondents said that it would be an economic development for the people of that area. In this regard, Mr. Roknuzzaman Rokon, a stone trader, said, "if the port infrastructure develops, our stone imports will definitely increase, which will create more jobs opportunity in my organization that will be good for all. Based on his words, Mr. Abdus Salam said, "The Indian driver-helpers who carry these stones have to stay and eat here until unload the goods. As a result, Restaurants, hotels, tea stalls owner will definitely be benefited." On the question of loss, they have expressed concern about getting a fair price against land acquisition. Majority said that if this port is developed, it will be beneficial for all. Regarding the possible problems, the Imam of Zero Point Mosque, Mr. Saeed Ahmed said, "Road accidents are very often here, each and every day we heard about road accident. If the authority won't take proper road management plans, there is a good chance to increase road accidents here." Soon after, Mr. Ramzan Ali, a primary school teacher, said, "There may be obstacles

S	ummary of FGD Sessions with community elite persons(iv)	Responses
		in such work, but it will be easy in an orderly fashion if there is a proper plan."
3.	What will be the impact on the women in your area due to the difficulties that may / may not occur as a result of the project? Please provide us with a detailed idea of how safe the environment in your area for women and children?	Majority said, they did not think the project would have a special impact on women and children. However, Hafeez Noor Mohammad said that children will have a challenge going to school or college. Agreeing with his statement, Mr. Rokon said that in the case of random movement of trucks, cars etc. one has to sit in traffic jams for a long time and takes breaths with dust in road which will create various diseases. All the participants on the question of safety and security responded that this area was very safe for movement. Shahjahan Mia said, "There is no such thing like theft or snatching in this area. He can't even remember that such a thing happened. Even walking on the street carrying with 50 lakh, 1 crore taka will not be a problem here". Altaf Hossain, ward president of rolling party and businessman, said that there were no incidents such theft, looting or harassment of women in their area. He said that their reputation for security and safety was appreciated by all who step in to this port.
4.	If there have been any incidents of violence / abuse against women in the area before, please tell us about it. Please tell us in detail if there have been any conflicts between women workers and women workers groups who have come to work under any project or participated in any work before in your area.	In reply, they said that they have not heard of any incidents of violence against women in that area. In this regard, Mr. Altaf Hossain said that people always come to him with various issues being a political leader. He added that he had to keep his eyes to everyone in that area. His ears could not be avoided if there was any incident of violence against women happened. None of them can remember whether women workers have worked before in Land port project, and even if someone worked, they didn't think there's a such problem.
5.	In this project, there are many workers who will come to your area from different districts and stay here. What could be the problem due to workers coming from elsewhere in the project? What are your statements / suggestions for solving this problem? What percentage of local people in your area do you think could participate in the project as workers? Provide an idea of the state of child labor in the area. Do you think that women workers can / will participate in various activities of the project? What is your advice in this regard? In case of any kind of worker dissatisfaction, torture or any kind of untoward incident, please let us know. (SEA/SH, child labor, forced labor, inconsistencies in wages or other job opportunities for female workers, etc.)	When they were asked about the problems of the workers from outside, Mr. Shahjahan Mia said that there was no problem if project authority would fair wages. Before finishing his speech, Mr. Saeed Ahmed said that the workers' accommodation should be fair. He added that lack of adequate toilets and bathrooms was a major problem. He further added that if those were adequate and fair wages were paid, they would have no problem. All the participants agreed to this statement. Regarding the recruitment of workers in the project, some of them said in a depressing voice that no workers were taken from the area for the construction of the present land port. So in the new project, everyone in this area should be given a job. "Especially those who will lose their land or business so that they can be involved in this project. Child labor is not very common but it cannot be said that there is no such thing at all. Those whose financial condition is miserable, they have to work to feed their family," said Mr. Sajjad. Almost all the respondents confessed that there is inequality exists between men and women but some of them pointed out the rationale of this

Summary of FGD Sessions with community elite persons(iv)	Responses
	inequality. According to them, men are physically more capable than women in manual labor that is why wage inequality exists
6. Do women in your area face any obstacles in getting education, engaging in income generating activities, etc.? What is women's participation rate / opportunity in local government and other government organizations? What kind of income-generating work do widows / divorced women usually engage in to support their families? Do they have the opportunity to earn enough?	Some of them said that women were more educated than men in that area in response to this question. Abdus Salam said that his daughter-in-law was an B.A. On the other hand, his son could not cross the school boundary. He added that there were many examples in regards. Another said that women had less opportunity to earn because there was more physical work in that area as a result women's participation was less in physical lobor. "Some women have been doing well by sewing clothes and some others are conducting hotel business for many years," Shahjahan Mia Said.
7. Do men and women get the wealth they deserve in the distribution of wealth and land in your area? What is the ratio of female land owners to male land owners in this area?	Most of the respondents on the issue of land distribution said that the distribution of land in their area was done in accordance to Islamic and state law. No one could say much about actual ratio of land ownership between man and women. However, one of the attendees said that if a man was 80, that a woman would be 20.
8. Is there any practice of child marriage in the area? If so, what is the percentage? What are the causes of child marriage? Is there any dowry system in marriage? Please give us a detailed idea about all these.	In response to this question, Mr. Enamul said, "though recently child marriage is less, it was more a few years ago. However, if you still search, you will find the news of child marriage." When they were asked about the reasons for this child marriage, Mr. Ramzan Ali said, "there may be various reasons, but the family's financial condition is considered the main reason for child marriage. Almost everyone agreed with him on this point. In the question of dowry system, majority of them said that dowry was very often in that area.
9. What kind of problems do you think might arise if the project acquired the land? Explain in details of the compensation process when an acquisition is made. Does the acquisition create any inconvenient situation especially for women?	They think that the biggest problem in acquiring land for the project is not getting a fair price. Some said that due to irregularities in the distribution of land price, market price and difference in mouza price, land owners are likely to suffer huge financial losses. When they were asked about past experience regarding land acquisition for present land port, they said, the owners of the lands acquired during the construction of the present port had to pay bribes to various offices to get compensation. They added that they had to travel daily to get the money they deserved. Many of them complained that they were paid far less than the market value. When they were asked how the acquisition could be compensated, Abdus Salam said, those whose land or infrastructure would be damaged would have to be properly compensated and their losses could be compensated if the project could provide them with employment. With his words, Altaf Hossain said, "homestead land is scarce."
10. Are there any tribes / ethnic groups in the project area? If so, what kind of problems might those tribes have because of the	In response to this question, they said that there was no ethnic group living in their area.

Summary of FGD Sessions with community elite	Responses
persons(iv) project? Tell us your opinions / suggestions to solve that problem.	
11. To whom / where will you go to resolve any problems arising out of the project? Do you know if there is any effective committee / arrangement in resolving the complaint? If so, tell us about the working style of that committee. (Whether there should be a committee. Who should this committee be with, what kind of work should be done, etc.)	when they were asked who they would go to if there was any problem related to the project, Mr. Sajjad replied, "We have to talk openly to the leaders concerned about the problem. This will solve most of the problems. If the situation will be more complicated, the resolving committee will find a solution by contacting the port authorities. However, there is no separate conflict resolving committee." All of the participants agreed that if there is such committee, the workers' rights will be protected and the working environment for all concerned will appeasement. When they were asked who would be included in the committee, Altaf Hossain said he believed it would be better to form a committee comprising labor leaders, public representatives, government officials, low enforces agencies, BGB, political leaders and dignitaries from all walks of life. All the participants agreed to this statement.
12. Do you think any special aspect should be taken into consideration while using different resources used in the project (such as fuel, gas, water, sand, stone, road construction raw material etc.)? Can the use of the mentioned issues cause environmental pollution? If so, what are the actions that can be taken to reduce such pollution?	In response to this question, Altaf Hossain said that if the resources were not used properly in this project, environmental pollution and tremendous suffering of the people of the area will increase a lot. He added that if these materials will leave under open sky or bare land, there is a possibility of obstruction of pedestrians, which will be a suffering in regards to public movement. On whether there will be environmental pollution, Hafeez Noor Mohammad said that if cement, sand, rods, etc., cannot be covered, that will pollute the environment. He added that the environment that area had been polluted due to lack of proper management of stone traders at present. He further said that proper waste management was required in that project and authority should build a separate plant for waste
13. Will the project have any impact on roads, environment and canals/rivers? If so, what kind of impact? What are your comments / suggestions in this regard?	management. Everyone agreed to his statement. In response to this question, Mr. Rokon said that that was normal for a new project to affect the environment during construction negatively. He added, however, proper management must be taken to minimize it. He further added that other construction materials, including cement and sand, would be washed away by rainwater in rivers or reservoirs, harming the environment and animals. Therefore, to prevent such problems, an adequate shed should be built to store construction materials so that they do not harm the environment under any circumstances.
14. Do you think any school / college / madrasa / cultural heritage / historical place in your area will be affected by this project? If this happens	They said, "the project will not directly damage any school-college-madrasa or traditional cultural- historical site, but they may cause some indirect damage.

Summary of FGD Sessions with community elite	
persons(iv)	Responses
then what is your advice to avoid or	
compensate for the loss?	
15. Do you think that any religious institutions, historical and traditional structures will be damaged due to the project? What are your statements/suggestions for solving this problem?	They said, there were no mosques, madrasas or other important structures in the project area.
16. Describe the state of healthcare in your area. (What are the names of the health care providers in the area, whether they have adequate man power, adequate medicine or medical equipment. How often do you visit there?)	When they were asked about the state of healthcare, Ramzan Ali, school teacher, "people in the area are deprived of proper healthcare. The nearest ham quack is 2 km away. So, when anyone get sick, he must get into a lot of trouble. Saidur Rahman said, "No specialized doctor provide service in this area." "If there is a minor problem, we take medicine from the dispensary. If the situation seems a bit complicated, we plan to move Rangpur Medical College for better services." According to all the respondents, the quality of services in the Upazila Health Complex is very low. Even the Lalmonirhat Sadar Hospital does not provide good treatment. "If there is a hospital, that will be a blessing for us," they said.
17. Give an idea about the existing educational institutions in your area. (Number of primary, secondary, higher secondary education institutions, do you satisfy with the quality of education offered in educational institutions / infrastructural condition of educational institutions, scholarship system etc.).	When they were a asked about the number of educational institutions, Almost all the respondents said, they could not say exact numbers. However, Hafeez Noor Mohammad said, "the primary school in Burimari Union is approximately 15 and only 1 secondary school exist in this area. There is only one college which is 6 km away. There is 7/8 Noorani Madrasha and one government Alim Madrasa in this union."
18. Which media can be most effective in conveying any information about the project? (Miking, leaflets, magazines, etc.)	They think miking is a good way to share any information. Altaf Hossain said, "Neither magazines nor leaflets can be understood and read by ordinary workers. So, we believe that miking or in person
19. How is the communication system in your area? Is there any road that breaks or disrupts travel? Is there enough road? If not, what is your idea about new road in this area? What type of vehicle is used as a means of communication in your area?	publicity is an effective medium." When they were asked about the communication system, everyone present highlighted that the condition of the roads in this area is the fragile. "Especially the condition of the road on the south side of the land port is very bad. Excess mud in rainy season and excessive dust in winter is significant problem in this area," Said Mr. Rokon. Enamul Haque said, "no repairing action has been done on this road for at least 15 years. Local government representatives of the area had promised more than once, but it has not been implemented even today. About one-third of the respondents thought that the only way to get through the road is to repair it. Others believe that the construction of a bypass road from Burimari railway station to the land port, would greatly benefit the people of the area. They added this road would be constructed; local people of this area would be relieved from the present situation.

Su	mmary of FGD Sessions with community elite persons(iv)	Responses
20.	Since the port area has a lot of cargo trucks / vehicles, do you have any problem with it? How is the safety of travel? For example, whether there is any theft at night? Which place is considered? What is your advice to solve such problems?	Majority said, "road accidents are very often in this area as many vehicles move around within these narrow roads. However, theft and snatching do not happen in this area. This area has a reputation in this regard." All the participants unanimously agreed on this point.
21.	What is the type of the land in the project area (mouza area of the project) (one crop / two crop)? Which crops are usually produced on this land? What kind of crop is produced in which season / month? When is the land vacant? Are fallow / vacant lands used for work?	In reply they said, "The lands in the project area are generally cultivated with aman paddy, tobacco and corn. In addition, many landowners here earn money by renting land to stone traders annually.
22.	What kind of trees do you usually have in your area? How is the price of these tree determined / at what price is it bought and sold?	Some said, "We have no such specific tress but eucalyptus, Mehguni, Mango, Bamboo, Banana trees etc. are plentiful in this area. Mr. Enamul said, "there are no special rules for pricing trees. prices are determined by eye sight." According to Altaf Hossain, "there are other trees and more or less." When asked about the price, Mr. Rokon said that large trees are usually sold for TK 20,000-100,000, medium trees are also sold for TK 5000-20000.
23.	What is the type of ownership of this tree that is on the side of this area? How are these trees sold? Who gets the money after selling?	In response to this question, Ramzan Ali said that most of the trees along the road are owned by government. And if it is sold, the money is deposited in the government treasury."
24.	If there is a pond / reservoir in this area, what is it used for? Is this pond / reservoir cultivating all the year? what type of fish is farmed? What is the price of fish?	In reply, Mr. Ramzan Ali said, "Fish farming is very rare in this area." Some of the respondents said that most of the water bodies remain uncultivated. "However, Rui, Katla, Tilapia and other carp fishes are the most cultivated fish in this area," Mr. Altaf said. Mr Rokon said that fish prices were much higher compared to other areas. In the rainy season, it is a little less, but it is much more at other times. Further, he gave an example that 1 kg size rui fish is available here for 250 Taka, sold elsewhere for 200 Taka.
25.	What is the percentage of mobile usage of women and men in this area?	When they were asked about the percentage of men and women using mobile phones, some of them said, "approximately 40 percent of women use mobile phones, while men use about 60 percent of mobile phones
26.	What percentage of households in this area have electricity connection? Is there any load shedding in your area? If occur, tell us in brief.	"All the houses in this area have electricity connection but there is a lot of load shedding," they said. Mr. Ramzan Ali said "at present there is at least 7/8 hours of load shedding in a day, which has put us in a lot of trouble. Students can't study well due to this problem." Everyone presents agreed with him.
27.	What percentage of people in this area use internet? Who uses the Internet more and what they use internet for?	When they were asked about internet usage, one of them said, "those who have smart phones in this area use internet, whether they are men or women." Mr. Abdus Salam Said, "Facebook and YouTube are the most browsing sites here and recently I see some young use the internet to play online games. Mr. Sazzad said, "however, Imo, WhatsApp are widely used for talking.

Summary of FGD Sessions with community elite persons(iv)	Responses
28. Name some of the NGOs operating in your	In reply to this question, one said, "there are many
area. Tell us what programs these NGOs run?	micro-credit NGOs in this area namely Proshika,
Tell us in detail how many people in this area are involved with the NGOs. Is there any	Grameen, Asha, RDRS etc. Apart from this, they do not remember that any NGO has come for social or
organization who is working / has done in the	environmental issue.
past to raise awareness about environmental pollution?	



Figure: FGD with Community elite person

Summary of FGD with Burimari Truck labor association representative (V)

Date	Location	Participants
11/12/21	Burimari Bazar, Burimari, Patgram, Lalmonirhat	7 (men)

Summary of FGD Sessions with Truck labor association representative (v)	Responses
1. Development activities of Burimari Land Port are going to start in your area under Bangladesh Land Port Authority. Tell us the details of what	When asked about the acquisition and the project, almost everyone present there said that for some time they are hearing from the people, the surrounding area which is
you know about this project. (About the starting time of the project, land acquisition, how you know, please tell in detail.)	adjacent to the land port will be acquired. They do not know anything else. When asked if they had any objections to the project, all respondents present there said that they all favor development. And they believe that if this project executes there, it will make the life of the people in this area more beautiful. They said they have no objection in
2. Is your income or livelihood involved in any way	the interest of development. When asked to know about this, the respondents said that
with Burimari land port? If so, give us a detailed idea how it happend	most of the people in this area are involved in land port related work. Their livelihood is closely linked with the transportation of imported stones and imported goods from different countries and post-processing of transportation. There are at least 1500 stone breaking
	machines in operation in Burimari. And the population of this area is about 25000, of which a large part is involved with stone related activities. One of the participants said that he has been involved in stone transportation for the last four years and his family is doing very well with the income earned from this stone transport. He added that most of the people in the area are involved in stone related business. When it is asked if their livelihoods would be affected by the project, some participants who present there said that their income will increase significantly if the
3. What are the occupations usually the worker	project is implemented. In response to this question, a respondent who present
involved with in your area? Are there any specific types of work / occupation for men and	there said that about 90% of the people in this area are directly and indirectly involved with stone related work.
women working as labor?	Another participant said that apart from the locals in the area, government and private officials-employees who have been posted in the area are not directly involved in the stone business only. Except this, almost all the local people are involved with stone business, stone supply, stone breaking factory, etc. Another respondent said that " usually women in the area don't do much work outside of the house, those who are educated, if they work in office work, in that case they work easily".
4. Are there any organizations or unions in your area that work to protect the interests or rights of workers? If so, what is its organizational structure? Explain in detail, in what matters	One of the respondents said that there are several trade unions in our area, including labor unions and truck unions, working in the interest of the workers. If someone is sick or in danger then assistance provided to them. When one
does this organization work?	of our workers affected by Silicosis disease a few years ago, an NGO called RDRS bears all the medicine costs. In addition, trade unions are constantly look after for problems for their workers.
5. Do you know what labor law is? If you know, please tell	When asked about the labor law, the participants who present there, could not give a clear idea about it. The

Summary of FGD Sessions with Truck labor association representative (v)	Responses
	truck owners' association president said he had heard about the labor law but had no idea why and how it was enforced. Even till today no person or organization has told us anything about this. He said that the workers in this area have to work for their own self.
6. In the interest of the project, a large section of	Several people present said that our area is very peaceful
workers will come to your area from different	in response to this question. It can be said that there is no
districts and stay here for the sake of work.	fighting, stealing, snatching or any kind of adulteration.
What problems could be happened due to workers coming from elsewhere in the project?	They do not know whether there is any problem raised in the time of constructing land port, but no worker was
What are your comments / suggestions for	appointed from the area. Later on, the people of the area
solving this problem? What percentage of local	expressed their dissatisfaction. Another respondent said
people in your area do you think could	that they do not think there will be any problem if the
participate in the project as workers? Provide	project which is going to be started now, gives the
an idea about the situation of child labor in the	opportunity with priority to the workers of this area to
area. Do you think that women as workers can / will participate in various activities of the	work. This will benefit the people of this area financially. When asked about child labor, one of the respondents said
project? What is your advice in this regard?	that the children work in some stone breaking mills due to
Please let us know if there has been any	the family's financial strain, whether the child or the old
previous worker dissatisfaction, abuse or any	man, they have to work. There is no problem if women
kind of unwanted incident. (SEA/SH, Child	workers are given jobs in low-risk jobs, as women have
Labor, Forced Labor, Inequality in Wages or Other Job Opportunities for Women Workers,	some problems in physically risky jobs. They believe that socio-economic development will be possible if proper
etc.)	action plans for women is formulated with the project and
,	involve the local women.
7. Is there a possibility of any kind of conflict	Workers from outside do not seem to have any problem in
between local workers and workers from other	this area. The people of this area are very peaceful.
areas? If so, what kind of conflicts are there? Whether any policy is followed in conflict	Another respondent said that people from other areas are
resolution?	doing business in this area without any hindrance, they are not having any problem. When asked for suggestions on
	how to solve any problem arise, they said that if a
	committee is formed with the concurrence of the
	administration and the Labor Union leaders, it will be
9 What kind of conditions (contracts do you think	possible to immediately solve any problem in the project.
8. What kind of conditions / contracts do you think should be remain in the time of hiring workers?	In response to this question, almost all the respondents who were present there said that there should be a
If so, what are the terms / contracts? Let us	specific policy regarding recruitment of workers. There
know about your views on whether the terms /	should be clear guidelines on how much a worker will be
contracts of the workers hired for the project	paid, how many hours he will work, what kind of
are being implemented. (Interviewer:	compensation will be given in case of any accident. This
Recruitment duration, working hours, salary, leave, other benefits etc.)	will protect the interests of the workers as well as improve the quality of life of the workers who are working on this
	project. At present the average wage of the working on this
	area is 300 to 350 taka. This is very low in the current
	market. These issues must be considered in hiring all the
	workers involved in the project. Then the workers will be
	mentally strong and the project will move forward to execution smoothly.
9. What kind of measures do you think are needed	In response to this question, all the respondents who were
in the workplace to ensure the safety of the	present said that safety must be given priority in the work
workers engaged in the project? (Interviewer:	of this project. Workers must be provided with adequate
Helmet use, shoe use, machinery use, etc.)	amounts of safety equipment such as helmets, gloves,
	goggles and other safety equipment. Another respondent said that the risk allowance and compensation should be
	kept in mind in case of an accident.
L	

Summary of FGD Sessions with Truck labor association representative (v)	Responses
 10. Please tell us in detail if there had been any clashes/ conflicts happened before with women workers / women workers groups who have come to work under any project or participated in any work. 11. To whom / where will the workers go to resolve any grievances / problems arising 	Some of the respondents who are present there said they do not think any of the women workers who had come to work on the project has faced any trouble. However, no female labor or female worker will certainly face any kind of problem by the people of the area. Because eve-teasing, violence against women or women harassment are not common in their area. When asked about the grievance redressal committee, all the respondent who was present there agreed that the
among the workers involved in the project? What is your opinion on an effective committee / action in resolving the grievances and how this committee will work, please give recommendation in regard of this. (Whether there should be a committee, who should this committee be with, what type of work will be there, etc.)	committee is needed. The proper working environment of the project will be maintained if this committee works for the safety of the labors and project workers and their various problems solutions
12. Do you think there is a need to pay special attention to the use of different resources (such as fuel, gas, water, sand, stone, raw materials for road construction, etc.) used in the project? Could the use of the mentioned things cause environmental pollution? If so, what are the measures that can be taken to prevent pollution?	Leaving construction materials scattered during the work of the project causes huge damage to the environment. Environmental pollution will be much less if these construction materials can be kept in a specific place making by a shed. They think that the project should have good waste management to avoid environmental pollution. Waste should be dumped somewhere far outside the project area so that the environment of the area is not polluted. The respondents said that many trucks will come from outside during the project, which will make it difficult to move on the road. To solve this problem, regular watering should be done at least twice in the morning and afternoon to reduce dust. This will reduce environmental pollution.
13. Describe the state of healthcare in your area. (What are the names of the health care providers in the area, whether they have adequate manpower, adequate medicine or medical equipment, what type of organization do you usually visit to get services, etc.)	When asked about health services, the respondents who were present there said that the quality of health services in this area is very poor. If someone is sick, he first buys medicine from the pharmacy. When the situation is out of control, they are taken to Rangpur Medical College. Asked why they were not taken to the Upazila Health Complex or Sadar Hospital, some of the respondents who were present said that the facilities at these hospitals were not adequate and even patients are referred to Rangpur Medical College when they saw their condition was a bit worse. So, if the patient seems a little bad condition, the patient taken directly to Rangpur Medical College.
14. Since the port area has a lot of cargo trucks / vehicles, do you have any problem with it? How is the safety of traveling? For example, whether there is any theft at night? If so, in what place it occurs the most? What is your advice to solve such problems?	In response to this question, the respondents who were present said that theft and robbery do not happen in this area but road accidents are always happening. The roads are very narrow and that's why freight trucks are getting into this accident. According to this, the number of vehicles move there is roads are not adequate, so the accident happened here. A respondent said that a truck overturned in front of the school a few days ago. Luckily, some students were present there but they were not harmed. The roads in the area is very dusty and become muddy on rainy days where some people jokingly plant paddy plants and spread them through social media.

Summary of FGD Sessions with Truck labor association representative (v)	Responses
15. What is the type of land in the project area (mouza area of the project) (one crop / two crop)? What crops are usually produced on the land? What kind of crop is produced in which season / month? What is the use of this land if it is not produced all year round? When is the land uncultivated? What is the use of uncultivated/vacant lands?	Another person said that the people of the area would be relieved of their misery if the road could be widened with the implementation of this project. It is learned in the discussion that tobacco, maize and paddy are predominant in land cultivation in the area which is adjacent to the project. Farmers make more profit by cultivating tobacco in the land. The lands here are usually planted twice a year. However, there are some lands where multiple times crops are cultivated. Many landowners are renting land as a stone trading field instead of cultivating crops on the land. It makes a lucrative income every year by making annual contracts with traders. The amount of land which is lying fallow in the
	area is very low.



Figure: FGD with Truck labor association representative

Summary of FGD with Burimari Community Female (VI)

Date	Location	Participants
11/12/21	Burimari zero-point, North side of the wall. Burimari, Patgram, Lalmonirhat	13 (Women)

Summary of FGD Sessions with Community Female (VI)	Responses
1. Development activities of Burimari Land Port are	The respondents of the focus group discussion said
going to start in your area under Bangladesh Land	that they had not heard anything about the project
Port Authority. What do you know about this	from anyone.
project? If you know about the project, please tell us	
the in details. (Tell us in detail about the project's	
start time, the land acquisition, and how you know.)	
2. What do you think that what are/will the	Asked about the advantages and disadvantages of the
advantages and disadvantages of the project in the	project, the women participants said that if the size of
area? Who do you think could be directly affected by	the port is increased as part of the project work, those
the project and who could be indirectly affected?	people living on the north side of the port will suffer.
Whose interest do you think is involved in land port	They will lose their land. Another respondent said that
development? What are your comments /	the business and work of the people living here are all
suggestions for problem solving in this case?	centered on this place. If the government acquires this
	community's land to increase the size of the port, they
	will be in trouble. Moreover, land is not readily
	available for purchase in this area, so they will be in
	danger if this land is acquired. Besides, no one has said
	anything about the advantages of the project.
3. What will be the impact on the women in your	The respondents feel that the project will not have any
area due to the difficulties or problems that may or	special impact on women or children or cause them
may not occur as a result of this project? Please	any inconvenience. However, one respondent said
provide us with a detailed idea of how safe the	that there is already heavy traffic in the area, which
environment in your area is for the movement of	makes it difficult for common people or school-going
women and children.	children to travel to school easily. If the project starts
	and the traffic is not resolved in a planned way, the
	movement of people will be completely disrupted.
4. Please tell us if there have been any incidents of	The respondents said there had never been any
violence or abuse against women in the area before.	incident of violence or torture against women in the
Please tell us in detail if there have been any conflicts	area. They said they did not know if the women of the
or conflicts with women workers or women workers	area had worked as laborers in any project before.
groups who have come to work under any project or	However, the men work as laborers in many different
participated in any work before in this area.	sectors of the area.

Summary of FGD Sessions with Community Female (VI)	Responses
5. There is a large portion of workers who will come to your area from different districts and stay here in the interest of work in the project. What could be the problem due to workers coming from elsewhere in the project? What are your comments or suggestions for solving this problem? What percentage of local people in your area do you think could participate in the project as workers? Provide an idea of the state of child labor in the area. Do you think that women as workers can or will participate in various activities of the project? What is your advice in this regard? Please let us know, is there any kind of worker dissatisfaction, torture or any kind of unwanted incident are happened. (SEA/SH, child labor, forced labor, inequality in wages or other employment opportunities for female workers, etc.)	According to the respondents, it is better to employ locals as laborers in the project. They said that people from other areas are usually hired as laborers for any kind of work. But the people of the area are not given job opportunities more. Earlier, when land was acquired for the port, the families were informed that at least one member of each of the families whose land was being acquired would be involved in some form of work at the port. But later the families were not given any scope for works. According to the respondents, persons will be interested to do work as their capability of work. If there is any conflict or dissatisfaction among the workers involved in the project, only the people associated with the port can resolve it. No major clashes have ever taken place in the port area.
 6. Do women in your area face any obstacles in getting education, engaging in income generating activities, etc.? What is the participation rate or opportunity of women in local government and other government organizations? What kind of income-generating work do widows or divorced women usually engage in to support their families? Do they have the opportunity to earn enough? 7. Do men and women enjoy the resources they deserve in the distribution of wealth and land in your 	The respondents said that girls are far ahead of boys in getting education in their area. Educated women are being engaged with various jobs. And there are no barriers for women in this area to get education or engage in income generating activities. Rather, the family tries to give them enough support in getting education. There are women members in this area who are quite active in politics. Widows and divorced women in the area work as stonemasons, cooks in various hotels, and agricultural laborers on other people's agricultural lands to support their families. There is no social barrier for women to be involved in any kind of income generating activities. Regarding the distribution of wealth or land ownership among women, the female respondents said that most
area? What is the ratio of female landowners to male landowners in this area?	of the women in the area are not given their due or right number of assets. In most cases the men of the family enjoy the wealth or asset, in very few cases the woman is given a share or equal amount of her due wealth. They said men in this area own about 90 percent of the land.
8. Is there any practice of child marriage in the area? If so, what is the percentage? What are the causes of child marriage? Is there a dowry system in marriage? Please give us a detailed idea about all these. What is the ratio of female landowners to male landowners in this area?	The respondents said that child marriage is almost non-existent in the area at present. But on the question of dowry, they said, there is no marriage in their area without dowry. Dowry is exchanged at the time of marriage in almost all the families and there is no such difference in the exchange of dowry between rich family or relatively poor family. Dowry is exchanged according to the ability of each family in this area.
9. What kind of problems do you think might arise if land is acquired in the interest of the project? Please explain the details of the compensation process when an acquisition is made. Does the acquisition create any inconvenient situation especially for women? If you have any previous acquisition	In the context of land acquisition in the interest of the project, the respondents actually objected to the acquisition of privately owned land. They said, "We have been evicted from our land once before. Our land was acquired in the present land port construction and a port was established there. We left that place

Summary of FGD Sessions with Community Female (VI)	Responses
experience in your area, discuss it with us. If the	because of the acquisition and moved to where we are
acquisition is done, discuss what you think would be	now. So where would we go if we were evicted again?
better to compensate for the loss.	This will be a big problem for us". They suggested that
	the port authorities could operate the port on the khas
	land on the east side of the port. In that case, they have
	no problem and they will cooperate with the port
	authorities. They also said that the government or the
	port authorities may think that the people will have no
	problem acquiring land if they get compensation. But
	even if they get compensation in reality, they will
	suffer because it is very difficult to find suitable land to
	buy after getting the compensation. At present, the amount of land which is sold in Burimari area is very
	low. Because landowners do not want to sell land. If
	they are evicted from their present place, they may
	have to leave this area and move to some other village
	far away or even to some other upazila. They think it
	will have a negative effect on their lives. The amount
	of compensation previously paid for their land
	acquisition was not adequate for them. In addition,
	they had to face various types of harassment in order
	to receive compensation. So, they are requesting to
	the port authorities to modernize the port on
	government fallow khas land without acquiring privately owned land.
10. Are there any tribes or ethnic groups in the project	All respondents said that no tribe and small ethnic
area? If so, what kind of problems might those tribes	groups live in this area.
have because of the project? Tell us your opinions or	
suggestions to solve that problem.	
11.To whom or where will you go to resolve any kind	The respondents think that they have to face a
of complaint or problem arising out of the project?	problem in this situation. If such a situation arises, they
Do you know if there is any effective committee or	will try to solve the problem by contacting the people
arrangement in resolving the complaint? If so, tell us about the working style of that committee. (Whether	in charge. Almost everyone present in this discussion thinks that it is necessary to have such a committee
there should be a committee, who should be included	where the functioning of the committee will increase
in the committee, what kind of work should be done,	if there are representatives at all levels.
etc.)?	
12. Do you think any special aspect should be taken	In this question, they said that the raw materials, fuel
into consideration while using different resources	and other utensils used in the project should be kept
(such as fuel, gas, water, sand, stone, raw materials	in a specific place. One of the respondents said that it
of road construction etc.) used in the project? Can the	is common to see in these works that rods, sand, etc.
use of the mentioned issues cause environmental pollution? If so, what are the measures that can be	construction materials are left on the road during the
taken to prevent pollution?	work, which creates widespread problems in movement. They said that if the daily wastage is
	removed every day, there will be no harm to the
	environment.
13. Will the project have any impact on roads,	The respondents think that a lot of freight cars or
environment and canals or rivers? If so, what kind?	trucks will come during the project which will make the
What are your comments or suggestions for problem	roads in this area more destroyed. The roads in this
solving?	area are very narrow, leading to frequent road
	accidents. They think that if the road is not widened
	before the project starts, the number of road accidents
	and traffic congestion will increase. The idea of the
	respondents is that if the project does not have proper waste management, the environment of the area will
	waste management, the environment of the drea Will

Summary of FGD Sessions with Community Female (VI)	Responses
	be severely damaged. So, before starting work on the project, they think that work should be started keeping in mind the issue of proper waste management.
14. Do you think that any school or college or madrasa or cultural heritage or historical place in your area will be affected by the impact of this project? If this happens, what is your advice to avoid or compensate for the loss?	The respondents said that there is no school or college or madrasha or cultural organization in this area.
15.Do you think that the local area's religious institutions, historical and traditional structures will be hampered or damaged by the project? What are your comments or suggestions for problem solving?	The respondents said no religious institutions or historical sites would be damaged in the project area.
16.Please describe in detail about the state of healthcare in your area. (What are the names of the health care providers in the area, whether they have adequate manpower, adequate medicine or medical equipment, what level of organization do you usually visit, etc.)	When asked about health services, everyone present in the discussion gave a picture of the health system in the area. If a patient's condition is critical or if he is a dying patient, the people of the area take him directly to Rangpur Medical without taking him to Upazila Health Complex or Lalmonirhat Sadar Hospital. Asked about the reasons for not going to Patgram Upazila Health Complex or Lalmonirhat Sadar Hospital, they said that people do not get adequate health care in these hospitals due to poor quality of health services, inadequate manpower and lack of medical equipment. Even the local doctors who serve locally, their skills are comparatively less, so they take any dying patient directly to Rangpur or Dhaka without taking him in the local area hospitals.
17. Give an idea about the existing educational institutions in your area. (Number of primary, secondary, higher secondary education institutions / your satisfaction with the quality of education offered in educational institutions or infrastructural condition of educational institutions, scholarship system etc.)	The respondents said there are enough primary education institutions in the area. There are 10/15 primary schools in the area, but only one secondary school. On the other hand, there is only one college which is situated about 7/8 km away from here. They said that the number of schools going girls is higher than the number of boys in the area because boys have to take care of their families at an early age, which is why the dropout rate is much higher among the boys.
18. Please tell us which way may be most effective for conveying any information about the project. (Miking, leaflets, magazines, etc.)	The respondents said that miking can be the most effective way to convey any information about a project because most people are day laborers. So, they think miking can be an important and effective way to inform about the project.
19. How is the communication system in your area? Is there a road that breaks or disrupts travel? Is there enough road? If not, where the new road should be constructed for you which will be helpful for you? What type of vehicle is used as a means of communication in your area?	In response to this question, every respondent present there said that roads in the area are bad. No work has been done in the last 10/15 years to repair the road on the south side of the land port. In addition, the road from Burimari Bazar to Burimari Zero Point is less wide than the amount of traffic on the main highway which leads to incidents like road accidents. Traffic jams are a daily occurrence in this area. Small or big road accidents are often heard by them. Being a port area, a lot of trucks or heavy vehicles enter the Burimari area, so they have to wait or sit in traffic jams for a long time. They think that if an alternative road can be built,

Summary of FGD Sessions with Community Female	Responses
(VI)	Responses
	people. They use engine driven vans or autorickshaws to get anywhere in the less distance. They use train or bus to get to some remote places like Patgram or Lalmonirhat. However, auto is easily available to go to the upazila level.
20. Since a lot of cargo trucks are run in the port area,	In response to this question, the respondents said that
do you have any problem with it? How is the safety of travel? For example, whether there is any theft at	it is very difficult for them to move on the roads due to the movement of a lot of trucks. They have to wait for
night? If the theft is more in any place? What is your	a long on the road. They mentioned about the
advice to solve such kind of problems?	problems of road accidents, lots of dust etc. However, it can be said that the incident of theft and snatching did not happen at all.
21. What is the type of land in the project area (mouza	The female respondents said that cultivation of crops
area of the project) (one crop or two crop)? What	is decreasing in this area. Only tobacco and corn are
crops are usually produced on the land? What kind of	more cultivated in the lands which are still cultivated.
crop is produced in which season or month? What is the use of this land if it is not produced all year	
round? When the land is vacant? Are fallow or vacant lands used for work?	
22. What kind of trees do you usually have in your	The respondents said that the number of mango and
area? How is the price of the tree determined or at	betelnut trees are more in this area. Eucalyptus and
what price trees are bought and sold?	mahogany trees are the most common among the woody trees. Apart from this, coconut, jackfruit,
	mango, neem etc. trees are also seen more or less in
	this area.
23. What is the type of ownership of the roadside	The respondents said they had no idea about how the
trees? How these trees are sold? Who gets the money of selling trees?	roadside trees are sold.
24. If there is a pond or lake in this area, what is the	The respondents said that fishes are farmed or
usage of that? Is fish farmed in the ponds all year round where fish is farmed usually, what kind of	cultivated so much in this area. The number of ponds is not also high. Telapia, Ruhi, Catal fishes are farmed
fishes are farmed? What is the price of fish?	more in the ponds where fishes are farmed.
25. What is the percentage of mobile usage of men	None of the respondents could say anything about the
and women in this area?	percentage of mobile usage of women and men.
	However, they mentioned that males and 40% by females use approximately 60%.
26.What percentage of houses in this area have	The respondents said that all of the houses in this area
electricity connection? Describe the current state of load shedding.	have electricity connection. However, they mentioned that there is a lot of load shedding. There is at least
	seven to eight times of load shedding in every day.
	They have informed the electricuty office several
	times, but the situation has not changed.
27. What percentage of people in this area use	Asked about the internet usage, they said that almost
internet? Who uses the Internet more and what kind of work do they use the internet?	everyone who has a smartphone uses facebook- youtube etc. more. They also said that internet is used
or work do they use the internet?	for various purposes including admission in various
	government schools and colleges.
28.Please tell us the name the NGOs that conduct	According to the respondents, all the NGOs in the area
activities in your area. Tell us what programs these	are involved in micro-credit at high interest rates.
NGOs run. Discuss in detail how much people in the	Grameen Bank, RDRS, Proshika, BRAC, TMSS have
area are involved with the NGO and for what reason. What kind of organization is working or has done in	more activities in this sector. However, no one has run a social or environmental awareness campaign in this
the past to raise awareness about environmental pollution?	area.
P	1



Figure: FGD with community Female

FGD with Male-1 (Bhomra)

Metadata:

Item type	FGD
Respondent Type	Community Male
Date	27.01.2022
Time	4.30 pm to 5.30 pm
Location	Golam Eazuddin's house, Majherpara, Lakshmidari, North side of Bhomra zero
	point, Sadar, Satkhira
Facilitator	Sabbir Ahmed Dhali
Note taker	Md. Redoan Hossain Bhuiyan

Development activities of Burimari Land Port are going to start in your area under Bangladesh Land Port Authority. What do you know about this project? If you know, tell us the details of what you know about the project. (For example, details about when the project will start, about land acquisition, how you know about all these things etc.)

Respondents said they had heard of land acquisition at various times before to increase the size of the Bhomra port. Earlier, in 2005, some people came and said that they were from the AC Land Office. They put up flags in different places, took pictures of houses. Thus, they have been confronted with harassment many times before. Earlier, the DC had a meeting with the people about a place on the other side of the BDR camp in the interest of acquiring land for the port. They said they have no objection to acquiring land in any place other than their place of residence. There is a huge cultivating land area in the vicinity, which is locally known as 'Dantbhanga bill', land has already been acquired for the port there. They have a lot more cultivable land in that place, if the government wants they are willing give their land for acquisition.

They said, "We are in favor of the development of Bhomra land port. Since the port is in our area, we want the port to be developed. But we are talking about arranging a place for us before you acquire the place. Before the government takes the place, those it will have to give new land to live to those whose land is acquired." But they request that they have no problem if the government acquires as much land as needed from the cultivable land in the adjoining cultivable lands, excluding their houses, markets, madrasas, schools, temples, mosques. One respondent said, "Mainly listen to me, Last but not least, we will not give up our home stead land."

What are the advantages and disadvantages of the project in the area? Who do you think could be directly affected by the project and who could be indirectly affected? Whose interest do you think is involved in land port development? If any kind of problem arises then what are your comments / suggestions for solving the problem?

Participants said that if their place of residence is acquired, they would have difficulty, in which case they would have no place to go. They said that all the lands that they had along the road in the vicinity of the port have been sold to other people. The remaining land has been used for business purposes. At present they have no residential land other than this place of residence.

They have no objection to the acquisition of the land of the null land area (locally known as Dantbhanga Bill) which leads from the main road behind Jahangir Market to the null lands. Only two / three families live on that side of the dirt road. At present, more houses can be found in the presently proposed area of the project as far north as possible. According to them, relocation of business establishments or shops etc. for acquisition is acceptable, but they will not accept relocation of people's homes.

According to them, those who own land, those who are local residents here, if land is acquired for the need of the project, these locals will be the most affected. Those who have permanently built building houses on their own land in the area adjacent to the BGB checkpost have 2 kathas, 2.5 kathas, or 3 kathas of homestead land, this is their last piece of land for housing, and therefore they will be the most affected if land is acquired in this proposed area.

They also think that the start of the project could have an indirect effect on those living in the area. Noise, environment pollution, etc. for work on large scale projects may indirectly harm public life.

Some of the participants felt that the project could create many job opportunities in the area. In addition, those who are running various types of shops, food hotel business, residential hotel business, etc. in the port area may have an opportunity to increase their income, which may also bring project benefits to the people of the area.

What will be the impact on the women in your area due to the difficulties that may / may not occur as a result of the project? Please provide us with a detailed idea of how safe the environment in your area is for women and children.

Acquisition of land in the area for the purpose of the project would evict women and their families from the area, depriving them of the environment in which they had lived for a long time. One said, "Since women can't live here, what's the point of thinking about their inconvenience?"

If there have been any incidents of violence / abuse against women in the area before, please tell us about it. Please tell us in detail if there have been any conflicts / conflicts with women workers / women workers groups who have come to work under any project or participated in any work before.

Male members from Lakshedari, Majherpara village, who participated in the group discussion as part of the proposed project area, said they had never heard of any incidents of violence against women in their area. Naturally, in a family like the other ten, there may have been arguments between men and women, but no more violent incidents have been reported.

They further said that women do not participate in any kind of project work here, as a result of which there has never been any incident of violence against women workers in the workplace.

In the interest of the project a large number of workers that will come to your area from different districts and stay here in the interest of work. What could be the problem due to workers coming from elsewhere for the purpose of working in the project? What are your comments / suggestions for solving if there is any problem regarding that? What percentage of local people in your area do you think could participate in the project as workers? Provide an idea of the state of child labor in the area. Do you think that women as workers can / will participate in various activities of the project? What is your advice in this regard? Please let us know if there has been any previous worker dissatisfaction, abuse or any kind of untoward incident. (E.g. SEA/SH, Child Labor, Forced Labor, Inconsistencies in Wages or other work opportunities for women workers, etc.)

The influx of people from other areas may cause a temporary change in the environment of the area, but it will not be a problem for the locals. Because those who come from other areas to work on the project will stay here as long as the work is going on, when the work is done they will also return to their respective areas. Moreover, in the port area, most of the people who conduct C&F, import-export trade and commerce mainly are coming from other districts or different big cities and doing business here. The locals are not having any difficulty in this. Moreover, if the port is modernized, the business of all those involved in the port, other sources of income, the socio-economic condition of the center Bhomra may also improve, in which case they will be able to cope with this temporary difficulty in the interest of the project.

One of the respondents said, "We have to live in a lot of noise due to heavy traffic and traffic jam in the port area. Although it is very inconvenient for us to live, it has become our habit nowadays. When the port activities started early, it was very difficult for us to move within the area and sleep at night. Now we have adjusted to them."

Another respondent said that due to living in the port area, they are still stuck on long journeys to the hospital with sick patients due to occasional severe traffic jams. Can't reach the hospital on time. A very close friend of theirs died on the way to the hospital after a sudden stroke due to traffic jam.

They added that if the project contractor hires local people as laborers, the people will definitely work. But most of the time, contractors do not hire locals. They bring all the workers needed for the work from outside the area. One of the respondents said, "I have never seen any large project hiring workers in our area." Children in the area do not usually work as laborers, but some children work as laborers in other organizations, even if they do not work as construction workers.

Usually people from Kaliganj and other areas of Satkhira come to this area with their families in search of work, they work on various projects and live here with their families. One person said, "Even though they are from another area, they rent a house in this area and live with their family. Now they cannot be called outsiders. Many outsiders live here on the side of a government road, and somehow work as laborers to make a living."

Do women in your area face any obstacles in getting education, engaging in income generating activities, etc.? What is the participation rate / opportunity of women in local government and other government organizations? What kind of income-generating work do widows / divorced women usually engage in to support their families? Do they have the opportunity to earn enough?

There is no barrier for women in the area to get involved in education and income generating activities. Their education is supported by the family. However, it is generally seen that after marriage, women become busier in managing the household. If there are elderly women and widows in the area who do not have the physical capacity or opportunity to make a living by doing some kind of income work, they get cooperation from the people in the neighborhood, or get to work as a helper within the neighboring households which is easy or does not require much work. Executes. Many women here pick rotten onions and separate them in the onion yard. They can earn 200 taka by working all day in the onion yard.

Do men and women enjoy the wealth they deserve in the distribution of wealth and land in your area? What is the ratio of female land owner to male land owner in this area?

In the case of land or wealth distribution in the area, men usually get the largest share of the wealth. Women stay in the husband's household after marriage, so they usually give up their rights or claims on the father's property. However, even if the amount is less, the women's wealth is provided from the share of the father's wealth. The proportion of male landowners is higher than that of female landowners in the area.

Is there a practice of child marriage in the area? If so, what is the percentage of child marriage? What are the causes of child marriage? Is there a dowry system in marriage? Please give us a detailed idea about all these.

Everyone present said that the rate of child marriage in their area has come down to less than 10% in the last few years. The practice of dowry in marriage is not seen now. As far as dowry exchange is concerned, it does not fall into the category of dowry. However, during the marriage, if the bride is happy and wants to give a gift to the groom, it is a matter between the two parties.

What kind of problems do you think might arise if the land is acquired in the interest of the project? Explain the details of the compensation process when an acquisition is made. Does the acquisition create any inconvenient situation especially for women? If you have any previous acquisition experience in your area, discuss it with us. If the acquisition is done, discuss what you think would be better to compensate for the loss.

Attendees said that if the government deems it necessary to acquire land in Lakshmidari, Majherpara area adjacent to Zero Point of the port, before the acquisition, new lands have to be purchased, houses/infrastructure shold be build for these people who are currently living here. After completing the process of preparing the land for the place, constructing houses etc., the government can proceed to acquire the land.

One of the respondents said, "Suppose we two brothers have been living in the place where we are sitting and talking for a long time now. When this land is acquired, it will no longer be possible for our two brothers to live in one place. Because of the current crisis and market value of the land to be purchased in this area, considering the availability and value of the land, it may be convenient for me to purchase land in one area / neighborhood and my brother may find convenient to purchase land for him in another neighborhood / village, away from me. As a result, we two families can no longer live together. At present, in the area of Majherpara, it his hard to find a piece of land to buy even if you are willing to pay 15 lac for one decimal. In that case, if we are asked to relocate after acquiring the ancestral property of these families, then where will we live, where will we stay, where will we get a place with the family members and children? "

The participants in the discussion said that even if the government gives financial compensation or new land in exchange for land, we will not allow them to acquire our houses. Even if we are given crores of taka, we will not give houses. This will be the main problem for the port in acquiring land in the interest of the project, they said.

They are of the opinion that in the part of 'Dantbhanga Bill' where 8/10 acres of land has already been acquired for the port, there is much more land where the government can acquire as much land as it wants. They said in unison, "We have given a lot of labor and blood for this house, school, temple, mosque, we are not willing to give this place."

"This is our forefather's land, so we will not leave this place. Here we are each living with our own family members as well as building houses. After the acquisition, some will get land for housing, some will not, none of these stories will be accepted.

Are there any indigenous / ethnic groups living in the project area? If so, what kind of problems might they have due to the project? Tell us your opinions / suggestions to solve that problem.

No indigenous/ ehtnic groups live in the project area.

To whom / where will you go to resolve any grievances / problems arising out of the project? Do you know if there is any effective committee / arrangement in resolving the complaint? If so, tell us about the working style of that committee. (E.g., whether there should be a committee, who should have this committee, what kind of work should be done, etc?)

The port authorities have the power to resolve any grievances in the project area. In addition, usually the contractors, the labor leaders themselves solve any problem between the workers.

Do you think any special aspect should be taken into consideration while using different resources/ materials used in the project (such as fuel, gas, water, sand, stone, road construction raw material etc.)? Do you think that using the above mentioned resources/ materials can cause environmental pollution? If so, what are the steps that can be taken to prevent environmental pollution? If the whole place is surrounded by tin at the place where the project work will start, there will be no chance of scattering of construction materials on the road outside. No one will go outside the enclosed area, so there will be no chance of any kind of accident. However, they believe that when the project starts in this place, there will be heavy traffic congestion and the amount of dust in the environment will increase.

Will the project have any impact on roads, environment and canals / rivers? What kind of impact can it have? What are your comments / suggestions for problem solving?

The main road in front of Bhomra land port in the proposed area of the project is likely to be temporarily damaged after the commencement of the project. Besides, there will be no impact on any canal / river for project work.

However, participants in the discussion believe that the level of environmental pollution in the area will be higher than usual during the project period. According to them, the bigger the project plan, the greater the impact on their area. In this case, they mentioned the fear of increasing the intensity of traffic congestion, waterlogging, increase in the amount of dust in the air, etc. Some say that due to the increase in the size of the port area, construction of various installations / infrastructure, heavy vehicles coming for the purpose of delivering the necessary goods for the project, etc., this place may become uninhabitable for the common man for a long time. Participants said that the presence of heavy dust in the environment of Bhomra port area will further aggravate the situation while the work is in progress and will increase the chances of local residents or those involved in the project being infected with various diseases.

Do you think any school / college / madrasa / cultural heritage / historical place in your area will be affected by the impact of this project? What is your advice on how to avoid or compensate if something like this happens?

Rashida Begum Secondary School and Bhomra Government Primary School in the area are likely to be affected by the project. In this case, according to the people of the community, it would be better to acquire any vacant land for the port, excluding the areas where there is infrastructure.

Do you think that the project will damage the religious institutions and historical sites in the area adjacent to the project? What are your comments / suggestions for solving such problems?

It goes without saying that there is almost no possibility of any religious institution or historical site being damaged in the proposed areas of Bhomra land port.

Explain in detail the state of healthcare system in your area. (E.g. the type of health care providers in the area, whether they have adequate manpower, adequate medicine or medical equipment, what type of organization you usually visit, etc?)

The participants in the discussion said that they are dependent on Satkhira Sadar or Khulna for any kind of health care or treatment. Locally they buy medicines from local pharmacies, seek advice or treatment for common ailments from village doctors or pharmacists in the pharmacies but for serious ailments or physical ailments they go to Satkhira Sadar or Khulna Sadar Hospital and these two district headquarters. Visit a private clinic. The distance from Bhomra to Satkhira Sadar is about 16 km. In many cases, due to severe traffic jams, the sick person has to stay on the road for extra time to reach Satkhira. This leads to further deterioration of the patient's condition. Incidents such as the death of a patient while stuck on the road due to traffic jam also come up in their discussion.

Give an idea about the existing educational institutions in your area. (E.g., number of primary, secondary, higher secondary education institutions, your satisfaction with the quality of education

offered in educational institutions / infrastructural condition of educational institutions, scholarship system, etc.)

According to a teacher present at the discussion, there is no significant improvement in the education system in the area. Especially young people get job opportunities in various C&F agent offices so everyone is busy looking for income opportunities. According to him, "the boys in each house are now working in one office or another. Due to lack of interest in education, new standard school colleges are not being developed properly. Corona has caused many to drop out of school. No one is going to higher education beyond the boundaries of primary or secondary. Working in C&F agent offices earns a fair amount of money at the end of the week, while some are able to earn a living by working as helpers or managers of heavy vehicles, thus earning a living. Despite the increase in income opportunities, the issue of education has not been able to move forward.

However, they think that the rate of education of girls is much higher than that of boys. But girls usually get married after passing SSC or HSC. And even if someone keeps studying regularly for higher education, it has been seen that many people get married while they are in the 2nd or 3rd year of honors. However, although the participation of local girls in education is higher than that of boys, they usually manage their household chores after marriage, so there is little involvement of girls in any kind of business or job. Before the establishment of Rashida Begum Secondary School in 1996, the condition of education here was very bad. Because the high school was 5/6 km away from Bhomra then.

Which media can be most effective in getting any information about the project to the masses? (E.g. miking, leaflets, magazines, etc.)

They said it would be more effective for the port to inform everyone about the project through the DC office with the help of the local administration.

How is the communication system in your area? Is there a road that breaks or disrupts travel? Is there enough road? If not, where is the new road needed? What type of vehicle is used as means of communication in your area?

In the project area, the highway from Bhomra land port Zero Point to Satkhira Sadar is about 5 km. Broken up. When traveling in any vehicle, one has to face a lot of tremors due to bumpy roads. There is a huge risk of heavy vehicles carrying goods losing their balance while moving and falling into accidents. In addition, due to broken roads, a lot of dust is blown while vehicles are running, which increases the risk of road accidents in the evening. During the rainy season, there is a lot of mud on the roads and people have to accept a lot of harassment while walking.

Since there is a lot of freight trucks / vehicles plying in the port area, do you have any problem with this? How is the safety of travel? For example, whether there is any theft at night? If yes, in which point or area such incidents happens mostly? What is your advice to solve such problems?

No incidents of theft or snatching have been reported in the Bhomra land port area. Anyone can move here at any time. Due to the port-centric business in the area, a large number of expatriates can move freely with cash.

hat is the type of land in the project area (mouza area of the project) (one crop / two crop)? What crops are usually produced on the land? What kind of crop is produced in which season / month? If a land does not produce any crop all year round, then what is the use of this land? When is the land vacant? Are fallow / vacant lands used for work?

Most of the people in the cultivable land cultivate Balaka variety of paddy in IRRI season. As soon as the paddy is harvested, they encircle the land and cultivate freshwater fish. The amount of land where paddy is cultivated twice is very small.

What is the type of ownership of the trees that can be seen on the side of the road? How are these trees sold? Who gets the money if sold? What kind of trees do you usually have in your area? How the price of the tree is determined / at what price is it bought and sold?

According to the discussion, the amount of trees in the area is less than before. Large tamarind trees, banyan trees used to be seen but now huge trees are not seen. The roadside trees are owned by the government's Roads and Forest Department. However, some of the roadside trees in the locality are privately owned. In the area, date palm, mahogany, coconut, raintree etc. trees are more common.

Give ideas about the value of different types of land in your area (dwelling, cultivable land, fallow land, usable / cultivable ponds, unused ponds, etc.).

Homestead land 7/8 lac taka, single crop land 40 thousand, two-crop 60 thousand, commercial space 10 lakh to 12 lakh taka, pond 1 / 1.5 lakh taka. There is some amount of bi-crop land in this area, but many crop lands are not seen here.

If there are ponds / lakes in this area, for what purpose are they used? Is fish farmed in the ponds throughout the year? What fish is farmed? What is the price of fish?

Large-sized Boal fish could be found in this area even before 2000. In addition to the cat fish, Magur fish could be found in large quantities in the local bils. At present, fish farming based on 'Gher' has been practiced for the last 15 years. Different types of freshwater fish are farmed. After harvesting paddy, many people cultivate fish in the 'Gher'.

What is the percentage of mobile usage of women and men in this area?

Almost every household in the area now has a mobile phone user. The percentage of mobile usage of men and women is almost the same. However, people from relatively young boys and girls to middle-aged people use mobile phones more.

What percentage of households in this area have electricity connection? Describe the current load shedding situation in the area.

Almost 100% of the houses in the area have electricity connection. The amount of load shedding has come down considerably in the last 2/3 years. Electricity is now available for about 18 to 22 hours in 24 hours. However, the amount of load shedding increases slightly in summer and during any natural disaster.

What percentage of people in this area use internet? Who uses the Internet more and what is the purpose of using internet?

The rate of internet usage is highest among young people. Almost everyone who has a mobile nowadays uses the internet. Many people use YouTube, Facebook, and for talking abroad, talking to family, relatives and communicating for business interests IMO is used mostly.

Name some of the NGOs operating in your area. Tell us what programs these NGOs run. Discuss in detail how much the people of the area are involved with the NGO and for what reason. What kind of organization is working / has worked in the past to raise awareness about environmental pollution?

Several NGOs operate in their area, but the male members present could not name any NGO. Institutions mainly conduct loan activities. No NGO has ever worked in this area on environmental pollution.

Accelerating Transport and Trade Connectivity in Eastern South Asia (ACCESS) – Bangladesh Phase 1



Picture: FGD with Community male near zero point

FGD with Male-2 (Bhomra)

Metadata:

Item type	FGD
Respondent Type	Community Male-2
Date	25/01/2022
Time	10:30 am to 11.40 am
Location	Jahangir Market, Bhomra, Satkhira
Facilitator	Sabbir Ahmed Dhali
Note taker	Md. Redoan Hossain Bhuiyan

Development activities of Burimari Land Port are going to start in your area under Bangladesh Land Port Authority. What do you know about this project? If you know, tell us the details of what you know about the project. (For example, details about when the project will start, about land acquisition, how you know about all these things etc.).

The participants said that they did not know much about the new development activities of the land port authority. However, they anticipate that more land will be acquired for the port and that the size of the port will be increased.

They said that Bhomra land port was established in 1997. After the start, the condition of the port was fragile. In 2013, the government acquired some land for the port and then the port's activities gained some momentum. The port where the port currently operates has three godowns, a cargo loading and unloading area, a testing ground for imported goods and a designated fire service. In 2016, about 30 bighas of land was acquired on the opposite side of the current administrative building of the port. No port activities have started in that place yet.

What are the advantages and disadvantages of the project in the area? Who do you think could be directly affected by the project and who could be indirectly affected? Whose interest do you think is involved in land port development? If any kind of problem arises then what are your comments / suggestions for solving the problem?

The respondents said that the main problem if land is acquired for port needs is that those whose land will be acquired will not get any more land. They said that the main source of our income is land cultivation. We cultivate and eat, our family lives on the crops we get from the land. When the land is gone, we will be economically crippled. Our port is being developed, port is being built on my motherland, it is increasing the reputation of my area, but I am a farmer. I will never get back the land I lost.

With the development of this port, the people of the area will be able to work and eat, which will increase the income opportunities of those who work as laborers. Those among us who have land among our natives will suffer, but outsiders will benefit.

Traders from other big cities like Dhaka, Chattogram are doing business by buying or using the land in our area for their business needs. They are conducting business by purchasing our land or leasing it and setting up offices or godowns. But those of us who are farmers may be getting crops here, we can earn income by farming fish. These lands are our ancestral property. Even if the government acquires our land and pays compensation, we have no interest in that money, because we cannot use that money. At the end of the day, after losing my farming land, I may have to work for 500/600 taka daily.

Another respondent said, "Our main concern is our accommodation. Where would we be if the government took over the land?"

They said they also want the port to be improved, but that it should be improved by saving their locality, their village. There is a lot of traffic jam on the main road in the port area. There are always 3-4 lines of vehicles on the road. Everyone present said that starting work on the project may cause them some difficulties here, the intensity of traffic jam being one of them. Due to the traffic jam, all cargo vehicles are parked on the road. This results in severe difficulty in movement of common people and wastage of time. Kids can't get to school on time. Due to the traffic jam, there is often no way to get to Satkhira fast with a patient.

What will be the impact on the women in your area due to the difficulties that may / may not occur as a result of the project? Please provide us with a detailed idea of how safe the environment in your area is for women and children.

There is no difficulty in the movement of women and children in the Bhomra land port area. The difficulties that may arise as a result of the commencement of the project are the same for all, women and children alike. No one does any kind of eve teasing, goon etc. here. Here everyone can move at their own convenience, no problem.

If there have been any incidents of violence / abuse against women in the area before, please tell us about it. Please tell us in detail if there have been any conflicts / conflicts with women workers / women workers groups who have come to work under any project or participated in any work before.

In Bhomra area usually women do not work as laborers in any kind of construction work. Usually women pick up stones lying in the street and sell them in sacks, pick the spoiled onions in the onion yard, work as a cook in a food hotel or clean dishes and help with household chores in the neighborhood. No incidents of violence against women were reported.

In the interest of the project a large number of workers that will come to your area from different districts and stay here in the interest of work. What could be the problem due to workers coming from elsewhere for the purpose of working in the project? What are your comments / suggestions for solving if there is any problem regarding that? What percentage of local people in your area do you think could participate in the project as workers? Provide an idea of the state of child labor in the area. Do you think that women as workers can / will participate in various activities of the project? What is your advice in this regard? Please let us know if there has been any previous worker dissatisfaction, abuse or any kind of untoward incident. (E.g. SEA/SH, Child Labor, Forced Labor, Inconsistencies in Wages or other work opportunities for women workers, etc.)

Respondents said that three thousand, four thousand laborers can be found here to work on any big project, there is no problem in providing labor locally. In addition to the labor employed in various port activities, there are many poor people in the entire Bhomra village who earn their living by working in other shops or businesses. If all these people get a chance to be involved in any port related or large scale project, they will be eager to work. According to them, most of the people who are working as port workers and in other big projects in this area are from Khulna, Jhenaidah, Satkhira Sadar, Kalaroa, Shyamnagar etc. Of these, only 2 out of 100 can be found from Bhomra area. In this case, they said, the main reason why the local people of Bhomra do not get the opportunity to work as construction workers in large projects or construction work is that the contractors from Bhomra do not get any large scale works and such projects/works are generally done by contractors from other areas. Because the Bhomra traders have less financial capacity, they are not able to invest in big projects. Since companies in other areas get projects/works as contractors, in most cases the contractor hires people from his own area as workers.

Workers in this area actually need a place to live, a home, to participate in big projects. They can be accommodated at a designated place. After the completion of the project, the foreign workers will return to their areas, so even if a large number of people arrive temporarily, there will be no problem.

Do women in your area face any obstacles in getting education, engaging in income generating activities, etc.? What is the participation rate / opportunity of women in local government and other government organizations? What kind of income-generating work do widows / divorced women usually engage in to support their families? Do they have the opportunity to earn enough?

Women in this area do not face any obstacle in education. Women usually study up to SSC or HSC. Most of the women manage the household chores. Women participate in elections for the position of ward member of local government. Abandoned/ divorced women, widows, and even many married women work in stone picking and onion fields.

Do men and women enjoy the wealth they deserve in the distribution of wealth and land in your area? What is the ratio of female land owner to male land owner in this area?

Women get a share of the father's wealth and if a woman is given wealth by her husband then the property is owned by that woman.

Is there a practice of child marriage in the area? If so, what is the percentage of child marriage? What are the causes of child marriage? Is there a dowry system in marriage? Please give us a detailed idea about all these.

Thanks to the efforts of UNO, local upazila chairman, union chairman and members, the rate of child marriage in the area has come down to a great extent at present. Even in the last 4/5 years, some child marriages used to happen in secret, but now child marriages do not happen in this area, or even if happens it is very insignificant.

The prevalence of dowry in marriage is also quite low.

What kind of problems do you think might arise if the land is acquired in the interest of the project? Explain the details of the compensation process when an acquisition is made. Does the acquisition create any inconvenient situation especially for women? If you have any previous acquisition experience in your area, discuss it with us. If the acquisition is done, discuss what you think would be better to compensate for the loss.

Our main objection is to acquire a place to live. If vacant arable land is acquired on either side of our village then our homestead land survives the loss. We have been providing the same views on land acquisition for project needs from the very beginning.

Are there any indigenous / ethnic groups living in the project area? If so, what kind of problems might they have due to the project? Tell us your opinions / suggestions to solve that problem.

There is no ethnic group living in the project area.

To whom / where will you go to resolve any grievances / problems arising out of the project? Do you know if there is any effective committee / arrangement in resolving the complaint? If so, tell us about the working style of that committee. (E.g., whether there should be a committee, who should have this committee, what kind of work should be done, etc?)

To solve any problem related to the project, there is a port officer, there is a secretary of the port workers union, as well as a president. In addition to this, if any serious problem needs to be solved, the local UP chairman, UP member can also take their cooperation.

Do you think any special aspect should be taken into consideration while using different resources/ materials used in the project (such as fuel, gas, water, sand, stone, road construction raw material etc.)? Do you think that using the above mentioned resources/ materials can cause environmental pollution? If so, what are the steps that can be taken to prevent environmental pollution? Any equipment, machinery, vehicle etc. used in the project can be kept within a certain boundary. Then the construction materials will not be neglected, and the movement of local people will be less of a problem.

Will the project have any impact on roads, environment and canals / rivers? What kind of impact can it have? What are your comments / suggestions for problem solving?

They think that any canal / river in the area is less likely to be damaged due to the project. However, they think that traffic congestion can be a big problem for the project work here. In this case, they suggest that at least 4 km long 6-lane road from Zero Point to reduce traffic congestion. In addition, due to the lack of drainage system in the port area, the water inside the port moves to the main road and waterlogging and heavy mud create problems for the movement of people. This problem may be exacerbated when project work begins.

Do you think any school / college / madrasa / cultural heritage / historical place in your area will be affected by the impact of this project? What is your advice on how to avoid or compensate if something like this happens?

Rashida Begum Secondary School and Bhomra Government Primary School could be affected under the proposed area of the project, they said.

Do you think that the project will damage the religious institutions and historical sites in the area adjacent to the project? What are your comments / suggestions for solving such problems?

They said the project was not likely to damage any local religious institutions or historical sites.

Explain in detail the state of healthcare system in your area. (E.g. the type of health care providers in the area, whether they have adequate manpower, adequate medicine or medical equipment, what type of organization you usually visit, etc?)

Respondents said the state of the medical system in their area is fragile. There is no doctor in this area to provide medical treatment to anyone who is ill. People here are usually 16 km in need of treatment. He went to Satkhira district headquarters for treatment. There is a 10-bed health complex but no doctor sits there. Occasionally a female health worker comes. Another respondent said, about 3 km from here. Far away, there is a community clinic called Baitekhali. But the people of Bhomra almost do not go there because the road to the area is very bad, dirt road, no vehicles want to go there.

There are 7/8 local village doctors from whom they treat fever, cough and pain. There is a community clinic in Laxmidari village but very little government medicine is provided compared to the demand. For example, if someone needs ten tablets, the person is given two tablets from the community clinic. The remaining 6 tablets have to be bought and consumed from the local pharmacy. People in need of serious treatment go to Satkhira, Khulna or Dhaka.

Give an idea about the existing educational institutions in your area. (E.g., number of primary, secondary, higher secondary education institutions, your satisfaction with the quality of education offered in educational institutions / infrastructural condition of educational institutions, scholarship system, etc.)

There is a high school and a primary school in the area, and a few madrassas. There is no college. The standard of education here is average and the rate of higher education is low. They are not satisfied with the quality of education, and they feel that the administrative focus on improving the quality of education in this area is quite inadequate compared to other areas.

Which media can be most effective in getting any information about the project to the masses? (E.g. miking, leaflets, magazines, etc.)

When asked about the most effective means of getting information about the project, they mentioned the port authorities.

How is the communication system in your area? Is there a road that breaks or disrupts travel? Is there enough road? If not, where is the new road needed? What type of vehicle is used as means of communication in your area?

According to the respondents, the condition of roads in their area is not good. They have heard that the highway in front of the port will be made 4 lanes in future. They said a bypass road at least 20 feet wide should be constructed for the movement of common people in the area. Because when there is a traffic jam on both sides of the main road in front of the port, there is no place to go on that road even with a bicycle. The parents of the local school-going children take the children to the school and wait there and return home with them when the school closes because of the traffic jams. Accidents and casualties have also occurred due to the explosion of the wheel of stone carrying heavy trucks.

The main problem in this area is traffic congestion. Due to the extra traffic jam, ambulances carrying patients often avoid the main road for another 5/6 km. and then catches the main road to Satkhira.

Since there is a lot of freight trucks / vehicles plying in the port area, do you have any problem with this? How is the safety of travel? For example, whether there is any theft at night? If yes, in which point or area such incidents happens mostly? What is your advice to solve such problems?

We do not have thieves, robbers, snatchers; such incidents have been stopped for decades. At least in our village and 2-3 other nearby villages there is no such incident. There may be some unsafe environment in the area called Satkani. Here you can move around with 10 lakh cash in your pocket. Wherever you leave your motorcycle, you will find your motorcycle at the same place the next day.

One of the respondents said that such an incident took place in 2007 or 2008. He said that after a representative of an Indian company came out of the bank with 12 lakh taka, the money was snatched from him using a pistol.

What is the type of land in the project area (mouza area of the project) (one crop / two crop)? What crops are usually produced on the land? What kind of crop is produced in which season / month? If a land does not produce any crop all year round, then what is the use of this land? When is the land vacant? Are fallow / vacant lands used for work?

Most of the lands here produce one or two crops. Many people cultivate various freshwater fish in the land. Usually no land in the area is fallow.

What is the type of ownership of the trees that can be seen on the side of the road? How are these trees sold? Who gets the money if sold? What kind of trees do you usually have in your area? How the price of the tree is determined / at what price is it bought and sold?

Mahogany, coconut, date palm, betel nut etc. trees are more common in this area. All the trees on the highway belong to the Forest Department. There are no privately owned trees. If the roadside trees are sold, the forest department takes that money.

Give ideas about the value of different types of land in your area (dwelling, cultivable land, fallow land, usable / cultivable ponds, unused ponds, etc.).

The participants in the discussion said that there is usually no fallow land in their area, crops are cultivated in all the lands. Paddy, jute, mustard, potato, wheat, vegetables are all cultivated. Compared to the past, the cultivation of different types of crops is less now because many people now cultivate fish after cultivating one or two seasons of crops on the land. The growing trend of fish farming in the crop lands is also considered by some to be detrimental to the crop production in the area. Homestead

land is bought and sold for around 5 lakh taka per decimal, crop land for 40 thousand to 60 thousand per decimal, and usable ponds for around 2 lakh taka per decimal.

If there are ponds / lakes in this area, for what purpose are they used? Is fish farmed in the ponds throughout the year? What fish is farmed? What is the price of fish?

The locals bathe in the ponds, some of them cultivate fish. Apart from Rui, Mrigel and Saul, other carp species are also cultivated. Those who cultivate fish commercially cultivate fish all year round. However, the number of such ponds may be a few.

What is the percentage of mobile usage of women and men in this area?

Everyone in the area has a mobile. Just kids don't use mobiles and that's true. There is no home where there is no mobile.

What percentage of households in this area have electricity connection? Describe the current load shedding situation in the area.

Almost all the houses have electricity connection. There is always electricity. If the line has to be closed for any reason, it is informed by miking in advance. Sometimes the power goes off for 2-3 minutes. Earlier there was load shedding for about 7-8 hours.

What percentage of people in this area use internet? Who uses the Internet more and what is the purpose of using internet?

About 50% of the people in the area use the Internet. Usually people mostly use the internet for entertainment.

Name some of the NGOs operating in your area. Tell us what programs these NGOs run. Discuss in detail how much the people of the area are involved with the NGO and for what reason. What kind of organization is working / has worked in the past to raise awareness about environmental pollution?

Here all the NGOs work with loans. Does no social work. NGOs like Asha, BRAC, Addeen, Ideal, Sanmun, Bushra etc. run their activities in this area.



Picture: FGD with Community Male (2)

FGD with Female (Bhomra)

Metadata:

Item type	FGD
Respondent Type	Community Female
Date	26/01/22
Time	4:15 pm to 5:30 pm
Location	Golam Eazuddin's house, Majherpara, Lakshmidari, North side of Bhomra zero
	point, Sadar, Satkhira
Facilitator	Sabbir Ahmed Dhali
Note taker	Md. Redoan Hossain Bhuiyan

Development activities of Burimari Land Port are going to start in your area under Bangladesh Land Port Authority. What do you know about this project? If you know, tell us the details of what you know about the project. (For example, details about when the project will start, about land acquisition, how you know about all these things etc.)

Participants in the discussion said they did not know anything about the project. However, since the beginning of the environmental and socio-economic survey of the ACCESS project, people have known something.

What are the advantages and disadvantages of the project in the area? Who do you think could be directly affected by the project and who could be indirectly affected? Whose interest do you think is involved in land port development? If any kind of problem arises then what are your comments / suggestions for solving the problem?

When they were asked about the advantages and disadvantages of the project, the women participants said that if the houses were acquired for the work of the project, those people would suffer the most. People from outside for the project work will actually bring problems, because all these workers will leave excrement wherever they go. They further said that as there is no toilet in the present port, the workers who come to the port even leave the stool in their backyard. Some of the participants in the discussion said, "We will not have any problem if the government do not acquire our homes." If the government acquires the land of this community to increase the size of the port, they will be in trouble. Homesteads like these are not readily available, so they will be in danger if the land is acquired. Besides, no one has said anything about the benefits of the project.

What will be the impact on the women in your area due to the difficulties that may / may not occur as a result of the project? Please provide us with a detailed idea of how safe the environment in your area is for women and children.

Once the project starts, the movement of outsiders across the area may increase, which may hinder their movement. "We don't have a walled house here. Outsiders can move around at any time. It's also a security issue." Moreover, women may be harassed by workers from different places. They said that due to the large number of vehicles coming for the work of the project, there is a possibility of increasing the risk on the road.

If there have been any incidents of violence / abuse against women in the area before, please tell us about it. Please tell us in detail if there have been any conflicts / conflicts with women workers / women workers groups who have come to work under any project or participated in any work before.

Participants in the discussion said that except for a few isolated incidents, there were no incidents of violence or abuse against women in the area. They said they did not know if the women of the area had worked as laborers in any project before. However, women work in the godown of imported onion, ginger, garlic etc. in the port. Some also work as cleaners at the port. But never before has there been such a thing as conflict.

In the interest of the project a large number of workers that will come to your area from different districts and stay here in the interest of work. What could be the problem due to workers coming from elsewhere for the purpose of working in the project? What are your comments / suggestions for solving if there is any problem regarding that? What percentage of local people in your area do you think could participate in the project as workers? Provide an idea of the state of child labor in the area. Do you think that women as workers can / will participate in various activities of the project? What is your advice in this regard? Please let us know if there has been any previous worker dissatisfaction, abuse or any kind of untoward incident. (E.g. SEA/SH, Child Labor, Forced Labor, Inconsistencies in Wages or other work opportunities for women workers, etc.)

According to them, it is better to employ locals as workers in the project. They said that the construction company usually brings workers from other areas as laborers for any kind of work in the port where the local workers do not get any job opportunities. According to the respondents, the locals should be given job opportunities according to their skills.

They said child labor was not seen in the area. However, children of financially indigent families work in godowns of imported goods. Some of them run their families in vans.

Everyone present said that they had no idea who would be able to resolve any conflict or dissatisfaction among the workers involved in the project.

Do women in your area face any obstacles in getting education, engaging in income generating activities, etc.? What is the participation rate / opportunity of women in local government and other government organizations? What kind of income-generating work do widows / divorced women usually engage in to support their families? Do they have the opportunity to earn enough?

In response, they said, there is no barrier for women to be involved in income-generating work. Many of the educated women are involved in some local private organizations. Some work in the godown of imported goods. There are some women who pick up stones left behind by trucks and sell them. Most of the widows and abandoned women in the area make a living from this profession.

Do men and women enjoy the wealth they deserve in the distribution of wealth and land in your area? What is the ratio of female land owner to male land owner in this area?

Regarding the distribution of wealth or land ownership, they said that there was some reluctance among the men of the family to explain to the majority of the women in the area their due assets. In most cases the men of the family enjoy more wealth, in rare cases the woman is given a share or equal amount of her due wealth. They said that about 80 percent of the land is owned by men.

Is there a practice of child marriage in the area? If so, what is the percentage of child marriage? What are the causes of child marriage? Is there a dowry system in marriage? Please give us a detailed idea about all these.

Child marriage used to be a lot but now it has come down a lot. Although there is no direct dowry in marriage, the women / participants said that, the exchange of goods / products / money is done with the consent of both the parties.

What kind of problems do you think might arise if the land is acquired in the interest of the project? Explain the details of the compensation process when an acquisition is made. Does the acquisition create any inconvenient situation especially for women? If you have any previous acquisition experience in your area, discuss it with us. If the acquisition is done, discuss what you think would be better to compensate for the loss.

Regarding the acquisition of land for the project, they objected to the acquisition of privately owned land. Under no circumstances will they leave their homes. They demanded the government to consider acquiring agricultural land excluding residential areas. In case of acquisition, in addition to paying the current market value of the settled land, employment opportunities should be provided to at least one member of the family whose land will be acquired. Some of them said, "It is difficult to get land in this area. So if this land is taken away then we will have no place to go."

Earlier, they had heard that 26/29 bighas of land had been acquired for the port. When the port authorities wanted to acquire land in the area in 2004, all the locals filed a case in the High Court. It took about 5/6 years to settle the case. The High Court ruled in favor of the locals as a result of which the port authorities could not acquire land in the area.

Are there any indigenous / ethnic groups living in the project area? If so, what kind of problems might they have due to the project? Tell us your opinions / suggestions to solve that problem.

Everyone present said that there were no tribes or ethnic groups in the project area

To whom / where will you go to resolve any grievances / problems arising out of the project? Do you know if there is any effective committee / arrangement in resolving the complaint? If so, tell us about the working style of that committee. (E.g., whether there should be a committee, who should have this committee, what kind of work should be done, etc?)

They said they have no idea.

Do you think any special aspect should be taken into consideration while using different resources/ materials used in the project (such as fuel, gas, water, sand, stone, road construction raw material etc.)? Do you think that using the above mentioned resources/ materials can cause environmental pollution? If so, what are the steps that can be taken to prevent environmental pollution?

In response to this question, they said that the raw materials, fuel and other utensils used in the project should be kept in a specific place. One of them said, "Arranging a special place inside the port for storing goods will not be a problem for the locals."

Will the project have any impact on roads, environment and canals / rivers? What kind of impact can it have? What are your comments / suggestions for problem solving?

They said that if the raw material of the project is kept properly, there will be no problem for the environment. Many vehicles will come to work on the project which will cause damage to the road so the road needs to be repaired regularly. Their idea is that there will be no problem with the river/canal.

Do you think any school / college / madrasa / cultural heritage / historical place in your area will be affected by the impact of this project? What is your advice on how to avoid or compensate if something like this happens?

No school-college-madrasa, cultural or traditional institution is likely to be damaged in the project area, but they said it may be difficult for children to go to school during the project work.

Do you think that the project will damage the religious institutions and historical sites in the area adjacent to the project? What are your comments / suggestions for solving such problems?

They said no religious institutions or historical sites would be damaged in the project area.

Explain in detail the state of healthcare system in your area. (E.g. the type of health care providers in the area, whether they have adequate manpower, adequate medicine or medical equipment, what type of organization you usually visit, etc?)

When asked about health services, everyone present said that the condition of health services in this area is very fragile. There is no proper doctor nearby except some local hammer doctors. Any need to go to Satkhira Sadar Hospital. Occasionally there have been cases of patients dying on the way to the hospital due to severe traffic jams. None of the health centers in the area have adequate medical equipment, they said.

Give an idea about the existing educational institutions in your area. (E.g., number of primary, secondary, higher secondary education institutions, your satisfaction with the quality of education offered in educational institutions / infrastructural condition of educational institutions, scholarship system, etc.)

According to them, the educational institutions in the area are Rashida Begum Secondary School and Bhomra Government Primary School. Apart from this there is Mahmudpur School which is located 5/6 km away from here. When asked about the quality of education, they said that the quality of education in these schools is not satisfactory.

Which media can be most effective in getting any information about the project to the masses? (E.g. miking, leaflets, magazines, etc.)

They think that it would be better to go door-to-door to inform the locals about the project.

How is the communication system in your area? Is there a road that breaks or disrupts travel? Is there enough road? If not, where is the new road needed? What type of vehicle is used as means of communication in your area?

According to them, the roads in this area are getting worse day by day than before. The road is not wider than necessary. Moreover, severe traffic jams disrupt the movement. They think that if the road is widened then the number of road accidents can be reduced. They also said that road accidents happen here almost all the time. It can be seen that the truck overturned on the road. At present the repair work of Bhomra Zero Point main road is going on, but the government work is not done properly. As repairs began on one side of the road and keep moving towards another point, the road's situation worsened again on the side where the work began. Due to lack of regular water spraying in the streets, there is a lot of dust in the air which causes respiratory problems.

Since there is a lot of freight trucks / vehicles plying in the port area, do you have any problem with this? How is the safety of travel? For example, whether there is any theft at night? If yes, in which point or area such incidents happens mostly? What is your advice to solve such problems?

There is no problem with security in the area, and women do not have to face any difficulty in moving.

What is the type of land in the project area (mouza area of the project) (one crop / two crop)? What crops are usually produced on the land? What kind of crop is produced in which season / month? If a land does not produce any crop all year round, then what is the use of this land? When is the land vacant? Are fallow / vacant lands used for work?

According to them, the project area has residential land, one crop, two crop lands. Paddy is usually cultivated in all these lands.

What is the type of ownership of the trees that can be seen on the side of the road? How are these trees sold? Who gets the money if sold? What kind of trees do you usually have in your area? How the price of the tree is determined / at what price is it bought and sold?

They said that mahogany, mango and date trees are more common in this area. They said they have no idea how roadside trees are sold.

Give ideas about the value of different types of land in your area (dwelling, cultivable land, fallow land, usable / cultivable ponds, unused ponds, etc.).

Respondents said they could not provide any idea about the value of the land.

If there are ponds / lakes in this area, for what purpose are they used? Is fish farmed in the ponds throughout the year? What fish is farmed? What is the price of fish?

They said that almost all the ponds in the area are used for fish farming. Rui, tilapia, carp are more cultivated. The price of fish is determined by size. Carp is sold at 400/500 taka per kg.

What is the percentage of mobile usage of women and men in this area?

None of them could say the percentage of mobile usage of women and men. However, approximately 60% of males and 40% of females are mentioned.

What percentage of households in this area have electricity connection? Describe the current load shedding situation in the area.

They said that all the houses in the area have electricity connection. However, sometimes there is load shedding. They said that on an average, there is 18/20 hours of power supply per day.

What percentage of people in this area use internet? Who uses the Internet more and what is the purpose of using internet?

When asked about internet usage, they said that almost everyone who has a smartphone uses the internet and uses facebook-youtube etc. They also said that the government uses internet for various purposes including admission in various schools and colleges.

Name some of the NGOs operating in your area. Tell us what programs these NGOs run. Discuss in detail how much the people of the area are involved with the NGO and for what reason. What kind of organization is working / has worked in the past to raise awareness about environmental pollution?

They said that some microfinance institutions like BRAC, ASA etc. are giving high interest loans in this area.



Picture: FGD with Female, Lakshmidari majherpara, Bhomra, Satkhira

FGD with Community elite persons (Bhomra)

Item type	FGD
Respondent Type	Community Elite Person, Bhomra
Date	24/01/22
Time	4:45 pm to 6:00 pm
Location	Tower mor, Purbo para Jam E Masque, Bhomra
Facilitator	Sabbir Ahmed Dhali
Note taker	Md. Redowan Hossain Bhuiyan

Metadata:

Development activities of Land Port is going to start in your area under Bangladesh Land Port Authority. What do you know about this project? If you know, tell us the details of what you know about the project. (For example, details about when the project will start, about land acquisition, how you know about all these things etc.)

At the outset of the discussion, everyone present was asked if they had heard of any port projects. Everyone present at the discussion said they had never heard of it before.

What are the advantages and disadvantages of the project in the area? Who do you think could be directly affected by the project and who could be indirectly affected? Whose interest do you think is involved in land port development? If any kind of problem arises then what are your comments / suggestions for solving the problem?

Asked about the advantages and disadvantages of this project, the respondents said that because of the development of the port we may have to loose some land of our own but considering the socioeconomic condition of the country we are willing to give it but we have to keep an eye on the land acquisition of such project.

Besides, the major problem is that the drainage system in the project area is very bad. The drainage system of the port area is so bad that it pollutes the environment of the surrounding villages. Everyone present said that we are not against the development, but the khas places near our port area where the access water of the port area would have flowed out, are blocked now and because of that there is water logging in the surrounding villages.

They further said that due to the vehicles plying in the port, the accumulated dust on the roads is blown away in the air and the dust layer falls and all the crops of the surrounding crop lands are destroyed. In this case, if the road is well done, then the amount of dust can be reduced a lot.

Moreover, due to the lack of a specific truck terminal, the line of trucks standing on the road creates severe traffic jams and wastes people's time.

The environment may get worse when more vehicles carrying different cargoes enter the port while development work is in progress. In this context, they said that we all want the development of the socio-economic condition of the country, but in doing so, we have to ensure that the environment or the people are not harmed and therefore we have to work in a systematic manner.

Those whose land will be acquired in the implementation of the project will face more problems because they will lose their place of residence or they will lose their cultivable land. On the contrary, it will be seen that as a result of the development of the port, the traders will be able to improve their business conditions, increase their income, they will be more profitable.

What will be the impact on the women in your area due to the difficulties that may / may not occur as a result of the project? Please provide us with a detailed idea of how safe the environment in your area is for women and children.

The project will not have any specific impact on women and children. The temporary inconvenience for the project work in the area will increase the suffering of the entire community.

If there have been any incidents of violence / abuse against women in the area before, please tell us about it. Please tell us in detail if there have been any conflicts / conflicts with women workers / women workers groups who have come to work under any project or participated in any work before.

As laborers in this area, women work inside the parking lot for sweeping, picking onions, sewing sacks, etc. There were no incidents of harassment against women.

In the interest of the project a large number of workers that will come to your area from different districts and stay here in the interest of work. What could be the problem due to workers coming from elsewhere for the purpose of working in the project? What are your comments / suggestions for solving if there is any problem regarding that? What percentage of local people in your area do you think could participate in the project as workers? Provide an idea of the state of child labor in the area. Do you think that women as workers can / will participate in various activities of the project? What is your advice in this regard? Please let us know if there has been any previous worker dissatisfaction, abuse or any kind of untoward incident. (E.g. SEA/SH, Child Labor, Forced Labor, Inconsistencies in Wages or other work opportunities for women workers, etc.)

Everyone said that the contractors bring workers from their convenient places for big projects. Such as: Bhomra, Laxmidari, Padma Shakhra, Srirampur, Gayeshpur, Nobad kati, Chaubaria, Howarda these villages of this union. Apart from this, Alipur, Mahmudpur, Harukhali, Gangnia, Ghuna are all villages inside Satkhira district.

There is often a quarrel between the workers, but it does not go to the faction. Maybe there is an argument, but the workers have a leader, they settle that conflict. Again, many times local UP members settle the matter. However, there is no serious conflict.

It cannot be said that there is no child labor at all. There are some. Children do small things. Children from poor families are more into do these things as schools are closed due to corona. This has increased the rate of dropping out of school.

Do women in your area face any obstacles in getting education, engaging in income generating activities, etc.? What is the participation rate / opportunity of women in local government and other government organizations? What kind of income-generating work do widows / divorced women usually engage in to support their families? Do they have the opportunity to earn enough?

If a woman in a family wants to get education, then there is no barrier in her case. Many widows work as laborers in godowns.

Do men and women enjoy the wealth they deserve in the distribution of wealth and land in your area? What is the ratio of female land owner to male land owner in this area?

How much wealth a woman will get is a matter of family decision. Usually women get their due share of wealth. However, they think that the proportion of male land owners in the area is higher.

Is there a practice of child marriage in the area? If so, what is the percentage of child marriage? What are the causes of child marriage? Is there a dowry system in marriage? Please give us a detailed idea about all these.

It cannot be said that child marriages do not take place in this area at all, but its rate has gradually come down a lot. Less than 10%. Members are very careful about this. Even then, many go to court on their own and get married. In that case no one has to do anything.

What kind of problems do you think might arise if the land is acquired in the interest of the project? Explain the details of the compensation process when an acquisition is made. Does the acquisition create any inconvenient situation especially for women? If you have any previous acquisition experience in your area, discuss it with us. If the acquisition is done, discuss what you think would be better to compensate for the loss.

There is no problem in acquiring land in the interest of any work of the government. Already 8 acres of land has been acquired for port needs. Asked about the value of the land, they said they had no idea.

However, they heard that the price was 4 lakh per decimal. 3 times the value of each decimal has been paid. Not all of those whose land has been acquired have yet received compensation, with some remaining.

When asked f there is any grievance about the project, who will solve it or if there is any grievance, how it will be resolved, they said, MP, Minister or district level leaders are involved in such projects. Complaints can be lodged at appropriate places accordingly.

Are there any indigenous / ethnic groups living in the project area? If so, what kind of problems might they have due to the project? Tell us your opinions / suggestions to solve that problem.

No indigenous/ ehtnic groups live in the project area.

To whom / where will you go to resolve any grievances / problems arising out of the project? Do you know if there is any effective committee / arrangement in resolving the complaint? If so, tell us about the working style of that committee. (E.g., whether there should be a committee, who should have this committee, what kind of work should be done, etc?)

Port authorities can be contacted if any complaints need to be made in the project area.

Do you think any special aspect should be taken into consideration while using different resources/ materials used in the project (such as fuel, gas, water, sand, stone, road construction raw material etc.)? Do you think that using the above mentioned resources/ materials can cause environmental pollution? If so, what are the steps that can be taken to prevent environmental pollution?

It would be better to keep resources/ materials within a boundary inside the project area.

Will the project have any impact on roads, environment and canals / rivers? What kind of impact can it have? What are your comments / suggestions for problem solving?

There will be no impact on any canal / river by the project work.

Do you think any school / college / madrasa / cultural heritage / historical place in your area will be affected by the impact of this project? What is your advice on how to avoid or compensate if something like this happens?

Bhomra Government Primary School in the area is likely to be affected

Do you think that the project will damage the religious institutions and historical sites in the area adjacent to the project? What are your comments / suggestions for solving such problems?

No such organization is likely to be affected.

Explain in detail the state of healthcare system in your area. (E.g. the type of health care providers in the area, whether they have adequate manpower, adequate medicine or medical equipment, what type of organization you usually visit, etc?)

To get medical services, one has to rely on Satkhira Medical, Khulna Medical or Dhaka. The medical system in this area is not very convenient. People seek treatment for common ailments from a few local village doctors and pharmacy.

Give an idea about the existing educational institutions in your area. (E.g., number of primary, secondary, higher secondary education institutions, your satisfaction with the quality of education offered in educational institutions / infrastructural condition of educational institutions, scholarship system, etc.)

In this area there are two primary schools in ward number 5 and one primary school in ward number 6. There is no primary school in ward 4. There is a high school in ward 4. There are no colleges in this area. There is an Ebtedayi Madrasa in Ward No. 3. 60% women and 40% men receive education in the area. In the case of men, after receiving education, most of them starts job as a teacher and many of them joins the army as soldiers. But in the case of women, most of them get married. 5% of women are employed.

Which media can be most effective in getting any information about the project to the masses? (E.g. miking, leaflets, magazines, etc.)

They did not say anything about it.

How is the communication system in your area? Is there a road that breaks or disrupts travel? Is there enough road? If not, where is the new road needed? What type of vehicle is used as means of communication in your area?

"We have to use this main road to get to the city," they said. The road was built in 2006 and renovated in 2009. We have been using this broken road since 2009.

During the project work, if the existing bypass road from Fultala junction to Ansar's house is widened it will reduce the traffic problems of the people of the area and also reduce the environmental damage. Because when port vehicles, project goods vehicles and people move on the same road, the pollution on that road increases a lot and we have to face many problems while moving on that road.

Since there is a lot of freight trucks / vehicles plying in the port area, do you have any problem with this? How is the safety of travel? For example, whether there is any theft at night? If yes, in which point or area such incidents happens mostly? What is your advice to solve such problems?

From this point of view, this area can be called peaceful because the security system is very good. Because there is a BGB camp here. BGB patrols all the time, there is no snatching, no robbery.

What is the type of land in the project area (mouza area of the project) (one crop / two crop)? What crops are usually produced on the land? What kind of crop is produced in which season / month? If a land does not produce any crop all year round, then what is the use of this land? When is the land vacant? Are fallow / vacant lands used for work?

The land of the area is mainly used for paddy and fish farming.

What is the type of ownership of the trees that can be seen on the side of the road? How are these trees sold? Who gets the money if sold? What kind of trees do you usually have in your area? How the price of the tree is determined / at what price is it bought and sold?

Mahogany, coconut, raintree are the most common trees in the area. The value of a tree is determined by its size.

Give ideas about the value of different types of land in your area (dwelling, cultivable land, fallow land, usable / cultivable ponds, unused ponds, etc.).

Homestead land 7/8 lac taka, single crop land 40 thousand, two-crop 60 thousand, commercial space 10 lakh to 12 lakh taka, pond 1 / 1.5 lakh taka.

If there are ponds / lakes in this area, for what purpose are they used? Is fish farmed in the ponds throughout the year? What fish is farmed? What is the price of fish?

The ponds in this area are all used for fish farming and bathing. In this area Rui, Katal, Big Head, Mrigel, Lobster are cultivated.

What is the percentage of mobile usage of women and men in this area?

About 95% of the people in the area use mobile phones

What percentage of households in this area have electricity connection? Describe the current load shedding situation in the area.

Regarding electricity connection, everyone said that more than 85% of the houses have electricity connection. There is electricity all the time. In winter, there is no power outage even for half an hour out of 24 hours. In summer season, load shedding may take one to one and half hours.

What percentage of people in this area use internet? Who uses the Internet more and what is the purpose of using internet?

Internet usage rate is 75 percent. Asked who the internet users are, they said that the young generation uses more. Adolescents use free fire games, Facebook, YouTube.

Name some of the NGOs operating in your area. Tell us what programs these NGOs run. Discuss in detail how much the people of the area are involved with the NGO and for what reason. What kind of organization is working / has worked in the past to raise awareness about environmental pollution?

There are many NGOs in this area like Barsha, BRAC, ASA, Ideal, Rick, Gonomukhi etc. These NGOs operate credit and savings program. No NGO works on environment in this area.



Picture: FGD with Community Elite Person, Bhomra

FGD with C&F Association and Port Labor Association Representative (Bhomra)

Item type	FGD
Respondent Type	C&F Association and Port Labor Association Representative, Bhomra
Date	24/01/22
Time	8:00 pm to 10:00 pm
Location	Labor Association Office
Facilitator	Sabbir Ahmed Dhali
Note taker	Md. Redowan Hossain Bhuiyan

Metadata:

Land port development activities are going to start in your area under Bangladesh Land Port Authority. Tell us the details of what you know about this project. (Tell us in detail about the start time of the project, about the land acquisition, how you know.)

No such survey has been done before. However, they estimate that there will be some more development work in the port. Bhomra Land Port was established in 1996. There are 38 listed products approved for import and export. They said that due to lack of proper infrastructure, import and export of all listed goods has not started yet. At present 20-25 items are imported and exported. Notable among these are onion, chilli, ginger, cumin, agarbati, wheat, rice, garlic, stone and various fruits. A total of 72 types of fruits enter through this port. About 500 cargo vehicles pass through this port daily on an average.

Is your income or livelihood involved in any way with the land port? If so, give us a detailed idea of how.

According to the respondents, many people make a living directly and indirectly around this port. There are about 5,800 port workers. People from seven districts work around this port. Some of them work as laborers, some as import or export business, some as buyers of different imported products, shopkeepers of different types of products, C&F representatives etc. Approximately twenty thousand people make a living around the port.

What are the occupations usually workers in your area are associated with? Are there any specific types of work / occupation for men and women working as laborers?

The average wage of those who are working as laborers in various works related to the port is 200-300 taka. Apart from the workers belonging to the Port Workers Union, some women workers work indirectly in the port area. Many women who are members of relatively less affluent families work in various godowns in the port area, while others work as sweepers in the godowns. For example, the work of sorting spoiled onions is one of them.

Are there any organizations or unions in your area that work to protect the interests or rights of workers? If so, what is its organizational structure? Explain in detail what these organizations do.

They said there is no special organization working to protect workers' interests or rights. They have a total of four Port Workers Associations. These four associations belong to two mother organizations. The mother organization is the C&F Association of Bhomra Land Port. The port is largely controlled by them, and other organizations operate under the umbrella of these two parent organizations. There are 194 members of the mother organization.

There are a total of four workers' associations at Bhomra land port. A total of more than five thousand workers work under four associations. One is Port Godown Handling Workers Association, registration number-1159; the second is the Port Handling Workers Association, registration number-1155; the third is the Market Handling Workers Association, registration number-1122, the fourth is another Port Handling Workers Association, registration number-1974.

Associations work on issues such as fair wages for workers, distribution of labor, and so on. Bhomra Port has more than 5,000 workers, all of whom belong to the four organizations mentioned. No one

else can be involved in any kind of work. Officials of the unions fix all the issues like loading and unloading of vehicles, unloading of goods in the godown, serial maintenance etc.

The association bears the cost of any accident admitted to the workplace by a member of the association. Respondents said that neither the port authorities nor any other organization except the workers' association stood by to help the workers.

If a worker dies while doing port related work, the association pays a one-time payment of BDT 50,000 to the family of the deceased worker. Attempts are also made by other organizations to provide some assistance. In addition, if there is an accident related to any work related to a labor port, a large amount of assistance is given by different organizations. And if someone dies a natural death, his family is paid a lump sum of BDT 10,000.

Do you know what labor law is? If you know, say so.

By labor law, they understand protecting the interests of workers, not involving some one as labor under the age of 18, arranging for their treatment, etc. However, they do not have any guidelines regarding labor law. They make decisions in consultation with the C&F owner about the work that is risky.

In the interest of the project there is a large section of workers who will come to your area from different districts and stay here for the sake of work. What could be the problem due to workers coming from elsewhere in the project? What are your comments / suggestions for solving this problem? What percentage of local people in your area do you think could participate in the project as workers? Provide an idea of the state of child labor in the area. Do you think that women as workers can / will participate in various activities of the project? What is your advice in this regard? Please let us know if there has been any previous worker dissatisfaction, abuse or any kind of untoward incident. (SEA/SH, Child Labor, Forced Labor, Inequality in Wages or Other Job Opportunities for Women Workers, etc.)

Respondents said that in a large project, the contractor usually hires only those whom he thinks are good. In their area, people from Rangpur and Jhenaidah are seen working as laborers. They could not say anything beyond that.

Respondents said that if local people are given the opportunity to work as laborers in any project related to the port, then it will bring benefits in the interest of the project. Because the local workers will be more careful in the development of their own area. Moreover, there are many poor families in the area who would benefit if given the opportunity to work on the project. But contractors usually hire workers from their own area.

There is not enough accommodation for foreigners. Indian drivers and their helpers, for example, usually stay in their cars and cook and eat there. However, there should be some restrictions on their free movement, especially in the current Corona situation, which is quite risky for spreading the virus.

Is there any possibility of conflict between local workers and workers from other areas? If so, what kind? Whether any policy is followed in conflict resolution?

They said there is no possibility of any conflict between local workers and workers from other areas. Even if there is a minor problem, it can be resolved by discussing among ourselves.

What kind of conditions / contracts do you think are needed when hiring workers? If so, what are the terms / agreements? Let us know your views on whether the terms / contracts of the workers hired for the project are being implemented. (Interviewer: Recruitment period, working hours, salary, leave, other benefits etc.)

When asked about the terms and conditions required for hiring workers for the project, they said they do not have the right idea. They think that the project contractor will be able to provide accurate information in this regard.

What kind of measures do you think are needed to ensure the safety of the workers in the project? (Interviewer: Helmet use, shoe use, machinery use, etc.)

They said that there is no provision of safety in the workplace of the workers working in the port area. "We have not made any progress in requesting the necessary security measures in the context of the port, I don't think so, our advice will be taken seriously for those who will come here as workers in the project," one respondent said.

Asked about the safety situation at the port workers' workplace, they said there are no toilets, bathrooms or other ancillary health services for the workers. There is no public toilet. A worker is exposed to various toxins while working here. There is no scope for a worker to take a bath after finishing his work. In addition to the various port workers, many transport workers from both India and Bangladesh arrive here, for whom there is no availability of clean food, water or resting place. There is no provision for workers to keep personal bicycles and other personal belongings. There are no separate bicycle stands where workers can keep their own bicycles, and in many cases bicycles are being damaged by cargo vehicles. In a word, there is no government service system for any of the people or organizations working here, not just for the workers. A Medical Team is needed here on an emergency basis.

There is no sprinkler system in the port and adjoining areas. As a result, a lot of dust appears here during the dry season. And due to the lack of proper drainage system, there is a lot of mud inside and outside the port during the rainy season. Due to this many people suffer from various itching or skin diseases.

Some of the imported products come in powdered nature with toxic chemicals. When this product is unloaded, it mixes with the air and enters the body of the workers through inhalation and as a result many workers get lung problems or cancer. Many die prematurely. Toxins can be seen coming out while sneezing or coughing. Even if you wear a simple mask, this toxic powder can enter the human body. Because of this many people are suffering from asthma.

The government may not be able to solve all the problems. But at least with medical help, the health risk can be reduced. It is very important for the port workers to have first aid. A medical team and an ambulance are needed here. If a worker gets into an accident while going to work, he needs to be rushed to hospital.

Traffic congestion is one of the major problems here. Due to the traffic jam, it takes a long time to get to Satkhira or Khulna Hospital from here, which further deteriorates the physical condition of the sick or injured workers.

Every month one to one and a half lakh taka has to be spent on medical treatment for the workers. But the labor association has a monthly income of only 50 to 60 thousand taka.

When unloading large marble stone tiles, there is a lot of rubbish in them, along with broken glass pieces. Workers are often injured when they go to unload these big tiles. There is no crane in the port for unloading such heavy goods.

When cotton is imported from India by truck, the lot of that heavy cotton is put on the heads of workers. A load of cotton weighs about 150 to 200 kg. One worker carries an incredibly heavy load on his head and carries it to another truck. Many times when walking with a heavy load on their head, the workers lose their balance and fall down and get injured under the pressure of heavy load. Moreover, the build quality of Indian freight trucks is very low. Many a times while walking on the truck with heavy load on the head, the legs of the workers get broken and the body of the truck carrier breaks and the workers get seriously injured.

Other ports such as Benapole have cranes for unloading heavy cargo. There is no crane. Here the workers are working at the risk of their lives.

Please tell us in detail if there have been any conflicts / conflicts with women workers / women workers groups who have come to work under any project or participated in any work before.

It is learned that women workers have never worked under any project before. However, none of the women working in the godowns adjacent to the port were ever treated unfairly or inconsistently.

To whom / where will the workers go to resolve any grievances / problems arising among the workers involved in the project? Give your opinion on a working committee / action in resolving the grievances and how that committee will work. (Whether there should be a committee. Who should this committee be with, what kind of work should be done, etc.)

When it comes to work, there can be arguments between the workers and the employers. In each case, despite obstacles we can scarcely imagine. "Besides, in case of any problem, it is solved by discussing together. Good and evil will be everywhere. In that case, a committee can be formed with all those who will be involved in the project, including the port authorities, contractor representatives, port business representatives, and trade union representatives.

For example, Indian transport workers sometimes argue here. But Indian transport workers are never identified as criminals in solving those problems. Even if they are guilty, but they are not stated to be guilty rather Bhomra laobr union members try to solve it by treating it as their own fault. Because they are guests in our country.

Do you think there is a need to pay special attention to the use of different resources (such as fuel, gas, water, sand, stone, raw materials for road construction, etc.) used in the project? Can the use of the construction materials cause environmental pollution? If so, what are the measures that can be taken to prevent pollution?

As there is a shortage of space in the port, various resources or materials used in the project can be kept by taking privately owned land in lease. Assigning staff for the security of these assets will make sure that no damage occurs and the resources will not be wasted.

All materials to be used in the project such as bricks, sand, cement, rods etc. should be kept in an enclosed area. Since the project is under a contractor, if he is instructed, he will also take care of the maintenance of all assets or materials as per the rules.

Describe the state of healthcare in your area. (What are the names of the health care providers in the area, whether they have adequate manpower, adequate medicine or medical equipment, you usually go to any level of organization to get services etc?)

When asked about the state of health services in the area, the participants said that there is no good medical system in Bhomra. Those who are living here have to go to Satkhira Sadar Hospital for any treatment. If there is no proper treatment system, in many cases one has to go to Khulna or Dhaka. And in most cases, people now go to India for a higher level of medical care than in Bangladesh. The local administration has no importance for the Bhomra health complex.

Since the port area has a lot of cargo trucks / vehicles, do you have any problem with it? How is the safety of travel? For example, whether there is any theft at night? If there is more in any place? What is your advice to solve such problems?

They do not have to deal with any security issues in this area. Although there are no separate security measures in the area adjacent to the port, the area is safe. They think the Benapole port area is relatively uninhabitable. But they consider the Bhomra area quite safe. According to them, the people here are peace loving. There is no tender bidding, no extortion. Everyone is very safe despite not having any particular security enforcement. No one does any harm to others.

What is the type of land in the project area (mouza area of the project) (one crop / two crop)? What crops are usually produced on the land? What kind of crop is produced in which season / month? What is the use of this land if it is not produced all year round? When is the land vacant? Are fallow / vacant lands used? Give ideas about the value of different types of land in your area (dwelling, cultivable land, fallow land, usable / cultivable ponds, unused ponds, etc.)

Respondents stated that they mainly have three crop lands in their area. Paddy, mustard are cultivated. Fish farming is seen more. However, only paddy has been cultivated in this area for the last 5 years. Because after paddy most of the people are giving priority to fish farming. What is your opinion on the need to acquire land for the project?

In terms of land acquisition, most of the respondents think that it is better to acquire vacant land excluding residential areas. Apart from residential areas, there are a lot of space in this area. They said some land has been acquired for the port in recent times. They were all arable land. Thus the loss of people has been reduced. They suggested acquiring land in the Laxmidari area on the north side of the Bhomra land port road, locally known as the `Dantvanga Bil'.

Let us know what kind of initiatives have been taken by the port authorities or local administration in the current Corona situation.

A representative said, "In our area, we have told people to wear masks regularly and have distributed masks. But raising awareness among people is quite challenging. It is seen that a person may be wearing a mask regularly for two days but then he does not pay attention to the issue of wearing the mask again".

Regular miking is being carried out by the port authorities to warn those moving in the port area.

Another respondent said, "When laborers come here to work, it is very difficult for them to work wearing masks. Because they have to do physical work. Because of the masks on their faces, they swell up quickly or cannot breathe properly. Because if you want to do heavy work, you need to breathe properly. But everyone tries to keep themselves safe". Due to the Corona situation, the entire port area is currently on alert. A letter has been issued by the BGB stating that no one will be allowed to enter the area up to 500 yards from Zero Point after 8 pm.



Picture: FGD with C&F and Labor Association Representatives, Bhomra, Satkhira

FGD with Female (Benapole)

Metadata:

Item type	FGD
Respondent Type	Femlale
Date	06/02/22
Time	3:30 pm to 4:30 pm
Location	Mst. Papiya Khatun's house yard, Near terminal gate no. 9, Benapole
	Land port, Boro Anchra, Benapole, Jessore
Facilitator	Sabbir Ahmed Dhali
Note taker	Md. Redowan Hossain Bhuiyan

Development activities of Land Port is going to start in your area under Bangladesh Land Port Authority. What do you know about this project? If you know, tell us the details of what you know about the project. (For example, details about when the project will start, about land acquisition, how you know about all these things etc.

We have heard that land will be acquired for port road. I have heard people say that as much space as 65 feet wide will be acquired here but we want the government to take over the whole place without excluding a few places. Thus we will be freed from miserable life.

What are the advantages and disadvantages of the project in the area? Who do you think could be directly affected by the project and who could be indirectly affected? Whose interest do you think is involved in land port development? If any kind of problem arises then what are your comments / suggestions for solving the problem?

The impact of the project will be of great benefit to those of us who live along the very boundary walls of the port near terminal gate no. 9. Because if this place is acquired in the interest of the project and we are given the opportunity to live somewhere else, then we will be relieved. In the middle of the port walls on both sides, the families living in this community are living an extremely inhuman life.

Moreover, if there is any development in the port, those who are directly connected with the port will be more benefited.

What will be the impact on the women in your area due to the difficulties that may / may not occur as a result of the project? Please provide us with a detailed idea of how safe the environment in your area is for women and children.

When the project starts, it doesn't seem to be a problem for women and children alone. Thus the environment of our area is safe for children and women. But this place is a little less safe for the community that we have here living near the port terminal boundary walls. Being located right next to the unloading terminal of the port, transport workers are always moving around in our locality. Indian truck drivers or their helpers talk badly to women, tease them, abuse them in Hindi language.

If there have been any incidents of violence / abuse against women in the area before, please tell us about it. Please tell us in detail if there have been any conflicts / conflicts with women workers / women workers groups who have come to work under any project or participated in any work before.

No such incident has ever taken place in the area.

In the interest of the project a large number of workers that will come to your area from different districts and stay here in the interest of work. What could be the problem due to workers coming from elsewhere for the purpose of working in the project? What are your comments / suggestions for solving if there is any problem regarding that? What percentage of local people in your area do you think could participate in the project as workers? Provide an idea of the state of child labor in the area. Do you think that women as workers can / will participate in various activities of the project? What is your advice in this regard? Please let us know if there has been any previous worker dissatisfaction, abuse or any kind

of untoward incident (e.g., SEA/SH, Child Labor, Forced Labor, Inconsistencies in Wages or other work opportunities for women workers, etc.)

We can't say much about it. Because all the transport workers who come to Benapole port area and are connected to the port related work stay either in the hotel, or inside the truck, especially the transport workers. They eat at nearby dining hotels. Some people cook their own food, especially most of the Indian truck drivers cook their own food. The women in the area never work as construction workers in any kind of work, but they make a living by working in hotels and other people's houses.

Do women in your area face any obstacles in getting education, engaging in income generating activities, etc.? What is the participation rate / opportunity of women in local government and other government organizations? What kind of income-generating work do widows / divorced women usually engage in to support their families? Do they have the opportunity to earn enough?

The education rate is average. Although the amount of higher education is less, the number of people who have not studied at all is also much less. The number of working women is very low. Many women earn by selling clothes in the neighborhood. Women from relatively poor families do this mainly.

Do men and women enjoy the wealth they deserve in the distribution of wealth and land in your area? What is the ratio of female land owner to male land owner in this area?

Most of the property is owned by men.

Is there a practice of child marriage in the area? If so, what is the percentage of child marriage? What are the causes of child marriage? Is there a dowry system in marriage? Please give us a detailed idea about all these.

Child marriage and dowry is now very low. Dowry is practiced in some families in case of marriage.

What kind of problems do you think might arise if the land is acquired in the interest of the project? Explain the details of the compensation process when an acquisition is made. Does the acquisition create any inconvenient situation especially for women? If you have any previous acquisition experience in your area, discuss it with us. If the acquisition is done, discuss what you think would be better to compensate for the loss.

If our living place is acquired for the needs of the port, it will be very beneficial for us. It would be very good for the people of our community if the government would take over the entire area from terminal gate 9 to the paved road on the other side upto the road that meets to the MP market point or Bot tola point.

Are there any indigenous / ethnic groups living in the project area? If so, what kind of problems might they have due to the project? Tell us your opinions / suggestions to solve that problem.

No tribes / ethnic groups live in the project area.

To whom / where will you go to resolve any grievances / problems arising out of the project? Do you know if there is any effective committee / arrangement in resolving the complaint? If so, tell us about the working style of that committee. (E.g., whether there should be a committee, who should have this committee, what kind of work should be done, etc?)

We cannot say for sure.

Do you think any special aspect should be taken into consideration while using different resources/ materials used in the project (such as fuel, gas, water, sand, stone, road construction raw material etc.)? Do you think that using the above mentioned resources/ materials can cause environmental pollution? If so, what are the steps that can be taken to prevent environmental pollution?

The women participating in the discussion did not say anything in this regard.

Will the project have any impact on roads, environment and canals / rivers? What kind of impact can it have? What are your comments / suggestions for problem solving?

No road, canal / river is likely to be damaged due to the project. However, due to the project, the road adjacent to the unloading terminal gate no. 9 of the port may be damaged.

Do you think any school / college / madrasa / cultural heritage / historical place in your area will be affected by the impact of this project? What is your advice on how to avoid or compensate if something like this happens?

A kindergarten school adjacent to MP Market is likely to be affected by the project.

Do you think that the project will damage the religious institutions and historical sites in the area adjacent to the project? What are your comments / suggestions for solving such problems?

No religious institution or historical site in the area is likely to be damaged due to the project.

Explain in detail the state of healthcare system in your area. (E.g. the type of health care providers in the area, whether they have adequate manpower, adequate medicine or medical equipment, what type of organization you usually visit, etc.?)

People in Benapole area depend on Navaran, Jessore Sadar, Khulna and Dhaka for healthcare. There are no good doctors or arrangements for providing medical services other than the sale of medicines in pharmacies.

Give an idea about the existing educational institutions in your area. (E.g., number of primary, secondary, higher secondary education institutions, your satisfaction with the quality of education offered in educational institutions / infrastructural condition of educational institutions, scholarship system, etc.)

The quality of education in Benapole is not very satisfactory. Many of the students here go to Jessore, Dhaka to get quality education.

Which media can be most effective in getting any information about the project to the masses? (E.g. miking, leaflets, magazines, etc.)

It is better to inform everyone by miking from the port.

How is the communication system in your area? Is there a road that breaks or disrupts travel? Is there enough road? If not, where is the new road needed? What type of vehicle is used as means of communication in your area?

Although the condition of roads in Benapole port area is good, traffic congestion is a big problem here. And the big problem for the community we are in is that we have a lot of difficulty getting out of our community. Because there are port walls on both sides of this community. Like the English letter 'L', our community is bounded on both sides by port walls. We have to use such a narrow road inside the community that many times when a person dies we have to get a lot of hassle to get his body out.

Since there is a lot of freight trucks / vehicles plying in the port area, do you have any problem with this? How is the safety of travel? For example, whether there is any theft at night? If yes, in which point or area such incidents happens mostly? What is your advice to solve such problems?

Other areas of Benapole are safe but the area adjacent to Terminal Gate 9 is somewhat unsafe. Because it is an unloading terminal of the port. Here the goods are unloaded from the cargo vehicles. Due to the long serial of the car, sometimes a car has to wait for 4/5 days. Then the driver and helpers of the car also stay here with the car. Indian car drivers or workers tease women and girls in our area in various ways. There are even cases of theft in our community. Mobiles, shoes, etc. have been stolen from houses in our community many times. The only way to solve this problem is to acquire this place for port and give us the support to live elsewhere.

What is the type of land in the project area (mouza area of the project) (one crop / two crop)? What crops are usually produced on the land? What kind of crop is produced in which season / month? If a land does not produce any crop all year round, then what is the use of this land? When is the land vacant? Are fallow / vacant lands used for work?

Respondents could not comment on the matter.

What is the type of ownership of the trees that can be seen on the side of the road? How are these trees sold? Who gets the money if sold? What kind of trees do you usually have in your area? How the price of the tree is determined / at what price is it bought and sold?

Coconut, betel tree, bamboo bush, banana orchard, mango tree, mahogany tree etc. are more common in Benapole. Most of the roadside trees are government owned. There are privately owned mango orchards and bamboo orchards in the area.

Give ideas about the value of different types of land in your area (dwelling, cultivable land, fallow land, usable / cultivable ponds, unused ponds, etc.).

They said the value of homestead land here could be 6 to 8 lakh per decimal. They do not know the value of other types of land.

If there are ponds / lakes in this area, for what purpose are they used? Is fish farmed in the ponds throughout the year? What fish is farmed? What is the price of fish?

Community members said there were no ponds in their area. There is only one pond in the house of the local former MP. Members of the MP family may have farmed some fish there.

What is the percentage of mobile usage of women and men in this area?

About 90 percent of the people in the area use mobile phones.

What percentage of households in this area have electricity connection? Describe the current load shedding situation in the area.

Hundred percent of the houses have electricity. Load shedding is very low.

What percentage of people in this area use internet? Who uses the Internet more and what is the purpose of using internet?

About 80 percent of people use the Internet. Usually use internet for browsing, social media etc. There is a tendency to use the 'Tiktok' app, especially among young people.

Name some of the NGOs operating in your area. Tell us what programs these NGOs run. Discuss in detail how much the people of the area are involved with the NGO and for what reason. What kind of organization is working / has worked in the past to raise awareness about environmental pollution?

NGOs like BRAC, Ad-Din etc. work in Benapole. They only run loan activities with women.



Picture: FGD with Female, Terminal Gate no. 9, Benapole, Jessore

FGD with Port Labor Union Representative (Benapole)

Item type	FGD
Respondent Type	Port Labor Union Representative
Date	09/02/2022
Time	03:00 PM to 04:00 PM
Location	Labor Union Office, Benapole, Sharsha, Jessore
Facilitator	Sabbir Ahmed Dhali
Note taker	Md. Redoan Hossain Bhuiyan

Metadata:

Land port development activities are going to start in your area under Bangladesh Land Port Authority. Tell us the details of what you know about this project. (Tell us in detail about the start time of the project, about the land acquisition, how you know.)

They said they had heard of the project but could not say whether it was ACCESS MPA or something else. To their knowledge, plans are being made to double the size of the existing land port, with 85 feet of land along the parking road proposed for road expansion. 25 acres of land have already been acquired for the chassis terminal, and second letter of acquisition is being issued for another 16 acres to the south (Gatipara)

Is your income or livelihood involved in any way with the land port? If so, give us a detailed idea of how.

Participants in the discussion said that Locals lead their livelihood by doing different activitis directly and indirectly around this port. About 1,400 workers work in Benapole land port under two labor unions. Apart from this, many people are making a living by engaging in import-export business, buyers of imported goods, shopkeepers of various types of goods, hotel business and so on.

What are the occupations usually workers in your area are associated with? Are there any specific types of work / occupation for men and women working as laborers?

Port workers are involved in various port related activities. Export-import products Loading and unloading of goods Export-import products, transportation etc. The registered workers of this port receive a monthly salary of TK. 4,000 from the contractor. Apart from this, they earn average TK 100-400 daily, but it depends on the number of vehicles entering the port from India. Women are not directly involved in port related activities, but a number of women involve in smuggling Indian products.

Are there any organizations or unions in your area that work to protect the interests or rights of workers? If so, what is its organizational structure? Explain in detail what these organizations do.

According to them, labor union in Benapole land port is an organization that works with the interests of the workers. Labor unions works on behalf of all labors of the Land Port. Other than that, No port officals or any contructor ever support in any obstacles of the labors. If one of the labors is the victim of an accident, they have to get help from the workers. No support is available from the contractor or anyone else. There is no ambulance service for the workers of this port. If someone is the victim of any accident, he has to be taken to the hospital by auto or CNG. If a worker dies in any accident in port, the union pays TK. 100,000 to the Labor's family. Apart from this, when a labor retires, he is paid TK. 40,000.

Do you know what labor law is? If yes, say smoothing.

They have a few knowledge regarding labor law that is confind up to child Labor, safety of labors, fair wages etc. However, they do not know if anyone has done anything with reagarding labor law before. They even said that no one except the trade unions cooperated for the safety of the workers.

In the interest of the project there is a large section of workers who will come to your area from different districts and stay here for the sake of work. What could be the problem due to workers coming from elsewhere in the project? What are your comments / suggestions for solving this

problem? What percentage of local people in your area do you think could participate in the project as workers? Provide an idea of the state of child labor in the area. Do you think that women as workers can / will participate in various activities of the project? What is your advice in this regard? Please let us know if there has been any previous worker dissatisfaction, abuse or any kind of untoward incident. (SEA/SH, Child Labor, Forced Labor, Inequality in Wages or Other Job Opportunities for Women Workers, etc.)

Respondents said that if there is any development work in the port, the contractor usually brings workers from outside. Respondents have no idea form where the workers come to work there. However, most of the regular labors at the port are residents of Sharsha Upazila. They believe that if there is any development work in the port, if the locals are given any employment opportunity, then their living standard of the people in this area will be improved. There is no adequate public toilets, bathrooms in benapole, so the indian drivers, helpers urinate in everywhere in the port area. Respondents assume that the security and environment of the area is being ruined as a result of the free movement of Indian drivers. There needs to be some strict restrictions on their free movement, especially in the current Corona pendemic where it is quite risky to spread the virus.

Is there any possibility of conflict between local workers and workers from other areas? If so, what kind? Whether any policy is followed in conflict resolution?

They said there is no possibility of any conflict between local workers and workers from other areas. Even if there is a minor problem, it can be resolved by discussing among ourselves.

What kind of conditions / contracts do you think are needed when hiring workers? If so, what are the terms / agreements? Let us know your views on whether the terms / contracts of the workers hired for the project are being implemented. (Interviewer: Recruitment period, working hours, salary, leave, other benefits etc.)

They do not have the proper idea about this, but if the migrants labors have identity cards and uniforms, the chances of criminal work will be decreased. They also said that all these issues are fixed by the contractors as per their mind.

What kind of measures do you think are needed to ensure the safety of the workers in the project? (Interviewer: Helmet use, shoe use, machinery use, etc.)

There is no provision for safety of workers in the port area. No safety equipment has been provided for the safety of the present port labors. Although these issues have been raised many times, the contractors and port officials have not listened to them. There are not even enough toilets, bathrooms or first aid facilitis for the labors. A worker is exposed to various toxins in his body while working here. However, the workers involved in these toxic substances do not have adequate security measures. They think that there should be at least one medical center for first aid in the vicinity of this port.

Please tell us in detail if there have been any conflicts / conflicts with women workers / women workers groups who have come to work under any project or participated in any work before.

Respondents said, they have never seen a woman labor work under any project in port before. In addition, they said that there is no possibility of any criminal incident even if someone will work. However, in some cases, there may be disagreements with the contractors over wages.

To whom / where will the workers go to resolve any grievances / problems arising among the workers involved in the project? Give your opinion on a working committee / action in resolving the grievances and how that committee will work. (Whether there should be a committee. Who should this committee be with, what kind of work should be done, etc.)

When it comes to work, there can be arguments between the workers and the employers. In such a situation, the leaders of the labor unions, the representatives of the managing committee of the port, the local political leaders work together to solve these problems. However, a committee can be formed with those who will be involved in the project, including the port authorities, contractor representatives, port business representatives, and labor union representatives.

Do you think there is a need to pay special attention to the use of different resources (such as fuel, gas, water, sand, stone, raw materials for road construction, etc.) used in the project? Can the use of the construction materials cause environmental pollution? If so, what are the measures that can be taken to prevent pollution?

All materials to be used in the project such as bricks, sand, cement, rods etc. should be enclosed. Contractors need to take proper steps to ensure that these materials are properly maintained and there should be regular monitoring so that the environment cannot be polluted.

Describe the state of healthcare in your area. (What are the names of the health care providers in the area, whether they have adequate manpower, adequate medicine or medical equipment, you usually go to any level of organization to get services etc?)

When they were asked about their health services in the Benapole port area, the participants said that there is no medical center near the port. Locals have to be taken to Navarun or Jessore Sadar Hospital to get their expected medical support. Due to severe traffic jams, people have to stay on the road for a long time. It goes without saying that the local administration does not care about the existing medical facilities of this area.

Since the port area has a lot of cargo trucks / vehicles, do you have any problem with it? How is the safety of travel? For example, whether there is any theft at night? If there is more in any place? What is your advice to solve such problems?

There is no separate security arrangement in the area adjacent to the port. Thought there are no major incidents, thefts often occur. They believe that these incidents are happening because there are no effective restrictions for drivers coming from india. Participants in the discussion said that thefts are more common in the houses near Terminal Road and looting is more or less common everywhere.

What is the type of land in the project area (mouza area of the project) (one crop / two crop)? What crops are usually produced on the land? What kind of crop is produced in which season / month? What is the use of this land if it is not produced all year round? When is the land vacant? Are fallow / vacant lands used? Give ideas about the value of different types of land in your area (dwelling, cultivable land, fallow land, usable / cultivable ponds, unused ponds, etc.)

Respondents said that paddy cultivation is more common in this area. In addition, there are several mango orchards, Bamboo orchards, Boroi orchards. Some sessional vegitalbe are being cultivated.

Let us know what kind of initiatives have been taken by the port authorities or local administration in the current Corona situation.

Labor union leaders said the union had instructions to the labors to wear masks. Regular miking is being carried out by the port authorities to warn those moving in the port area.



Picture: FGD with Labor Union Representatives, Benapole, Jessore

FGD with Male (Benapole)

Metadata:

Item type	FGD
Respondent Type	Male
Date	06/01/22
Time	11:00 am to 12:30 pm
Location	Nazmul Islam's house, Gatipara, Benapole, Jessore
Facilitator	Sabbir Ahmed Dhali
Note taker	Md. Redowan Hossain Bhuiyan

Development activities of Land Port is going to start in your area under Bangladesh Land Port Authority. What do you know about this project? If you know, tell us the details of what you know about the project. (For example, details about when the project will start, about land acquisition, how you know about all these things etc.)

We have heard that the port road will be upgraded to a 6-lane highway. We also have heard that the port will acquire land near the unloading terminal for the needs of the port. Besides, we don't know the details.

What are the advantages and disadvantages of the project in the area? Who do you think could be directly affected by the project and who could be indirectly affected? Whose interest do you think is involved in land port development? If any kind of problem arises then what are your comments / suggestions for solving the problem?

The water from the terminal inside the port flows under the boundary wall, creating waterlogging in the adjoining localities and roads. The whole area is submerged in knee-deep water. People's movement and way of life became inhuman. This waterlogging may increase further when port related project work starts.

Our land will be acquired because of the project, it will be to our detriment. So when the port related work starts, if our locals are hired for any port project, it is good for us.

The children in our house are frightened by the loud noise when the heavy vehicles of the port come and when the heavy goods are unloaded. This situation could become even direr when port work begins. Earlier, after acquiring land for a port near our locality, when the work started, it became difficult for us to live in the area due to the sound of piling.

What will be the impact on the women in your area due to the difficulties that may / may not occur as a result of the project? Please provide us with a detailed idea of how safe the environment in your area is for women and children.

The impact of the project will not be on women and children separately.

If there have been any incidents of violence / abuse against women in the area before, please tell us about it. Please tell us in detail if there have been any conflicts / conflicts with women workers / women workers groups who have come to work under any project or participated in any work before.

No such incident has taken place in our village. There is no harassment of women.

In the interest of the project a large number of workers that will come to your area from different districts and stay here in the interest of work. What could be the problem due to workers coming from elsewhere for the purpose of working in the project? What are your comments / suggestions for solving if there is any problem regarding that? What percentage of local people in your area do you think could participate in the project as workers? Provide an idea of the state of child labor in the area. Do you think that women as workers can / will participate in various activities of the project? What is your advice in this regard? Please let us know if there has been any previous worker

dissatisfaction, abuse or any kind of untoward incident. (E.g. SEA/SH, Child Labor, Forced Labor, Inconsistencies in Wages or other work opportunities for women workers, etc.)

Almost all those who work as laborers for the project come from other areas. Because the tender owners bring people from their own area as laborers. It is possible to provide many workers for the project even from our local people. Earlier, some people had the opportunity to work as laborers in the port, but all those who worked as construction workers came from outside the area. Most of the workers came from Jhenaidah, Pabna, Sirajganj area. The local contractors do not get scope to work on large projects due to lack of lobbying. Moreover, there may be a concern within the organization that if local people are hired for the project, there may be a conflict between locals and outsiders. For fear of this, the local people may not be given a chance to work on the project. People from other areas have come here to work for us in the past, but it has not had any detrimental effect on our environment or society. It can be said that there is almost no involvement of women in any work of the port. Some women may be working as swipers in the port. There are sometimes mild conflicts within labor trade unions. All these conflicts are resolved with the help of MP and union leaders.

Do women in your area face any obstacles in getting education, engaging in income generating activities, etc.? What is the participation rate / opportunity of women in local government and other government organizations? What kind of income-generating work do widows / divorced women usually engage in to support their families? Do they have the opportunity to earn enough?

We do not have any restrictions on the education of women here. Every family tries to educate their children according to their ability. Women usually get married and go home after finishing their studies. The number of girls involved in the work here is very low.

Do men and women enjoy the wealth they deserve in the distribution of wealth and land in your area? What is the ratio of female land owner to male land owner in this area?

Usually men own most of the assets here. However, many women own land given to them by their husbands or fathers in this village.

Is there a practice of child marriage in the area? If so, what is the percentage of child marriage? What are the causes of child marriage? Is there a dowry system in marriage? Please give us a detailed idea about all these.

Child marriage is not in our area. Moreover, the government is currently quite strict in this regard. There is no dowry practice. However, in some cases, the girl's family may be able to help the boy to earn a living.

What kind of problems do you think might arise if the land is acquired in the interest of the project? Explain the details of the compensation process when an acquisition is made. Does the acquisition create any inconvenient situation especially for women? If you have any previous acquisition experience in your area, discuss it with us. If the acquisition is done, discuss what you think would be better to compensate for the loss.

When land will be acquired, we will lose our place of residence and cultivation. Port authority has already taken initiative to acquire 16 acres of land for the port which has been in process for the last three years. These were all arable lands. Only the value of the under process land has been determined, but no one has yet been compensated.

However, if the government acquires land for the project, the people here will help the government if fair compensation is provided.

Are there any indigenous / ethnic groups living in the project area? If so, what kind of problems might they have due to the project? Tell us your opinions / suggestions to solve that problem.

There are no tribes or aborigines living in our area.

To whom / where will you go to resolve any grievances / problems arising out of the project? Do you know if there is any effective committee / arrangement in resolving the complaint? If so, tell us about

the working style of that committee. (E.g., whether there should be a committee, who should have this committee, what kind of work should be done, etc?)

If there is any problem in the project, the port officials should be informed about it. If they take responsibility, there will be no problem in the project.

Do you think any special aspect should be taken into consideration while using different resources/ materials used in the project (such as fuel, gas, water, sand, stone, road construction raw material etc.)? Do you think that using the above mentioned resources/ materials can cause environmental pollution? If so, what are the steps that can be taken to prevent environmental pollution?

Materials used for project work cannot be scattered. Even before this, while working on the port, various goods were kept in a messy condition. Keeping these items in this way makes it difficult for people to move, moreover people may get injured on the way or any accident may happen. There is not enough space in the port. Usually when these materials are kept in a certain place, it is seen that one has to rent the owned land or place and then use that place. Moreover, the place where the work is going on may not have the opportunity or place to keep the goods. In that case carrying the necessary materials from the specific place where the construction material is kept and bringing it to the place where the work is going on takes carrying cost, which increases the cost of the project. So the contractor works by scattering the goods everywhere, on the roadside, on the sidewalks. But in order to reduce the cost, leaving the construction materials in such a messy condition increases the suffering of the common man.

Will the project have any impact on roads, environment and canals / rivers? What kind of impact can it have? What are your comments / suggestions for problem solving?

The project will not cause any damage to any river or canal in our area. However, the paved road from the border to the truck terminal may be damaged.

Do you think any school / college / madrasa / cultural heritage / historical place in your area will be affected by the impact of this project? What is your advice on how to avoid or compensate if something like this happens?

No educational institution in the area is likely to be affected due to the project.

Do you think that the project will damage the religious institutions and historical sites in the area adjacent to the project? What are your comments / suggestions for solving such problems?

Next to the present truck terminal of the port is the 'Eedu Bari' mosque. However, we do not know whether it falls within the project area.

Explain in detail the state of healthcare system in your area. (E.g. the type of health care providers in the area, whether they have adequate manpower, adequate medicine or medical equipment, what type of organization you usually visit, etc.?)

It is very important to set up a hospital in our area. There is no good treatment here. You have to go to Navaran Health Complex or Jessore city for treatment of any ailment except slight cold and cough. Navaran is 12 km from here. Distance to Jessore is 36 km. Moreover, there are not enough medical facilities in Navaran Health Complex. Whenever a patient is taken to them, they refer the patient to Jessore.

The port workers who are here often get into accidents while working. There is no provision for their first aid in the port. Moreover, as there is no medical facility here, pregnant women have to go to Navaran or Jessore for necessary checkup or treatment. As a result, their physical condition becomes very bad. There are one or two small clinics in Navaran and Benapole to provide services to pregnant women. But they do not have adequate medical facilities, the quality of treatment is very poor and medical expenses are 2/3 times more than Jessore.

Give an idea about the existing educational institutions in your area. (E.g., number of primary, secondary, higher secondary education institutions, your satisfaction with the quality of education

offered in educational institutions / infrastructural condition of educational institutions, scholarship system, etc.)

We have no educational institution in this village. There are some educational institutions to go from Benapole Bazar to Navaran.

Which media can be most effective in getting any information about the project to the masses? (E.g. miking, leaflets, magazines, etc.)

If the person in charge of the project comes and informs the people of the area about when the work will start, in which area the work will continue, whether there will be any loss, etc., then everyone will know.

How is the communication system in your area? Is there a road that breaks or disrupts travel? Is there enough road? If not, where is the new road needed? What type of vehicle is used as means of communication in your area?

Our communication system here is quite good. There are local buses, autorickshaws, Mahindra etc. But heavy traffic is created here. When heavy cargo vehicles arrive at the port, it becomes almost impossible to move on this Navaran road. And Benapole is the busiest port in the country, so this unbearable traffic jam happens almost every day. When senior government officials arrive, the administration or the police providing their protocol removes all vehicles from the road and keeps the road clear, so the senior officials come to visit the port and think that there is no traffic jam. But we ordinary citizens are constantly living in unbearable traffic jams.

It is important to build a bypass from the truck terminal to the scanning machine or a bypass from Shikri / Kharidanga Battala to Gatipara Central Mosque which we can use to reach Benapole Road.

Since there is a lot of freight trucks / vehicles plying in the port area, do you have any problem with this? How is the safety of travel? For example, whether there is any theft at night? If yes, in which point or area such incidents happens mostly? What is your advice to solve such problems?

Meanwhile, we do not have any problem of any kind of riot, commotion, murder.

What is the type of land in the project area (mouza area of the project) (one crop / two crop)? What crops are usually produced on the land? What kind of crop is produced in which season / month? If a land does not produce any crop all year round, then what is the use of this land? When is the land vacant? Are fallow / vacant lands used for work?

We have two / three crop lands here. Paddy, jute, seasonal vegetables are cultivated more. Many people cultivate mango, betel nut, or various woody trees on the land.

What is the type of ownership of the trees that can be seen on the side of the road? How are these trees sold? Who gets the money if sold? What kind of trees do you usually have in your area? How the price of the tree is determined / at what price is it bought and sold?

All the trees inside our village are under the control of individuals. There are no government owned trees from Border to Gatipara.

Give ideas about the value of different types of land in your area (dwelling, cultivable land, fallow land, usable / cultivable ponds, unused ponds, etc.).

The value of land in this area is about 50 thousand per decimal, and the value of land along the road is 1 lakh per decimal.

If there are ponds / lakes in this area, for what purpose are they used? Is fish farmed in the ponds throughout the year? What fish is farmed? What is the price of fish?

There are very few ponds here. We have not heard that fish is farmed in those which are there.

What is the percentage of mobile usage of women and men in this area?

Almost everyone has a mobile phone. Some people have multiple mobiles.

What percentage of households in this area have electricity connection? Describe the current load shedding situation in the area.

All the houses in the area have electricity. The amount of load shedding is almost non-existent. In the last 10/12 years, the condition of electricity connection was very bad, then electricity was available only for 2/4 hours in our area.

What percentage of people in this area use internet? Who uses the Internet more and what is the purpose of using internet?

Almost everyone uses the internet nowadays.

Name some of the NGOs operating in your area. Tell us what programs these NGOs run. Discuss in detail how much the people of the area are involved with the NGO and for what reason. What kind of organization is working / has worked in the past to raise awareness about environmental pollution?

ASA, BRAC, and Ad-Din these NGOs do more work and they mainly provide micro loans to women.



Picture: FGD with Male, Gatipara, Benapole, Jessore

Summary of FGD Carried Out by NBR

Details of the In-person Stakeholder Consultation Meeting

Issues		Description
Stakeholder Consultati	on Meeting Date	20 December, 2021
Stakeholder Consultati	on Meeting Time	11.00 am - 1.00 pm
Stakeholder Consultati	on Meeting Venue	Conference Room, Custom House, Chattogram
Issues		Discussion
Stakeholder Consultati	on Meeting Venue Due to the nature and s discuss on the infrastru Followings are some ke take into consideration of Air and Noise p the period whe ones. There sh pollution during Custom House, usually store th During the site of paper stored i disposed in the treatment plan immediately to Sound pollution take into cons ventilation syst The Custom House laboratories in imported in Ba people and am only in two ro Management H should clearly ro one place to an Water logging Academy goes hazardous prob in that area. Custom Excise amount of wast a waste treatm and safe on a re Drainage syste	Conference Room, Custom House, Chattogram Discussion ize of the project, the participants were more interested to uctural design and environmental aspects of the project. y environmental factors that were identified and asked to during implementation of the project: ollution would be one of the vital issues, particularly during en the existing building would be demolished to build new ould be a proper plan in place to minimize air and noise g the implementation period. Chattogram discard huge amount of paper every day. They hose papers in a warehouse and then sell those off later. visit, the World Bank team observed a huge amount of waste n the corners of the balconies those are waiting to get proper way. However, a paper recycling center or/and waste t can be considered to build so that they can dispose them maintain a clean working environment. In management system in the new buildings; this needs to ideration by installing sound proof windows and other ems. puse, Chattogram has a decent number of trees inside their ring the implementation of the project, need to minimize the s will be cut down. , Chattogram chemical laboratory is one of the crucial the country, where 90% of the chemicals are tested that are angladesh. The lab is severely understaffed (it has only 4 ong them 3 are assistants) and the lab technically operates poms. The ESMF should propose a "Hazardous Material Plan" before implementation of the project. The HCMP mention probations on how to transfer the chemicals from other. during the rainy season: Custom Excise and VAT Training under water during the rainy season. This temporary yet olem makes lives miserable for the people who live and work and VAT Training Academy (CEVTA) produces significant te every day and the representative of the CEVTA suggested ent plant in their compound to keep the environment clean
	consider sustai mind. • Rooftop Manag	inability issues, like capacity and proper management in gement: Green rooftop management can be considered to sthetic aspect of the building. Also, plantation, proper sitting
	area for small n be considered v • Sometimes the	neetings, well managed open area for different activities can within the design which can potentially benefit everyone. are are accidents and even fatalities during construction.
	Proper measure	es have to be taken to avoid these kinds of incidents.

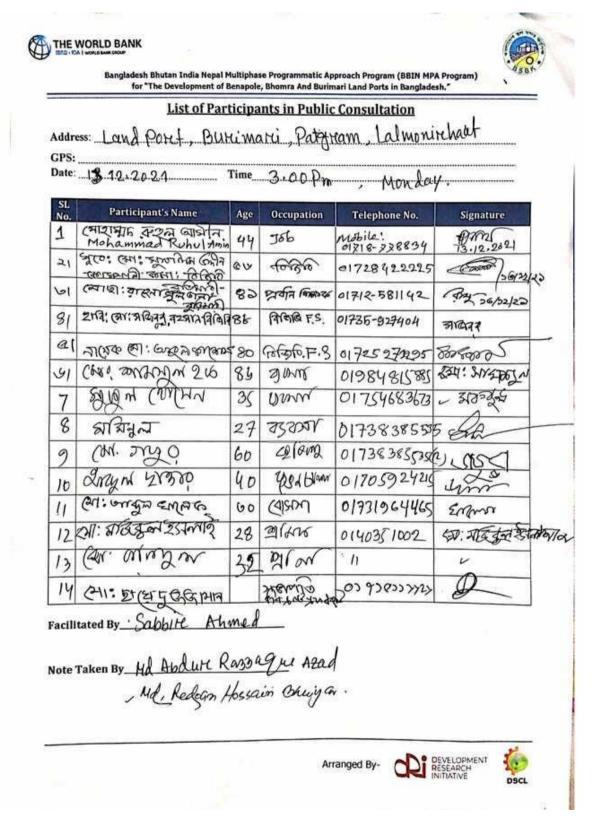
Issues	Discussion
Social Risks and Management	 Temporary resettlement of the NBR employees/workers living in the compound of both sites; proper compensation and related issues has to be considered with utmost care. There are no squatters/informal occupants at both sites. People visiting Custom House, Chattogram mostly have their lunch in the compound in an existing canteen. During the reconstruction of the compound, the canteen will not be there and that may create some inconveniences for the people visiting Custom House. An alternative of this system needs to be considered during the implementation. Mosquitoes and pesticides control measures; mostly forgotten but one of the crucial issues since serious health issues like dengue, chikungunya, etc. are associated with this. Traffic congestion: During the construction period, the amount of usable land will be reduced, hence creating traffic congestion inside the compound. An alternative plan needs to put in place to minimize the congestion.
Related Feedback for Custom House, Chattogram	 of incoming people will go up in next decades, given the growth trajectory of Bangladesh. Hence, the design of the building has to be foresightful and it is important that the building is designed in a way that would be sustainable with green engineering design, remain relevant to time, and most importantly, can accommodate any changes in demand of time. The new buildings need to be built in a way that they have enough probation to use daylight during the day time as a source of light. Enough open space and green building need to take into consideration to minimize the use of Air Conditioner. The buildings need to have wide stair case to manage fire hazard; and the lift and stair can't be side by side. The building must have an emergency exit and the staircase of the exit has to be wide enough to accommodate enough people at a time during fire or any other disaster. The building must have a separate prayer room and washroom for ladies. Also, a separate rest room for child care or can be used as a rest room. The building must have two to three seminar halls of different capacity and an auditorium. Also, the present stakeholders suggested considering a gym/yoga center, a library and dining halls as of needs. The building must have three to four lifts and each lift should have a capacity to lift 20 people or more. Proper parking space is of high importance and it has to be properly managed to accommodate all incoming vehicles. The compound must have proper toilet facilities outside for the visitors.
Planning and Operational Management	 During the project implementation, there will be temporary arrangement for many issues, like resettlements, labor sheds, server reinstallation, and many more. It needs to make sure that the temporary operational issues are smooth and not interrupting the daily activities of Custom House, Chattogram. Custom House, Chattogram server installation is supremely important; sincere attention is needed here. The existing Custom House building will not be broken initially; the rest of the complex will be rebuilt first and then the official activities will be moved to those new buildings temporarily. There is a grave, that has to be preserved. NBR needs to apply to the forest department for clearance for cutting down the trees of the compound.

Issues	Discussion
Suggestions (Not related to ES)	 Alternative connecting road from Bangladesh to Agartala: People living in Agartala need 36 hours to reach Kolkata, whereas they can reach to the nearest Bangladesh districts within 3-4 hours. There is a huge untapped trade potential for both counties in that area. An alternative smooth road connectivity can ease the process and can facilitate trading in that area. Custom House and port connectivity: To mitigate traffic congestion, an underpass connecting the Custom House and Port would be helpful.



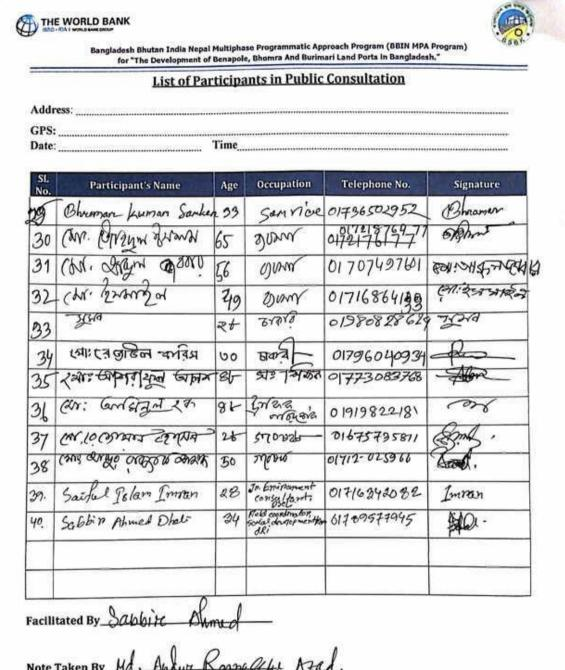
Stakeholder Consultation Meeting, Custom House, Chattogram

Annex C: List of Attendees



List of Participants in Public Consultation							
Addr	ress:				•		
GPS:							
Date	¢	Time					
SL No.	Participant's Name	Age	Occupation	Telephone No.	Signature		
01	5 Md. Anowan Hossain	37	BD police	01714537036	13.12.2021		
07	Md, Rabiul Islam	40	Imam	0120-7507005	Refeel 312.4		
17	Md. Eddris ALI	33	Imoon_	01917-239367	13.12,21		
18	Md. Salim khan	32	BD Palue	01731241515	(Holome 13/12/21		
19	mostofe kanal	28	Bisness	01715792014	MOSTAFAKA		
20	Shaked Islam	94	Busines	01740630140			
QI-	Mo. Robiul Islam	86	Buzimess	01744174433	(AB A LOOM AND AND		
22	A server and the serv	26	Business	0175017668	1 trens		
23	md: Shafid Ali	50	Teacher	0194803410	2 000		
4	Akhtarzuzzaman	38	Teacher	0172456456	- 6RV		
	Md. Hasmat ullah	44	Surice	01716-336742	Add-		
V	Md. Minhay uddin	and the second se	Sonia	01911434172	d-		
	Md. Adnan khalid Boswin	33	Service	01767389017	on		
8	nd. Selim Reza	32	service	01722262086	Juli		
	ated By Sabbite Ah		1				
				- 1			
te Ta	aken By <u>NJ Abbun</u> MR. Redogm	Ke	3349 we At	sal			
	MR. Ledosm	Hoss	ain Bhuigh	â ·			

いたのとないの



By Md. About Rangelyte Mand. Md. Redean Hossain Chuigh . Note Taken By_HA

DEVELOPMENT RESEARCH INITIATIVE

DSCL

List of Participants in FGD Address: 36 500) - 21 doug for (of mile)						
PS:	10:12:2021	Time	Time, 2	3.30 Pra		
SL No.	Participant's Name	Age	Occupation	Telephone No.	Signature	
1,	র্মেণ, রত্নবরু আদিন	58	অকুথি শ্রেরিস্ক	01746445855		
2.	Cया हे किंचि (द्यामित	78	325 Drave	01746445855		
3,	CAN. CANDER SUBALY	38	DUNE	01715772018	(ausour anom	
	Car: som is a frank	38	gran	01770630149	动而多州	
5.	(m: Ind's levelog	29	TENEN ODY	01722104634		
6.	226 - 226	45	SUNS	01984815885	SWEISTON	
7.	(BN. Izurmad (27)254	48	JON .	01716864133	235man or	
8.	draw more	40	S)YA BYMA	01705924215		
g.	(M. dwgyord dan a	32	Bur zizono	01774641432		
b	Our druger com v an	32	-72 (0-	01774462375		
u	(m: avoir anni	37	SNAFrance	01794 828763	3	
	itated By <u>Sabbir</u> ? Ahme Taken By <u>Abd or 12 Rapp</u>		<u>kol</u> c <u>At</u> ad			

DEVELOPMENT RESEARCH INITIATIVE

DSC

THE WORLD BANK Bangladesh Bhutan India Nepal Multiphase Programmatic Approach Program (BBIN MPA Program) for "The Development of Benapole, Bhomra And Burimari Land Ports in Bangladesh." List of Participants in FGD Address: Conference Hall burimani Land Port office - with Importers and C&F Agents GPS: Date: 11. 12. 2021 Time SL No. Signature Telephone No. Participant's Name Occupation Age BRANDANA 22mm Importer 01718938233 Md. Molahanel Islam 36 1. atrib 01718916551 Importen Ma. Custke Rohnon Math 2. 42 Fornidal Islam Importer Ann 3. 25 Habitan Rahman Habito 01725169415 4. 40 CAG Mo. Abdun Rashid M CAF 5. 35 01710488920 6. MD. AFZAL HOSSON CSF 01768906042 40 07718-022831 ND. Abu Alam CSF 48 7 MD. fabill iscam 01748-494918 128 ImPorter 8 Habibur Rahman Hos 40 0 St 01725163915 9 98F 27 01780716977 Sahag abouthures 10. Facilitated By Sabbin Ahmed Dhale Note Taken By_ Md- Rabibal Islam

DEVELOPMENT

DSCL

RESEARCH

18





Bangladesh Bhutan India Nepal Multiphase Programmatic Approach Program (BBIN MPA Program) for "The Development of Benapole, Bhomra And Burimari Land Ports in Bangladesh."

List of Participants in FGD

Address: Tatipana, Mr., Robunuszaman House, Buromaru, Lalmoni GPS: with Community Elite Persons Date: 11, 12, 21 Time 11.00 AM to 1.00 PM

SL No.	Participant's Name	Age	Occupation	Telephone No.	Signature
1	ND. ROBUNUZZAMAN ROBUN	56	Business	01714692830	Cija:-
2	HAFEY NODR MONAMMAD	38	Thacking	01732154877	ga Bodran
3	MD. RAMZAN ALI	26	Teacher	0173 4843447	นท: จุษฐาน
4	ND. ANAMUL HABUE	50	FARMAR		2012/012
5	MD. SAIDUR RAHAN	48	BUSINESS	01715636701	MORRORM
ь	MD. ALTAF HOSSAIN	56	BUSSINESS AL-Precident	01716185989	(m7017
7	MD- SHAHZAHAN MIAH	60	LABOUR	01731908308	
8	MD. SAYED AHMED	28	IMAM O'Point Nosae	0173750374	- आहेम आहमाय
9	MO, ABDUS SALAM	43	BUSHINES	01716/30447	- 15-
10	MD. SAZZAD	43	BUSINESS	01714966858	(du: Snggon
-	5. A				(

Facilitated By Md. Alder Paezoque Alerel Note Taken By Md. Redoan Hossain Bhuiyan

Arranged By-

OPMENT

DSCL

RESEARCH





Bangladesh Bhutan India Nepal Multiphase Programmatic Approach Program (BBIN MPA Program) for "The Development of Benapole, Bhomra And Burimari Land Ports in Bangladeah."

List of Participants in FGD

Address:	Bunimarie	Baza	5 4	
GPS:	with Members	of Truech	bor ascociatic	n
	.12.21	***************************************	***************************************	***************************************

SL No.	Participant's Name	Age	Occupation	Telephone No.	Signature
1	MD. SHAHANOZZAMAN	36	Member, TrackLaber	01766397174	Sm
2	MD. ALTAF HOSSAIN	55	Accesident	01716185989	তলন্দ্ৰাৰ
3	OADSHA ALANGIR	35	Organising recreating	017 23581099	Emporal
4	SHAMIN OSMAN	23	VP Union BSL	01737684731	10 caran
5	ND. REZAUL KARIM	33	Sechatory, Truck Labour	01796040934	dia
6	ND. RABIUL ISLAM	27	Hember, Truck	01743778873	RA
7	MD. ABU BAKKAR	22	CNF Staf	01774475305	Q
			0		

Facilitated By Sabbin Ahmed Dhali Note Taken By Md. Redean Hossain Bhuiyan

DEVELOPMENT RESEARCH INITIATIVE Arranged By-

THE WORLD BANK



Bangladesh Bhutan India Nepal Multiphase Programmatic Approach Program (BBIN MPA Program) for "The Development of Benapole, Bhomra And Burimari Land Ports in Bangladesh."

List of Participants in FGD

Address: BURIMARI ZERO POINT, PATGIRAM, LALMONIRHAT GPS: (Female) Date: 11. 12 . 202 1 Time 3.00 PM

SL No.	Participant's Name	Age	Occupation	Telephone No.	Signature
1	স্মেয়ুন: লাশেলন্থ বেচায়	22	2 fail	01740 351002	হ্যোড়ি: নালম্য
2,	CAWAS, AND CAINE	22	2122	01774641432	
3.	(huge: Ingent- lanon	20	34	0176034785	Pag-Al-
4	supre court	48	h	01746445855	
5	Total - Cassa	54	L ₁	01740351002	-
6	Sulare susale	25	Li	01405831129	২০০খিল
7	GERMAN RABORD	1%	12221	01746445855	
8	Z for Lanu	32	2127-	01740351002	6
9	(my 1; brine Card	36	2/222	01723561664	ausi
10	(mail allows	48	શ્રાદ્વની	61405831129	2

Facilitated By Sabbir Ahmed

Note Taken By MA Abdur Cassaque Abad 12 2NGUN W3 1 36 - 2/2 2 - 01754049581 - 317 13. CAR: CONTAG (MAR 95 - 4 - 01723754350 GATCE



Accelerating Transport and Trade Connectivity in Eastern South Asia (ACCESS) – Bangladesh Phase 1

	Bangladesh Bhutan India Nepal for "The Development of			proach Program (BBIN MPA ari Land Ports in Banglades	
	Li	st of P	articipants in	n FGD (commun	ity Male)
	ess: Golam Ayay den's hour	e, N	orth side of	-Bhomra Leropo	int, Satkherg.
GPS: Date:	27.01.2012	Time	4.30 Pm -	- 5.30Pm	
SL					
No.	Participant's Name	Age	Occupation	Telephone No.	Signature
1	ব্যোনাধ্য মহাক্ষদ্বান	41	EKESTERIST		COMATES 2 STERY
2	জী ধ্বপন অবৃদেহ	40	Pat 3505-	01716180136	- রমুপান
3	माहक कियाय	57	ध्यत्रवगत	0171298738	others
4	यारे भाउनि	23	(พ.ศ.ธ.า.ธ.ฐ.2)	01795-19283	2752
5	-विकार्श्व-रायमाय	36	হার্যায়	01721-041211	towner
6	and with	25	-14751370	01703-116609	and z
7	सी एध्र अखियाय	22	STARIE	01763-769755	द्ध्य
в	-प्रमान जवपार	56	TA BUT	01727-087123	5-1-1234
9	-AJ33 Compt stal	32	युरागयू-	01728-456242	WS 3
10	वीग्रव्ह्वाक्यान-	33	32335	ano 1313-9037	94 Reisen

Note Taken By Md. Red oan Hossach Ohigan.

Arranged By-

DEVELOPMENT RESEARCH INITIATIVE

DSCL

Accelerating Transport and Trade Connectivity in Eastern South Asia (ACCESS) – Bangladesh Phase 1

	ess: In front of Ja	st of F	articipants in ,'r Markef	1FGD (Commun , Bhomra, Sat	nity Male) Laira
ate	25.01.2022	Time	10.30 AM	- 11.30AM	
SL No.	Participant's Name	Age	Occupation	Telephone No.	Signature
1-	no. shahidal Islam	50	Ocesimes	0163217025	witym
Q.	iche chenjo hanta chatterice	76	Agricultumist	0174648434	Stallaus-
þ.	faridip bleman ghosh	54	e	01718828302	empor
4.	Gobinda Chatterija	35	Agriculturist	04264 379462	(snaze
	Abdeef nomin	42	Cusimess		argin artisin
6.	Md. Si Prajue / Islam	60	C&F Job Lobler	01734469528	
7.	Susanta Sarder	44	Busines4	01703476619	פונובע החוקני
T.	Anondo Challemice	40	Labor, port	01772826303	when
О.	Shafiquel Islam	40	Labor, Pont	01736129106	- Frank

Arranged By-

DEVELOPMENT RESEARCH INITIATIVE

DSCL

	for "The Development of Lis iress: Golarm Ayazdin's A				
dd	ress: Golam fyazdim's f	fouse	, North side of	f Browing Leso	point, Salice
ate	: <u>26.01.2022</u>	Time	4.30 Pm-	5.30 Pm	
SL Io.	Participant's Name	Age	Occupation	Telephone No.	Signature
1	Mst. Shamima Khaton	30	Housewife		उज्जाडीया
2	Morgina Degum	52	11		- त्राहिट्ना
5	Jobeda Degum	40			TURAT
1	Asma Khatun	35			61230
	Amena Begum	30	Port Labor		জাচ্দেনা
	Parvin	36	4		MIGON
-	Indu Bala	50	u		2 2 2 2 m)
	Nomita don quipta	50	Ŀ		र्जीयाम माम्प्रमुख्
1	(j				

Facilitated By_____

Note Taken By_____

Arranged By-

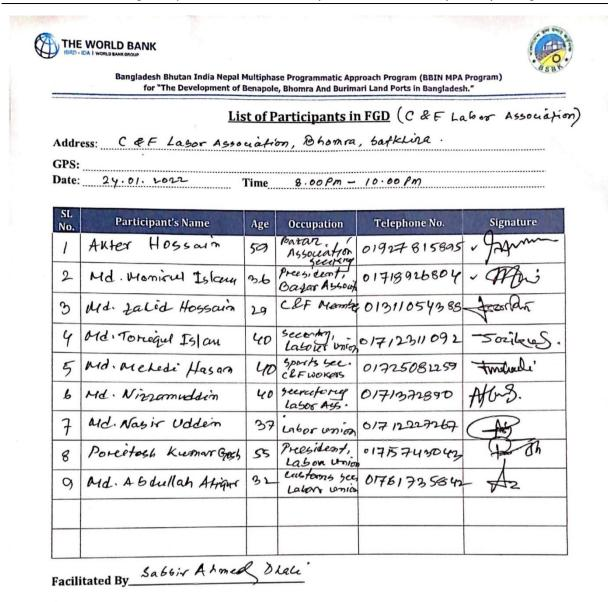


				FGD with comm	
	ess: Punboparia Jame				q, Safficire
GPS: Date:	24.01.2012	ſime	4.45 PM	- 6.00 PM	
SL No.	Participant's Name	Age	Occupation	Telephone No.	Signature
1.	no- sijjan Ali	50	(Member, ynac)	01716405172	Cru: 30045 Bang
2.	Mo. Motice P Rachmen	40	Agricu Humest	017 77 639344	(30: BOSA
3.	Md. Telier Hossein	33	Memore freder	01736492161	5000012
4-	Md - Bedruddoza	55	Agra lomist	017243319339	
G	Mehedo Hedden	かみ	Imamu,	01910808290	Canont page
6	Mostofa Aminul Haque Badel	50	Business	01716423489	Same
7	Ansar Ali	48		01718051379	and the second sec
8	nd. As wel Acim	49	Aquicalturis	0193080457	four On on

Facilitated By Sabbir Ahmed Dhale

Note Taken By_Md. Redo an Hossain Bhueyon.

DEVELOPMENT RESEARCH INITIATIVE Arranged By-DSCL



Note Taken By Md. Redogen Hossain Chicym

DEVELOPMENT RESEARCH INITIATIVE

DSCL

Date:	06-02-2022				
No.	Participant's Name	Age	Occupation	Telephone No.	Signature
01	rust. Papia Khaten	28		01952644918	
	Nist. Kulsum Begum	36	· //	01840048599	Lustal
53	9	45	ι,		751941
	Ust. Rahima Khator	45	11		
05	Mst. Mahfaza	55	너		
06	Mist. Ira AKKS	25	ч	01772201437	201
07	Moyma	60	17		
08	Nur naker	55	ч		
09	MST. Parring Begins	-\$5	ч		
10	Mist. Feli Nesson	50	ч		2500
11	Rubing Stets	25	ч		রুবিনা
12	3 hetu	40	1/		,
13	Kulsum Duri	60	<i>))</i>		Tomas
14	GLaGurg Khaton	38	11		2.2
	tated By Sabbir Ahr. Taken By Md. Redogs)	iyan .	

Scanned with CamScanner

Bangladesh Bhutan India Nepal Multiphase Programmatic Approach Program (BBIN MPA Program) for "The Development of Benapole, Bhomra And Burimari Land Ports in Bangladesh."							
	Lis	st of I	Participants in	n FGD			
ddr	ess: Bemapole Labo	τU	nion offic	e			
ate:	89.02.2022	Time	3.00	pm - 4.00P	n		
SL.	Participant's Name	Age	Occupation	Telephone No.	Signature		
No. D (Md. AKKruzzaman	36	President, Labor Union	01929896765	Crieno		
02	Md; takang is Altom	57	General secrety Labor Union	01932975200	Zah		
03	Md. Hafizor Rahma	38	office see. Latertimion	01993 199858	- Hm		
04	Md. Afil uddin	57	treesurcer, Labor Union	01732957201	Contrat		
05	Md. Amarul Islam	45	Organizin Sec. Labor Union	01980936425	GNATANT		
06	Md. Shukur Ali	65	Member	01683239965	3 BO GAN		
07	Md. Milon Hossaim	36	Member	01845943386	C.,		
08	Md. Abdul Kyder	62	Law affairser Labor Union	01813575899	OW: TO MA		
09	Md. Hazannuzzam	35	Organegin see Labor Union	01927804763	H9392		
10	Md. Jahangir Alam	40	Member	0188/027412	स्टाराक्ट)रुजन		

Facilitated By Sabbir Anmed Dhali Note Taken By Md, Redoan Hossain Bhueyon.



DEVELOPMENT RESEARCH INITIATIVE

				<u>n FGD</u> (נריד משוט	
	ess: Nazmul Islam's	H	use, 57aff	pana, 1s.enap	oæ, Jess
GPS: Date:	06-02 - 2022	Time_	11.30 AM -	- 12.30 PM	
SL No.	Participant's Name	Age	Occupation	Telephone No.	Signature
01	Md. Natmul I slam	37	Business	01819044486	Emzzz
02	med. Atiaz Biswash			01745066609	
63	Md. A Bour Rahman			01761419030	0
04	Md . Kaosar Acimollik	20	Agricultorist	0	
05	Md. Jashim udden	45	Agricultonst	01876761667	tothe
66	ME. Nur mohammod	47	Agoricultoris	4	4. 7
07	Md. Shemul Hossa	27	Moblie mech	01710124625	- Bring -
08	Md. Kowsga A & month		Agriculdurist	5	
09	Hd. Shumon Hossain	26	Agricultonst		
10	Md. Regon Udden	25	student	0181626123	AR for
11	nd Aneful Islam	22	Easy Dire Davier	01308567428	1- j.
	litated By Sabbir Alm			•	



DEVELOPMENT RESEARCH INITIATIVE DSCL

(Y

Scanned with CamScanner

List of Participants (NBR Part)

SI No.	Name of the Participants	Designation
1.	Dr. Abu Nur Rashed Ahmed	Additional Commissioner of Custom House,
		Chattogram
2.	Mohammed Shafi Uddin	Additional Commissioner of Custom House,
		Chattogram
3.	Mohammad Tafsir Uddin Bhuyan	Joint Commissioner, Custom House, Chattogram
4.	Md. Tofayel Ahmed	Joint Commissioner, Custom House, Chattogram
5.	Salahuddin Rizvi	Deputy Commissioner, Custom House, Chattogram
6.	Khadiza Parvin Shumy	Deputy Director, CEVTA
7.	Salina Akhtar	Member, Chattogram Women Chamber of
		Commerce
8.	Rebeka Nasreen	Director, Chattogram Women Chamber of
		Commerce
9.	Tori Chakma	Owner, Mizel Hozal
10.	M.M Rafiqul Islam	Vice President, C&F Agent Association
11.	Ashraful Haque Khan Swapon	Joint Customs Secretary, C&F Agent Association
12.	Abul Khair	Joint Customs Secretary, C&F Agent Association
13.	Md. Golam Shamsun Bhuiyan	Salim Brothers (Pvt) Ltd, C&F Agent
14.	Dedarul Hasan	Araf Enterprise, C&F Agent
15.	Mominul Hasan Mithun	Assistant Revenue Officer, Custom House,
		Chattogram
16.	Palindra Chakma	Assistant Revenue Officer, Custom House,
		Chattogram
17.	Partha Kumar Biswas	Assistant Revenue Officer, Custom House,
		Chattogram
18.	Sarowar Alam	Assistant Revenue Officer, Custom House,
		Chattogram
19.	Mohammad Ashraf Karim	Assistant Terminal Manager, Traffic Department,
	Chowdhury	Chattogram Port Authority
20.	Kirti Nishan Chakma	Social Development Specialist, The World Bank
21.	Dr. Md. Billal Hossain	Environment Consultant, The World Bank
22.	Ferdausi Mahojabin Sumana	Social Development Consultant, The World Bank

Annex D: Details of the Environmental and Social Code of Practices (ESCoPs)

Project Activity/	Environmental Impacts	Mitigation Measures/ Management Guidelines
Impact Source General Waste	Soil and water pollution from the improper management of wastes and excess materials from the construction sites.	 The Contractor shall Develop a waste management plan for various specific waste streams (e.g., reusable waste, flammable waste, construction debris, food waste, etc.) prior to construction and submit to DSM for approval. Organize disposal of all wastes generated during construction in an environmentally acceptable manner. This will include consideration of the nature and location of the disposal site to cause less environmental impact. Minimize waste materials production by 3R (Reduce, Recycle and Reuse) approach. Segregate and reuse or recycle all the wastes, wherever practical. Prohibit burning of solid waste Collect and transport non-hazardous wastes to all the approved disposal sites. Vehicles transporting solid waste shall be covered with tarps or nets to prevent spilling waste along the route Train and instruct all personnel in waste management practices and procedures as a component of the environmental induction process. Provide refuse containers at each worksite. Request suppliers to minimize packaging where practicable. Place a high emphasis on good housekeeping practices. Maintain all construction sites in a cleaner, tidy and safe condition and provide and maintain appropriate facilities to temporarily store all
Hazardous Waste	Health hazards and environmental impacts due to improper waste management practices	 wastes before transportation and final disposal. The Contractor shall Collect chemical wastes in 200-liter drums (or similar sealed container), appropriately labeled for safe transport to an approved chemical waste depot. Store, transport and handle all chemicals avoiding potential environmental pollution. Store all hazardous wastes appropriately in bunded areas away from water courses. Make available Material Safety Data Sheets (MSDS) for hazardous materials on-site during construction. Collect hydrocarbon wastes, including lube oils, for safe transport off-site for reuse, recycling, treatment or disposal at approved locations. Construct concrete or other impermeable flooring to prevent seepage in case of spills.

ESCoP 1: Waste Management

Project Activity/ Impact Source	Environmental Impacts	Mitigation Measures/ Management Guidelines
Fuels and hazardous goods	Materials used in construction have a potential to be a source of contamination. Improper storage and handling of fuels, lubricants, chemicals and hazardous goods/materials on-site, and potential spills from these goods may harm the environment or health of construction workers.	 The Contractor shall Prepare spill control procedures and submit the plan for DSM approval. Train the relevant construction personnel in handling of fuels and spill control procedures. Store dangerous goods in bunded areas on a top of a sealed plastic sheet away from watercourses. Refueling shall occur only within bunded areas. Make available MSDS for chemicals and dangerous goods on-site. Transport waste of dangerous goods, which cannot be recycled, to a designated disposal site approved by DoE. Provide absorbent and containment material (e.g., absorbent matting) where hazardous material are used and stored and personnel trained in the correct use. Provide protective clothing, safety boots, helmets, masks, gloves, goggles, to the construction personnel, appropriate to materials in use. Ensure all containers, drum, or tank that is dented, cracked, or rusted might eventually leak. Check for leakage regularly to identify potential problems before they occur. Store hazardous materials above flood plain level. Put containers and drums in temporary storages in clearly marked areas, where they will not be run over by vehicles or heavy machinery. The area shall preferably slope or drain to a safe collection area in the event of a spill. Put containers and drums in permanent storage areas on an impermeable floor that slopes to a safe collection area in the event of a spill or leak. When handling and storing fuels and lubricants, take all precautionary measures, avoiding environmental pollution. Avoid the use of material with greater potential for contamination by substituting them with more environmental pollution. Avoid the use of material with greater potential for contamination on the supplier, cylinder serial number, pressure, their last hydrostatic test date, and any additional identification marking that may be considered necesary.

FSCoP	2. Fuels	and Haza	ardous S	Substances	Management
LJCUI	2.1 0013		11 40 43 3	ubstances	wanagement

Project Activity/	Environmental Impacts	Mitigation Measures/ Management Guidelines
Impact Source Hazardous Material and Waste Discharge from Construction sites	Water pollution from storage, handling and disposal of hazardous materials, general construction waste, and accidental spillage.	 The Contractor shall Follow the management guidelines proposed in ECOPs 1 and 2. Minimize the generation of sediment, oil and grease, excess nutrients, organic matter, litter, debris and any form of waste (particularly petroleum and chemical wastes). These substances must not enter waterways, storm water systems or underground water tables. The Contractor shall Install temporary drainage works (channels and bunds) in areas required for sediment and erosion control and around storage areas for construction materials Install temporary sediment basins, where appropriate, to capture sediment-laden run-off from site Divert runoff from undisturbed areas around the construction site Stockpile materials away from drainage lines Prevent all solid and liquid wastes entering waterways by collecting solid waste, oils, chemicals, bitumen spray waste and wastewaters from brick, concrete and asphalt cutting where possible and transport to an approved waste disposal site or recycling depot Wash out ready-mix concrete agitators and concrete handling equipment at washing facilities off site or into approved bunded areas on site. Ensure that the tires of construction vehicles are cleaned in the washing bay (constructed at the construction site entrance) to remove the mud from the wheels. This shall be done in every exit
Soil Erosion and siltation	Soil erosion and dust from the material stockpiles will increase surface water bodies' sediment and contaminant loading.	 roads are kept clean. The Contractor shall Stabilize the cleared areas not used for construction activities with vegetation or appropriate surface water treatments as soon as practicable following earthwork to minimize erosion Ensure that roads used by construction vehicles are swept regularly to remove sediment Water the material stockpiles, access roads and bare soils on an as required basis to minimize dust. Increase the watering frequency during periods of high risk (e.g. high winds)
Construction activities in water bodies	Construction works in the water bodies will increase sediment and contaminant loading, and effect habitat of fish and	 The Contractor shall Dewater sites by pumping water to a sediment basin prior to release off site – do not pump directly off site

FSCoP	<u>ع</u> .	Water	Resources	Management
LJCOF	э.	vvalei	Resources	wanagement

Project Activity/	Environmental Impacts	Mitigation Measures/ Management Guidelines
Impact Source	Groundwater at shallow depths is contaminated with arsenic and hence not suitable for drinking purposes.	 Monitor the water quality in the runoff from the site or areas affected by dredge plumes, and improve work practices as necessary Protect water bodies from sediment loads by silt screen or bubble curtains or other barriers Minimize the generation of sediment, oil and grease, excess nutrients, organic matter, litter, debris and any form of waste (particularly petroleum and chemical wastes). These substances must not enter waterways, storm water systems or underground water tables. Use environment friendly and nontoxic slurry during construction of piles to discharge into the river. Reduce infiltration of contaminated drainage through storm water management design Do not discharge cement and water curing used for cement concrete directly into water courses and drainage inlets. The Contractor shall Pumping of groundwater shall be from deep aquifers of more than 300 m to supply arsenic free water. Safe and sustainable discharges are to be ascertained prior to selection of pumps. Tube wells will be installed with due regard for the surface environment, protection of groundwater from surface contaminants, and protection of aquifer cross contamination All tube wells, test holes, monitoring wells that are no longer in use or needed shall be properly decommissioned.
	Depletion and pollution of groundwater resources	 Install monitoring wells both upstream and downstream areas near construction yards and construction camps to monitor the water quality and water levels regularly. Protect groundwater supplies of adjacent lands

ESCoP 4: Drainage Management

Project Activity/ Impact Source	Environmental Impacts	Mitigation Measures/ Management Guidelines
Excavation and earth works, and construction yards	Lack of proper drainage for rainwater/liquid waste or wastewater due to the construction activities harms the environment in terms of water and soil contamination and mosquito growth.	 The Contractor shall Prepare a program for preventing/avoiding standing waters, which DSM will verify in advance and confirm during implementation Provide alternative drainage for rainwater if the construction works/earth-fillings cut the established drainage line Establish local drainage line with appropriate silt collector and silt screen for rainwater or wastewater connecting to the existing established drainage lines already there Rehabilitate road drainage structures immediately if damaged by contractors' road transports.

Project Activity/	Environmental Impacts	Mitigation Measures/ Management Guidelines
Impact Source		
		 Build new drainage lines as appropriate and required for wastewater from construction yards connecting to the available nearby recipient water bodies. Ensure wastewater quality conforms to the relevant standards provided by DoE, before it being discharged into the recipient water bodies. Ensure the internal roads/hard surfaces in the construction yards/construction camps that generate has storm water drainage to accommodate high runoff during downpour and that there is no stagnant water in the area at the end of the downpour. Construct wide drains instead of deep drains to avoid sand deposition in the drains that require frequent cleaning. Provide appropriate silt collector and silt screen at the inlet and manholes and periodically clean the drainage system to avoid drainage congestion. Protect natural slopes of drainage channels to ensure adequate storm water drains. Regularly inspect and maintain all drainage channels to assess and alleviate any drainage congestion problem. Reduce infiltration of contaminated drainage through storm water management design.
Ponding of water	Health hazards due to mosquito breeding	 The Contractor shall Do not allow ponding/storage of water especially near the waste storage areas and construction camps
		 Discard all the storage containers capable of storing water, after use or store them in inverted position.

ESCoP 5: Soil Quality Management

Project Activity/ Impact Source	Environmental Impacts	Mitigation Measures/ Management Guidelines
Filling of Sites with dredge spoils	Soil contamination will occur from drainage of dredged spoils	 The Contractor shall Ensure that dredged sand used for land filling shall be free of pollutants. Prior to filling, sand quality shall be tested to confirm whether soil is pollution free. Sediments shall be properly compacted. Top layer shall be the 0.5 m thick clay on the surface and boundary slopes along with grass. Suitable soils shall construct side Slope of Filled Land of 1:2 with proper compaction as per design. Slope surface shall be covered by top soils/ cladding materials (0.5m thick) and grass turfing with suitable grass. Leaching from the sediments shall be contained to seep into the subsoil or shall be discharged into settling lagoons before final disposal. No sediment laden water in the adjacent lands near the construction sites, and/or wastewater of

Project Activity/ Impact Source	Environmental Impacts	Mitigation Measures/ Management Guidelines
		suspended materials excessive of 200mg/l from dredge spoil storage/use area in the adjacent agricultural lands.
Storage of	Spillage of hazardous and	The Contractor shall
hazardous and toxic chemicals	toxic chemicals will contaminate the soils	 Strictly manage the wastes management plans proposed in ECP1 and storage of materials in ECP2 Construct appropriate spill contaminant facilities for all fuel storage areas Establish and maintain a hazardous materials register detailing the location and quantities of hazardous substances including the storage, use
		 of disposals Train personnel and implement safe work practices for minimizing the risk of spillage Identify the cause of contamination, if it is reported, and contain the area of contamination. The impact may be contained by isolating the source or implementing controls around the affected site Remediate the contaminated land using the most appropriate available method to achieve required commercial/industrial guideline validation results.
Construction	Erosion from	The Contractor shall
material stock	construction material	• Protect the toe of all stockpiles, where erosion is
piles	stockpiles may contaminate the soils	likely to occur, with silt fences, straw bales or bunds.

ESCoP	6:	Тор	Soil	Management
-				

Project Activity/ Impact Source	Environmental Impacts	Mitigation Measures/ Management Guidelines
Land clearing and earth works	Earthworks will impact the fertile top soils that are enriched with nutrients required for plant growth or agricultural development	 The Contractor shall Strip the top soil to a depth of 15 cm and store in stock piles of height not exceeding 2m. Remove unwanted materials from top soil like grass, roots of trees and similar others. The stockpiles will be done in slopes of 2:1 to reduce surface runoff and enhance percolation through the mass of stored soil. Locate topsoil stockpiles in areas outside drainage lines and protect from erosion. Construct diversion channels and silt fences around the topsoil stockpiles to prevent erosion and loss of topsoil. Spread the topsoil to maintain the physico-chemical and biological activity of the soil. The stored top soil will be utilized for covering all disturbed area and along the proposed plantation sites Prior to the re-spreading of topsoil, the ground surface will be ripped to assist the bunding of the soil layers, water penetration and revegetation.
Transport	VehicularmovementoutsideROWortemporaryaccessroads	 The Contractor shall Limit equipment and vehicular movements to within the approved construction zone

Project Activity/ Impact Source	Environmental Impacts	Mitigation Measures/ Management Guidelines
	will affect the soil fertility of the agricultural lands	 Construct temporary access tracks to cross concentrated water flow lines at right angles Plan construction access to make use, if possible, of the final road alignment Use vehicle-cleaning devices, for example, ramps or wash down areas.

ESCoP 7:	Topography	v and Landscaping

Project Activity/ Impact Source	Environmental Impacts	Mitigation Measures/ Management Guidelines
Land clearing and earth works	Flood plains of the existing Project area will be affected by the construction of various project activities. Construction activities, especially earthworks, will change topography, disturb the natural rainwater/flood water drainage, and change the local landscape.	 The Contractor shall Ensure the topography of the final surface of all raised lands (construction yards, approach roads, access roads, bridge end facilities, etc.) are conducive to enhance natural draining of rainwater/flood water; Keep the final or finished surface of all the raised lands free from any kind of depression that insists water logging Undertake mitigation measures for erosion control/prevention by grass-turfing and tree plantation, where there is a possibility of rain-cut that will change the shape of topography. Cover the uncovered open surface immediately with no use of construction activities with grass-cover and tree plantation to prevent soil erosion and bring improved landscaping.

ESCoP 8: Air Quality Management

D 1 1 1 1 1	- · · · · ·	
Project Activity/	Environmental Impacts	Mitigation Measures/ Management Guidelines
Impact Source		
Construction vehicular traffic	Air quality can be adversely affected by vehicle exhaust emissions and combustion of fuels.	 The Contractor shall Fit vehicles with appropriate exhaust systems and emission control devices. Maintain these devices in good working condition. Operate the vehicles in a fuel-efficient manner Cover haul vehicles carrying dusty materials moving outside the construction site Impose speed limits on all vehicle movement at the worksite to reduce dust emissions Control the movement of construction traffic Water construction materials prior to loading and transport Service all vehicles regularly to minimize emissions Limit the idling time of vehicles not more than 2 minutes.
Construction machinery	Air quality can be adversely affected by emissions from machinery and combustion of fuels.	 The Contractor shall Fit machinery with appropriate exhaust systems and emission control devices. Maintain these devices in good working condition in accordance with the specifications defined by their manufacturers to maximize combustion efficiency and minimize the contaminant emissions. Proof or maintenance register shall be required by the

Project Activity/	Environmental Impacts	Mitigation Measures/ Management Guidelines
Impact Source		
		 equipment suppliers and contractors/subcontractors Focus special attention on containing the emissions from generators Machinery causing excess pollution (e.g. visible smoke) will be banned from construction sites Service all equipment regularly to minimize emissions Provide filtering systems, duct collectors or humidification or other techniques (as applicable) to the concrete batching and mixing plant to control the particle emissions in all its stages, including unloading, collection, aggregate handling, cement dumping, circulation of trucks and machinery inside the installations
Construction activities	Dust generation from construction sites, material stockpiles and access roads is a nuisance in the environment and can be a health hazard.	 The Contractor shall Water the material stockpiles, access roads and bare soils on an as required basis to minimize the potential for environmental nuisance due to dust. Increase the watering frequency during high risk periods (e.g. high winds). Stored materials such as gravel and sand shall be covered and confined to avoid their being wind-drifted Minimize the extent and period of exposure of the bare surfaces Reschedule earthwork activities or vegetation clearing activities, where practical, if necessary to avoid during periods of high wind and if visible dust is blowing off-site Restore disturbed areas as soon as practicable by vegetation/grass-turfing Store the cement in silos and minimize the emissions from silos by equipping them with filters. Establish adequate locations for storage, mixing and loading of construction materials, in a way that dust dispersion is prevented because of such operations Crushing of rocky and aggregate materials shall be wet-crushed, or performed with particle emission control systems.

ESCoP 9: Noise and Vibration Management

Project Activity/ Impact Source	Environmental Impacts	Mitigation Measures/ Management Guidelines
Construction vehicular traffic	Noise quality will be deteriorated due to vehicular traffic	 The Contractor shall Maintain all vehicles in order to keep it in good working order in accordance with manufactures maintenance procedures Ensure all drivers comply with the traffic codes concerning maximum speed limit, driving hours, etc. Organize the loading and unloading of trucks, and handling operations for the purpose of minimizing construction noise on the work site

Project Activity/	Environmental Impacts	Mitigation Measures/ Management Guidelines
Impact Source		
Construction machinery	Noise and vibration may have an impact on people, property, fauna, livestock and the natural environment.	 The Contractor shall Appropriately site all noise generating activities to avoid noise pollution to local residents Use the quietest available plant and equipment Modify equipment to reduce noise (for example, noise control kits, lining of truck trays or pipelines) Maintain all equipment to keep it in good working order in accordance with manufacturers maintenance procedures. Equipment suppliers and contractors shall present proof of maintenance register of their equipment. Install acoustic enclosures around generators to reduce noise levels. Fit high efficiency mufflers to appropriate construction equipment Avoid the unnecessary use of alarms, horns and sirens.
Construction activities	Noise and vibration may impact people, property, fauna, livestock and the natural environment.	 The Contractor shall Notify adjacent landholders prior any typical noise events outside of daylight hours Educate the operators of construction equipment on potential noise problems and the techniques to minimize noise emissions Employ best available work practices on-site to minimize occupational noise levels Install temporary noise control barriers where appropriate Notify affected people if major noisy activities will be undertaken, e.g. pile driving Plan activities on site and deliveries to and from site to minimize impact Monitor and analyze noise and vibration results and adjust construction practices as required. Avoid undertaking the noisiest activities, where possible, when working at night near the residential areas.

ESCoP 10: Protection of Flora

Project Activity/ Impact Source	Environmental Impacts	Mitigation Measures/ Management Guidelines
Vegetation clearance	Local flora is important to provide shelters for the birds, offer fruits and/or timber/fire wood, protect soil erosion, and keep the environment very friendly to human living. As such damage to flora has wide range of adverse environmental impacts.	 The Contractor shall Reduce disturbance to surrounding vegetation Use appropriate type and minimum size of machine to avoid disturbance to adjacent vegetation. Get approval from supervision consultant for clearance of vegetation. Make selective and careful pruning of trees where possible to reduce need of tree removal. Control noxious weeds by disposing of at designated dump site or burn on site. Clear only the vegetation that needs to be cleared in accordance with the plans. These measures are

Project Activity/ Impact Source	Environmental Impacts	Mitigation Measures/ Management Guidelines
		 applicable to both the construction areas as well as to any associated activities such as sites for stockpiles, disposal of fill and construction of diversion roads, etc. Do not burn off cleared vegetation – where feasible, chip or mulch and reuse it for the rehabilitation of affected areas, temporary access tracks or landscaping. Mulch provides a seed source, limiting embankment erosion, retaining soil moisture and nutrients, and encourages regrowth and protection from weeds. Return topsoil and mulched vegetation (in areas of native vegetation) to approximately the same area of the roadside it came from. Avoid work within the drip-line of trees to prevent damage to the tree roots and compacting the soil. Minimize the time the ground is exposed or excavation left open by clearing and re-vegetating the area at the earliest possible time. Ensure excavation works occur progressively and revegetation done at the earliest Provide adequate knowledge to the workers regarding nature protection and the need of avoid felling trees during construction Supply appropriate fuel in the work caps to prevent fuel wood collection

ESCoP 11: Protection of Fauna

Project Activity/ Impact Source	Environmental Impacts	Mitigation Measures/ Management Guidelines
Construction activities	The location of construction activities can result in the loss of wild life habitat and habitat quality.	 The Contractor shall Limit the construction works within the designated sites allocated to the contractors Check the site for animals trapped in, or in danger from site works and use a qualified person to relocate the animal.
	Impact on migratory birds, its habitat and its active nests	 The Contractor shall Not be permitted to destruct active nests or eggs of migratory birds Minimize the tree removal during the bird breeding season. If works must be continued during the bird breeding season, a nest survey will be conducted by a qualified biologist prior to commence of works to identify and located active nests Minimize the release of oil, oil wastes, or other substances harmful to migratory birds to any waters or areas frequented by migratory birds.
Vegetation clearance	Clearance of vegetation may impact shelter, feeding and/or breeding and/or physical destruction and severing of habitat areas	 The Contractor shall Restrict the tree removal to the minimum required. Retain tree hollows on site, or relocate hollows, where appropriate

Project Impact So	Activity/ urce	Environmental Impacts	Mitigation Measures/ Management Guidelines
			 Leave dead trees where possible as habitat for fauna Fell the hollow bearing trees in a manner which reduces the potential for fauna mortality. Felled trees will be inspected after felling for fauna and if identified and readily accessible will be removed and relocated or rendered assistance if injured. After felling, hollow bearing trees will remain unmoved overnight to allow animals to move of their own volition.
Constructi camps	on	Illegal poaching	 The Contractor shall Provide adequate knowledge to the workers regarding protection of flora and fauna, and relevant government regulations and punishments for illegal poaching.

ESCoP 12: Protection of Fisheries

Ducient Activity	Fundance and all loss and a	Mitigation Management Cuidaling
Project Activity/	Environmental Impacts	Mitigation Measures/ Management Guidelines
Impact Source		
Construction activities in River and Floodplain Water	The main potential impacts to fisheries are hydrocarbon spills and leaks from riverine transport and disposal of wastes into the river and floodplain water	 The Contractor shall Ensure the riverine transports, vessels and ships are well maintained and do not have oil leakage to contaminate river water. Contain oil immediately on river in case of accidental spillage from vessels and ships and in this regard, make an emergency oil spill containment plan to be supported with enough equipment, materials and human resources Do not dump wastes, be it hazardous or nonhazardous into the nearby water bodies or in the river.
	The main potential impacts to aquatic flora and fauna River are increased suspended solids from earthworks erosion, sanitary discharge from work camps, and hydrocarbon spills	 The Contractor shall follow mitigation measures proposed in ECoP 3: Water Resources Management and EC4: Drainage Management
Construction activities on the land	Filling of ponds for site preparation will impact the fishes	 The Contractor shall Inspect any area of a water body containing fish that is temporarily isolated for the presence of fish, and all fish shall be captured and released unharmed in adjacent fish habitat Install and maintain fish screens etc. on any water intake with drawing water from any water body that contain fish.

ESCoP 13: Road Transport and Road Traffic Management

Project Activity/ Impact Source	Environmental Impacts	Mitigation Measures/ Management Guidelines
Construction	Increased traffic use of	The Contractor shall
vehicular traffic	road by construction	• Prepare and submit a traffic management plan to
	vehicles will affect the	the DSM for his approval at least 30 days before

Project Activity/	Environmental Impacts	Mitigation Measures/ Management Guidelines
Impact Source	Environmental impacts	white a surest wand content of the surest
	movement of normal road traffics and the safety of the road-users.	 commencing work on any project component involved in traffic diversion and management. Include in the traffic management plan to ensure uninterrupted traffic movement during construction: detailed drawings of traffic arrangements showing all detours, temporary road, temporary bridges temporary diversions, necessary barricades, warning signs / lights, and road signs. Provide signs at strategic locations of the roads complying with the schedules of signs contained in the Bangladesh Traffic Regulations. Install and maintain a display board at each important road intersection on the roads to be used during construction, which shall clearly show the following information in Bangla: Location: Village name Duration of construction period Period of proposed detour / alternative route Suggested detour route map Name and contact address/telephone number of the concerned personnel Name and contact address / telephone number of the Contractor Inconvenience is sincerely regretted.
	Accidents and spillage of	The Contractor shall
	fuels and chemicals	 Restrict truck deliveries, where practicable, to day time working hours. Restrict the transport of oversize loads. Operate road traffics/transport vehicles, if possible, to nonpeak periods to minimize traffic disruptions. Enforce on-site speed limit

ESCoP 14: Construction Camp Management
--

Project Activity/ Impact Source	Environmental Impacts	Mitigation Measures/ Management Guidelines
Siting and Location of construction camps	Campsites for construction workers are the important locations that have significant impacts such as health and safety hazards on local resources and infrastructure of nearby communities.	 The Contractor shall Locate the construction camps at acceptable areas from an environmental, cultural or social point of view. Consider the location of construction camps away from communities in order to avoid social conflict in using the natural resources such as water or to avoid the possible adverse impacts of the construction camps on the surrounding communities. Submit to the DSM for approval a detailed layout plan for the development of the construction camp showing the relative locations of all temporary buildings and facilities that are to be constructed together with the location of site roads, fuel storage areas (for use in power supply generators), solid waste management and

Project Activity/ Impact Source	Environmental Impacts	Mitigation Measures/ Management Guidelines
		 dumping locations, and drainage facilities, prior to the development of the construction camps. Local authorities responsible for health, religious and security shall be duly informed on the set up of camp facilities so as to maintain effective surveillance over public health, social and security matters
Construction Camp Facilities	Lack of proper infrastructure facilities, such as housing, water supply and sanitation facilities will increase pressure on the local services and generate substandard living standards and health hazards.	 The Contractor shall provide the following facilities in the campsites: Adequate housing for all workers Safe and reliable water supply. Water supply from deep tube wells of 300 m depth that meets the national standards Hygienic sanitary facilities and sewerage system. The toilets and domestic waste water will be collected through a common sewerage. Provide separate latrines and bathing places for males and females with total isolation by wall or by location. The minimum number of toilet facilities required is one toilet for every ten persons. Treatment facilities for sewerage of toilet and domestic wastes Storm water drainage facilities. Both sides of roads are to be provided with shallow v drains to drain off storm water to a silt retention pond which shall be sized to provide a minimum of 20 minutes retention of storm water flow from the whole site. Channel all discharge from the silt retention pond to natural drainage via a grassed swale at least 20 meters in length with suitable longitudinal gradient. Paved internal roads. Ensure with grass/vegetation coverage to be made of the use of top soil that there is no dust generation from the loose/exposed sandy surface. Pave the internal roads of at least haring-bond bricks to suppress dusts and to work against possible muddy surface during monsoon. Provide child crèches for women working construction site. The crèche shall have facilities for dormitory, kitchen, indoor and outdoor play area. Schools shall be attached to these crèches so that children are not deprived of education whose mothers are construction workers Provide in-house community/common entertainment duelts by the construction camps to be discouraged/prohibited to the extent possible.
Disposal of waste	Management of wastes is crucial to minimize impacts on the environment	 The Contractor shall Ensure proper collection and disposal of solid wastes within the construction camps Insist waste separation by source; organic wastes in one pot and inorganic wastes in another pot at household level.

Project Activity/ Impact Source	Environmental Impacts	Mitigation Measures/ Management Guidelines
		 Store inorganic wastes in a safe place within the household and clear organic wastes on daily basis to waste collector. Establish waste collection, transportation and disposal systems with the manpower and equipment/vehicles needed. Dispose organic wastes in a designated safe place on daily basis. At the end of the day cover the organic wastes with a thin layer of sand so that flies, mosquitoes, dogs, cats, rats, are not attracted. One may dig a large hole to put organic wastes in it; take care to protect groundwater from contamination by leachate formed due to decomposition of wastes. Cover the bed of the pit with impervious layer of materials (clayey or thin concrete) to protect groundwater from contamination. Locate the garbage pit/waste disposal site min 500 m away from the residence so that peoples are not disturbed with the odor likely to be produced from anaerobic decomposition of wastes at the waste dumping places. Encompass the waste dumping place by fencing and tree plantation to prevent children from entering and playing. Do not establish site specific landfill sites. All solid waste will be collected and removed from the work camps and disposed in approval waste disposal sites.
Fuel supplies for cooking purposes	Illegal sourcing of fuel wood by construction workers will impact the natural flora and fauna	 The Contractor shall Provide fuel to the construction camps for their domestic purpose to discourage them from using fuelwood or other biomass. Made available alternative fuels like natural gas or kerosene on ration to the workforce to prevent them using biomass for cooking. Conduct awareness campaigns to educate workers on preserving and protecting the project area's biodiversity and wildlife, and relevant government regulations and punishments on wildlife protection.
Health and Hygiene	There will be a potential for diseases to be transmitted including malaria, exacerbated by inadequate health and safety practices. There will be an increased risk of work crews spreading sexually transmitted infections and HIV/AIDS. Special attentions should be paid to limit the spread of COVID-19	 The Contractor shall Provide adequate health care facilities within construction sites. Provide first aid facility round the clock. Maintain stock of medicines in the facility and appoint fulltime designated first aider or nurse. Provide ambulance facility for the laborers during emergency to be transported to nearest hospitals. Initial health screening of the laborers coming from outside areas Train all construction workers in basic sanitation and health care issues and safety matters, and on the specific hazards of their work Provide HIV awareness programming, including STI (sexually transmitted infections) and HIV

Project Activity/ Impact Source	Environmental Impacts	Mitigation Measures/ Management Guidelines
		 information, education and communication for all workers on regular basis Complement educational interventions with easy access to condoms at campsites as well as voluntary counseling and testing Provide adequate drainage facilities throughout the camps to ensure that disease vectors such as stagnant water bodies and puddles do not form. Regular mosquito repellant sprays during monsoon. Carryout short training sessions on best hygiene practices to be mandatorily participated by all workers. Place display boards at strategic locations within the camps containing messages on best hygienic practices Regular temperature checking, strict use of PPE including masks should be ensured
Safety	In adequate safety facilities to the construction camps may create security problems and fire hazards	 Sanitization facility should be established The Contractor shall Provide appropriate security personnel (police / home guard or private security guards) and enclosures to prevent unauthorized entry in to the camp area. Maintain register to keep a track on a head count of persons present in the camp at any given time. Encourage use of flameproof material for the construction of labor housing / site office. Also, ensure that these houses/rooms are of sound construction and capable of withstanding wind storms/cyclones. Provide appropriate type of firefighting equipment suitable for the construction camps Display emergency contact numbers clearly and prominently at strategic places in camps. Communicate the roles and responsibilities of laborers in case of emergency in the monthly meetings with contractors Special supervisions, training session to avoid SEA/SH within the camps
Site Restoration	Restoration of the construction camps to original condition requires demolition of construction camps.	 The Contractor shall Dismantle and remove from the site all facilities established within the construction camp including the perimeter fence and lockable gates at the completion of the construction work. Dismantle camps in phases and as the work gets decreased and not wait for the entire work to be completed Give prior notice to the laborers before demolishing their camps/units Maintain the noise levels within the national standards during demolition activities Different contractors shall be hired to demolish different structures to promote recycling or reuse of demolished material.

Project Activity/ Impact Source	Environmental Impacts	Mitigation Measures/ Management Guidelines
		 Reuse the demolition debris to a maximum extent. Dispose remaining debris at the designated waste disposal site. Handover the construction camps with all built facilities as it is if agreement between both parties (contactor and land-owner) has been made so. Restore the site to its condition prior to commencement of the works or to an agreed condition with the landowner. Not make false promises to the laborers for future employment in O&M of the project.

Project Activity/ Impact Source	Environmental Impacts	Mitigation Measures/ Management Guidelines
Construction activities near religious and cultural sites	Disturbance from construction works to the cultural and religious sites, and contractors lack of knowledge on cultural issues cause social disturbances.	 The Contractor shall Communicate to the public through community consultation and newspaper announcements regarding the scope and schedule of construction and certain construction activities causing disruptions or access restriction. Do not block access to cultural and religious sites, wherever possible Restrict all construction activities within the foot prints of the construction sites. Stop construction works that produce noise (particularly during prayer time) shall there be any mosque/religious/educational institutions close to the construction sites and users make objections. Take special care and use appropriate equipment when working next to a cultural/religious institution. Stop work immediately and notify the site manager if, during construction, an archaeological or burial site is discovered. It is an offence to recommence work in the vicinity of the site until approval to continue is given by the DSM/PIU. Provide separate prayer facilities to the construction workers. Show appropriate behavior with all construction workers especially women and elderly people Allow the workers to participate in praying during construction time Resolve cultural issues in consultation with local leaders and supervision consultants Establish a mechanism that allows local people to raise grievances arising from the construction process. Inform the local authorities responsible for health, religious and security duly informed before commencement of civil works so as to maintain effective surveillance over public health, social and security matters

ESCoP 15: Cultural and Religious Issues

ESCoP 16: Worker Health and Safety

Project Activity/	Environmental Impacts	Mitigation Measures/ Management Guidelines
Impact Source	Linvironmental impacts	Witigation Weasuresy Wanagement Guidennes
Best practices	Construction works may pose health and safety risks to the construction workers and site visitors leading to severe injuries and deaths. The population in the proximity of the construction site and the construction workers will be exposed to a number of (i) biophysical health risk factors, (e.g., noise, dust, chemicals, construction material, solid waste, waste water, vector transmitted diseases etc.), (ii) risk factors resulting from human behavior (e.g., STD, HIV etc.) and (iii) road accidents from construction traffic.	 The Contractor shall Implement suitable safety standards for all workers and site visitors which shall not be less than those laid down on the international standards (e.g. International Labor Office guideline on 'Safety and Health in Construction; World Bank Group's 'Environmental Health and Safety Guidelines') and contractor's own national standards or statutory regulations, in addition to complying with the national standards of the Government of Bangladesh (e.g. 'The Bangladesh Labor Code, 2006') Provide the workers with a safe and healthy work environment, taking into account inherent risks in its particular construction activity and specific classes of hazards in the work areas, Provide personal protection equipment (PPE) for workers, such as safety boots, helmets, masks, gloves, protective clothing, goggles, full-face eye shields, and ear protection. Maintain the PPE properly by cleaning dirty ones and replacing them with the damaged ones. Safety procedures include provision of information, training and protective clothing to workers involved in hazardous operations and proper performance of their job Appoint an environment, health and safety manager to look after the health and safety of the workers Inform the local authorities responsible for health, religious and security duly informed before commencement of civil works and establishment of construction camps so as to maintain effective surveillance over public health, social and security matters. Provision of fine or handover to the law enforcing agency in case of any forced labor issues.
		appropriate PPE and sanitization facilities
	Child and pregnant labor	 The Contractor shall not hire children of less than 18 years of age and pregnant women or women who delivered a child within 8 preceding weeks, in accordance with the Bangladesh Labor Code, 2006
Accidents	Lack of first aid facilities and health care facilities in the immediate vicinity will aggravate the health conditions of the victims	 Provide health care facilities and first aid facilities are readily available. Appropriately equipped first-aid stations shall be easily accessible throughout the place of work Document and report occupational accidents, diseases, and incidents. Prevent accidents, injury, and disease arising from, associated with, or occurring in the course of work by minimizing, so far as reasonably practicable, the causes of hazards. In a manner consistent with good international industry practice.

Project Activity/ Impact Source	Environmental Impacts	Mitigation Measures/ Management Guidelines
Construction	Lack of proper	 Identify potential hazards to workers, particularly those that may be life-threatening and provide necessary preventive and protective measures. Provide awareness to the construction drivers to strictly follow the driving rules Provide adequate lighting in the construction area and along the roads The Contractor shall provide the following facilities in the construction and horizonal facilities in the constructing t
Camps	infrastructure facilities, such as housing, water supply and sanitation facilities will increase pressure on the local services and generate substandard living standards and health hazards.	 the campsites to improve health and hygienic conditions as mentioned in ECoP 17 Construction Camp Management Adequate ventilation facilities Safe and reliable water supply. Water supply from deep tube wells that meets the national standards Hygienic sanitary facilities and sewerage system. The toilets and domestic waste water will be collected through a common sewerage. Treatment facilities for sewerage of toilet and domestic wastes Storm water drainage facilities. Recreational and social facilities Safe storage facilities for petroleum and other chemicals in accordance with ECoP 2 Solid waste collection and disposal system in accordance with ECP1. Arrangement for trainings Paved internal roads. Security fence at least 2 m height.
Water and sanitation facilities at the construction sites	Lack of Water sanitation facilities at construction sites cause inconvenience to the construction workers and affect their personal hygiene.	 The contractor shall provide portable toilets at the construction sites, if about 25 people are working the whole day for a month. Location of portable facilities shall be at least 6 m away from storm drain system and surface waters. These portable toilets shall be cleaned once a day and all the sewerage shall be pumped from the collection tank once a day and shall be brought to the common septic tank for further treatment. Contractor shall provide bottled drinking water facilities to the construction workers at all the construction sites.
Other ECoPs	Potential risks on health and hygiene of construction workers and general public	 The Contractor shall follow the following ECPs to reduce health risks to the construction workers and nearby community ECoP 2: Fuels and Hazardous Goods Management ECoP 4: Drainage Management ECoP 10: Air Quality Management ECoP 11: Noise and Vibration Management ECoP 15: Road Transport and Road Traffic Management ECoP 16: River Transport management
Trainings	Lack of awareness and basic knowledge in health care among the construction workforce,	 The Contractor shall Train all construction workers in basic sanitation and health care issues (e.g., how to avoid malaria and

Project Activity/	Environmental Impacts	Mitigation Measures/ Management Guidelines
Impact Source	Environmental impacts	initigation incasures/ management outdennes
	make them susceptible to potential diseases.	 transmission of sexually transmitted infections (STI) HIV/AIDS and communicable diseases. Train all construction workers in general health and safety matters, and on the specific hazards of their work Training shall consist of basic hazard awareness, site specific hazards, safe work practices, and emergency procedures for fire, evacuation, and natural disaster, as appropriate. Commence the malaria, HIV/AIDS and STI education campaign before the start of the construction phase and complement it with a strong condom marketing, increased access to condoms in the area, and voluntary counseling and testing. Implement malaria, HIV/AIDS and STI education campaign targeting all workers hired, international and national, female and male, skilled, semi- and unskilled occupations, at the time of recruitment and thereafter pursued throughout the construction phase on ongoing and regular basis. This shall be complemented by easy access to condoms at the workplace as well as to voluntary counseling and testing. Provision of wearing masks, PPE, sanitizer shall be ensured. Preparation of Gender and SEA/SH Action Plan which details the relevant mitigation measures both preventive and curative, and as well includes specific actions to promote gender and women empowerment.

ESCoP 17: Security Management

Project Activity/	Environmental Impacts	Mitigation Measures/ Management Guidelines
Impact Source Absence of Proper Security Management	May affect the project economically and also result in loss of resources	 The contractor shall ensure Code of conduct, behavior commitments, clear and accessible disciplinary process, and grievance process; Engagement with communities about the project's impacts on community safety and security, awareness raising concerning the Code of Conduct commitment and project grievance mechanism, as outlined in the Stakeholder Engagement Plan (SEP) Policy on "use of force" and clarity on proportionality to risk. The use of force by direct or contracted workers in providing security should not be sanctioned except when used for preventive and defensive purposes in proportion to the nature and extent of the threat. Incident reporting: means of receiving and reporting incidents and allegations, and guidelines for receiving and following up on them, including procedures for reporting to the Borrower and the Bank, as required. Site access control: guidelines for security personnel on how to interact with community members seeking access to a project site or raising a concern (for example, training on the grievance mechanism and Code of Conduct).

Project Activity/ Impact Source	Environmental Impacts	Mitigation Measures/ Management Guidelines
		 Any allegations of criminal behavior should be reported to relevant authorities, whether from private or public security, employees or contractors. if sexual exploitation and abuse issues arise or are alleged during project implementation or supervision, Bank Management must be alerted immediately. Security-related allegations or incidents can include issues such as theft, abuse of power and retaliation, sexual harassment and exploitation, and bribery and corruption.¹⁹

¹⁹ https://documents1.worldbank.org/curated/en/692931540325377520/Environment-and-Social-Framework-ESF-Good-Practice-Note-on-Security-Personnel-English

Annex E: Terms of Reference (ToR) of the ESIA Study

Introduction: World Bank is currently funding a regional infrastructure development program "Accelerating Transport and Trade Connectivity in Eastern South Asia (ACCESS) – Bangladesh Phase 1 Project" adopts a Multiphase Programmatic Approach (MPA) and will be implemented in several phases over a period of 10-12 years.

Phase 1 of the Program will comprise of US\$690m in IDA financing in total: for Bangladesh. In Bangladesh, the Program include 3 (three) components: (a) upscaling and modernization of 3 land ports at Bhomra, Benapole and Burimari with Bangladesh Land Port Authority (BLPA) as implementing agency (IA) (b) the development of automated border management systems at selected border points to be implemented by National Board of Revenue (NBR). The works are expected to include, among other things, warehouses, stack yards, truck terminal, chassis terminal, passenger shed, godown (warehouse), a passenger terminal with parking area, transshipment yard, mosque, workshop, medical center, pedestrian road laboratories and the required-service facilities and buildings. A consulting firm will prepare the scope of development for phase 1 under the new ACCESS Program.

Given the extend of the project, the potential environmental and social risks and impacts of the program could be adverse and significant, covering a larger area of influence. Land acquisition and involuntary resettlement will be very insignificant and few number of mature trees will be felled down along the considered Right of Way (RoW). Environment, occupational and community health, safety, and labour issues will also be significant, particularly along the corridor and transport and access routes during construction. This Environmental and Social Management Framework (ESMF) is required to draft for the project to identify the required environmental and social management measures that need to be taken by the project authorities in IAs during the planning, design, construction and operations of the project, in order to ensure compliance with the Government of Bangladesh own requirements and those of the World Bank.

The risks and impacts of project interventions cannot be determined until the program or subproject details have been identified. Therefore, an ESMF was prepared for this project during appraisal mainly to address the potential environmental and social, labour, Environment, Health and Safety (EHS) and stakeholder's engagement issues related to individual IA's sub-projects to be implemented under the project. All the potential major environmental and social impacts along with mitigation and management measures have been compiled in the form of ESMF. More particularly, this ESMF highlights the requirements related to the 10 Environment and Social Standards (ESSs) of the World Bank Environmental and Social Framework (ESF).

Objectives of the ESIA: The objective of the assignment is to carry out the tasks related to environmental aspects in light of the ToR. These include preparation of the Environmental Impact Assessment (including ESMP) of the BRSP.

Scope of Services: Carry out an overall Environmental and Social Impact Assessment (ESIA) and prepare Environmental and Social Management Plan (ESMP) for the project area covered under the project. ESIA and ESMP would be prepared according to the World Bank ESSs and the GoB procedures. The Consultant shall familiarize themselves with the project details and components. The Consultant should interact with other preparation consultants of PIU to determine best way of conducting environment activities. Consultant shall appropriately plan the timing of the deliverables.

The major activities to be carried out will include, but not limited to the following:

A. Review the ESMF Report

- a. Review of the ESMF report;
- b. Review the preliminary Baseline report prepared on the basis of reconnaissance field investigations carried out during ESMF preparation;
- c. Determine any gaps particularly in the ESMF;

B. Review the Project details

- a. Obtain from the IA and PIU consultants all the details about the project;
- b. Hold meetings with the PIU team to understand the scope and nature of work;

C. Scoping

- a. Carry out reconnaissance field visit. On the basis of this field visit and review of the project details, carry out scoping for the ESIA study. Screen out the impacts that are not likely to take place and prepare a list of potential impacts that are likely to take place.
- Prepare criteria to be used to determine the program influence area for conducting ESIA;
- c. Specify the boundaries of the study area for the assessment (project influence area): canal area, river basin/catchments, land use, the drainage area and patterns, aquaculture and other development interventions current and proposed, watersheds, access to sensitive/remote areas such as parks/ reserves/forests/agriculture land, elements of transport development program in the area.

D. Describe the Proposed Project

- a. Provide information on the following: location of all project-related development sites and general layout and extent of facilities at project-related development sites; diagrams/drawings of proposed structures; design basis, size, capacity; preconstruction activities; construction activities (land clearing, land grading, worker camps, if any), schedule, staffing and support, facilities and services; operation and maintenance activities, staffing and support, facilities and services; management of risks, including health and safety; life expectancy for major components. Components may include any or all of the following: structural measures; dikes and levees; drainage, and nonstructural measures, service road and route(s), adjustments to alignments of canals, including earthworks; fish passes and regulator, repair/replacement of infrastructures; and resettlement sites. Also describe sources of materials used during proposed works; generation of wastes and their disposal, expected volume of use, construction-related vehicular traffic; resettlement, land acquisition, safety features; staffing and accommodation of employees, including site clearance, scheduling of project activities, approximate quantity and likely source of construction materials.
- b. Provide maps and diagrams with appropriate scales to illustrate the general setting of project-related development sites and key project components. These maps and diagrams shall include overall project layout, details of individual components, project time schedule, and any related aspects.

E. Analysis of Alternatives

- a. An examination and evaluation of the project and potential alternative of not proceeding with it will be taken into consideration in the ESIA. The evaluation will include:
 - An analysis of the alternative means of carrying out the Project, including need for the project, alternative sites, alternate projects and variations to the scope of the project (major components included and excluded) and if any of the alternatives could result in a minimization of adverse impacts. A comparison of their environmental and technical performance potential and other relevant variables will be included for the project components.
 - A discussion on the status of any ongoing analyses, including a discussion of the options not chosen and the rationale for their exclusion.
 - Contingency plans if major project components or methods prove infeasible or do not perform as expected; and
 - The implications of a delay in proceeding with the Project, or any phase of the Project.

• Examination of the 'do nothing' alternative

F. Description of the Environment

- a. Review the Baseline report prepared as part of the ESMF of the project and identify gaps if any. Obtain additional data as needed.
- b. Assemble and evaluate and baseline data on the environmental characteristics of the study area, including river basin/watershed, construction, resettlement sites, inundation, floodplain, and biological features (habitats and rare species, vegetation, fisheries, birds, terrestrial fauna), and floodplain (recession) agriculture. Include information on any changes anticipated before the project commences.
- c. Physical environment: geology, topography, soils, climate, surface and ground water hydrology, annual peak discharge, ambient air quality; noise; vehicular traffic; recurrence intervals of various peak discharges and peak stages of various discharges, erosion and sediment loading, existing/projected pollution discharges and receiving water quality; instances of flooding, siltation/erosion, depth, bottom topography of the rivers;
- d. Biological environment: ecology: flora and fauna, including rare or endangered species; sensitive natural habitats, including sanctuaries and reserves; biological connectivity; potential vectors for disease; exotics and aquatic weeds; application of pesticides and fertilizers (current and projected as agriculture production is expected to be increased);
- e. Socio-cultural environment: land use (including current crops and cropping patterns; fisheries and farm outputs and inputs; transportation; land tenure and land titling; present water supply and water uses (including current distribution of water resources); control over allocation of resource use rights; water and fisheries related human health problems; cultural sites, present and projected population; present land use/ownership; planned development activities; community structure; present and projected employment by industrial category; distribution of income, goods and services; recreation; public health; cultural properties; indigenous peoples, customs and aspirations; significant natural, cultural or historic sites, etc. Presence of HIV/AIDS and other sexually transmitted diseases;
- f. Provide location and union/upazila wise information on the project intervention and identify any critical aspects that need special consideration during design, construction and operation.

G. Stakeholder consultations

- a. Consultations need to be carried out at least twice, in accordance with the WB requirements: (a) shortly after environmental screening and before the terms of reference for the ESIA is finalized; and (b) once a draft ESIA report is prepared.
- b. Review the consultations carried out during the ESMF.
- c. Carry out consultations with institutional stakeholders including but not limited to officials from DoE, BLPA, RHD, BGB and also with local, national, and international NGOs, and other organization as appropriate and relevant.
- d. Carry out comprehensive consultations with primary stakeholders, particularly the communities to be positively and negatively affected by the project.
- e. Relevant materials will be provided to affected groups in a timely manner prior to consultations and in a form and language that is understandable and accessible to the groups being consulted. The Consultant should maintain a record of the public consultation (written and video and pictorial proof) and the records should indicate: means other than consultations (e.g., surveys) used to seek the views of affected stakeholders; the date and location of the consultation meetings, a list of the attendees and their affiliation and contact address; and, summary minutes.

H. Determination of the Potential Impacts of and Impacts on the Proposed Project

a. Review the impact assessment carried out during the ESMP and identify gaps if any.

- b. Review the ESMP compliance for the ESMF, particularly review the institutional setup, implementation of mitigation measures, environmental monitoring and documentation, environmental monitoring reports, environmental quarterly progress reports, and other reports. Determine gaps if any; also determine impracticality and or inappropriateness of any ESMP aspect such as institutional set up, mitigation measures, monitoring measures, and others.
- c. This analysis will require in depth interpretation. This analysis distinguishes between significant positive and negative impacts, direct and indirect impacts, and immediate and long-term impacts. Identify impacts that are unavoidable or irreversible. Wherever possible, describe impacts quantitatively, in terms of environmental costs and benefits. Assign economic values when feasible. Characterize the extent and quality of available data, explaining significant information deficiencies and any uncertainties associated with predictions of impact. Compare the impact with the baseline. Provide ToRs for studies to obtain the missing information. Special attention should be given to the environmental impact those identified during the screening process of ESMF.

I. Development of an Environmental and Social Management Plan (ESMP)

- a. Review the ESMP included guideline in the ESMF.
- b. Identify key mitigation and enhancement approaches and prepare the impact specific mitigation measures. Estimate the mitigation measures' impacts and costs and the institutional and training requirements to implement them. If appropriate, assess compensation to affected parties for impacts that cannot be mitigated. Prepare an ESMP, including proposed work programs, budget estimates, schedules, staffing and training requirements, and other necessary support services to implement the mitigating measures, monitoring, etc. Include measures for emergency response to accidental events (e.g., entry of raw sewage or toxic wastes into rivers, streams).
- c. Prepare a detailed plan to monitor the implementation of mitigating measures and the impacts of the project during rehabilitation and operation (e.g., emission and ambient levels of pollutants where these may be detrimental to human health, soil erosion, changes in the floodplain). Include in the plan an estimate of capital and operating costs and a description of other inputs (such as training and institutional strengthening) needed to implement the plan. Include a regular schedule of monitoring the quality of surface and ground waters to ensure that mitigation measures are effective. Provide guidance for reporting and enforcement and conducting environmental audits.
- d. Estimate the costing of ESMP, environmental and social code of practices (ESCoPs) and provide necessary clauses for incorporating in the bid document.
- e. Review the responsibilities and capability of institutions at local, provincial/regional, and national levels and recommend steps to strengthen or expand them so that the ESMP may be effectively implemented. The recommendations may extend to new laws and regulations, new agencies or agency functions, inter-sectoral arrangements, management procedures and training, staffing, operation and maintenance training, budgeting and financial support.
- f. An outline of the contents of the ESMP to be included in the project's Operational Manual should be provided along with environmental/social protection clauses for contracts and specifications.
- g. Define the roles and responsibilities of officials, staff, consultants, and IA's contractors on environmental and social management.
- h. Describe in details who will (a) implement the environmental mitigation activities (b) carrying out environmental monitoring; (c) supervise environmental mitigation and monitoring; (d) design, implement and apply the environmental management information system (EMIS); and (e) prepare quarterly progress report on environmental management;

ESIA Report Compilation

- a. Finalize the draft ESIA incorporating the comment from the consultation (see Annex D for the ESIA structure);
- b. Translate and finalize the executive summary of ESIA in Bengali.

Team composition and qualifications:

The assignment requires interdisciplinary analysis with specialized sector knowledge (i.e., ecology, fisheries, marine sciences, water resource and hydrology). The general skills required of the Environmental Safeguard team are: environmental management planning, civil engineer(s), with particular experience in road projects, river/canal re-excavation, general construction, growth center establishment, wildlife and aquatic biologist depending upon the predicted impacts, land use planner, sociologist, archaeologist and communications/stakeholder engagement. The consulting team must be able to demonstrate appropriate skill mix and depth of experience to cover all areas of the proposed analysis, including incorporation of other specialized skill sets where required. A Team Leader shall lead the consulting team with at least 10 years of experience leading ESIA studies, including prior international experience on similar types of LGED projects, and prior experience as either team leader or deputy team leader on at least one (1) previous major ESIA for World Bank funded projects.

Reporting

The consultant will report to the Project Director, ACCESS MPA.

Annex F: Outline of ESIA Reports

Executive Summary

This should be standalone and concisely provides a good summary of the project, the policy, and regulatory frameworks, summary of consultations with critical stakeholders, a summary of key baseline information relevant to the analysis of key impacts, a summary of key and site-specific impacts, a summary of key measures to address land port-specific impacts, implementation arrangements for the ESMP with an estimated budget. The ES should be accompanied by a good and readable map showing the port's location, connecting transport corridors, and locations of ancillary facilities.

Chapter 1: Project Description

Describes the physical components of the port in full detail, including location, size, design elements, components, ancillary facilities such as borrow pits, quarry sites, workers camps, disposal areas, hauling & transport routes, etc. Maps, photos, and design details should be included. Estimates of resources required during construction and operation phases should be provided, with supporting calculations in annexes.

Chapter 2: Legal and Institutional Framework

These needs include an evaluation of the local laws and regulations (including relevant laws, regulations, and institutions on labor & working conditions and health & safety) vis a vis, the new ESF and 10 ES Standards, SEA/SH Good Practice Note, World Bank Group EHS Guidelines and Industry Sector Guidelines for Construction Material Extraction and relevant international treaties and protocols.

Chapter 3: Description of Environment (Baseline Data)

A specific description of the environment (Physical, Biological, and Socio-Economic) for each port and the surrounding area, its component activities, and ancillary facilities are required to ensure that key baseline information is up-to-date. In addition, baseline data for ESS2 and ESS4 will need to be collected.

Chapter 4: Stakeholder Engagement and Public Consultations

It should summarize the consultation processes, dates of consultations, who were consulted, issues raised, and how issues will be addressed by the project for each of the ports.

Information on the consultation process, dates of consultations, the person/ institutions consulted, issues raised, and how the project address issues and should.

Chapter 5: Environmental and Social Risks and Impacts

It is suggested to separate risk and impact assessment from mitigation. Thus, this chapter should focus on assessing the risks and impacts of the project related to all other relevant standards (ESS2, ESS3, ESS4, ESS5, ESS6, ESS7, ESS8), including stakeholder engagement, vulnerable groups, and assessment and management of environmental and social risks and impacts of contractors.

In addition, this chapter also needs to include cumulative impact assessment following IFC Good Practice Handbook on Cumulative Impact Assessment. This also needs to have indirect and induced impacts of the port development on valued ecosystem components.

It is suggested that a summary table be provided showing the locations, sensitive receptors, distance of the receptors from the project, and how the project will impact sensitive receptors.

Chapter 6: Mitigation Measures

This will be the ESMP, which should demonstrate the application of mitigation hierarchy (i.e., avoidance, minimization, mitigation, offset/ compensation) and should cover both generic mitigation measures for noise, dust, pollution, health & safety, etc. and site-specific measures for sensitive receptors, monitoring & audit, including grievance redress.

Where possible, technical specifications should be provided for generic and site-specific measures that can be readily adopted in the bidding documents.

This chapter should accompany a table summarizing the project phase, activities, risks & impacts, management measures that apply the mitigation hierarchy, responsible party, and indicative budget.

It should specify specific plans that will be prepared and implemented by the contractor before site mobilization, including but not limited to the Construction-ESMP, Traffic Management Plan, Health and Safety Plan, Labor Influx Management Plan, Workers' Camp Management Plan, Spoils Disposal Management Plan, Site Rehabilitation and Restoration Plan, Waste Management Plan, Material Extraction Plan, Gender and SEA/SH Action Plan etc.

The detailed specifications for the bidding documents' environmental, social, health, and safety (ESHS) requirements will be consistent with standard requirements in the Bank's 2017 SBD documents for ICB.

- a. The following needs to be clearly outlined:
- b. Unit cost and quantity of the mitigation measures
- c. Minimum specification of the measures
- d. Timing to implement the mitigation activities
- e. Provisions to be made in the contract (as a part of Special Condition of Contract) for Supervision Consultant and the Contractor

Chapter 7: Analysis of Alternatives

This chapter should assess and present different alternatives, including phased development, degree of mechanization during construction, the pace of construction, construction techniques, without the project scenario, etc. The pros and cons should be presented and rationale for their selection over other options.

Chapter 8: Key measures and actions for the Environmental and Social Commitment Plan (ESCP)

This summarizes key measures and actions and the timeframe required for the project to meet the requirements of the ESSs. This will build on the ESMP proposed under Chapter 6.

Chapter 9: Institutional Arrangements

This will be the Implementation Arrangements for the ESMP, including safeguard capacity assessment and staffing among the Employer, Construction Supervision Consultant (CSC), and Contractors.

In addition, this chapter should make clear the minimum EHS staffing at BLPA, Contractor, and the CSC.

The chapter should also outline the institutional arrangements during the operation phase, especially regarding environmental and social issues management.

Annex G: Outline of Labor Management Procedures

The Labor Management Procedures (LMP) is prepared to meet the objectives and requirements of the World Bank Environmental and Social Framework (ESF) Environmental and Social Standards (ESSs) 2 and 4 as well as the national Labor Laws of Bangladesh. This LMP assesses the potential risks and impacts of assignment of labor for the implementation of the Project activities by the Implementing Agencies (IAs)— and addresses them through mitigation measures in line with ESSs and Bangladesh Labor policies and provisions.

Various types of workers (Direct and Contracted), their estimated numbers, characteristics etc., as well as key potential environmental and social risks—such as unscrupulous labor practices, Occupational Health and Safety (OHS) issues, community risks, exclusion of the disadvantaged and the vulnerable from project benefit and engagement, exploitation of child/ forced/trafficked labor/beneficiaries as well potential health and safety issues while working under COVID-19 pandemic situation, are assessed and presented in an LMP. Mitigation measures to reduce such risks depend on the project's size, the potential Environmental and Social (ES) risks and impacts, the capacity of the implementing agencies to manage and mitigate the ES risks, and the context under which the project is being implemented.

Provisions of ESSs, Labor Act 2006 (including Amendments of 2013 and 2018), National Child Labor Elimination Policy 2010. Governmental and WHO guidelines for COVID-19 etc, should be studied to meet requirement and obligations. Major points of consideration that include Conditions of Employment, OHS, and Child/Forced Labor etc. have also been referred to as guidelines. Finally, a Grievance Redress Mechanism (GRM) for workers has to be established to raise any potential dissatisfaction or concern by anyone employed by the IAs and the PMUs.

Table of Contents for LMP

Acronym

- 1. Introduction
 - 1.1 Project Description
 - 1.2 Project Subcomponents
 - 1.3 Summary of Key Project Subcomponent Activities
 - 1.4 Project Area and Beneficiaries
 - 1.5 Project Management Overview
 - 1.6 Activity Level Environmental and Social Risk Management Responsibilities
- 2. Labour Use on the Project
 - 2.1 Categorization of the Workforce
 - 2.2 Project Labour Requirements
- 3. Potential Labour Risks
- 4. Overview of Labour Legislation
- 5. Roles and Responsibilities for Project Labour Management
 - 5.1 BLPA
 - 5.2 RHD
 - 5.3 NBR

5.4 RHD

- 6. Project Labour Policies and Procedures
 - 6.1 Terms and Conditions of Employment
 - 6.2 Age of Employment
 - 6.3 Occupational Health and Safety
 - 6.3.1 Workers' Rights to Refuse Unsafe Work Environments
 - 6.3.2 Sexual Exploitation and Abuse and Sexual Harassment
 - 6.3.3 Workers' Grievance Management
- Annex 1: WHO Guidance on OHS and Covid-19 Outbreak
- Annex 2: Code of Conduct for direct workers (other) and contracted workers

Annex H: Outline of Resettlement Policy Framework

An RPF can be prepared as part of the Environmental and Social Management Framework (ESMF) to provide guidance to client and implementing agencies in situations where sub-component/components may require the use of land on a temporary or permanent basis and/or through voluntary land donations. Accordingly, the RPF is prepared to set out the policies and procedures for preventing or mitigating adverse impacts related to involuntary land acquisition and resettlement because of proposed project and sub-projects. The RPF set also the process that need to be duly implemented regarding voluntary donation.

The purpose of the resettlement policy is to ensure that people and households affected by the project can maintain or improve their pre-project living standards. The objective of the RPF is to minimize involuntary resettlement and to provide a framework for assessing concerns of PAP and PAH who may be subject to loss of land, assets, livelihoods and well-being or living standards because of the construction of proposed project/sub-projects.

The RPF establishes guidelines for determining land loss eligibility and includes a description of what a voluntary land donation might entail. The RPF does not have comprehensive baseline information to define detailed compensation packages. These determinations can be completed at the Abbreviated Resettlement Action Plan (ARAP) or Resettlement Action Plan (RAP) stage of project implementation when more comprehensive and up-to-date project information is available.

Table of Contents for RPF

Acronyms and Abbreviations

Executive Summary

- 1. Introduction
- 1.1 Background
- 1.2 Purpose of The Studies
- 1.3 Resettlement Policy Framework for the Project
- 1.4 RPF Study Methodology
- 1.4.1 Contents of the RPF Report
- 2. Policy and Regulatory Framework
- 2.1 Introduction
- 2.2 Social Policies, Laws and Regulations of GoB
- 2.2.1 Constitutional Provisions
- 2.2.2 The Acquisition and Requisition of Immovable Property Ordinance, 1982
- 2.2.3 Other Relevant Acts
- 2.2.3.2 National Land-use Policy, 2001
- 2.2.3.2 The East Bengal State Acquisition and Tenancy Act 1950 (Act XV of 1951)
- 2.2.3.3 Bangladesh Labor Act, 2006
- 2.2.3.4 Regulation Related to Children

- 2.2.3.5 Regulation Related to Women
- 2.3 Operational Policies and Directives of The World Bank
- 2.3.1 Applicable World Bank Policies to Component 2 investments
- 2.3.2 Land Acquisition, Restrictions on Land Use and Involuntary Resettlement (ESS-5)
- 2.3.3 Public Consultation and Disclosure Requirements by The World Bank
- 2.3.3.1 Consultations
- 2.3.3.2 Disclosure
- 3. Project Description
- 3.1 Project Development Objective
- 3.2 Project Description
- 3.2.1 Project Components

3.2.1.1 Component 1: Investments in infrastructure, systems and procedures to modernize and improve key land ports essential for trade with India and Bhutan (US\$75 million) (BLPA-managed Component)

- 3.2.1.2 Component 3: National Single Window Implementation and Strengthening Customs Modernization (US\$67 million)
- 3.2.2 Proposed Developments in Land Ports
- 3.2.3 Proposed Developments
- 3.3 Implementing Agency and other Agencies Present at the Border
- 3.4 Implementation Schedule
- 3.5 General and Common Principles
- 3.5.1 Operational Options
- 3.5.2 Procedures
- 3. Infrastructure Requirements Land Requirement
- 4. Socio-Economic Baseline
- 4.1 Introduction
- 4.1.1 Economy
- 4.1.2 Rivers
- 4.1.3 Climate
- 4.1.4 Agriculture
- 4.1.5 Industry
- 4.2 Information on Sub-Project Locations
- 4.2.1.1 Position

- 4.2.1.2 Traffic
- 4.2.1.3 Present Features
- 4.3.1.4 Current Development Plans
- 4.3 Gender Issues
- 4.4 Consultations
- 4.4.1 Objectives of Consultations
- 4.5 Project Impacts
- 4.5.1 Proposed Management Measures
- 5. Resettlement Policy Framework (RPF)
- 5.1 Introduction
- 5.2 RPF Objectives
- 5.3 Resettlement Policy Framework
- 5.4 Procuring Lands
- 5.4.1 Willing Buyer and Willing Seller
- 5.4.1.1 Registration and Mutation of Records
- 5.4.2 Voluntary Land Donation
- 5.4.2.1 Rules for Transparency in Donation
- 5.4.3 Land Acquisition
- 5.4.3.1 Compensation Payment Norms
- 5.4.3.2 Eligibility for Compensation and Assistance
- 5.4.3.3 Compensation Principles and Standards
- 5.4.3.4 Displacement from Homesteads
- 5.4.3.5 Loss of Business, Employment and Rental Income
- 5.5 Eligibility and Entitlement Matrix
- 5.5.1 Eligibility Criteria
- 5.5.2 Compensation and Entitlements
- 5.6 Community Engagement
- 5.6.1 Stakeholder Participation
- 5.7 Special Attention to Women and Other Disadvantaged Groups
- 5.7.1 Disadvantaged Groups
- 5.7.2 Actions to be taken
- 5.7.2.1 Other Actions

- 5.8 Small Ethnic and Disadvantaged Communities Development Framework
- 5.9 Grievance Redress Mechanism (GRM)
- 5.9.1 Objective of the GRM
- 5.9.2 Scope of GRM
- 5.9.4 Phase One GRM under Safeguard Issues
- 5.9.4 Phase Two Establishment of Implementation Arrangements for Setting up Project Level
- GRM
- 5.9.5 Legal Options to Aggrieved Parties
- 5.9.6 Grievance Redress Service of The World Bank
- 5.10 Institutional Arrangements and Capacity Enhancement
- 5.11 Monitoring, Evaluation and Assessment
- 5.11.1 Social Monitoring Indicators
- 5.11.2 Capacity Enhancement
- 5.12 RPF Budget
- 5.13 non-Negotiables

Annex I: Outline of Resettlement Action Plan

The Resettlement Action Plan (RAP) outlines the procedures that the project implementing agency will follow and the actions that it will take to mitigate adverse effects, compensate losses, and provide development benefits to persons and communities affected by an investment project.

In accordance with ESS 5, the RAP follows these principles-

1) involuntary resettlement should be avoided

2) where involuntary resettlement is unavoidable, affected people should be compensated fully, and fairly for lost assets

3) involuntary resettlement should be conceived as an opportunity to improve the livelihoods of the affected people, and, undertaken accordingly; and,

4) people affected by involuntary resettlement, should be consulted, and involved in resettlement planning, to ensure that mitigation, and benefits are appropriate and sustainable.

Given that involuntary resettlement entails both the physical displacement of peoples, and the disruption of their livelihoods, a RAP details the outline of the rights, roles, and responsibilities of all parties involved in involuntary resettlement. The RAP must identify the full range of people affected by the project and justify their displacement after consideration of alternatives that would minimize or avoid displacement. The RAP outlines eligibility criteria for affected parties, establishes rates of compensation for lost assets, and describes levels of assistance for relocation and reconstruction of affected households.

Table of Contents

Chapter 1: Introduction

- 1.1 Background
- 1.2 Purpose of the Studies
- 1.3 Resettlement Policy Framework for the Project
- 1.4 Proposed Project Locations
 - 1.4.1 BLPA
 - 1.4.2 RHD
- 1.5 Infrastructure Requirements Land Requirement
 - 1.5.1 Overall Estimates of Land Acquisition and R&R
- 1.6 Preparation of Resettlement Action Plan
 - 1.6.1 RAP Preparation Methodology
 - 1.6.2. Cut-off date for the RAP
 - 1.6.3 Budget required to implement RAP

Chapter 2: Rapid Social Assessment

- 2.1 Baseline Description of Project Area .
- 2.2 Local Economy and Culture
 - 2.2.1 Income and poverty level

- 2.2.2 Occupation pattern
- 2.2.3 Land Holding Pattern and Tenure System
- 2.2.4 Literacy
- 2.2.5 Health Facilities and Sanitation
- 2.2.6 Indigenous People
- 2.2.7 Women Headed household and handicapped
- 2.3 Land Price

Chapter 3: Measures to Minimize Resettlement

- 3.1 Introduction
- 3.2 Potential Project Social Impacts
- 3.3 Positive Impact of the project

Chapter 4: Census and Socio-Economic Surveys

- 4.1 The Affected Persons
- 4.2 Types of Losses

Chapter 5: Consultation and Involvement of PAPs

- 5.1 Consultations
- 5.2 FGD Meetings
- 5.3 National Consultation

Chapter 6: Entitlement Framework

- 6.1 Land Acquisition and Compensation Policy Matrix
- 6.2 Compensation Mechanism

Relocation and

6.3 Income Restoration

Chapter 7: Institutional Arrangements

- 7.1 Institutional Set-up
- 7.2 Monitoring, Evaluation and Assessment
 - 7.2.1 Social Monitoring Indicators
- 7.3 Grievance Redress Mechanism (GRM)
 - 7.3.1 Scope of GRM
 - 7.3.2 Phase One GRM under Safeguard Issues
 - 7.3.3 Phase Two Establishment of Implementation Arrangements for Setting up

Project Level GRM

- 7.3.4 Legal Options to Aggrieved Parties
- 7.3.5 Grievance Redress Service of The World Bank
- 7.3.6 The role and responsibility of NGO

Chapter 8: Implementation Schedule

8.1 Implementation Schedule of Resettlement Plan

Chapter 9: Costs and Budgets

- 9.1 Budget
- 9.2 Minimum wage Calculation
- 9.3 Taxes
- 9.4 Information Disclosure
- 9.5 Disclosure

Annexure

Annex J: Example Outline of Environmental and Social Commitment Plan (ESCP)

The GoB will implement material measures and actions so that the Project is implemented in accordance with the Environmental and Social Standards (ESSs). This Environmental and Social Commitment Plan (ESCP) sets out material measures and actions.

Where the ESCP refers to specific plans or other documents, whether they have already been prepared or are to be developed, the ESCP requires compliance with all provisions of such plans or other documents. In particular, the ESCP requires compliance with the provisions set out in the ESMF/ESMP, SEP, LMP, RAP and GAP.

The table below summarizes the material measures and actions that are required as well as the timing of the material measures and actions. GoB is responsible for compliance with all requirements of the ESCP even when implementation of specific measures and actions is conducted by the Ministry, agency or unit referenced in 1 above.

Implementation of the material measures and actions set out in this ESCP will be monitored and reported to the Bank by GoB as required by the ESCP and the conditions of the legal agreement, and the Bank will monitor and assess progress and completion of the material measures and actions throughout implementation of the Project.

As agreed by the Bank and GoB, this ESCP may be revised from time to time during Project implementation, to reflect adaptive management of Project changes and unforeseen circumstances or in response to assessment of Project performance conducted under the ESCP itself. In such circumstances, GoB will agree to the Bank's changes and update the ESCP to reflect such changes. Agreement on changes to the ESCP will be documented through the exchange of letters signed between the Bank and the GoB. The GoB will promptly disclose the updated ESCP.

Where Project changes, unforeseen circumstances, or Project performance result in changes to the risks and impacts during Project implementation, the GoB shall provide additional funds, if needed, to implement actions and measures to address such risks and impacts, which may include relevant environmental and social risks (including, but not limited to health and safety impacts, labor influx, SEA/SH etc.).

Annex K: CERC Negative List

 The List of Negative sub-projects under this project will be the following: Sub-projects requiring permanent land acquisition; Sub-projects requiring permanent impacts on assets and livelihoods of people; Use of land that has disputed ownership, tenure or user rights; Any sub projects that are known to lead to SEA/SH and/or Child labor. Activities that may have significant adverse social impacts and may give rise to significant social conflict. involuntary resettlement and/or permanent or temporary loss of access to assets or loss of assets for the project affected populations. The anticipated social risks of the CERC activities relate to inadequate consultations and feedback, and lack of protection of individuals and communities from the risk and potential abuse of people by workers. For people in land port areas (workers, migrants, locals), it is critical that they are protected from sexual exploitation and suse/sexual harassment (SEA/SH) and provided with sufficient material, dignity and psychological support to minimize stress and psychological damage. Stigma is a key issue that should be addressed through sharing accurate information, preventing rumors and the spread of misinformation, 	Social	Environment
and ensuring that all people directly affected by the virus are treated with dignity	 the following: Sub-projects requiring permanent land acquisition; Sub-projects that will have permanent impacts on assets and livelihoods of people; Use of land that has disputed ownership, tenure or user rights; Any sub projects that are known to lead to SEA/SH and/or Child labor. Activities that may have significant adverse social impacts and may give rise to significant social conflict. involuntary resettlement and/or permanent or temporary loss of access to assets or loss of assets for the project affected populations. The anticipated social risks of the CERC activities relate to inadequate consultations and feedback, and lack of protection of individuals and communities from the risk and potential abuse of people by workers. For people in land port areas (workers, migrants, locals), it is critical that they are protected from sexual exploitation and abuse/sexual harassment (SEA/SH) and provided with sufficient material, dignity and psychological support to minimize stress and psychological damage. Stigma is a key issue that should be addressed through sharing accurate information on the disease, illness and death, preventing rumors and the spread of misinformation, and ensuring that all people directly affected by the virus 	 the following: purchase, application or storage of pesticides or hazardous materials (e.g., asbestos); will negatively affect the waterbody adjacent to the land ports will negatively affect the landscapes of the project area Activities that have high probability of causing serious adverse effects to human health and/or the environment not related to treatment of COVID 19 cases. Use of goods or equipment involving forced labor, child labor or other harmful or exploitative forms of labor. All training modules to be developed under CERC should include a mandatory module for safe management of healthcare waste, infection prevention and control (use of PPE, occupational safety and health). Other training modules include: training of workers; biosafety and biosecurity measures; reporting investigation, sample collection and shipment of samples as well as on