

BANGLADESH LAND PORT AUTHORITY

Accelerating Transport and Trade Connectivity in Eastern South
Asia (ACCESS)- Project

Bangladesh

Environmental and Social Impact Assessment (ESIA)

for

The Development of Benapole and Bhomra Land Port

FINAL REPORT
January 2024

Table of Contents

Ξ>	cecuti	ve Summary	İΧ
L	Int	roduction and Project Description	1
	1.1	Background	
	1.2	Scope of the ESIA	
	1.3	Approach and Methodology1	
	1.3	3.1 Primary Data Collection and Analysis	2
	1.3	3.2 Secondary Data Collection and Analysis	2
	1.3	3.3 Geographical Information Systems (GIS)	3
	1.3	3.4 Impact Assessment Methods	4
	1.4	ESIA Team5	
	1.5	Description about ACCESS MPA Program5	
	1.6	Objectives of the Project6	
	1.7	Description of Benapole and Bhomra Land Port6	
	1.7	7.1 Existing facilities in Benapole Land Port	6
	1.7	7.2 Existing facilities in Bhomra Land Port	8
	1.8	Climate Change Adaptation in Project Design	
	1.9	Design Features11	
	1.10	Implementation Schedule12	
	1.11	Estimated Resources and Labor Requirement12	
2	Ро	licy, Legal and Administrative Frameworks1	.5
	2.1	Regulatory Requirements for the Project	
	2.2	World Bank Environment and Social Framework and Standards (ESS)15	
	2.3	World Bank Group Environmental, Health and Safety Guidelines18	
	2.4	Gap Analysis of World Bank Requirements and National Laws	
3	Na	itural and Socio-Economic Features of the Sub-project Area2	<u>'</u> 1
	3.1	General21	
	3.2	Sub-project Influence Area	
	3.3	Physical Environment	
	3.3	3.1 Climate2	1
	3.3	3.2 Physiography2	.5
	3.3	3.3 Hydrology2	6
	3.3	3.4 Geology & Soil2	7
	3.3	3.5 Topography and Seismicity2	8
	3.3	3.6 Environmental Quality Test3	0
	3.3	3.7 Ecological Critical Area4	8

3.	4 Biologi	cal Environment	48
	3.4.1 Bio-l	Ecological Zone	48
	3.4.2 Biod	iversity of Flora and Fauna	49
	3.4.3 Farm	ning Practice	60
	3.4.4 Prot	ected Areas and Endangered Species & Red Book Species	60
3.	5 Socio-E	conomic Environment	60
	3.5.1 Intro	oduction	60
	3.5.2 Area	and Population	61
	3.5.3 Hous	sing Characteristics	61
	3.5.4 Mari	ital Status of Individuals	62
	3.5.5 Land	l Ownership	63
	3.5.6 NGO	Participation	63
	3.5.7 Heal	th Service	63
	3.5.8 Prof	ession	64
	3.5.9 Liter	acy	65
	3.5.10	Religion	66
	3.5.11	Environmental and Social Sensitive Locations	66
	3.5.12	Traffic	68
4	Stakehold	er Engagement and Public Consultations	76
4.	1 Introdu	ction	76
4.	•	ve of the Consultation	
4.	3 Approa	ch and Methodology	76
4.	4 Stakeh	older Assessment	77
4.	5 Summa	ry of the Consultations	79
	4.5.1 Sum	mary of Focus Group Discussion	79
5	•	f Alternatives	
5.		ub-project Scenario	
5.		tives for Single Modal and Multi Modal Transport	
5.		t Sub-project Scenario	
5.		logical Alternatives	
6		ental and Social Risks, Impacts and Mitigation	
6.		oction	
6.		sessment Methodology	
	_	gning Risk	
_		gning Risk Significance	
6.	3 KISK AS	sessment of the Sub-project	86

	6.4	4 Anticipated Potential Impact and Mitigation Measures Related to ESS	94
		6.4.1 Impacts Related to Assessment and Management of E&S risk and impact (ESS 1	l)94
		6.4.2 Impacts Related to Labor and Working Conditions (ESS 2)	94
		6.4.3 Impacts Related to Resource Efficiency and Pollution Prevention and Managem	nent (ESS 3).95
		6.4.4 Impacts Related to Community Health and Safety (ESS 4)	98
		6.4.5 Impact related to Land & Assets (ESS 5)	99
		6.4.6 Impacts Related to Bio-diversity & Living Natural Resources (ESS 6)	99
		6.4.7 Impacts Related to Tribal/ Indigenous Population (ESS 7)	100
		6.4.8 Impact Related on Impacts on Cultural Heritage (ESS 8)	100
		6.4.9 Impacts Related to Financial-Intermediaries (ESS 9)	100
		6.4.10 Impacts Related to Stakeholder-Engagement-and-Information-Disclosure	(ESS 10)100
	6.5	5 Summary of Impact Potential and Risk Categorization	100
	6.6	6 Environmental and Social Management Plan (ESMP)	103
		6.6.1 General	103
	6.7	7 Environmental and Social Monitoring Activities and Cost Plan	110
		6.7.1 General	110
		6.7.2 Objectives of the ESMP	110
		6.7.3 Monitoring Activities for the Mitigation Measures (Quantitative Aspects)	113
		6.7.4 Environmental and Social Mitigation & Monitoring Cost	114
7		Institutional Arrangements and Grievance Redress Mechanism	118
	7.:		
	7.2	2 Consultant Support	119
	7.3	3 Contractors	119
	7.4	4 Roles and Responsibilities	119
	7.5	5 Grievance Redress Mechanism	121
		7.5.1 Principles of GRM	121
		7.5.2 Objectives of Grievance Redress Mechanism	121
		7.5.3 Communication & Awareness Raising on GRM	122
		7.5.4 Grievance Mechanism Structure	122
		7.5.5 GRM Implementation Arrangements	123
		7.5.6 Information Disclosure	124
8		Conclusions and Recommendations	
	8.3		
	8.2	2 Recommendations	126
Α	nne	exures	127

List of Figures

Figure 1-1: Route map of Environmental & Social Impact Assessment (ESIA)4
Figure 1-2: Project Location Map (Benapole Land Port)7
Figure 1-3: Final Master plan of Benapole Land port, Jashore7
Figure 1-4: Project Location Map (Bhomra Land Port)8
Figure 1-5: Design Layout of proposed Bhomra sub-project8
Figure 0-1: Climatic Zone of sub-project AOI (Bhomra Land Port)21
Figure 3-2: Climatic Zone of sub-project AOI (Benapole Land Port)21
Figure 3-3: Variation of Monthly Surface Air Temperature of Jashore Station (Ref:
Bangladesh Meteorological Department)22
Figure 3-4: Variation of Monthly Surface Air Temperature of Satkhira Station (Ref: BMD)22
Figure 3-5: Average of Total Monthly Rainfall in mm in Jashore Weather Station (Ref:
Bangladesh Meteorological Department)23
Figure 3-6: Average of Total Monthly Rainfall in mm in Satkhira Weather Station (Ref: BMD)
23
Figure 3-7: Average Monthly Wind Speed of Jashore Weather Station (Ref: BMD)23
Figure 3-8: Average Monthly Wind Speed at Jashore Station (Ref: Meteoblue)24
Figure 3-9: Average Monthly Wind Speed of Satkhira Weather Station (Ref: BMD)24
Figure 3-10: Average Monthly Wind Speed at Satkhira Station (Ref: Meteoblue)24
Figure 3-11: Average Monthly Relative Humidity (%) in Jashore Station (Ref: BMD)25
Figure 3-12: Average Monthly Relative Humidity (%) in Satkhira Station (Ref: BMD)25
Figure 3-13: Physiographic unit within the project AOI (Benapole Land Port)25
Figure 3-14: Physiographic unit within the project AOI (Bhomra Land Port)25
Figure 3-15: Hydrological Network within/around the sub project AOI (Benapole Land Port)26
Figure 3-16: Hydrological Network within/around the sub project AOI (Bhomra Land Port)26
Figure 3-17: Monthly Average, Maximum and Minimum Water Level in Ichamati River (Ref:
BWDB)27
Figure 3-18: Geological Zone within/around27
Figure 3-19: Geological Zone within/around project AOI (Bhomra Land Port)28
Figure 3-20: Land Use Type in Sub project Area28
Figure 3-21: Land use map within/around sub project AOI (Benapole Land Port)29
Figure 3-22: Land use map within/around sub project AOI (Bhomra Land Port)29
Figure 3-23: Seismic Zone within/around project AOI (Bhomra Land Port)30
Figure 3-24 : Seismic Zone within/around project AOI (Benapole Land Port)30
Figure 3-25: Air Quality Monitoring in the Sub Project Site (Benapole Land Port)31
Figure 3-26: Environmental Quality Test Sample (Air Quality and Noise Measurement)
Location Map (Benapole Land Port)31
Figure 3-27: Noise Level Monitoring in the sub-Project Site (Benapole Land Port)33
Figure 3-28: Surface water tested at the sub project location (Benapole Land Port)35
Figure 3-29: Environmental Quality Test Sample (Ground Water, Surface Water, Soil Test)
Location Map (Benapole Land Port)35
Figure 3-30: Ground water tested at the sub project location (Benapole Land Port)37
Figure 3-31: Soil Samples collected at the sub project location (Benapole Land Port)38
Figure 3-32: Activity causing dust pollution in Bhomra Land port39
Figure 3-33: Air Quality Monitoring in the Sub-project Site (Bhomra Land Port)39
Figure 3-34: Environmental Quality Test Sample Location Map (Bhomra Land Port)40

	Figure 3-35: Noise Level Monitoring in the Sub-project Site (Bhomra Land Port)42
	Figure 3-36: Surface water tested at the sub-project location (Bhomra Land Port)43
	Figure 3-37: Ground water tested at the sub-project location (Bhomra Land Port)44
	Figure 3-38: Soil Samples collected at the sub-project location (Bhomra Land Port)46
	Figure 3.39: Flood Map within/ around sub project corridor (Benapole Land Port)47
	Figure 3.40; Flood Map within/ around sub-project corridor (Bhomra Land Port)47
	Figure 3.41: Ecological Critical Area/ around sub project corridor (Benapole Land Port)48
	Figure 3.42: Ecological Critical Area/ around sub-project AOI (Bhomra Land Port)48
	Figure 3.43: Bio-ecological zone within/ around sub project corridor (Benapole Land Post)49
	Figure 3.44: Bio-ecological zone within/ around sub project corridor (Bhomra Land Port)49
	Figure 3-45: Vegetation Survey using Quadrates method in Benapole Land Port (AOI)50
	Figure 3-46: Vegetation Survey using Quadrates method in Bomra Land Port (AOI)50
	Figure 3-47: Transect walk along Benapole Sub Project location50
	Figure 3-48: Transect walk along Bhomra Sub-project location50
	Figure 3-49: Commonly found homestead plants in the sub-project area (Source: Survey
	Team 2022)53
	Figure 3-50: Commonly found roadside plants in the sub-project area (Source: Survey Team
	2022)53
	Figure 3-51: Commonly found agricultural plants in the sub-project area (Source: Survey
	Team 2021)56
	Figure 3-52: Commonly found fauna in the sub-project area (Source: Survey Team January
	and February, 2022)57
	Figure 3-53: Fishing practice near Benapole Land Port Area; Upazilla: Sharsha; Dist: Jashore
	58
	Figure 3-54: Fishing practice near Bhomra Land Port Area; village: Lakshmidari Un: Bhomra;
	Up:Satkhira;58
	Figure 3-55: Different types of fishes observed in the sub-project AOI60
	Figure 3.56: Environmental Sensitive Locations within the Benapole sub-project corridor 68
	Figure 3.57: Environmental Sensitive Locations within the Bhomra sub-project corridor68
	Figure 3-58: Cargo unloading and loading at Benapole Land Port69
	Figure 3-59: Passenger movement through Benapole Land Port70
	Figure 3-60: Number of trucks unloading and loading at Bhomra Land Port72
	Figure 3-61: Number of passengers crossing Bhomra border
	Figure 3-62: Pattern of Vehicle Movement through Bhomra Land Port73
	Figure 3-63: Prediction of cargo traffic through Bhomra Land Port74
	Figure 3-64: Prediction of traffic through Bhomra Land Port74
	Figure 4-1: Focus Group Discussion (FGD) With community Members in Benapole Sub project
	area 80
	Figure 4-2: Focus Group Discussion (FGD) With community Members in Bhomra Sub project
	Area 80
	Figure 5.1:Transportation network from Dhaka to Benapole and Bhomra Land Port82
	Figure 6-1: Environmental and Social Risk Classification
	Figure 7-1: PIU Environmental and Social Cell
	Figure 7-2: Grievance Redress Mechanism under ACCESS MPA Programme123
L	ist of Tables
	Table 1.1: List of experts in the ESIA Team5
	Table 2121 Elst of experts in the Lora Tealin

Table 1.2: Land acquisition plan of Benapole Land Port, Benapole	7
Table 1.3: Land acquisition plan of Bhomra Land Port, Satkhira	9
Table 1.4: Proposed facilities for the Development	9
Table 1.5: Import of Bhomra Land Port (2011-2015)	10
Table 1.6: Exports of Bhomra Land Port (2010-2014)	
Table 1.7: Forecast Results of Export/Import Quantities	
Table 1.8: Detail of Civil Works of Benapole Land Port, Jashore	
Table 1.9: Detail of Civil Works of Bhomra Land Port, Satkhira	
Table 1.10: Estimated Resources and Labor Requirement for Each Land Port	
Table 1.11: Implementation Schedule of both Sub-Project	
Table 2.1: Applicability of the ESSs to the Project	
Table 2.2: Gaps between GoB Laws and World Bank ESSs, and minimization.	
Table 3.1 : Hydrological Data of Ichamati River	
Table 3.2: Ambient quality test at the sub project location (Benapole Land Po	-
Table 3.3: Noise level measurement at the sub project location (Benapole La	
Port)	33
Table 3.4: Surface water quality test at the sub project location (Benapole La	ana
Port)	
Table 3.5: Ground water test quality at the sub project location (Benapole La	
Port) Table 3.6: Soil quality test at the sub project location (Benapole Land Port)	3/
	38
Table 3.7: Ambient air quality test at the sub-project location (Bhomra Land	
Table 3.7: Ambient air quality test at the sub-project location (Bhomra Land $^{\rm 41}$	Port)
Table 3.7: Ambient air quality test at the sub-project location (Bhomra Land 41 Table 3.8: Noise level measurement at the sub-project location (Bhomra Lan	Port) d
Table 3.7: Ambient air quality test at the sub-project location (Bhomra Land 41 Table 3.8: Noise level measurement at the sub-project location (Bhomra Lan Port)	Port) d 42
Table 3.7: Ambient air quality test at the sub-project location (Bhomra Land 41 Table 3.8: Noise level measurement at the sub-project location (Bhomra Lan Port) Table 3.9: Surface water quality test at the sub-project location (Bhomra Lan	Port) d 42 nd
Table 3.7: Ambient air quality test at the sub-project location (Bhomra Land 41 Table 3.8: Noise level measurement at the sub-project location (Bhomra Lan Port) Table 3.9: Surface water quality test at the sub-project location (Bhomra Lan Port)	Port) d42 nd43
Table 3.7: Ambient air quality test at the sub-project location (Bhomra Land 41 Table 3.8: Noise level measurement at the sub-project location (Bhomra Lan Port) Table 3.9: Surface water quality test at the sub-project location (Bhomra Lan Port) Table 3.10: Ground water test quality at the sub-project location (Bhomra Lan Port)	Port) d42 nd43 and
Table 3.7: Ambient air quality test at the sub-project location (Bhomra Land 41 Table 3.8: Noise level measurement at the sub-project location (Bhomra Lan Port) Table 3.9: Surface water quality test at the sub-project location (Bhomra Lan Port) Table 3.10: Ground water test quality at the sub-project location (Bhomra Lan Port)	Port) d42 nd43 and45
Table 3.7: Ambient air quality test at the sub-project location (Bhomra Land 41 Table 3.8: Noise level measurement at the sub-project location (Bhomra Lan Port) Table 3.9: Surface water quality test at the sub-project location (Bhomra Lan Port) Table 3.10: Ground water test quality at the sub-project location (Bhomra Lan Port) Table 3.11: Soil quality test at the sub-project location (Bhomra Land Port)	Port) d42 nd43 and4546
Table 3.7: Ambient air quality test at the sub-project location (Bhomra Land 41 Table 3.8: Noise level measurement at the sub-project location (Bhomra Lan Port) Table 3.9: Surface water quality test at the sub-project location (Bhomra Lan Port) Table 3.10: Ground water test quality at the sub-project location (Bhomra Lan Port) Table 3.11: Soil quality test at the sub-project location (Bhomra Land Port) Table 3.12: Detail quadrat information for floral survey	Port) d42 nd43 and4546
Table 3.7: Ambient air quality test at the sub-project location (Bhomra Land 41 Table 3.8: Noise level measurement at the sub-project location (Bhomra Lan Port) Table 3.9: Surface water quality test at the sub-project location (Bhomra Lan Port) Table 3.10: Ground water test quality at the sub-project location (Bhomra Lan Port) Table 3.11: Soil quality test at the sub-project location (Bhomra Land Port) Table 3.12: Detail quadrat information for floral survey Table 3.13: Common plants found in the backyards of homesteads of the	Port) d42 nd43 and454651
Table 3.7: Ambient air quality test at the sub-project location (Bhomra Land 41 Table 3.8: Noise level measurement at the sub-project location (Bhomra Lan Port) Table 3.9: Surface water quality test at the sub-project location (Bhomra Lan Port) Table 3.10: Ground water test quality at the sub-project location (Bhomra Lan Port) Table 3.11: Soil quality test at the sub-project location (Bhomra Land Port) Table 3.12: Detail quadrat information for floral survey Table 3.13: Common plants found in the backyards of homesteads of the Benapole Sub project area	Port) d42 nd43 and454651
Table 3.7: Ambient air quality test at the sub-project location (Bhomra Land 41 Table 3.8: Noise level measurement at the sub-project location (Bhomra Lan Port) Table 3.9: Surface water quality test at the sub-project location (Bhomra Lan Port) Table 3.10: Ground water test quality at the sub-project location (Bhomra Lan Port) Table 3.11: Soil quality test at the sub-project location (Bhomra Land Port) Table 3.12: Detail quadrat information for floral survey Table 3.13: Common plants found in the backyards of homesteads of the Benapole Sub project area Table 3.14: Common plants found in the backyards of homesteads of the Bhomesteads of the Bhom	Port) d42 nd43 and4546515151
Table 3.7: Ambient air quality test at the sub-project location (Bhomra Land 41 Table 3.8: Noise level measurement at the sub-project location (Bhomra Lan Port) Table 3.9: Surface water quality test at the sub-project location (Bhomra Lar Port) Table 3.10: Ground water test quality at the sub-project location (Bhomra Lar Port) Table 3.11: Soil quality test at the sub-project location (Bhomra Land Port) Table 3.12: Detail quadrat information for floral survey Table 3.13: Common plants found in the backyards of homesteads of the Benapole Sub project area Table 3.14: Common plants found in the backyards of homesteads of the Bhosub-project area	Port) d42 nd43 and4546515151
Table 3.7: Ambient air quality test at the sub-project location (Bhomra Land 41 Table 3.8: Noise level measurement at the sub-project location (Bhomra Lan Port) Table 3.9: Surface water quality test at the sub-project location (Bhomra Lan Port) Table 3.10: Ground water test quality at the sub-project location (Bhomra Lan Port) Table 3.11: Soil quality test at the sub-project location (Bhomra Land Port) Table 3.12: Detail quadrat information for floral survey Table 3.13: Common plants found in the backyards of homesteads of the Benapole Sub project area Table 3.14: Common plants found in the backyards of homesteads of the Bhosub-project area Table 3.15: List of Roadside and Homestead plantation found in the Benapole	Port) d42 nd43 and4546515152 e
Table 3.7: Ambient air quality test at the sub-project location (Bhomra Land 41 Table 3.8: Noise level measurement at the sub-project location (Bhomra Lan Port) Table 3.9: Surface water quality test at the sub-project location (Bhomra Lan Port) Table 3.10: Ground water test quality at the sub-project location (Bhomra Lan Port) Table 3.11: Soil quality test at the sub-project location (Bhomra Land Port) Table 3.12: Detail quadrat information for floral survey Table 3.13: Common plants found in the backyards of homesteads of the Benapole Sub project area Table 3.14: Common plants found in the backyards of homesteads of the Bhosub-project area Table 3.15: List of Roadside and Homestead plantation found in the Benapole sub-project area	Port) d42 nd43 and454651 51 52 e54
Table 3.7: Ambient air quality test at the sub-project location (Bhomra Land 41 Table 3.8: Noise level measurement at the sub-project location (Bhomra Lan Port) Table 3.9: Surface water quality test at the sub-project location (Bhomra Lan Port) Table 3.10: Ground water test quality at the sub-project location (Bhomra Lan Port) Table 3.11: Soil quality test at the sub-project location (Bhomra Land Port) Table 3.12: Detail quadrat information for floral survey Table 3.13: Common plants found in the backyards of homesteads of the Benapole Sub project area Table 3.14: Common plants found in the backyards of homesteads of the Bhosub-project area Table 3.15: List of Roadside and Homestead plantation found in the Benapole sub-project area	Port) d42 nd43 and4546515152 e54 sub-
Table 3.7: Ambient air quality test at the sub-project location (Bhomra Land 41 Table 3.8: Noise level measurement at the sub-project location (Bhomra Lan Port) Table 3.9: Surface water quality test at the sub-project location (Bhomra Lan Port) Table 3.10: Ground water test quality at the sub-project location (Bhomra Lan Port) Table 3.11: Soil quality test at the sub-project location (Bhomra Land Port) Table 3.12: Detail quadrat information for floral survey Table 3.13: Common plants found in the backyards of homesteads of the Benapole Sub project area Table 3.14: Common plants found in the backyards of homesteads of the Bhosub-project area Table 3.15: List of Roadside and Homestead plantation found in the Benapole sub-project area	Port) d42 nd43 and45515152 e54 sub55
Table 3.7: Ambient air quality test at the sub-project location (Bhomra Land 41 Table 3.8: Noise level measurement at the sub-project location (Bhomra Lan Port) Table 3.9: Surface water quality test at the sub-project location (Bhomra Lan Port) Table 3.10: Ground water test quality at the sub-project location (Bhomra Lan Port) Table 3.11: Soil quality test at the sub-project location (Bhomra Land Port) Table 3.12: Detail quadrat information for floral survey Table 3.13: Common plants found in the backyards of homesteads of the Benapole Sub project area Table 3.14: Common plants found in the backyards of homesteads of the Bhosub-project area Table 3.15: List of Roadside and Homestead plantation found in the Benapole sub-project area	Port) d42 nd43 and45515152 e54 sub55
Table 3.7: Ambient air quality test at the sub-project location (Bhomra Land 41 Table 3.8: Noise level measurement at the sub-project location (Bhomra Lan Port)	Port) d42 nd43 and45515152 e54 sub55 tatus.
Table 3.7: Ambient air quality test at the sub-project location (Bhomra Land 41 Table 3.8: Noise level measurement at the sub-project location (Bhomra Lan Port)	Port) d42 nd43 and45515152 e54 sub55 tatus.
Table 3.7: Ambient air quality test at the sub-project location (Bhomra Land 41 Table 3.8: Noise level measurement at the sub-project location (Bhomra Lan Port) Table 3.9: Surface water quality test at the sub-project location (Bhomra Lan Port) Table 3.10: Ground water test quality at the sub-project location (Bhomra Lan Port) Table 3.11: Soil quality test at the sub-project location (Bhomra Land Port) Table 3.12: Detail quadrat information for floral survey Table 3.13: Common plants found in the backyards of homesteads of the Benapole Sub project area Table 3.14: Common plants found in the backyards of homesteads of the Bhosub-project area Table 3.15: List of Roadside and Homestead plantation found in the Benapole sub-project area Table 3.16: List of Roadside and Homestead plantation found in the Bhomra project area Table 3.17: List of Fauna found in the sub-project AOI and their local IUCN stable 3.18: List of fisheries species found in the sub-project AOI and their local IUCN status	Port) d42 nd43 and455152 e54 sub55 tatus.
Table 3.7: Ambient air quality test at the sub-project location (Bhomra Land 41 Table 3.8: Noise level measurement at the sub-project location (Bhomra Lan Port)	Port) d42 nd43 and45515152 e54 sub55 tatus. cal5961
Table 3.7: Ambient air quality test at the sub-project location (Bhomra Land 41 Table 3.8: Noise level measurement at the sub-project location (Bhomra Lan Port) Table 3.9: Surface water quality test at the sub-project location (Bhomra Lan Port) Table 3.10: Ground water test quality at the sub-project location (Bhomra Lan Port) Table 3.11: Soil quality test at the sub-project location (Bhomra Land Port) Table 3.12: Detail quadrat information for floral survey Table 3.13: Common plants found in the backyards of homesteads of the Benapole Sub project area Table 3.14: Common plants found in the backyards of homesteads of the Bhosub-project area Table 3.15: List of Roadside and Homestead plantation found in the Benapole sub-project area Table 3.16: List of Roadside and Homestead plantation found in the Bhomra project area Table 3.17: List of Fauna found in the sub-project AOI and their local IUCN stable 3.18: List of fisheries species found in the sub-project AOI and their local IUCN status	Port) d42 nd43 and45515152 e54 sub55 tatus. cal5961
Table 3.7: Ambient air quality test at the sub-project location (Bhomra Land 41 Table 3.8: Noise level measurement at the sub-project location (Bhomra Lan Port)	Port) d42 nd43 and45465152 e54 sub55 tatus. cal5961

Table 3.23: Distribution of Age	62
Table 3.24: Marital Status of Individuals	62
Table 3.25: Land Ownership	63
Table 3.26: NGO Participation	63
Table 3.27: Health Service	64
Table 3.28: Profession	64
Table 3.29: Literacy Rate (%) of the Reference Area Population (Age 7+)2 i	n
Bhomra	66
Table 3.30: Religion in Bhomra	66
Table 3.31: Environmental and social Sensitive area within the sub-project	
corridor	
Table 3.32: Number of Cargo Movement through Benapole Land Port in fron	1
2005-21	68
Table 3.33: Passenger movement through Benapole Land Port	69
Table 3.34: Import and Export Items in Benapole Land Port	70
Table 3.35: Statistics of Vehicle Movement through Bhomra	71
Table 3.36: Import and Export Items in Bhomra Land Port	72
Table 3.37: Pattern of Vehicle Movement through Bhomra Land Port	73
Table 4.1: Details of Consultation Meeting	77
Table 6.1: Risk Screening Criteria	85
Table 6.2: Criteria for Determining Sensitivity	86
Table 6.3: Assessment of Risk Significance	86
Table 6.4: Generic Adverse Impact Assessment Matrix for the sub-project	
Intervention	87
Table 6.5: Environmental & Social Management Plan for the Proposed Sub-	roject
100	
Table 6.6: Environmental & Social Management Plan for the Proposed Sub-	roject
104	
Table 6.7: Environmental Monitoring Activities during Construction Stage	
(Qualitative Aspects) Bhomra and Benapole	
Table 6.8: Environmental Monitoring during Construction Stage (Quantitative	
Aspects) for Benapole Land Port and Bhomra Land Port	113
Table 6.9: Environmental and Social Impact Mitigation cost during for	
Construction Period in Benapole & Bhomra Land Port	
Table 6.10: Estimated annual costs for Environmental and Social Training in Benapole & Bho	
land Port	115
Table 6.11: Environmental monitoring cost During Construction period in	
Benapole & Bhomra Land Port	
Table 6.12: Environmental and Social Impact Mitigation Cost During Operat	
Period in Benapole & Bhomra Land Port	
Table 6.13: Environmental and Social Monitoring Cost during Operation Per	
Benapole & Bhomra Land Port	
Table 7.1: Roles and Responsibilities for ESMP Implementation	120
Table 7.2: Disclosure Requirements	

Abbreviations and Acronyms

AOI Area of Influence

BLPA Bangladesh Land Port Authority
CSC Construction Supervision Consultant

DoE Department of Environment E&S Environmental and Social

ECA Environmental Conservation Act; Ecologically Critical Areas

ECC Environmental Clearance Certificate
ECOP Environmental Code of Practice
ECR Environment Conservation Rules
EHS Environmental Health and Safety
EIA Environmental Impact Assessment
EMF Environmental Management Framework

EMP Environmental Management Plan
ESS Environmental and Social Standard

ESCP Environmental and Social Commitment Plan
ESMoP Environmental and Social Monitoring Plan
ESIA Environmental and Social Impact Assessment

FGD Focus Group Discussions
GoB Government of Bangladesh
GRC Grievances Redress Committee
GRM Grievances Redress Mechanism

IDA International Development Association
IEE Initial Environmental Examination

IUCN International Union for Conservation of Nature

LC Land Customs

MOEFCC Ministry of Environment, Forest and Climate Change

MoS Ministry of Shipping MT Metric ton or tones

NBR National Board of Revenue
NGO Nongovernmental Organization

NOC No Objection Certificate

OHS Occupational Health and Safety
O&M Operation and Maintenance

PD Project Director

PID Project Information Documents
PIU Project Implementation Unit

PM Particulate Matter
PWD Public Works Datum

RPF Resettlement Policy Framework
SIA Social Impact Assessment

ToR Terms of Reference

USD US Dollars

BLPA Bangladesh Land Port Authority
CSC Construction Supervision Consultant

VOC Volatile Organic Compounds

WB World Bank
WBG World Bank Group

WHO World Health Organization
BGB Border Guard Bangladesh

Executive Summary

Introduction

- 1. The proposed World Bank-financed Accelerating Transport and Trade Connectivity in Eastern South Asia (ACCESS) project will seek to address the main drivers of the high cost of trade and transport in the sub-region, namely low levels of technology adoption in trade facilitation, inadequate transport, and logistics infrastructure, and regulatory and procedural impediments to the cross-border movement of freight. The Program Development Objective is to develop efficient and resilient regional trade and transport in the Eastern South Asian countries.
- 2. This ESIA outlines the potential environmental and social impacts and mitigation actions for the Benapole and Bhomra Land Port development work under Components 1, 2, 3 and 4 of the Program, i.e., Land Port Development and Border Management Improvement. They are: (1a) Automated border management system, (2a) Resilient land port infrastructure at Benapole, Bhomra and Burimari Land Ports, (3f) Technical assistance to foster contemporary border management, and (4) Contingency Emergency Response. However, a Combined RAP has been prepared for 3 Land Ports (Benapole, Bhomra and Burimari) as the legal framework (GoB law and World Bank ESS) is common for all 3 land ports. Although, all the impacts and mitigation measures with compensation procedures are site-specifically described in respective chapters.

Sub-project Components of Benapole and Bhomra Land Port

- 3. The objective of the overall sub-projects is:
 - To lower trade transaction costs associated with complying government regulatory requirements for import and export activities;
 - To reduce border crossing times at selected border crossing points; and enhance connectivity for trade along strategically important regional transport corridors.
- 4. The expected outcomes of the project are:
 - Reduction in border crossing time at Benapole and Bhomra;
 - Increased cross- border trade flows;
 - Enhanced connectivity between economic centers in Bangladesh and NE India states; and
 - Reduction in the time required to comply with regulatory requirements associated with import/export activities.
 - Enhanced access to climate-resilient roads for people along selected regional routes.
- 5. The sub-project will increase the port's capacity to approximately 100.68 acres (RDPP) in Benapole Land Port and 61.20 acres (RDPP) in Bhomra Land Port as well as contribute to the national economy. Furthermore, the development effort will enhance the export experience and boost production. The project affects a significant number of individuals, making relocation unviable. Nevertheless, the RAP has allocated budget provisions for compensating individuals regarding land and structures with premium (top-up), stamp duty, reconstruction etc.

Policy, Legal & Administrative Framework

6. The key legislations relevant for the environmental and social assessment for ACCESS program components are the ECA 1995 and the ECR 1997, along with the Labour Act 2006 and Rules 2015, with subsequent amendments and other relevant environmental and social-related policies and laws in 2023. To set an illustrative directive for abiding by the act, Bangladesh Government, through the ECR 2023 and its subsequent amendments, as specified in Schedule-1, lists the different types of industrial projects into four categories, namely, Green, Yellow, Orange, or Red, based on the severity of its potential environmental impacts. This ESIA report is prepared following the national laws and environmental and social standards of WB.

Project Description

7. This Environmental & Social Impact Assessment (ESIA) summary document summarizes the environmental and social implications of the land port construction/reconstruction and accompanying activities, necessitating land acquisition and resettlement effort. The existing land port area cannot meet all the necessary facilities and pressure on traffic. Expansion of the existing land port area will require additional land, major portions of the land need land acquisition, which comprises agricultural land, trees, ponds, and some structures. A small portion of land is occupied by Border Guard Bangladesh (BGB). There are only a few khash lands¹ in the proposed area. Some economic displacement may occur as there are some traders and informal land users who need to be restated, that's why efforts have been made to assess and create mitigating methods to counteract these effects.

Natural and Socio-Economic Features of the Project

- The sub-project Areas are situated in the extreme South-Western coastal region of Bangladesh. This is a region characterized by extremes. In Jashore, the mean maximum temperature in the summer is as high as 39°C, while the mean lowest temperature in the winter is below 15°C. While the rainy season is 250 mm - 400 mm of rainfall. In Satkhira, the mean maximum temperature in the summer is as high as 43°C, while the mean lowest temperature in the winter is below 17°C. During the rainy season is 300 mm - 400 mm of rainfall. The Betna river is situated within 1km of the sub-projected area of Benapole Land Port. Besides, Noadnaga khal is situated beside the India -Bangladesh border. On average, it is 192 km long and 125m width.
- The baseline environmental quality was determined by conducting field investigations inside the effect zone in January and February 2022 and analyzing data for several environmental components such as air and noise, water, and soil. In Bhomra Land Port, the air and noise quality standard are within national standards. In Bhomra Purba para pond, the pH parameter exceeded the standards. The BOD for all locations also exceeded the national standards. From the ground water quality test, it is seen that the pH parameter of the GW 03 which is collected from the Near BGB camp exceeded the national standards. Moreover, the Manganese parameter also exceeded the national standards for all locations.
- 10. The proposed regions mostly comprise agricultural lands, ponds, trees, vegetation cover, primarily bushes and grasses, and a few structures. There may be negative impacts on ditches and culture fisheries activity in the sub-project AOI (Area of Influence). There are no archaeological sites around the identified proposed sites or along the alignments, sensitive cultural or biodiversity receptors of international, national, state, or district importance, such as protected areas, key biodiversity areas, forest areas, sacred groves, or historical/cultural monuments. Figure 4.41 and Figure 4.42 of the ESIA report illustrate no protected area within the 10 km buffer zone.
- In Sharsha Upazila, the population is approximately 36,524, while in Satkhira Sadar Upazila, the population is around 26,020. According to a conducted field survey, a total of 376 households, with a population of about 1,591, will be impacted by the project activities in the Benapole area. Similarly, in the neighboring Bhomra Land port vicinity, 251 households, with a population of about 1,007, will also be affected. The residents in the Benapole sub-project region primarily rely on services such as the district hospital, community health clinics, and private health facilities with limited capabilities. In contrast, Bhomra lacks significant and critical medical services. The local people in both Benapole and Bhomra sub-projects are predominantly engaged in agricultural activities, along with occupations like labor, farming, fishing, business, and teaching. The survey identified twenty-three (23) sensitive areas within the Benapole Land Port area and twenty (20) sensitive areas within the Bhomra Land Port area.
- In the year 2020-2021, the average cargo load carried by trucks from Bangladesh was about 2,066,701 metric tons, while Indian trucks transported around 2,074,727 metric tons. Over the five-year period from 2014 to 2019, a total of 5,897,867 passengers traveled from Bangladesh to India, whereas

ACCELERATING TRANSPORT & TRADE CONNECTIVITY IN EASTERN SOUTH ASIA (ACCESS) - BANGLADESH PHASE-1[AS PART OF A MULTIPHASE PROGRAMMATIC APPROACH

(MPA)]

¹ Khas land means government owned fallow land, where nobody has property rights. It is land which is deemed to be owned by government and available for allocation according to government priorities.

5,351,255 passengers moved from India to Bangladesh during the same period. Significant imports through the Benapole land port include commodities like Yarn, Jute Yarn, Dry Fish, Onion, Garlic, Oil, Turmeric, Betel Leaf, and Stone Chips. On the export side, items such as Fuel, Yarn Waste, Coconut Tree Broom, Cotton Waste, Biscuits, Juice, Chocolate Bins, Honey, Burnt Khoil, Black Cumin, and Cotton Rags are prominent. In the Bhomra subproject area, the average load per Bangladeshi truck between 2014 and 2019 was 20 tons, while Indian trucks carried around 33 tons on average. The port witnessed the entry of about 132,000 Bangladeshi trucks and 82,000 Indian trucks annually, summing up to 214,000 trucks per year. The average number of passengers traveling from Bangladesh to India was 98,000 between 2014 and 2019. From India to Bangladesh, an average of 137,000 passengers per year made the journey, with a yearly growth rate of 33 percent. Noteworthy imports in the Bhomra Land port encompass items like Fruits, Tomatoes, Dry Fish, Onions, Garlic, Oil Cake, Turmeric, Quartz, Feldspar, China Clay, Betel Leaf, and Marble Chips. Export items include Burnt Khoil, Black Cumin, Cotton Rags, Chili, Leather, Reprocessed Plastic, Knit Fabric, Earth Clay, Fishing Nets, Coconuts, Yarn Waste, Cotton Waste, Jute Yarn, Juices, Biscuits, Potato Chips, Honey, Handloom Sarees, and more.

Stakeholder Engagement and Public Consultations

- 13. A total of four (04) focus group discussions (FGDs) were held with community male, female, C&F agents, labours, and the elite persons in the community between 24th January 2021 to 27th January 2021 in Bhomra Land Port, Bhomra, Lakshmidari, Satkhira and three (03) focus group discussion (FGDs) were held with the community male, female, port labor union representative, BGB, CNG agents and the elite persons in the community between 6th February 2022 to 9th February 2022 in Benapole Land Port, Benapole, Sharsha, Jashore.
- 14. During the discussion and consultations, most of the participants showed a positive response towards implementing the project and urged to implement the project as soon as possible. In Benapole sub project area, most of the residents reported that if their land is not included in the acquisition process, then they will be impacted in several different ways by different port activities. In the case of the Bhomra Land Port, the landowners are unwilling to sell their lands unless they receive compensation based on the replacement cost. Also, they suggested providing a better relocation and job opportunities to recover their loss.

Environmental and Social Risks and Impacts

- 15. The proposed project activities are assessed to have "Substantial" environmental risk in Benapole and Bhomra Land Port and "High" social risks in both land ports. In terms of environmental and social risks, the assessment identifies substantial impacts on vulnerable groups due to physical and economic displacement, particularly among farmers and landowners. It also highlights concerns about laborer accommodation, working conditions, and potential hazards during construction. Environmental concerns include landscape aesthetics degradation, land use changes involving acquisition of agricultural land and water bodies, air and noise pollution, hazardous material handling, solid waste management, water resource pollution, and impacts on ecosystem services. Community health and safety risks include traffic management challenges, exposure to health issues due to labor influx, and potential hazardous materials handling risks. The assessment also notes the risk of economic and physical displacement due to land acquisition. Additionally, impacts on flora and fauna, protected areas, and tangible heritage are outlined. The assessment concludes that stakeholder engagement and information disclosure need improvement, especially regarding compensation, labor issues, and community health and safety. There may be risk on SEA/SH as many labor from outside of the project areas will be engaged. Impact on livelihood will be permanent but beneficial. New job opportunities will be created due to the project, and the livelihoods of local people should be improved.
- 16. The implementation of the project for Benapole Port requires the acquisition of 100.68 acres of land, while the Bhomra Port necessitates the acquisition of 61.20 acres. This acquisition will directly impact various households (HHs) within these areas, which is given in the table for both land ports. Type of effects are losing only land due to acquisition, loss of land and structures, lass of land, structures, and

business, losing structures and business, losing only structures, losing land and business, and finally losing only business. Types of land for acquisition span various categories including Dunga, Dhani, Bilan, Godown, Noyonjuli, Homestead, roadways, fallow land, low land, and bamboo bush. Detail assessment and compensation procedure are described in detail in RAP included in the Entitlement Matrix in the RAP. The RAP Implementing Agency will be engaged by BLPA, they will assist the BLPA in preparing necessary papers for payment of additional compensation and resettlement benefits to affected persons. The Entitlements Matrix follows national law and WB ESS5 and has been informed by good practice examples in Bangladesh.

Impacts/Types of losses	Benapole	Bhomra	Total
Total land required for the project in acre	100.68	61.2	161.88
Number of Affected HHs			
HHs losing only land	341	182	523
HHs losing land and structure	75	97	172
HHs losing land, structure, and business	2	22	24
HHs losing structure and business	0	4	4
HHs losing only structure	4	24	28
HHs losing land and business	0	9	9
HHs losing only business	0	75	75
Tota Affected HHs	422	413	835

Mitigation Measures

- To mitigate the impacts, BLPA has prepared an Environmental and Social Management Plan (ESMP) as part of this ESIA, and Resettlement Action Plan (RAP) is under preparation. Once the contractor, ESMP and RAP implementing agency will be recruited, Stakeholder Engagement Plan (SEP), labor management procedure (LMP), the Occupational Health & Safety and Social (OHSS) plan etc. will be followed as part of the implementation tools. Mitigation measures for the impacts of land acquisition (ESS 5) involve a multi-faceted approach to address the challenges faced by vulnerable and disadvantaged groups. To mitigate the impacts of land acquisition, it's imperative to implement fair compensation and resettlement plans that consider the unique needs of vulnerable groups like individuals with disabilities, widows, senior citizens, and marginalized farmers. Additionally, fostering community cohesion, ensuring legal protections, and establishing effective monitoring and grievance mechanisms are essential components to alleviate the disproportionate effects of land acquisition on these vulnerable populations. To ensure responsible management of labor-related impacts (ESS2), the project will clearly define the contractor's obligations through contractual agreements and incorporate comprehensive environmental, social, health, and safety requirements in bid documents. Additionally, the project will focus on minimizing labor influx, enhancing worker conditions through a well-structured camp management plan, providing health education programs, establishing a grievance handling system, and implementing a plan to address sexual exploitation, harassment, and gender-based violence, promoting worker welfare and safety. A SEA/SH Risk Assessment and Mitigation Plan is prepared which is under implementation.
- 18. To address impacts on Resource Efficiency and Pollution Prevention and Management (ESS3), the project will employ measures aimed at minimizing disruption to the region's physical characteristics. In terms of soil impact, efforts will focus on mitigating soil pollution through stringent transportation practices to prevent spillage and dust generation, especially in sensitive areas, along with regular monitoring of dust levels and air quality. Borrow material extraction, which can affect the environment, will be managed through careful site selection in ecologically less sensitive areas, erosion control measures, dust and noise reduction, and comprehensive site reclamation post-extraction. Water resource impacts will be managed by complying with national legislation related to water pollution control and ensuring safe groundwater pumping practices, particularly from deep aquifers free of arsenic and seawater intrusion. The protection of groundwater supplies and surface water quality will be a priority. Regarding the physical environment, the project addresses ambient air quality by controlling

dust emissions during construction activities, maintenance of machinery and equipment to minimize noise levels, and prohibiting nighttime construction near settlements. Additionally, potential transboundary impacts, such as pollution from neighboring brickfields and the Ichamati River, will be considered, with consultation and mitigation steps as necessary. Lastly, the project includes measures to handle various types of waste generated, emphasizing effective waste management practices, recycling, and compliance with environmental regulations to prevent pollution and resource depletion. Mitigation plans are included with the ESMP.

- To address impacts related to community health and safety (ESS4), the project will implement several mitigation measures. These include ensuring a reliable supply of energy, water, and medical services during the construction phase, minimizing strain on existing infrastructure and natural resources like water. Additionally, a traffic management plan will be implemented to mitigate health and safety risks associated with increased construction-related traffic, especially near sensitive areas like schools and religious institutions. The project will also manage hazardous and non-hazardous waste generated during construction, and a standalone Sexual Exploitation and Abuse/Sexual Harassment (SEA/SH) Management Plan will be put in place to mitigate the potential risks associated with labor influx, ensuring the safety and well-being of workers, particularly women. Efforts to combat child marriage and dowryrelated practices will be encouraged to promote a safer and more equitable community environment. To address impacts related to land and assets (ESS5), a Resettlement Action Plan (RAP) will be developed, providing compensation at replacement cost as per the provisions of the Government of Bangladesh and World Bank Environmental and Social Standards (ESS), and potentially offering job opportunities for affected family members. To mitigate the impacts on biodiversity and living natural resources (ESS6), site clearance activities will involve the removal of vegetation and trees, with a commitment to plant local, water-efficient species approved by the forest department as compensatory plantation, and an allocated budget for this purpose, ensuring minimal ecological disruption. Mitigation plans are included with ESMP and LMP.
- 20. ESS 7 (Tribal/Indigenous Population) is not relevant as there are no tribal or indigenous people within the sub-project area. ESS 8 (Cultural Heritage) involves implementing "chance find" procedures and contract clauses to address any unexpected impacts on sites of social, sacred, religious, or heritage value during construction. ESS 9 (Financial Intermediaries) is not applicable as no financial intermediaries are involved. ESS 10 (Stakeholder Engagement and Information Disclosure) focuses on engaging various stakeholders, including financing agencies, government organizations, and NGOs, throughout the sub-project cycle, particularly concerning activities like land acquisition and labor influx.
 - 21. The estimated cost for the ESMP monitoring activities is BDT. 11,240,000.

Institutional Arrangement

22. The Project Implementation Unit (PIU), established under Bangladesh Land Port Authority (BLPA), will oversee project implementation. The procurement of consultants for the ESIA and engineering designs for the planned sub-components will be the responsibility of the PIU. The Project Director (PD) will oversee the PIU. The overall responsibility of environmental performance including ESMP implementation of the Project will rest with the PIU. Aside from their in-house environmental and social specialists, the PIU will engage construction supervision consultants (CSC) to supervise the contractors for the execution of construction related environmental and social management requirements and measures. The CSC will ensure adherence to the design parameters including environmental quality requirements, as well as all ESMP measures related to construction.

1 Introduction and Project Description

1.1 Background

- 23. The proposed World Bank (WB)-financed Accelerating Transport and Trade Connectivity in Eastern South Asia (ACCESS) Bangladesh Phase 1 Project; will seek to address the main drivers of the high cost of trade and transport in the sub-region, namely low levels of technology adoption in trade facilitation, inadequate transport, and logistics infrastructure, and regulatory and procedural impediments to the cross-border movement of freight.
- 24. The project will support the modernization of transport and trade enabling infrastructure, systems, and procedures in Bangladesh. The project will finance infrastructure facilities in Bangladesh at Benapole, Bhomra, and Burimari Land Ports. The infrastructure will be premised on digitalization, contact-free and paper-free processing. This ESIA outlines the potential environmental and social impacts and mitigation actions for Phase 1 of the Benapole and Bhomra Land Port development work under Component 2.
- 25. Benapole Land Port Project is in the Choto Achra & Bhobarber village of Sharsha subdistrict under Jashore district. It is situated about 10 km from Sharsha and 44 km from Jashore, and the opposite is Bongaon in North 24 Porganas district of West Bengal in India, which is also approximately 95 km from Kolkata. Finally, the extended land port will be developed around these facilities in an about 100.68 acres (Approved DPP) of land (subject to land acquisition procedures).
- 26. Bhomra land port has existed in Satkhira Sadar Upazila since May 2013 with limited facilities. The proposed project will extend the existing Bhomra Land Port area and for which 61.20 acres (Approved DPP) of land acquisition is required. This location could be benefitted from enormous trade potential from mainland of India to the northeastern parts of India.

1.2 Scope of the ESIA

- 27. The scope of the updated ESIA report describes the following most important features:
 - A review of the environmental and social, legislative, regulatory and policy guidelines and considerations relating to the implementation of the project.
 - A general description of the project and existing physical, biological and socio-economic conditions.
 - Analysis of different alternatives to the project in terms of environmental and social perspectives.
 - Identification and assessment of the potential impacts on the natural and human environment in the project area, from the construction of the project.
 - Consultation with the locals/stakeholder involving concerned people to identify and act on any undocumented or perceived environmental and social issues.
 - Identification of mitigation measures including monitoring framework in the form of an Environmental and Social Management Plan (ESMP).

1.3 Approach and Methodology

- 28. The study has been conducted in accordance with the World Bank Environmental and Social Framework, ESS 01-ESS10, and relevant environmental and social regulations of WB, and is based on both primary and secondary data and information.
- 29. The primary data includes data collected from field observations, and secondary data includes a review of the Bangladesh statistical and relevant information from Government Departments. For the social baseline, discussions were held with stakeholders from, including government officials, community representatives, and a wide range of land port beneficiaries from 20 January to 6 February 2022. The main purpose of this approach was to obtain a fair impression of the people's perceptions of the project and its environmental and social impacts.

1.3.1 Primary Data Collection and Analysis

1.3.1.1 Field Surveys

30. To establish a comprehensive baseline, sampling and surveys were conducted for aquatic and terrestrial ecosystems. Additional data and samples, where needed, will be collected during the finalization of the ESIA at detailed design phase The final ESIA will be reviewed and disclosed.

1.3.1.2 Direct Observation

31. The primary core impact area is in the proposed project area. However, as per consultant advice, Direct observation on the occurrence and abundance of flora and fauna was made considering 1km buffer zone. As well as direct sightings, identification of animal presence was also based on identification of tracks, footprints, feeding signs and animal/bird calls. Appropriate field guides and data proformas were used for this activity to record information accurately.

1.3.1.3 Interviews with Local Residents

32. From 20 January 2022 to 6 February 2022, Three-hundred seventy-six (376) extensive interviews with both local peoples, C&F agents, NGO workers, Teachers and beneficiaries of the land port were conducted to collect information on animal and plant presence, including occurrences, behavior, breeding, distribution and seasonal appearance, and the socio-economic profile of the project intervention areas.

1.3.1.4 Socio-economic Field Survey

33. The ESIA study mostly used the socio-economic data collected by the Social and Resettlement Team for social assessment around the Benapole Land Port and Bhomra Land port from 20 January to 6 February 2022. 376 sub-project affected households in Benapole Land Port and 251 sub-project affected households in Bhomra Land Port were conducted during this period. However, during the environmental survey, some consultations were conducted with social conditions being discussed.

1.3.1.5 Stakeholder Consultations

34. Focus Group Discussions (FGD) and Public Consultation were conducted along the sub-project intervention areas during 24th to 27th January 2022 in Bhomra sub project area and 6th February and 9th February 2022 in Benapole Sub project area. Two focus group discussions and one consultant meeting were conducted in Benapole Land Port as well as four (04) consultation meetings were conducted in this period. Respondents' contact information was collected for further verification if required.

1.3.2 Secondary Data Collection and Analysis

- Data and information were collected from various government sources relating to site aspects climate (weather)², groundwater quality³, and soils⁴; secondary ecological data sources were collected and assessed. Primary data for Air, Noise, Groundwater, and Surface water were collected between January 20, 2022, to February 6, 2022.
- An appraisal was made of all legislation having direct and indirect relevance to environmental management within the study area including aspects such as biodiversity conservation⁵, water quality, waste management, natural resource management, and spill response.

² BMD Data 1987 to 2021

³ Bangladesh Environment Conservation Rules, 1997

⁴ Dutch Standards for Soil, Soil Reference Value, 2004;

⁵ a) Red List of Bangladesh, 2015; https://portals.iucn.org/library/sites/library/files/documents/RL-549.3-003-v.1.pdf

b) Red List of Bangladesh, Volume -5; https://portals.iucn.org/library/sites/library/files/documents/RL-549.3-003-v.5.pdf

- Previous environmental site studies⁶, where available, were reviewed as well as relevant scientific journal articles; and
- After that, an information gap analysis was undertaken to identify the areas where further primary data collection would be required to complete the ESIA.

1.3.3 Geographical Information Systems (GIS)

- 35. Geographical Information Systems (GIS) was used as a specialized analysis and presentation tool. Before commencing field investigations, spatial analysis of satellite imagery and present administrative areas and other boundaries/constraints were considered for the environmental assessments. For example, the sanctuaries, forest areas, spawning grounds, infrastructures, and the contract package "BLPA-S16" were identified. It also supports a more detailed on-ground survey, particularly spatial features that may directly or indirectly influence project activities.
- 36. Detailed on-ground validation of spatial information particularly land use was undertaken using a hand-held, non-differential GPS. The spatial data acquisition team took detailed transect walks through the Project area to identify various land use types and confirm the findings of the satellite imagery analysis. This extensive ground-truthing exercise both validated the land use mapping and identified additional sensitive areas to include within the environmental fieldwork for sampling.

ACCELERATING TRANSPORT & TRADE CONNECTIVITY IN EASTERN SOUTH ASIA (ACCESS) - BANGLADESH PHASE-1[AS PART OF A MULTIPHASE PROGRAMMATIC APPROACH (MPA)]

⁶ Environmental Management Framework of Bangladesh Regional Connectivity Project 1 https://documents1.worldbank.org/curated/ar/361671482123829758/pdf/SFG2774-REVISED-EA-P154580-Box402890B-PUBLIC-Disclosed-2-27-2017.pdf

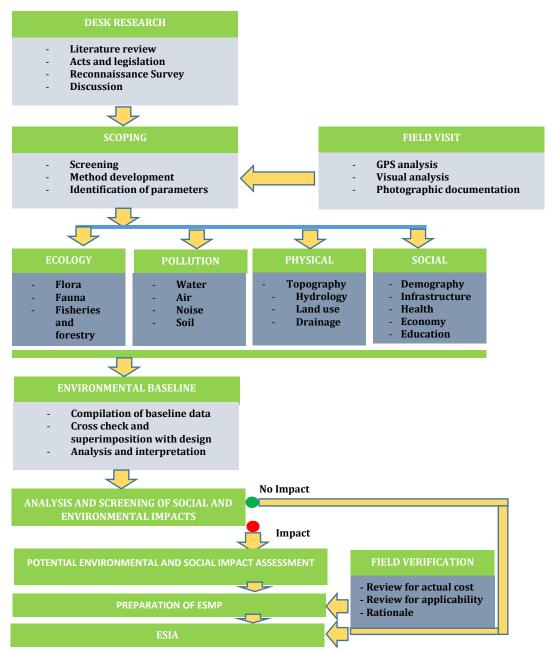


Figure 1-1: Route map of Environmental & Social Impact Assessment (ESIA)

1.3.4 Impact Assessment Methods

- 37. The ESIA process identifies the potential environmental and social impacts that may result from implementing the sub-projects. Both positive and negative potential impacts for the sub-project were identified by applying standardized international best practice methods of environmental impact assessment. Some of the methods of environmental impact assessment utilized include:
 - Ad-hoc methods.
 - Application of expert judgment.
 - Risk-based approach including residual risk assessment.
 - Systematic and sequential approaches and
 - Spatial analysis methods (including GIS).

Methods for Mitigation and Management

Mitigation measures are how potential negative impacts associated with the Project may be avoided or reduced to appropriate levels through modifications to the project's design, construction methods, or context.

1.4 ESIA Team

39. This ESIA report has been prepared with some key professionals. The following table lists the team composition for preparing this ESIA report.

SL **Position** Qualification Year of Name **Experience** 1 Monirul L. Khan Sr. Social Specialist Ph. D in Sociology, Delhi School of Economics 39 Years (Team Leader) 2 Md. Mamun-Ur-Social Development M.Sc in Social Science in Anthropology, 19 Years Rashid Jahangirnagar University, Bangladesh Specialist 3 Raisin Akter Environmental M.Sc in Environmental Science (Science for 14 Years Sustainable Development), Linkoping Fero₇ Specialist University, (LiU), Sweden **Cumulative Impact** 4 Md. Shafigur M.Sc in Environmental Science, State University 19 Years Rahman of Bangladesh (SUB), Bangladesh Assessment Specialist 5 Abdul Hannan Stakeholder Master of Social Science (MSS) in Economics 29 Years **Biswas Engagement and** from Jagannath University College, under the Communication University of Dhaka Expert 6 Eng. Md. Sohel Labor and Master's in environmental science and 15 Years Mahmud Occupational Health management, Jahangirnagar University (JU) and Safety Expert 7 Nadira Khuka Gender and SEA/SH M.S.S in Sociology, National University, 24 Years

Table 1.1: List of experts in the ESIA Team

Expert **Description about ACCESS MPA Program** 1.5

40. The Phase 1 of the Program (Project) will have 4 components, as following-

COMPONENT 1: Digital Systems for Facilitate Trade

This component will support the transformation of the cross-border clearance process through the provision of digital and automated systems.

Bangladesh

Subcomponent 1a: Automated border management system (e-ABMS) (BLPA). This subcomponent will support the development of a multiagency automated border management system platform aimed at increasing the visibility of the trade chain and reducing costs and unnecessary interactions with cargo shipments.

COMPONENT 2: Green and Resilient Regional Transport and Trade Infrastructure

- 43. This component will support resilient and green infrastructure development along corridors that serve as the backbone of Bangladesh's physical and economic integration with the ACCESS subregion.
- Sub component 2a: Résilient land port infrastructure (BLPA). This subcomponent will finance the upgrading of infrastructure, systems, and processes at Benapole, Bhomra and Burimari land ports, the three largest land ports in Bangladesh, which are critical for trade with India, as well as with Bhutan and Nepal. This ESIA covers Benapole and Bhomra land port as ESIA for the Burimari land port is already prepared and disclosed. The infrastructure will be developed as climate resilient, green, and sustainable with a focus on energy efficiency, waste and pollution reduction, water preservation, renewable energy.

- 45. **Subcomponent 2b: Green customs infrastructure (NBR).** Activities related to this subcomponent are not covered in this ESIA as it will be implemented by a different client NBR. **COMPONENT 3: Institutional and Policy Strengthening for Transport and Trade**
- 46. **Subcomponent 3a: Technical assistance for customs modernization (NBR).** This sub-component is not covered under this ESIA as the client is different.
- 47. **Subcomponent 3b: Technical assistance to foster contemporary border management (BLPA).** This subcomponent will finance long-term master plans, feasibility design studies, and environmental and social safeguards studies for priority land ports that will be considered for financing in future projects (e.g., Banglabandha, Hili, Sonahat, Bilonia, Tamabil, Bholaganj, Darshana, and other land ports). Support will also be provided to build the capacity of BLPA staff on modern border management practices.

COMPONENT 4: Contingency Emergency Response

1.6 Objectives of the Project

- 48. The main objective of the project is to develop cost-efficient and resilient trade and transport facilities at the selected 03 land ports of Bangladesh Land Port Authority. The specific objectives are
 - a) To develop resilience infrastructures facilities for goods, vehicles and passengers' movement trough Benapole, Bhomra and Burimari Land Ports;
 - b) To ensure safe storage facilities for chemical and other valuable goods;
 - c) To automate Border Management System by integrating all cross-border agencies; and
 - d) To reduce environmental pollution and control greenhouse gas emissions at the Land Ports.

1.7 Description of Benapole and Bhomra Land Port

1.7.1 Existing facilities in Benapole Land Port

49. Benapole land port is situated at Benapole Town of Sarsha Upazila in Jashore District. It is the largest land port of Bangladesh. In 1978 Benapole land port was established at Benapole zero point for import and export goods with India by roadway. It is bounded by India (Petrapole land port) and Benapole land port. The total area of the existing Benapole land port is 93.00 acres.

- 50. On an average daily 200-250 Nos. of trucks carrying export goods are assembled at Benapole Land Port under Jashore District. But generally, 100-150 Nos. of trucks are cleared by the Indian side leaving the rest trucks tail backed at our end. This causes heavy traffic congestion in the port area.
- 51. The existing Benapole land port is in a poor state and insufficient to accommodate existing and potential trade volume. The inadequate infrastructure results in transport and clearance delays for traded goods at Bangladesh's border as the border gets busier day by day. Moreover, the cost of export is increased due to demurrage charges by the transport agencies for the delayed delivery of export cargoes. The sub-project will have substantial environmental and social risks and impacts.

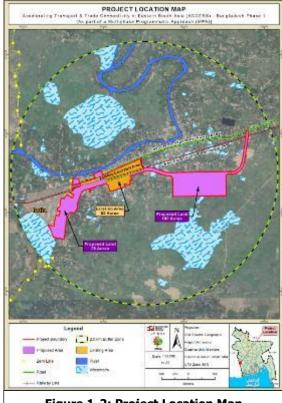


Figure 1-2: Project Location Map (Benapole Land Port)

Table 1.2: Land acquisition plan of Benapole Land Port, Benapole

No	No. Land	Land Area	
NO.		SQM	ACRE
01	Existing LP Area	376,357	93.00
02	Proposed LP Area	407,375	100.68
Total		783,732	193.68

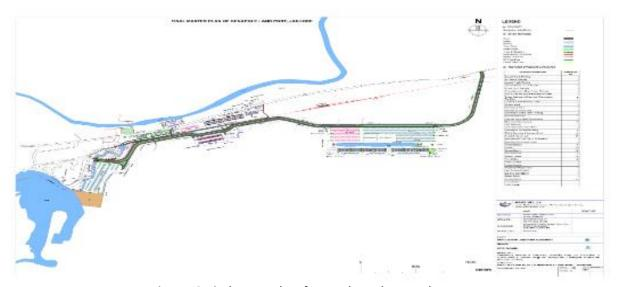


Figure 1-3: Final Master plan of Benapole Land port, Jashore

1.7.2 Existing facilities in Bhomra Land Port

52. Bhomra land port is situated at Lakshmidari village, Bhomra union under Satkhira Sadar Upazila of Satkhira district. It is the 2nd largest land port of Bangladesh. In 2013 Bhomra Land port was established for import and export goods with India, Bhutan, and Nepal by roadway. It is bounded on the west by Ghojadanga India (Bhomra land port), on the north by Satkhira Sadar, on the south by Kaliganj and on the east by Alipur Dhalipara. Ichamati river flows around 3 km far from the land port area,

PROJECT LOCATION MAP

Bacquiscess libraria india Sveps Statispasse Programs for Approach Segment (SAN MAP Programs)

for the Severbound of de MAPCLS, SH-DUSS AND BIOSESSAND Law Party in Wang landers

Programs

And biomic Statism S

Figure 1-4: Project Location Map (Bhomra Land Port)

originates from India. The total area of the existing port is 15.67 acres of land.

- 53. The road in front of the site has a carriageway of 15 m. There are facilities like trans-shipment yard, weigh bridges, warehouse/godown, office building, power supply and distribution equipment and residential accommodation. The existing port building (on an area of 1.09 acres) provides for 22 rooms with space for Customs, Immigration, and the land port administration. Basic infrastructure i.e. electricity, telephone (OTD), road, drinking water etc. are available in the port. Power is supplied to the port by Rural Electrification Board (REB). The current transmission line is sufficient to accommodate the additional electricity load resulting from the extension of the land port, additional substation may be installed to fulfil the additional load. There is a generator of 100 KVA as a backup power supply owned by BLPA. Water is supplied using submersible pumps throughout the land port. For drinking a deep tube well is used, which extracts water from a depth of 183 m.
- 54. The area opposite to Bhomra is Ghojadanga. It has better road connections up to Kolkata with two national highways (four lane) with the distance of 80-85 km right from the zero line of the border. There are several truck terminals 700-900 m from the zero line. This can accommodate 350-370 trucks with weighing

bridge and a parking area supported by the transport association office only.

55. The infrastructure at the existing Bhomra land port is in a poor state and insufficient to accommodate existing and potential trade volume.



Table 1.3: Land acquisition plan of Bhomra Land Port, Satkhira

No	No. Land	Land Area	
NO.		SQM	ACRE
01	Existing LP Area	63,405	15.67
02	Previously Acquired	40,301	9.96
02	Proposed LP Area (Approved DPP)	247,667	61.20
	Total	351,373	86.83

- 56. The sub-project is expected to include open Stack Yard, passenger Terminal, Warehouse, Parking Area, Transshipment Sheds, Indian Truck Terminal (temporary), Facility for drivers and other necessary-service facilities and buildings. The sub-project will increase the port's capacity to approximately 86.83 acres and contribute to the national economy. Furthermore, the development effort will enhance the export experience and boost production.
- 57. The project implementation is divided into three phases: (1) Preconstruction Work (2) Site preparation work (3) Construction work. With the development of the proposed project, the master plan of Bhomra Land Port would be completed, and it is predicted to operate with her full facilities from 2028. Proposed facilities are presented in the table below:

Table 1.4: Proposed facilities for the Development

Table 1.4: Proposed facilities for the Development					
Facilities development	 Open Stack Yard Passenger Terminal Bldg. Warehouse Parking Area Transshipment Sheds 	 Widening of Road One stop Port Service Building Passenger Shed Warehouse Yard for automobile 	 Passenger Terminal Bldg. (extension) Warehouse Heavy stack yard Transshipment Yard (expansion) 		
	 Indian Truck Terminal (temporary) Facility for drivers and laborers 	chassis and machineryTransshipment Yard	 Bangladesh Truck Terminal Indian Truck Terminal (relocation) Chemical Warehouse Open Stack Yard 		

Source: Social Impact Assessment of Ramgar Land Port, October 2020⁷

- 58. Extending Bhomra land port is to be established around or near the existing port areas currently is being used by land customs station. The land port will be in a plain land, which is a vacant land and during the dry season it is being used for parking of vehicles, and some residential areas in the South side of the project. A summary of the potential impacts associated with the proposed land port development are given below along with potential mitigation measures:
- The project activities will cause land acquisition, resettlement, physical and economic displacement, and impact on livelihood.
- Fill material for land development will be collected from the abandoned and unused land, silted pond and non-agricultural land near the area. Unused and abandoned lands are preferred as these will have the lowest social and environmental impacts. The anticipated source of construction materials are local suppliers who will bring all the materials from local and regional places. Through sieve analysis and compaction test the quality of materials are ensured. During carrying of earth, truck should be covered with triple and dust suppression through water sprays should be done.
- The major import item is mainly stone chips and food item that is more than three fourths of the total imports per year. Loading and unloading operation, storing on the open stack yard and management of stone dust and stone wash water during rainy season should be control through screen and grit chamber and this should be considered during design of the facilities.

 $^{^7} http://brcp1.portal.gov.bd/sites/default/files/files/brcp1.portal.gov.bd/download/fe8d890b_da86_4d98_85e7_7\\38a3d714149/2021-03-06-16-50-5d2192fda0c73cdcbf3121382bf8a560.pdf$

- Residences, shops, and structures are in the proposed project site. The existing condition in the
 project site is mainly dust and noise is a major concern along the road. Dust and noise would be a
 major problem during the construction phase. Adequate noise control measures such as developing
 buffer zones and tree plantation around the port facilities should be considered during the design of
 the port. Dust control measures, cover storage areas, sweeping and vacuum collecting equipment
 should be considered during design of the facilities.
- The waste collection system as well as rotten and rejected goods and disposal facilities are not available. Waste collection and location of disposal facilities should be considered during design. The Bay of Bengal is situated about 125 km to the south of the land port project. The nearest ECA is Sundarbans which is about 50 km from the study area.
- Separate facilities like toilets and waiting room in custom office and immigration counter for women traveler and traders should be design in the port facilities. Ramp facilities in the outside and adequate railing/handle inside the toilets should be provided for disabled people.
- The port site development has been considered above the 100-year flood level data and considered the climate change impacts.
- No hill cutting and nor any wetland filling will be needed for developing this land port.

Current and Future Trade in Bhomra Land Port

- 59. Details of current imports and exports at Bhomra land customs station are given in Table 3.4 and Table 3.5 respectively. The goods that are generally imported and exported at Bhomra port are given below:
- Import Item: Stone, onion, apple, mango, Chips, Sugar, Mabel, Motor Parts, Radio, Tobacco, Rice, White, Fish, Cotton, Dried Fish, Dried Chili, Fly Ash, Chain Clay, Ball Clay, Tamarind.
- **Export Item:** Jute, Prawn Juice, Broom Sticks, Cleaning Cloth.

Table 1.5: Import of Bhomra Land Port (2011-2015)

Import				
Year	2011 - 2012	2012 - 13	2013 - 14	2014 - 15
M. Ton	792849	9,41,775.367	14,86,183.828	1809226
Number of Trucks	60,151	59,178	77,370	91,144

Table 1.6: Exports of Bhomra Land Port (2010-2014)

		Export			
Year	2010 - 2011	2011 - 12	2012 - 13	2013 - 14	2014 - 15
M. Ton	12159.600	8320.000	35356.057	46683.510	58076.759
Number of Trucks	2,685	1,563	4,036	4,655	

The forecast results of export/import quantities are shown by scenario in Table 3.6. Total trade amount in 2040 is expected to be in the range of $7.5 \sim 8.8$ million tons a year.

Table 1.7: Forecast Results of Export/Import Quantities

(Unit: thousand ton)								
Items		2016	2020	2025	2030	2035	2040	
Scenario 1	Import	1,929	2,580	3,420	4,461	5,720	7,205	
	Export	66	89	130	182	244	319	
	Total	1,995	2,669	3,550	4,643	5,964	7,524	
Scenario 2	Import	1,929	2,580	3,485	4,635	6,066	7,802	
	Export	66	89	130	191	280	412	
	Total	1,929	2,669	3,615	4,826	6,346	8,214	
Scenario 3	Import	1,929	2,580	3,551	4,817	6,432	8,449	
	export	66	89	129	191	268	3667	
	Total	1,929	2,669	3,680	5,008	6,700	8,816	

1.8 Climate Change Adaptation in Project Design

- 60. The project outlines climate adaptation and mitigation actions across four development stages: Master Plan Preparation, Location and Design, Materials and Maintenance, and Performance of Output.
- 61. The proposed measures encompass various aspects like road and parking area, bridges, drainage systems, water and wastewater facilities, power and information technology system, buildings, and site development, including landscaping. These measures involve actions such as raising the elevation of buildings, roads, and bridges, strengthening specific structures, and carefully selecting plants for landscaping to assist with drainage control. Interpolated levels as per 50-years Historical Highest Water Level (HHWL) along the road starting from Bhomra land port section average level is 5.5 mPWD. Recommended top level of the pavement will be 6.75mPWD and considered same for Benapole.
- 62. Three key initiatives within the project contribute to reducing greenhouse gas emissions: the adoption of solar photovoltaic technology to replace diesel power generation, the creation of green spaces that capture carbon, and the enhancement of truck traffic flow to significantly reduce waiting and idling times. For the three land ports covered in this feasibility report, merely improving traffic flow is estimated to save over 9 million kilograms of CO₂ equivalent annually.
- 63. To adapt to flood risks during the design phase, the primary approach is to ensure that all critical components of the facilities are situated above the theoretical maximum water level under the most extreme scenarios. This can be achieved by either adding fill or constructing on pilings. Of particular importance is the elevated placement of the laboratory and its external hazardous waste storage structure to mitigate contamination risks and equipment damage caused by flooding. Furthermore, backup generators and their fuel tanks must be positioned well above the highest foreseeable flood level, considering the projections for climate change-related precipitation.
- 64. To reduce the impact of elevated average temperatures and extreme heat occurrences, minimizing the use of air conditioning can be accomplished by implementing several strategies outlined in the study. These include the installation of green roofs when possible, optimizing the utilization of broad-crowned shade trees in the site's landscaping design, including within parking area medians, and maximizing the promotion of cross-ventilation.

1.9 Design Features

65. Despite of the gap of data, some specific information related to construction activities have been extracted from BLPA which are given below:

Table 1.8: Detail of Civil Works of Benapole Land Port, Jashore

SL No.	Description	Unit	Quantity
			(Quantity)
1	General & Site Facilities	LS	1
2	Land Development	Cum	1,029,890
3	Boundary Wall and Gate Houses and Electrification Works	Rm	4,770
4	Construction of International Passenger terminal Building	Sqm	6,100
5	Watch Tower	Nos	10
6	Toilet Complex and Labour Shed	Sqm	3,840
7	Transshipment Shed	Sqm	25,760
8	Warehouse	Sqm	22,500
9	Chemical Godown	Sqm	10,000
10	Security and Service Building	Sqm	512
11	Other Building (Residential)	Sqm	220
12	Pavement- Roads & Stack Yards	Sqm	160,750
13	Weigh Bridge Scale 100 MT (6 Nos) and Inspection Room	Nos.	4
14	Culvert/Bridge	Sqm	1,800
15	Pump House	Sqm	48
16	Construction of Drainage System	Rm	5,500
17	Water Supply System	LS	1
18	On-Grid Solar System	LS	1
19	Off-Grid Solar System	LS	1

SL No.	Description	Unit	Quantity (Quantity)
20	External Electrification	LS	1
21	Footpath	Sqm	17,142
22	Landscaping	Sqm	16,700
23	Green Roofs and Other Green Works	Sqm	30,000
24	Rainwater Harvesting Tanks	No	1
25	Industrial Warehouse Racking System	Rm	3,600
26	Fire Detection and Protection System	LS	1
27	Waste water drainage and treatment	Sqm	2,200

Table 1.9: Detail of Civil Works of Bhomra Land Port, Satkhira

SL	Description	Unit	Quantity
No.	·		(Quantity)
1	General & Site Facilities	LS	1
2	Land Development	Cum	561,250
3	Boundary Wall and Gate Houses and Electrification Works	Rm	4,600
4	Construction of International Passenger terminal Building	Sqm	6300
5	Watch Tower	Nos	6
6	Toilet Complex and Labour Shed	Sqm	1,920
7	Transshipment Shed	Sqm	12,880
8	Warehouse	Sqm	3,750
9	Security and Service Building	Sqm	1,000
10	Other Buildings	Sqm	1,200
11	Pavement- Roads & Stack Yards	Sqm	266,450
12	Weigh Bridge Scale 100 MT (6 Nos) and Inspection Room	Nos	3
13	Culvert/Bridge	Sqm	309
14	Pump House	Sqm	24
15	Construction of Drainage System	Rm	2,510
16	Water Supply System	LS	1
17	On-Grid Solar System	LS	1
18	Off-Grid Solar System	LS	1
19	External Electrification	LS	1
20	Footpath	Sqm	8,000
21	Landscaping	Sqm	8,000
22	Green Roofs and Other Green Works	Sqm	2,150
23	Rainwater Harvesting Tanks	No	1
24	Industrial Warehouse Racking System	Rm	600
25	Fire Detection and Protection System	LS	1
26	Waste water drainage and treatment	Sqm	1,674

1.10 Implementation Schedule

66. As per the updated and approved RDPP the implementation schedule of the both Benapole and Bhomra Land Port sub-project is from April 2023 to June 2027. According to the approved project implementation period separate time schedule are included in the Table 1.11.

1.11 Estimated Resources and Labor Requirement

67. For similar types of work in each land port, estimated resources and Labor Requirement are provided in the Table 1.10.

Table 1.10: Estimated Resources and Labor Requirement for Each Land Port

Resources	Construction Phase	Operation Phase
Energy	100 KVA	500 KVA
Water	6000 liter/day	1000 liter/day
Raw Materials	Stone chips: 2 lacs cum MS Rod: 6000 MT Sand: 6.5 lac cum Cement: 30,000 MT Brick Chips: 55,000 cum	Fuel: 1500 liter/day Equipment's: 30 nos.
Labors	300 nos.	4000 – 5000 nos.

Table 1.11: Implementation Schedule of both Sub-Project

Benapole Land Port

Item of Works	2023 2024 2025		2026			2027					
PRE-CONSTRUCTION											
Call for Tenders for the Project											
Contractor Selection											
Detail Design, BoQ and Tender Document Preparation											
Preparation of Environment and Social Assessment Doc.											
Land takeover and complete acquisition plan											
Settlement of social and environmental issues											
Site preparation work											
Land development											
Construction starts in the existing land port area											
Open stack yards and Paved Road (Bulk cargo Terminal)											
Boundary wall with Gates Houses											
Passenger Terminal Building											
Watch Tower											
Toilet Complex and labor Shed											
Transshipment Shed and Warehouse											
Chemical Godown											
Security and service Building											
Residential Building											
Weigh Bridge Scale											
Culvert/Bridge											
Pump House											
Construction of Drainage System											
Water Supply System											
Installation of Solar Plan System											
External Electrification											
Footpath and land Scaping with Green Works											
Rain water Harvesting Tank											
Waste Management and fire Detection System											
Site Cleaning and Handover											

Bhomra Land Port

Item of Works	20	23		20)24		20	25		20	26	20	27
PRE-CONSTRUCTION													
Call for Tenders for the Project													
Contractor Selection													
Detail Design, BoQ and Tender Document Preparation													
Preparation of Environment and Social Assessment													
Doc.													
Land takeover and complete acquisition plan													
Settlement of social and environmental issues													
Site preparation work													
Land development													
Construction starts in the existing land port area													
Open stack yards and Paved Road (Bulk cargo Terminal)													
Boundary wall with Gates Houses													
Passenger Terminal Building													
Watch Tower													
Toilet Complex and labor Shed													
Transshipment Shed and Warehouse													
Chemical Godown													
Security and service Building													
Residential Building													
Weigh Bridge Scale													
Culvert/Bridge													
Pump House													
Construction of Drainage System													
Water Supply System													
Installation of Solar Plan System													
External Electrification													
Footpath and land Scaping with Green Works													
Rain water Harvesting Tank													
Waste Management and fire Detection System													
Site Cleaning and Handover													

2 Policy, Legal and Administrative Frameworks

2.1 Regulatory Requirements for the Project

68. This chapter presents a review of the existing laws and policies related to the environmental and social dimensions of the project. Along with providing a summary of the relevant laws and policies, this chapter presents the World Bank's Environmental and Social Standards (ESS). Gaps between the relevant government laws and World Bank ESS are presented in this chapter and remedial measures to address the gaps. Detailed regulatory requirements for the project is mentioned in the ESMF. Applicable policy /rules-

ıles-	
1.	National Environmental Policy, 2018
2.	National Environmental Management Action Plan (NEMAP), 1995
3.	Environment Conservation Act (ECA), 1995(Amended in 2000, 2002, 2010 & 2023)
4.	The Water Act, 2013
5.	Environment Conservation Rules, 1997 (Amended in 2002)
6.	Environmental Courts Act, 2000
7.	National Land Transport Policy, 2004
8.	Wetland Protection Act, 2000
9.	The Forest Act (1927) and the Forest (Amendment) Act (2000)
10.	National Forest Policy (amendment), 1994
11.	The Private Forests Ordinance, 1959
12.	Bangladesh Wildlife (Conservation & Security) Act, 2012 (previously known as Bangladesh
	Wildlife (Preservation) Order, 1973; amended as Bangladesh Wildlife (Preservation) Act 1974)
13.	National Water Policy, 1999
14.	National Fisheries Policy, 1998
15.	Protection and Conservation of Fish Act 1950 (Amended 1982)
16.	National Agriculture Policy, 1999
17.	National Land Use Policy, 2001
18.	Bangladesh Climate Change Strategy and Action Plan (BCCSAP) 2009
19.	Constitution of the People's Republic of Bangladesh, 04 November 1972
20.	The Acquisition and Requisition of Immovable Property Act 2017 (ARIPA)
21.	Vested Property Act, 2001
22.	Bangladesh Land Port Authority Law, 2001
23.	Labor Related Laws
24.	Labor Act 2006
25.	Bangladesh Labor Rules 2015
26.	Occupational Health and Safety Policies 2013.
27.	Community Health and Safety Related Laws
28.	Occupational Health and Safety Policies 2013.
29.	Cultural Heritage
30.	The Antiques Law, 1968
31.	The Environment Conservation rules (1997)
32.	Stakeholder Engagement and Information Disclosure
33.	The Environment Conservation rules (1997)
34.	The building Construction Act 1952 (with subsequent amendments)
35.	Bangladesh National Building Code 2020
36.	Solid Waste Management Rules 2021
37.	Hazardous Waste (E-Waste) Management Rules, 2021

2.2 World Bank Environment and Social Framework and Standards (ESS)

69. Through ongoing stakeholder engagement, the ESSs assist borrowers in achieving good international practice in environmental and social sustainability, assisting them in fulfilling their national

and international environmental and social obligations, increasing transparency and accountability, and ensuring a sustainable development outcome⁸.

70. The importance of ESF Policy, each of the ten standards (ESS1 to 10) and the related Directive are discussed in the sections below; their criteria are shown in Table 2.1. It also covers the relevance and requirements of previous World Bank guidance papers. If Bangladeshi law differs from ESF criteria, the more stringent requirements will apply.

Table 2.1: Applicability of the ESSs to the Project

	Tubic Zizi A	-	
World Bank ESS Policy, Standards, Directive	Objectives	Requirements	Relevance to the sub- project/project and Actions to be taken
ESS-1 Assessment and Management of Environmental and Social Risks and Impacts	Identify, assess, evaluate, and manage environment and social risks and impacts in a manner consistent with the ESF. Adopt differentiated measures so that adverse impacts do not fall disproportionately on the disadvantaged or vulnerable, and they are not disadvantaged in sharing development benefits and opportunities	The types of E&S risk and impacts that should be considered in the environmental and social assessment. The use and strengthening of the Borrower's environmental and social framework for the assessment, development and implementation of World Bank financed projects where appropriate.	(I) Project components will be thoroughly screened to ensure that they are covered by and meet the requirements of ESS and Government laws and regulations. (II) E&S risks and Impacts have been identified in the ESIA based on surveys and consultations with primary stakeholders including communities and implementing agency (III) The ESIA will be disclosed both in the BLPA and Bank's websites.
ESS-2 Labor-and- Working- Conditions	Promote safety and health at work. Promote the fair treatment, non-discrimination, and equal opportunity of project workers. Protect project workers, with particular emphasis on vulnerable workers. Prevent the use of all forms of forced labor and child labor.	Requirements for the Borrower to prepare and adopt labor management procedures. Provisions on the treatment of direct, contracted, community, and primary supply workers, and government civil servants. Requirements on terms and conditions of work, non-discrimination, equal opportunity, and workers organizations. Provisions on child labor and forced labor.	Project will be hiring the following types of workers: (i) Direct workers will include the project managers and supervisors, who are employees of BLPA; ii) All the work force deployed by the Contractors and the Project Management Consultant (for all packages) under the BLPA will be deemed to be contracted workers.
ESS-3 Resource- Efficiency-and- Pollution- Prevention-and- Management	Promote the sustainable use of resources, including energy, water, and raw materials. Avoid or minimize adverse impacts on human health and the environment caused by pollution from project activities. Avoid or minimize project-related emissions of short and long-lived climate pollutants. Avoid or minimize generation of hazardous and non-hazardous waste.	Requires an estimate of gross greenhouse gas emissions resulting from project (unless minor), where technically and financially feasible. Requirements on management of wastes, chemical and hazardous materials, and contains provisions to address historical pollution. ESS-3 refers to national law and Good International Industry Practice, in the first instance the World Bank Groups' EHSGs.	Concerning Resource Efficiency, the project preparation and the ESIA process identified feasible measures for efficient (a) energy use; (b) water usage and management to minimize water usage during construction,
ESS-4 Community- Health-and- Safety	Anticipate or avoid adverse impacts on the health and safety of project-affected communities during project life cycle from	Requirements on infrastructure, considering safety and climate change, and applying the concept of universal access, where technically and financially feasible.	Use of vibratory equipment, construction debris handling and disposal etc. during construction; ii) likelihood of direct exposure to increased construction related traffic

⁸ Annex A provides a detailed description of the ESS of the WB.

ACCELERATING TRANSPORT & TRADE CONNECTIVITY IN EASTERN SOUTH ASIA (ACCESS) - BANGLADESH PHASE-1[AS PART OF A MULTIPHASE PROGRAMMATIC APPROACH [MPA]]

World Bank ESS Policy, Standards, Directive	Objectives	Requirements	Relevance to the sub- project/project and Actions to be taken
	routine and non-routine circumstances. Promote quality, safety, and climate change considerations in infrastructure design and construction, including dams. Avoid or minimize community exposure to project-related traffic and road safety risks, diseases and hazardous materials. Have in place effective measures to address emergency events. Ensure that safeguarding personnel and property is carried out to avoid or minimize risks to the project-affected communities.	Requirements on traffic and road safety, including road safety assessments and monitoring. Addresses risks arising from impacts on provisioning and regulating ecosystem service. Measures to avoid or minimize the risk of water-related, communicable, and noncommunicable diseases. Requirements to assess risks associated with security personnel, and review and report unlawful and abusive acts to relevant authorities.	and equipment sensitive receptors such as schools, religious place, health centre/hospitals; iii) dust levels from earthworks, noise and emission level from traffic congestion and idling of vehicles; and iv) influx of migrant workers could potentially cause local discomfort or potential conflicts including risks of SEA-SH with the local community. BLPA may use direct or contracted workers to provide security to safeguard its personnel and property. When doing so it will assess the risks posed by the arrangements to those inside and outside the project site.
ESS-5 Land- Acquisition- Restrictions-on- Land-Use-and- Involuntary- Resettlement	Avoid or minimize involuntary resettlement by exploring project design alternatives. Avoid forced eviction. Mitigate unavoidable adverse impacts from land acquisition or restrictions on land use by providing compensation at replacement cost and assisting displaced persons in their efforts to improve, or at least restore, livelihoods and living standards to predisplacement levels or to levels prevailing prior to the beginning of project implementation, whichever is higher.	Applies to permanent or temporary physical and economic displacement resulting from different types of land acquisition and restrictions on access. Does not apply to voluntary market transactions, except where these affects third parties. Provides criteria for "voluntary" land donations, sale of community land, and parties obtaining income from illegal rentals. Prohibits forced eviction (removal against the will of affected people, without legal and other protection including all applicable procedures and principles in ESS5). Requires that acquisition of land and assets is initiated only after payment of compensation and resettlement has occurred.	Relevant as project will cause land acquisition and displacement. Project will prepare RAP.
ESS-6 Biodiversity- Conservation and Sustainable Management of Living Natural Resources	Protect and conserve biodiversity and habitats. Apply the mitigation hierarchy and the precautionary approach in the design and implementation of projects that could impact biodiversity. To promote the sustainable management of living natural resources.	Requirements for projects affecting areas that are legally protected designated for protection or regionally/internationally recognized to be of high biodiversity value. The requirements for sustainable management of living natural resources, including primary production and harvesting, distinguish between small-scale and commercial activities.	These issues have been addressed in the ESIA. A detailed guideline has been given in the ESIA preparation section. [The section on Biological Environment 'Chapter 4.4' covers all the aspects related to ESS6].
ESS-7 Indigenous- Peoples/ Historically Underserved	Ensure that the development process fosters full respect for affected parties' human rights, dignity, aspirations, identity, culture, and	Applies when the Indigenous Peoples are present or have a collective attachment to the land, whether they are affected positively or negatively and	Not relevant as during survey, no IP is identified.

World Bank ESS Policy, Standards, Directive	Objectives	Requirements	Relevance to the sub- project/project and Actions to be taken
Traditional Local Communities	natural resource-based livelihoods. Promote sustainable development benefits and opportunities in an accessible, culturally appropriate	regardless of economic, political or social vulnerability.	
ESS-8 Cultural- Heritage	Protect cultural heritage from the adverse impacts of project activities and support its preservation— Address cultural heritage as an integral aspect of sustainable development. Promote meaningful consultation with stakeholders regarding cultural heritage. Promote the equitable sharing of benefits from the use of cultural heritage.	Requires a chance finds procedure to be established. Recognition of the need to ensure peoples' continued access to culturally important sites and the need for confidentiality when revealing information about cultural heritage assets that would compromise or jeopardize their safety or integrity. Requirement for fair and equitable sharing of benefits from commercial use of cultural resources. Provisions of archaeological sites and material-built heritage, natural features with cultural significance, and moveable cultural heritage.	The project area does not have any ancient monuments and/or archaeological site(s), protected based on the preliminary assessment. However, in the detailed design stage it will be investigated in detail and will try to avoid the sites, if any is found. i) If they (antiques/cultural heritage) are found, they need to be relocated, and provisions must be made in the RAP. (ii) Chance find procedures will be incorporated in the ESMP, and chance find clauses will also be incorporated in work contracts requiring contractors to stop construction.
ESS-9 Financial- Intermediaries	Sets out how Financial Intermediaries (FI) will assess	Not relevant as there is no financial intermediary involved.	Not relevant as there is no financial intermediary involved.
ESS-10 Stakeholder- Engagement- and- Information- Disclosure	Establish a systematic approach to stakeholder engagement that helps Borrowers identify stakeholders and maintain a constructive relationship with them. Assess stakeholder interest and support for the project and enable stakeholders' views to be considered in project design.	Requires stakeholder engagement throughout the project life cycle, and preparation and implementation of a Stakeholder Engagement Plan (SEP). Requires early identification of stakeholders, both project-affected parties and other interested parties, and clarification on how effective engagement takes place.	Relevant as the project will involve a wide variety of stakeholders during its project cycle including Police Department that are associated with activities under other components of the project such as Road Safety. The project will ensure: I) Relevant stakeholders for the project are properly identified. II) Stakeholders have been consulted during the preparation of the SEP. (III) Stakeholders' engagement plan has been prepared to follow during the implementation of the project.

2.3 World Bank Group Environmental, Health and Safety Guidelines

- 71. The Environmental, Health and Safety (EHS) Guidelines of the World Bank Group (WBG) 2008 contain performance levels and measures that are achievable in new facilities at reasonable costs using existing technologies. The EHS guidelines have been organized into four major categories: (a) Environment, (b) Occupational Health & Safety, (c) Community Health & Safety and (d) Construction & Decommissioning. All the stakeholders of the project (particularly the client BLPA and the contractor) can follow the general approach (illustrated in the IFC General EHS guidelines) to the management of EHS issues at the facility or Project level.
- 72. When host country regulations differ from the levels and measures presented in the EHS Guidelines, projects are expected to achieve whichever is more stringent. If less stringent levels or measures than those provided in these EHS Guidelines are appropriate, in view of specific project

circumstances, a full and detailed justification for any proposed alternatives is needed as part of the site-specific environmental assessment.

2.4 Gap Analysis of World Bank Requirements and National Laws

73. As part of the E&S capacity assessment of IAs, a gap analysis between WB's ESSs and GoB Regulations was performed. The gap analysis revealed that Bangladesh's ES risk assessment and management system for development projects is open-ended and does not cover all the World Bank ESF's ES Standards. The ECA/ECR also does not define the scope of the ESIA study (or the IEE), leaving that to the ESIA preparation to determine through initial assessment/screening.

Table 2.2: Gaps between GoB Laws and World Bank ESSs, and minimization

WB ESF Standard	Gaps in GoB policies and Acts	Equivalent National Environmental Policy and Regulation	Gap Minimization
ESS1: Assessment and Management of Environmental and Social Impacts and Risks	(i) EIA study screening and scoping do not guarantee to cover of all ESS standards in the assessment. (ii) EIA study does not advocate to include both the environment and social impacts at same scale, but the ESF does. (iii) The stakeholder engagement during the conduct of the EIA is limited and the EIA report is not disclosed. (iv) The EIA system in Bangladesh does not require analysis of alternatives. (v) There is no associated facilities for the project.	Environmental Conservation Rules, 1997	ESIA has suggested following the ESS1 requirements, given in the relevant sections of Environmental Management Procedures. This ESIA's scoping is conducted to address WB ESSs in addition to GoB requirements. The basic principle of ESF which is the mitigation hierarchy (avoid, minimize, mitigate, offset) is considered in this ESIA and also in the project design.
ESS2: Labor and Working Conditions	(i) The Labor Act does not specifically require that development be assessed and reviewed in terms of labor and working conditions including OHS requirements before approval. (ii) The Labor Act does not require development projects to prepare Labor Management Plans/Procedure or OHS Plan.	Bangladesh Labor Act, 2006 (amended in 2013, 2015 and 2018) and Bangladesh Labour Rules, 2015.	An OHS plan including traffic safety for the workers should be developed during the project implementation. Guideline for developing Site Specific Management plans including OHS, LMP has been included in this ESIA.
ESS3: Resource Efficiency and Pollution Prevention and Management	Existing energy and water conservation policies, laws and regulations do not require development projects to assess resource efficiency issues and incorporate them into their ES risk management plans.	 Environment Conservation Act (ECA) 1995 Noise Pollution Rules (2006) 	ESS3 covers all pollution aspects as well, including water, air, dust, noise, etc which are the major environmental aspects for pollution. The WB EHS guideline contain the performance levels and measures that are normally acceptable to the World Bank Group
ESS4: Community Health and Safety	Covered under ESIA but the systems do not provide clear requirements for the development project and implementation. Health issues are within the purview of MHFW, but it is currently not involved in project preparation and oversight.	 Noise Pollution Rules (2006) Environment Conservation Rules 1997 	Guideline for Community Health Safety will be addressed in LMP and SEA/SH/Gender Action Plan.
ESS5: Land Acquisition, Land Use Restriction and	Bangladesh: ARIPA (i) does not require RAP preparation in the case of non-titled entities.	 The Land Acquisition/ Requisition of Immovable Property Ordinance, 1982 Act 	A RPF is prepared which will be followed in the project. There will be site specific RAPs as well and both RPF and RAPs will be

WB ESF Standard	Gaps in GoB policies and Acts	Equivalent National Environmental Policy and Regulation	Gap Minimization
Involuntary Resettlement	(ii) does not provide compensation or assistance to those who do not have formal legal claim to the land; (iii) does not provide transitional allowances for restoration of livelihoods for informal settlers; (iv) relies on cash compensation, no developmental objectives; (v) no provision to give special attention to the vulnerable groups (vi) valuation of lost asset is not based on "replacement cost' standard		consistent with the ESS5 requirements.
ESS6: Biodiversity Conservation and Sustainable Management of Living Natural Resources	No equivalent requirements on: (i) the application of hierarchy of measures; (ii) the preparation of Biodiversity Management Plan; (iii) differentiated measures on types of habitats; (iii) conducting due diligence on primary suppliers.	Biodiversity Conservation Act- 2017 National Land use policy, 2001 National Agriculture Policy, 1999.	These issues have been addressed in the ESIA. Detailed guideline has been given in ESMP preparation section. Besides, site specific management plans will be prepared for each subproject/activity. The section on Biological Environment 'Chapter 4.4' covers all the aspects related to ESS6. Biodiversity section of this ESIA is prepared to cover all ESS6 aspects
ESS7: Indigenous People	No equivalent requirements on: (i) coverage of IP impacts in the ESIA; (ii) special treatment or differentiated approach to IPs and vulnerable groups; (iii) conduct of FPIC; (iv) development of IP Plan.	Chattogram Hill Tract (CHT) Accord (1997)	No SEC has been identified during the ESIA preparation stage and ESS7 is not relevant to this project.
ESS8: Cultural Heritage	No equivalent requirements on: (i) the application of hierarchy of measures; (ii) the development of Cultural Heritage Management Plan; (iii) the development and adoption of project-specific Chance Find Procedures; and (iv) the engagement of cultural heritage experts.	National Culture Policies 2006 and Antiques Act 1968	Detailed guideline has been included in the ESMP section.
ESS9: Financial Intermediaries	Not applicable to country system.		N/A
ESS10: Stakeholder Engagement and Information Disclosure	The ECA/ECR does not specifically require consultation, but the ESIA guidelines issued by DOE and other agencies recommend public consultations during scoping and the preparation of the ESIA.	Right to Information Act, 2009	Guideline for stakeholder's engagement has been provided in this ESIA and a standalone SEP is also prepared for the Project which will be followed all through the project's life cycle.

3 Natural and Socio-Economic Features of the Sub-project Area

3.1 General

74. Data was collected from secondary sources like BBS 2011, BWDB, BMD, WB Climate change portal, etc., for the macro-environmental setting like climate (temperature, rainfall, humidity, and wind speed), physiography, geology, etc.

3.2 Sub-project Influence Area

75. As the overall risk categorization of the both sub-projects are 'substantial' for Environmental and "high" for social, the AOI for the overall sub-project is considered as 1 km area around the proposed land port facilities for primary data collection. In addition, for more intensive study, the area is considered a 5 km buffer zone. Within this buffer zone it was anticipated that the whole area comprises of many markets, educational institutions, religious institutions, etc. The area is always busy for frequent traffic movements, loading and unloading activities and other activities hence noise generation may be expected.

3.3 Physical Environment

3.3.1 Climate

- 76. Bangladesh can be divided into seven (07) climactic sub-zones based on differences in a range of factors, including rainfall, temperature, evapotranspiration, and local seasonality (Rashid, 1991). Both sub-project areas fall in the Western Part of the Southern Region.
- 77. In the sub-project location, the extremes of the zones to the north are somewhat tempered in the south-west zone. Rainfall varies from 1,500 mm to 1,800 mm. The mean highest possible summer temperature is less than 35 $^{\circ}$ C. Dewfall is more severe than in the western zone.
- 78. As the nearest weather station to the Benapole sub-project area is Jashore and Bhomra Land Port area is Satkhira, climate data of 33 years has been collected from the weather station.

3.3.1.1 Temperature

79. In Jashore Region, the temperature varies between 39.34°C and 35.59°C during the monsoon (April/May to September/October). The highest



Figure 0-1: Climatic Zone of sub-project AOI

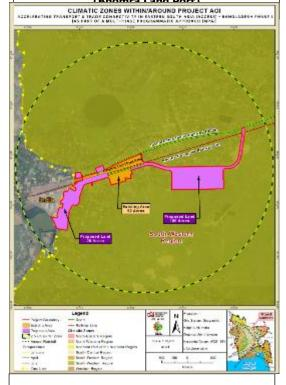


Figure 3-2: Climatic Zone of sub-project AOI (Benapole Land Port)

temperature is felt during May when the temperature may be as high as 39.34°C. On the other hand, the temperature drops below 9°C in winter which occurs primarily in December and January to November and February. The variation of maximum, average and minimum temperature of Jashore station is shown in Figure 3-3 that can depict the temperature of the study area.

80. In the case of Satkhira Region, the temperature varies between 28°C and 38°C during the monsoon, The temperature falls below 10°C in winter that is spread over December and January and may well include November and February. The highest temperature is felt during May when the temperature may be as high as 43°C. Figure 3-4 shows the variation of maximum, average and minimum temperature of Rangpur station that can represent the temperature of the study area.

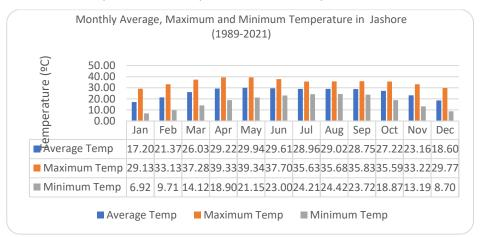


Figure 3-3: Variation of Monthly Surface Air Temperature of Jashore Station (Ref: Bangladesh Meteorological Department)

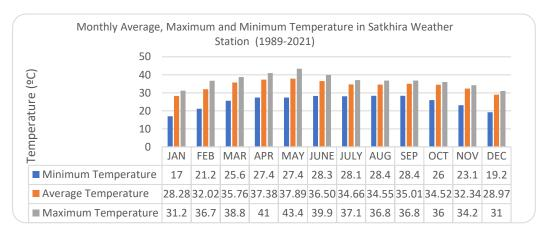


Figure 3-4: Variation of Monthly Surface Air Temperature of Satkhira Station (Ref: BMD)

3.3.1.2 **Rainfall**

81. Figure 3-5 The rainfall data obtained from the Jashore weather station shows that the highest rainfall occurs in July and the lowest in December during winter. From the figure the highest average recorded rainfall was 378.03 mm in July. The lowest average recorded rainfall was found in December, which was 7.19 mm.

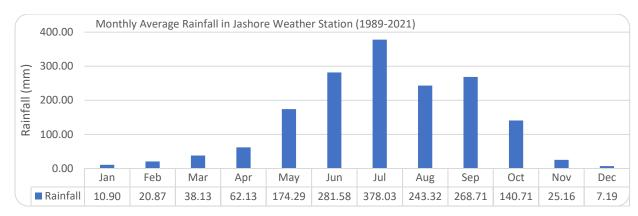


Figure 3-5: Average of Total Monthly Rainfall in mm in Jashore Weather Station (Ref: Bangladesh Meteorological Department)

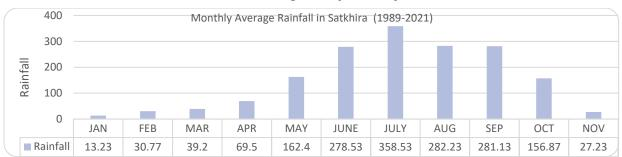


Figure 3-6: Average of Total Monthly Rainfall in mm in Satkhira Weather Station (Ref: BMD)

3.3.1.3 Wind Speed

82. Figure 3-7 shows the average wind speed from 1989 to 2021 at Jashore station. Wind speed in the study area represents seasonal variation between the dry season (October to January) and the monsoon season (April to August) in both stations. During October to January, the wind speed shows lower value. This season shows 4.67 to 5.14 knots wind speed and in the month of April to July the wind speed shows 6.27 to 8.2 knots in Jashore station.



Figure 3-7: Average Monthly Wind Speed of Jashore Weather Station (Ref: BMD)

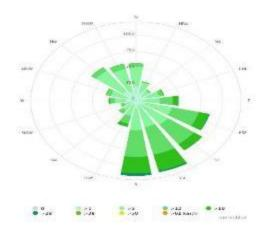


Figure 3-8: Average Monthly Wind Speed at Jashore Station (Ref: Meteoblue)

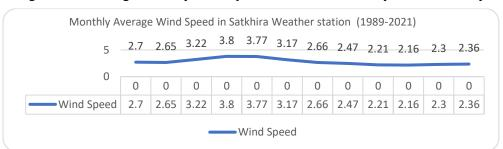


Figure 3-9: Average Monthly Wind Speed of Satkhira Weather Station (Ref: BMD)

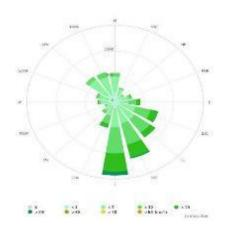


Figure 3-10: Average Monthly Wind Speed at Satkhira Station (Ref: Meteoblue)

3.3.1.4 Humidity

83. In the summer, humidity remains high but low in the winter. The statistical data of humidity at Jashore station from 1989 to 2021 shows that humidity in Jashore station peaks from May to October each year, ranging from 75.42 to 85.19 percent. During the winter months of February, March, and April, humidity in the Jashore Weather station drops by 69 percent. (See Figure 3-11).

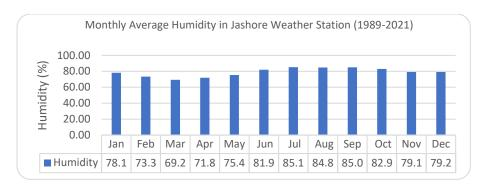


Figure 3-11: Average Monthly Relative Humidity (%) in Jashore Station (Ref: BMD)

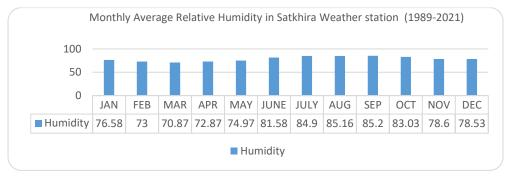


Figure 3-12: Average Monthly Relative Humidity (%) in Satkhira Station (Ref: BMD)

3.3.1.5 Climate Risks and Projections

84. Mean temperatures across Bangladesh are projected to increase between 1.4°C and 2.4°C by 2050 and 2100, respectively. This warming is expected to be more pronounced in the winter months (December-February). Average temperatures are expected to increase between 1°C and 2°C by 2100, with similar rates of warming projected to occur across the country. The details has been provided in the Annex K.



Figure 3-14: Physiographic unit within the project AOI (Bhomra

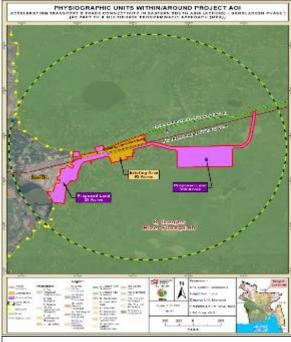


Figure 3-13: Physiographic unit within the project AOI (Benapole Land Port)

3.3.2 Physiography

85. The both sub-project areas are in Ganges Floodplain physiographic unit (Figure 3-13 and Figure 3-14). The Ganges channel is constantly shifting within its active floodplain, eroding, and depositing large areas of new char land each flood season, but it is less braided than that of the Brahmaputra-Jamuna. Ganges alluvium is calcareous when

deposited, but most basin clays and some older ridge soils have been decalcified and acidified in their upper layers.

86. Most of the proposed area for Bhomra land port is in the catchment area of Ichamati River. A canal is now dead located adjacent to the Bhomra land port. The Ichamati River is at the West side of the proposed port. The East side of the land is also low level. During monsoon season this low land goes under water. The study area lies mostly in the south-western part of the country and depends on the Ganges River for freshwater supply.

3.3.3 Hydrology

87. The Betna River and Naodanga Khal is situated within 1 km of the sub-projected Area (Figure 3-

15). The river originates in the northeastern section of Jashore and flows south near Sharsha upazila's Navaron. It flows into Khulna district after passing through the Kaloroa upazila of Stakhira district. The river is around 192 kilometres long and 125 metres wide on average.

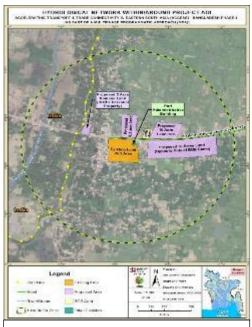


Figure 3-16: Hydrological Network within/around the sub project AOI (Bhomra Land Port)

88. On the banks of the Betna River, there are important towns such as Navaron. Ulshi, Shankarpur, Kalaroa, Benarpota, and Chapra. In the upstream from Navaron to Kalaroa water is being used for irrigation. The downstream is



Figure 3-15: Hydrological Network within/around the sub project AOI (Benapole Land Port)

navigable all year. Due to a lack of flow in the winter, salinity rises from Jashore to Shankarpur, causing agriculture to be affected. The Betna is under tidal influence. However, no updated data available to the

Bangladesh Water Development Board (BWDB) for Betna River. The Nodanga River originates from the Kodalia River in Haridashpur, Bongaon, India, and ends in the Ichamati River in Daulatpur, Bangladesh.

89. Ichamati river is located 3 km far from the Bhomra Land Port (AOI) (Figure 3-16), and majority of the river falls in India, thus, the sub-project has no direct impact on the river. As transboundary impacts are being considered in the study, hydrological analysis of Ichamati river is carried out. The hydrology of the Ichamati River, were collected from Hydrology Department of Bangladesh Water Development Board. The daily data were analyzed and the minimum, average and maximum value of each year identified and tabulated. The minimum, average and maximum water level is found -1.43 m (2016), 2.13 m (2007) and 4.07 (2006) respectively. The yearly minimum, average and maximum detail data with date are presented in Table 3.1.

Table 3.1: Hydrological Data of Ichamati River

RIVER NAME	Station ID	Station Name	Year	Av. Water Level (m)	Maximum Water Level(m)	Minimum Water Level(m)
Ichamati	SW128	Shakra	2006	2.452	4.07	- 1.17
Ichamati	SW128	Shakra	2007	2.13	2.88	- 1.37
Ichamati	SW128	Shakra	2008	2.56	3.35	- 1.7
Ichamati	SW128	Shakra	2009	-	-	-
Ichamati	SW128	Shakra	2010	2.75	3.45	- 1.37
Ichamati	SW128	Shakra	2011	2.78	3.40	- 1.4
Ichamati	SW128	Shakra	2012	2.90	3.44	- 1.23
Ichamati	SW128	Shakra	2013	2.897	3.30	- 1.18
Ichamati	SW128	Shakra	2014	2.791	3.37	- 1.36

Source: BWDB (Bangladesh Water Development Board)

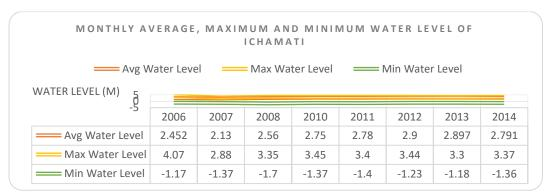


Figure 3-17: Monthly Average, Maximum and Minimum Water Level in Ichamati River (Ref: BWDB)

3.3.4 Geology & Soil

90. The Jashore and Satkhira region falls within the western part of the Ganges River floodplain, predominantly highland and medium high. The common soil types in this unit are the calcareous dark grey floodplain soils and calcareous brown floodplain soils.

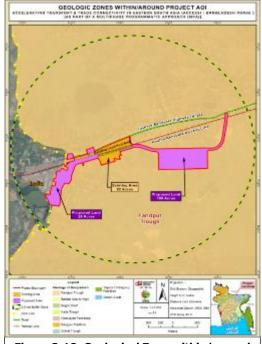


Figure 3-18: Geological Zone within/around sub project AOI (Jashore Region)

- 91. As the sub project area Benapole lies Jashore district at Khulna division, the soil types are predominantly dark grey floodplain soils and calcareous brown floodplain soils. The brown ridge soils have a low organic matter level, whereas the dark grey soils have a greater amount. The sub project area's soil is relatively heavy and has poor permeability.
- 92. The soil type at Satkhira Sadar Upazila near the study site is non-calcareous grey flood plain and acid sulphate soils. Texturally the soil of the sub-project site is silty loam. Sediments from early Ganges-

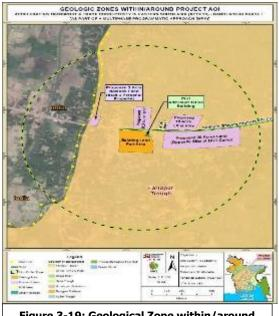


Figure 3-19: Geological Zone within/around project AOI (Bhomra Land Port)

Brahmaputra-Meghna River systems were deposited over the northern and eastern parts of the Bengal basin during Pleistocene period. The coastal belt of Khulna-Satkhira is within the Ganges delta. Detailed field test result is further discussed in soil quality section.

3.3.5 Topography and Seismicity

- 93. The study areas are in the south-west hydrological zone of the country, which is characterized by low/very low average elevations. Analysis using Digital Elevation Model (DEM) infers that the Reduced Levels (RLs) inside the Benapole and Bhomra Land port site vary from 1.80 to 2.60 m, PWD (from Mean Sea Level), with average RL of around 2.40 m, PWD. From the DEM it is found that around 65% lands of the areas have elevation between 1.8 to 2.1 m, PWD, whereas around 35% have elevations above 2.1 m, PWD.
- 94. Benapole is a land with mixed topography. From the map (Figure 3-21), the vegetation covers most of the Sub-project area. Then the Homestead and Commercial

area take places about 23% and 20%. And barren land covers 1% of the sub project area. The detailed land use type of Benapole is shown in figure 3-20.

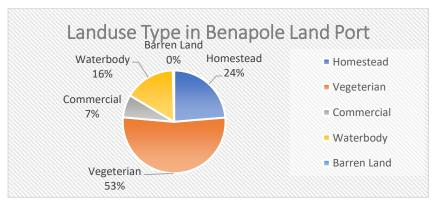


Figure 3-20: Land Use Type in Sub project Area

95. Based on the estimates, in total 100.68 acres of land will need to be acquired. Land acquisition will lead to loss of land for both title and non-title holders and cause disruption in income and livelihood streams for individuals and groups of people. In the 1 km buffer zone in the sub-project AOI agricultural land covers most of the land 309.108 acre. Homestead (108.786 acre), vegetation (183.43 acre) and commercial (65.87 acre) are the major existing land covers in the area.

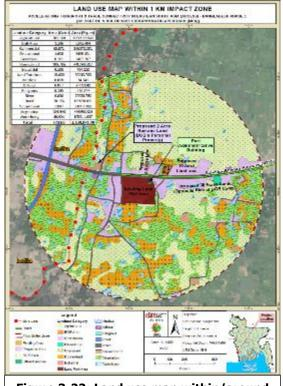


Figure 3-22: Land use map within/around sub project AOI (Bhomra Land Port)

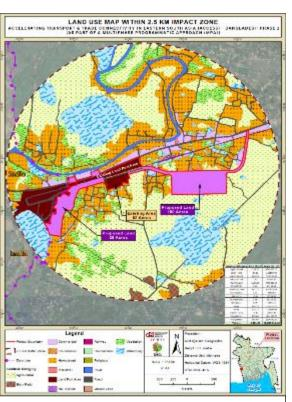


Figure 3-21: Land use map within/around sub project AOI (Benapole Land Port)

96. The sub-project area is located over the Indian Plate, which is moving north. As per the updated seismic design provisions of Bangladesh National Building Code, 2021 Benapole and Bhomra Land port site falls under Zone-I, which is considered as a seismically quiet zone, with Seismic Zone coefficient of 0.12, comprising the southwest portion of Bangladesh. Figure 3-23 and Figure 3-24 below show respectively the seismic location of Benapole and Bhomra Land port site.

97. However, due to the location of relevant plates, fault lines and hinge zones, Bangladesh itself is divided into four seismic zones based on the ranges of the seismic coefficient (note: the seismic coefficient is a measure of how strong an earthquake has the potential to be based on a combination of the mass of the plate and the seismic forces acting on it, as well as how frequently these quakes are likely to occur).

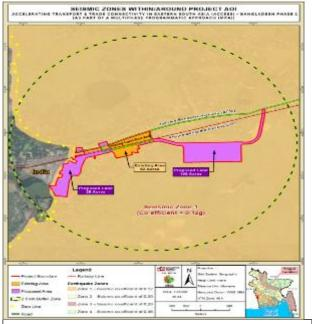


Figure 3-24 : Seismic Zone within/around project AOI (Benapole Land Port)

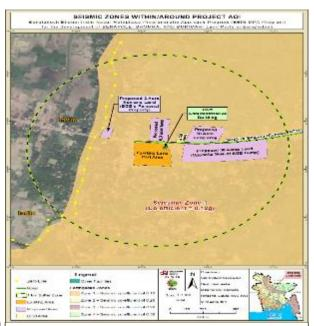


Figure 3-23: Seismic Zone within/around project AOI (Bhomra Land Port)

3.3.6 Environmental Quality Test

98. The existing environmental quality in the sub-project influence area serves as the basis for identifying, predicting, and evaluating the potential environmental impacts of the proposed sub-project interventions. The baseline environmental quality has been assessed through field studies during January and February 2022 within the impact zone and analysis of the information for various components of the environment, viz. air and noise, water, and soil.

3.3.6.1 Environmental Quality Test for Benapole Land Port

2.1.1.1.1 Air Quality

- 99. The Loading and unloading activities of different products, especially chemical substances, and heavy vehicles, produce severe noise and air pollution in the Benapole land port region of Jashore. The main air pollutants in the sub- project location are $PM_{2.5}$ and PM_{10} , SO_2 , NO_2 , Carbon Monoxide (CO), O_3 , Volatile Organic Carbon (VOC). Motor vehicles are the major source of PM pollution. Most of the PM pollutants (greater than 80%) come from diesel-run vehicles.
- 100. Heavy vehicle traffic, paved/unpaved roads, and the existing land port's loading / unloading yard are all sources of air pollution in this area. Accidents in Port yard can sometimes lead to extreme situations.
- 101. The air quality monitoring was performed at selected locations (see Figure 3-26). Some photographs of air quality sampling are shown in Figure 3-25 and Annex F. All locations of air quality sampling are provided in the Annex. Results of the air quality monitoring are given in Table 3.2. Lab results are provided in the Annex D. Analysis of each measured parameter is given in the next paragraphs.



Figure 3-25: Air Quality Monitoring in the Sub Project Site (Benapole Land Port)

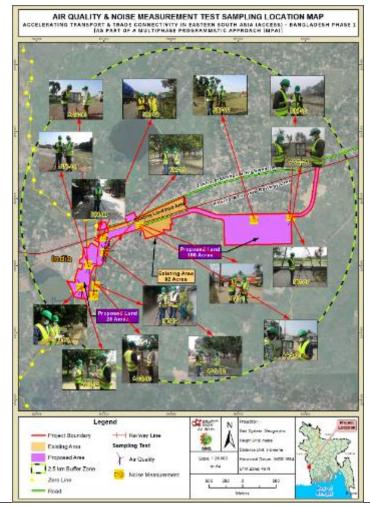


Figure 3-26: Environmental Quality Test Sample (Air Quality and Noise Measurement) Location Map (Benapole Land Port)

Table 3.2: Ambient quality test at the sub project location (Benapole Land Port)

		AAQ_01	AAQ_02	AAQ_03	AAQ_04	AAQ_05	AAQ_06					
Parameter	Unit	23.039333°N 88.890369°E	23.035920°N 88.885228°E	23.031384°N 88.883885°E	23.031226°N 88.881695°E	23.040277°N 88.912336°E	23.034249°N 88.882853°E	Bangladesh Standard **	WHO Standard***	Duration (hours)	Method of Analysis	
		Starting Point of (East Side)	Boro Anchra Aaam Bagan	In front of Brac School, Gatipara	Gatipara (West Side)	Purbo Bhavarber (East Side)	Near Taltola BGB Checkbost.					
PM _{2.5}	μg/m³	69.73	32.84	37.33	35.51	53.76	59.76	65	15	24	AEROQUAL Series 500 Particulate	
PM ₁₀	μg/m³	147.69	68.96	81.73	77.30	110.57	93.76	150	45	24	matter monitors Gravimetric	
SO ₂	μg/m³	85.77	57.37	45.38	37.15	51.57	67.61	80	40	24	AEROQUAL Series 500 SOx monitor	
NO _x	μg/m³	67.11	51.84	36.85	34.71	49.35	68.74	40	10	Annual	AEROQUAL Series 500 NOx monitor	
со	ppm	2	<1	<1	<1	1	2	5	4	8*	CO Meter	
O ₃	μg/m³	63.26	45.38	29.68	28.71	43.61	49.66	157	100	8*	AEROQUAL Series 500 O3 monitor	
voc	ppm	57.36	47.53	31.92	27.98	43.42	49.72	NYS	NYS	8*	AEROQUAL Series 500 VOC monitor	
Weath Conditi	ons	Sunny	Sunny	Sunny	Sunny	Cloudy	Sunny	-	-	-	-	

NYS – Not Yet Standardized

102. From the test result, it is seen that the PM_{2.5} exceeded the national standard in the starting point near 9 no terminal gate. It is due to the high movement of heavy vehicles in that area. The other parameters are within national standard for other locations. According to WHO standards, the PM_{2.5}, PM₁₀ were exceeded all locations. Additionally, SO_2 level surpassed the standards at all locations except in Gatipara West Side (AAQ_04). The NOx parameter exceeded the standard) in all locations. Other parameters are within standards as per WHO standards.

^{**} SRO NO. 255-LAW/2022(Bangladesh Air Pollution Control Rules, 2022)). https://mccibd.org/wp-content/uploads/2022/07/Air-Pollution-Control-Rules-2022.pdf

^{*} CO, TVOC & O3 concentrations and standards are 8 hours only

^{***} WHO. 2021. WHO global air quality guidelines

2.1.1.1.1 Noise Level Measurement

- 103. Noise Levels were measured at ten project influenced locations from 30 January 2022 to 06 February 2022 (Figure 3-27 and Annex F). Table 3.3 shows the results of the noise level monitoring at the sub project areas. Lab results are provided in the Annex D.
- 104. From the site visit at Benapole Land Port, the baseline noise level is high in some areas due to the high volume of traffic. Again, people's movement is high due to regular loading and unloading activities.




Figure 3-27: Noise Level Monitoring in the sub-Project Site (Benapole Land Port)

Table 3.3: Noise level measurement at the sub project location (Benapole Land Port)

Sample		GPS	Land Use	Day Ti	ime	Noise Level	Night	Time	Noise Level
ID	Sample Location	Location	Category	Start	End	(dBA) (LAeq)	Start	End	(dBA) (LAeq)
NM_01	Starting Point (East	23.039333°N	Mixed	11:30	12:30	69.58	09:00		61.50
	Side)	88.890369°E		pm	pm		pm	pm	
NM 02	Near Railgate BGB	26.037918°N	Mixed	02:30	03:30	67.89	10:45	11:45	56.80
14141_02	CheckPost	88.885063°E	IVIIAEG	pm	pm	07.83	pm	pm	30.80
NM 03	Boro Anchra Aaam	26.035920°N	Residential	4.00	5.00	46.23	10:00	11:00	41.22
14141_03	Bagan	88.885228°E	Residential	pm	pm	40.23	pm	pm	41.22
NM 04	In front of Brac School,	23.031384°N	Residential	10:20	11:20	50.62	09:30	10:30	40.31
INIVI_04	Gatipara, Benapole	88.883885°E	Residential	am	am	30.02	pm	pm	40.31
NINA OF	Gatipara (West Side)	23.031226°N	Residential	10:15	11:15	53.83	09:20	10:20	37.82
NM_05	Gatipara (West Side)	88.881695°E	Residefiliai	am	am	33.63	pm	pm	37.02
NM 06	Purbo Bhavarber	23.040277°N	Residential	10:45	11:45	62.96	09:15	10:15	49.82
INIVI_U6	(East Side)	88.912336°E	Residential	am	am	62.96	pm	pm	49.82
NINA OZ	Pacchim Bhavarber	23.040277°N	Residential	4.15	5.15	57.86	10.45	11.45	47.72
NM_07	(West Side)	88.912336°E	Residefillal	pm	pm	37.80	pm	pm	47.72
NM 08	Gatinara (East Sido)	23.030025°N	Mixed	3.40	4.40	59.28	9.00	10.00	46.82
INIVI_UO	Gatipara (East Side)	88.883579°E	iviixeu	pm	4.40	39.20	pm	pm	40.62

	Sample	Commissional Commission	GPS	Land Use	Day Time		Noise Level	Night Time		Noise Level (dBA)	
	ID	Sample Location	Location	Category	Start	End	(dBA) (LAeq)	Start	End	(UBA) (LAeq)	
Ī	NM 09	Bhavarber Moddo Para	23.039975°N	Residential	11.00	12.00	51.29	11.00	12.00	43.29	
	14141_03	bilavaluel Moudo Pala	88.906968°E	residential	am	pm	31.23	pm	am		
	NINA 10	Near Taltola BGB	23.034249°N	Commercial	10.00	11.00	65.93	9.20	10.20	53.04	
	NM_10	Checkpost (Gatipara)	88.882853°E	Commercial	am	am	05.93	pm	pm	33.04	

Notes:

- Land use category is based on the classification provided in the Noise Pollution Control Rules (2006)
- Shaded cell indicates noise levels in excess of Noise Pollution Control Rules ambient noise limits for a given land use area
- The sound level standards for commercial area are 70 at day and 60 at night.
- The sound level standards for mixed area are 60 at day and 50 at night.
- The sound level standards for residential area are 55 at day and 45 at night.
- Noise Level is the average noise recorded over the duration of the monitoring period
- According to WHO Standards, the sound level standards for commercial & industrial area are 70 at day and 60 at night
 and the sound level standards for residential area are 55 at day and 45 at night.

105. Among ten locations, four locations exceeded the national standard both during day and night for mixed and residential areas. The four locations are Staring point near 9 no terminal gate (NM_01), Railgate BGB Checkpost (NM_02), Purbo Bhavarber (NM_06) and Pacchim Bhavarber (NM_07). According to WHO Standards, the noise levels exceeded the standards in the nighttime near terminal gate (NM_01), day and nighttime in the Purbo Bhavarbar (NM_06) and Pacchim Bhavarber (NM_07). The heavy vehicles' movement near Terminal gate, Rail gate and BGB Check post are responsible for this noise exceedance. Whereas the higher traffic movement in Purbo and Pachim Bhavarber are the reason for the noise exceedance in the that area.

2.1.1.1.2 Water Quality

Surface Water Quality

106. There is only one river in the proposed area (Noadanga River). However, the river is inside the borders of India. Additionally, several ponds in the proposed area are mostly used for fish farming. Surface water quality has been assessed from four locations. One sample each from Bhoberbar and Gatipara, and two from Boro Anchra. All four (04) samples were collected from the ponds.

107. Results of the surface water tested at the sub project locations have been shown in Table 3.4. Lab results have been provided in the Annex D. Photographs have been provided in the Figure 3-28 and Annex F.



GROUND, SURFACE & SOIL TEST SAMPLING LOCATION MAP

ACCREMATING TRANSPORT & TRADE CONHECTIVITY IN FASTERN SOUTH ASIA LACCESSO - SAM BLADESH PHASE I.

JAN PART OF A VICTORIAN PROGRAMMATIC APPLICACY (VFA)

TOTAL

Legend

Dropole Boardary

Enables Area

Proposed Anax

Proposed Anax

Proposed Anax

Sol Trace

So

Figure 3-28: Surface water tested at the sub project location (Benapole Land Port)

Figure 3-29: Environmental Quality Test Sample (Ground Water, Surface Water, Soil Test) Location Map (Benapole Land Port)

Table 3.4: Surface water quality test at the sub project location (Benapole Land Port)

Parameters	Unit	SW_01 23.040256°N , 88.907222°E Pond Water Bhavarber Moddo Para	SW_02 23.038329°N , 88.887831°E Pond Water Beside MP Market, Boro Anchra	SW_03 23.031385°N , 88.881496°E Pond Water Gatipara West Side	SW_04 23.037465°N , 88.886381°E Pond Water Boro Anchra	Standards for Inland Surface Water** (Best fishing practice)	Standards for Inland Surface Water** (for recreationa I use)	Analysis Method
pH*	-	8.08	8.33	8.10	10.21	6.5-8.5	6.5-8.5	
Temperature*	°C	22.16	21.95	22.33	27.5	20-30	NYS	
Electricity Conductivity*	μs/c m	394	377	321	236	NYS	NYS	
Salinity*	mg/l	156	174	163	216	NYS	NYS	Multimeter
Dissolved Oxygen (DO) *	mg/l	6.8	6.9	7.1	3.65	5 or more	5 or more	
Total Dissolved Solids (TDS)*	mg/l	283	267	231	339	1000	1000	
Oxidation- Reduction Potential (ORP)	mg/l	- 83.8	-97.57	-86.63	-202	NYS	NYS	
Biological Oxygen	mg/l	19	12	18	90	< 6	< 3	5 days incubation

Parameters	Unit	SW_01 23.040256°N , 88.907222°E Pond Water Bhavarber Moddo Para	SW_02 23.038329°N , 88.887831°E Pond Water Beside MP Market, Boro Anchra	SW_03 23.031385°N , 88.881496°E Pond Water Gatipara West Side	SW_04 23.037465°N , 88.886381°E Pond Water Boro Anchra	Standards for Inland Surface Water** (Best fishing practice)	Standards for Inland Surface Water** (for recreationa I use)	Analysis Method
Demand (BOD₅)								APHA/SM 5210B
Chemical Oxygen Demand (COD)	mg/l	93	47	74	350	50	10	APHA/SM 5220D
Iron (Fe)	mg/l	5.7	< 0.5	1.3	12.5	NYS		AAS
Chloride (Cl-)	mg/l	< 10	< 10	12.5	< 10	NYS		Titrimetric Method
PO ₄ ²⁻	mg/l	< 0.1	< 0.1	< 0.1	< 0.1	NYS	0.5	Photometri c Method
SO ₄ ²⁻	mg/l	12	14	13	78	400		Photometri c Method
Total Suspended Solids (TSS)	mg/l	230	48	57	226	NYS	NYS	APHA/SM 2540D
Hardness	mg/l	0.28	0.00	0.06	0.24	NYS	NYS	SM2340C
Turbidity	NTU	14.3	< 5	20.7	28.6	NYS	NYS	Nephelome tric
Oil & Grease	mg/l	< 0.5	< 0.5	< 0.5	< 0.5	NYS	NYS	With reference USEPA 1664

^{**}Standards for Inland Surface Water for best fishing practiced are followed by Environment Conservation Rules (ECR) '97

NYS-Not yet Standardized

108. Most of the surface water parameters are not yet standardized. From the test result, it is seen that the pH and DO is not within standards in Boro Anchra Pond. The pond was filled with households and other waste which is the reason for this exceedance. Again, the BOD₅ is exceedance for all locations. All the ponds were almost filled with the Algae which is grown due to dumping of organic waste in the pond. This Algae is reasonable for the higher level of BOD₅. The other parameters are within the national standards. The surface water is used for domestic purposes as well as fish cultivation. So, the standard for the inland surface water using for best fishing purposes is given in the table 3.4 as per ECR-23. However, they would be used in labor camps for cooking, bathing, handwashing etc. So, Standards for Inland Surface Water for recreational use are now newly added.

Groundwater Use and Quality

109. The groundwater samples were collected from three tube wells and one irrigation pump within the impacted area. One sample each from Boro Anchra and Gatipara, as well as two samples from Bhoberbar. In the survey, it was found that the water table is quite deep. Approximately 120 to 200 feet of water was extracted. There are no possibilities of shortages in water supply as there are multiple sources of water supply. However, rainwater harvesting facilities will be developed as per project scope. The result of the Ground water quality test is given in the Table 3.5. Lab results have been provided in the Annex D. The photographs have been provided in the Figure 3-30 and Annex F.

^{*}On site Test



Figure 3-30: Ground water tested at the sub project location (Benapole Land Port)

Table 3.5: Ground water test quality at the sub project location (Benapole Land Port)

		GW_01	GW_02	GW_03	GW_04			
		23.040402°N, 88.908661°E	23.039256°N 88.911737°E	23.038012°N 88.887295°E	23.031411°N 88.882028°E			
		Pump Water	Т	ube well Wate	er	Standards for	Analysis	
Parameters	Unit	Bhavarber Moddo Para	Purbo Bhavarber (East Side)	Near MP Market, Boro Anchra	Gatipara (West Side)	Potable Water **	Method	
		Depth: 200 Feet	Depth: 120 Feet	Depth: 120 Feet	Depth: 120 Feet			
pH*	-	7.43	7.58	7.40	7.54	6.5-8.5		
Temperature*	°C	25.16	23.72	23.11	23.94	20-30		
Electricity Conductivity*	μs/cm	212	254	273	323	NYS		
Salinity*	mg/l	38.32	59. 4 8	47.28	67.75	NYS	Multimeter	
Total Dissolved Solids (TDS)*	mg/l	121	74	117	154	1000		
Oxidation-Reduction Potential (ORP) *	mg/l	-47.1	-58.9	-47.9	-56.4	NYS		
Arsenic	mg/l	< 0.02	< 0.02	< 0.02	< 0.02	0.05	AAS	
Iron (Fe)	mg/l	3.4	4.0	11.9	2.3	0.3-1	AAS	
Chloride (Cl ⁻)	mg/l	< 10	< 10	< 10	< 10	150-600	Titrimetric	
PO ₄ ²⁻	mg/l	0.42	0.27	0.29	0.21	6.0	Photometric Method	
NO ₃ -	mg/l	< 5	< 5	< 5	< 5	10.0	APHA/SM 4500N-C	
Manganese	mg/l	0.2	0.1	0.8	0.2	0.1	AAS	
Total Coliform	mg/l	0	0	0	0	0	NATNA	
Fecal Coliform	mg/l	0	0	0	0	0	MFM	
Color	Hazan	< 5	< 5	< 5	< 5	15	ISO 7887 Method B	
Odor	mg/l	Odourless	Odourless	Odourless	Odourless	NYS	APHA/SM 2150	

^{**}Standards for Potable Water is followed by Environment Conservation Rules (ECR) '97

^{*}On site Test

NYS-Not Yet Standardized

110. From the test result, it is seen that the Iron parameter exceeded the national standards in all tube wells and pump wells. Manganese also exceeded the standard in almost every location except in Purbo Bhavarber. A study shows that the amount of manganese in ground water in Jashore and its surrounding areas is quite high (Chakraborty et al., 2022)⁹. The findings demonstrate the validity of this statement. There is no possibility of shortages in water supply as there are multiple sources of water supply. However, rainwater harvesting facilities will be developed as per project scope.

2.1.1.1.3 Soil Quality

111. Benapole falls with Ganges River floodplain where calcareous dark grey floodplain and calcareous brown floodplain soils are common. For physiochemical properties, a total of four soil samples were collected from the proposed sub-project area and tested. Figure 3-31 and Annex F shows the collection of soil samples at the sub project boundary. The table 4.6 shows the soil quality result of the sub project area and Lab results have been provided in the Annex D.



Figure 3-31: Soil Samples collected at the sub project location (Benapole Land Port)

Table 3.6: Soil quality test at the sub project location (Benapole Land Port)

		BNP_SL_01	BNP_SL_02	BNP_SL_03	BNP_SL_04		
Parameter	Unit	Gatipara Aam Bagan	Purbo Bhavarber	Boro Anchra	Bhavarber Moddo Para	Dutch/OSPAR Standards	
		23.033263°N 23.040390°N 88.882185°E 88.912088°E		23.034855°N 88.885252°E	23.040256°N 88.907222°E	(2004)	
рН	-	7.0	7.9	7.4	8.1	NYS	
Sulphate	mg/kg	249	621	472	498	NYS	
Nitrate	mg/kg	< 5	< 5	< 5	< 5	NYS	
Total Iron	mg/kg	21468	27699	22016	39178	NYS	
Total Manganese	mg/kg	203	251	251	322	NYS	
Total Lead	mg/kg	9	13	10	17	85	
Total Zinc	mg/kg	46	63	52	90	140	
Total Potassium	mg/kg	2559	4395	4396	4882	NYS	

^{**}Dutch Standards for Soil, Soil Reference Value, 2004;

_

^{*}NYS-Not Yet Standardized

⁹ Chakraborty, T., Ghosh, G., Ghosh, P., Jahan, I., Zaman, S., Islam, M., Hossain, M., Habib, A., Biswas, B., Sultana, N. and Khan, A., 2022. Arsenic, iron, and manganese in groundwater and its associated human health risk assessment in the rural area of Jashore, Bangladesh. Journal of Water and Health, 20(6), pp.888-902.

112. There is no Bangladesh regulation/standard for soil parameters. In the absence of local country standards, the environmental consultant's practice is to use the globally recognized 'Dutch Ministry of Public Housing, Land-Use and Environmental Guidelines - Soil and Groundwater Standards' to assess soil quality and determine the need for any remedial action. Parameters analyzed in soil quality were observed below the standards limit as per Dutch/OSPAR Standards (2004), whereas most parameters are not yet standardized.

3.3.6.2 Environmental Quality Test for Bhomra Land Port

2.1.1.1.4 Ambient Air Quality

113. The main air pollutants in the Lakshmidari village are $PM_{2.5}$ and PM_{10} , SO_2 , NO_2 , Carbon Monoxide (CO), O_3 , Volatile Organic Carbon (VOC). High movements of heavy vehicles and the load and unloading activities of imported stones are the major source of PM pollution. Most of the PM pollutants (greater than 80%) come from diesel-run vehicles.



Figure 3-32: Activity causing dust pollution in Bhomra Land port

114. The air quality monitoring was performed at selected locations (see Figure 3-33). Some of locations of air quality sampling are shown in Figure 3-33 and Annex F. Other locations are provided in the Annex. Results of the air quality monitoring are given in Table 3.7. Lab results have been provided in the Annex D. Analysis of each measured parameter is given in the next paragraphs.



Figure 3-33: Air Quality Monitoring in the Sub-project Site (Bhomra Land Port)

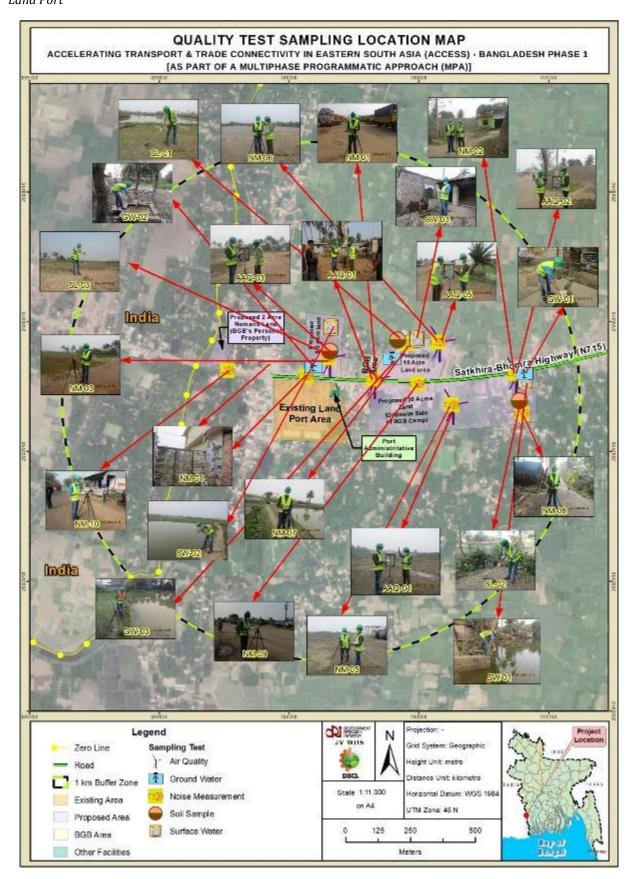


Figure 3-34: Environmental Quality Test Sample Location Map (Bhomra Land Port)

Table 3.7: Ambient air quality test at the sub-project location (Bhomra Land Port) Land Port

Parame ter	Unit	AAQ_01 22.66893 6°N 88.953248°E Beside BGB Camp	8°N 38.958547°E	AAQ_03 26.669707°N 88.95157 6°E Lakshmidari Bazar Area- West side	AAQ_04 26.668011°N 88.95616 5°E Near C&F Agent Association	AAQ_05 26.67019 3°N 88.955699°E Lakshmid ari bazar- East side	Banglad esh Standard **	WHO Standard ***	Duratio n (hours)	Method of Analysis
PM _{2.5}	μg/ m³	56.2	57.59	43.77	35.41	35.37	65	15	24	AEROQU AL Series 500
PM ₁₀	μg/ m³	105.32	120.29	88.94	73.73	70.77	150	45	24	Particula te matter monitors Gravimet ric
SO ₂	μg/ m³	65.3	62.15	35.73	41.55	29.39	80	40	24	AEROQU AL Series 500 SOx monitor
NO _x	μg/ m³	49.65	37.39	39.43	43.66	36.33	40	10	Annual	AEROQU AL Series 500 NOx monitor
со	ppm	2	<2	<1	<1	<1	5	4	8 *	CO Meter
O ₃	μg/ m³	38.93	37.35	38.75	36.73	37.44	157	100	8*	AEROQU AL Series 500 O3 monitor
VOC	ppm	48.93	51.72	32.71	41.52	44.81	NYS	NYS	8*	AEROQU AL Series 500 VOC monitor
Weath Condition	-	Sunny	Sunny	Cloudy	Cloudy	Sunny	-	-	-	-

NYS - Not Yet Standardized

From the result of Ambient Air quality for Bhomra Land Port, it is found that all the measuring parameters are within national standard according to the Environment Conservation Rule, 1997. However, according to the WHO standard, the PM_{2.5}, PM₁₀, NO_x were exceeded the standard level in all locations and SO₂ is exceeded in the all locations except from the Lakshmidari Bazar Area-West side (AAQ 03) and Lakshmidari Bazar-East side (AAQ 05). For AAQ-1, NOx also exceeds the national and WHO standards. The heavy vehicle movement and the worst road condition are the reason for exceeding the air quality standard.

2.1.1.1.5 Noise Level Measurement

- Noise Level Measurement was analyzed at ten sub-project influenced locations from 20 January 2022 to 26 January 2022 (Figure 3-35 and Annex F). Results of the noise level monitored at the sub-project locations have been shown in Table 3.8. Lab results have been provided in the Annex D.
- From the site visit at Bhomra Land Port, the baseline noise level is expected to be high because of heavy traffic 117. movement.

^{**} SRO NO. 255-LAW/2022(Bangladesh Air Pollution Control Rules, 2022)). https://mccibd.org/wp-content/uploads/2022/07/Air-Pollution-Control-Rules-2022.pdf

^{*} CO, TVOC & O3 concentrations and standards are 8 hours only

^{***} WHO. 2021. WHO global air quality guidelines

Land Port





NM_01_Beside BGB Camp, Bhomra





NM_02_Near Sub-Director's Office, Bhomra





NM_03_Lakshmidari Bazar Area-West side, Bhomra

Figure 3-35: Noise Level Monitoring in the Sub-project Site (Bhomra Land Port)
Table 3.8: Noise level measurement at the sub-project location (Bhomra Land Port)

Sample ID	Sample Location	GPS Location	Land Use Category	Day Time		Noise Level (dBA) (LAeq)	Nig	httime	Noise Level (dBA) (LAeq)	
				Start	End	(LAeq)	Start	Start		
NM 01	Beside BGB Camp	22.688936°N	Commercial	11:00	12:00	59.2	09:45	10:45	48.78	
14141_01	beside bob camp	88.953248°E	Commercial	am	pm	39.2	pm	pm	40.76	
NINA OO	Near Sub-Director's	22.669078°N	Commercial	10:40	11:40	FF 0	10:20	11:20	48.80	
NM_02	Office	88.958541°E	Commercial	am	am	55.9	Pm	Pm	48.80	
NINA OO	Lakshmidari Bazar	22.669707°N	Desidential	10:57	11:57	F1 2	09:10	10:10	40.15	
NM_03	Area-West side	88.951570°E	Residential	am	am	51.2	Pm	Pm	40.15	
NINA OA	Infront of 2nd gate	22.669076°N	01:16 02:16		62.3	10:15	11:15	41.02		
NM_04	of Land port	88.950726°E	Commercial	pm	pm	02.3	pm	pm	41.02	
NINA OF	Near C&F Agent	22.668011°N	Camana anaial	10:05	11:05	50.2	10:08	11:08	47.6	
NM_05	Association	88.956165°E	Commercial	am	am	50.3	pm	pm	47.6	
NINA OC	Lakshmidari bazar-	22.670193°N	Desidential	09:50	10:50	46.2	09:15	10:15	20.5	
NM_06	East side	88.955699°E	Residential	am	am	46.3	Pm	Pm	39.5	
NIN4 07	La kalana i dani NA i dalla	22.670162°N	Desidential	11:15	12:15	40.1	10:20	11:20	25.4	
NM_07	Lakshmidari Middle	88.954514°E	Residential	am	pm	48.1	Pm	Pm	35.1	
NINA OO	Dhamara Dumha Dama	22.667680°N	Desidential	10:05	11:05	F2 F	09:03	10:03	27.5	
NM_08	Bhomra Purba Para	88.958818°E	Residential	am	am	53.5	Pm	Pm	37.5	
NINA OC	Infront of Near C&F	22.668764°N	Commoraist	11:20	12:20	60.7	09:14	10:14	FO 1	
NM_09	Agent Association	88.954891°E	Commercial	am	pm	60.7	Pm	Pm	50.1	
NINA 10	DCD Chasknost	22.669308°N	Mixed Area	10:10	11:10	09:15 10:15		10:15	45.4	
NM_10	BGB Checkpost	88.947779°E	Mixed Area	am	am	56.5	pm	pm	45.4	

Notes:

- Land use category is based on the classification provided in the Noise Pollution Control Rules (2006)
- Shaded cell indicates noise levels in excess of Noise Pollution Control Rules ambient noise limits for a given land use area
- The sound level standards for commercial area are 70 at day and 60 at night.
- The sound level standards for mixed area are 60 at day and 50 at night.
- The sound level standards for residential area are 55 at day and 45 at night.
- Noise Level is the average noise recorded over the duration of the monitoring period
- According to WHO Standards, the sound level standards for commercial & industrial area are 70 at day and 60 at night and the sound level standards for residential area are 55 at day and 45 at night.

Environmental and Social Impact Assessment (ESIA) for the Development of Benapole and Bhomra

1.4.8d Portrom the test results, it is seen that the Noise Level result is within the national standard for all locations in Bhomra Land port.

2.1.1.1.6 Water Quality

Surface Water Quality

119. Most of the water bodies contain the minimum amount of water during the dry season and get water in rainy season. People use the water for various purposes from the canal and ponds for washing, bathing, and irrigation. Surface water quality has been assessed from three (03) locations. Three samples were taken from the existing ponds. On the East side there is a pond 870m far from the proposed area, another one is in the North side 280 m at distance and the other one is in the North-eastern side 450 m away from the proposed area.

120. Results of the surface water tested at the sub-project locations have been shown in Table 3.9. Lab results have been provided in the Annex D. Photographs have been provided in the Figure 3-36 and Annex F.




Figure 3-36: Surface water tested at the sub-project location (Bhomra Land Port)

Table 3.9: Surface water quality test at the sub-project location (Bhomra Land Port)

Parameters	Unit	SW_01 22.668807°N, 88.958930°E Pond Water, Bhomra Purba Para	SW_02 22.670770°N, 88.951664°E Pond Water, Lakshmidari village	SW_03 22.670309°N, 88.954888°E Pond Water, Lakshmidari village (East side)	Standards for Inland Surface Water** (Best fishing practice)	Standards for Inland Surface Water** (for recreational use)	Analysis Method
рН*	-	8.98	8.18	8.4	6.5-8.5	6.5-8.5	Multimeter
Temperature	°C	21.9	22.6	22.2	20-30	NYS	Multimeter
Electricity Conductivity	μs/cm	14.44	14.21	14.38	NYS	NYS	Multimeter
Salinity	mg/l	8.5	8.36	8.37	NYS	NYS	Multimeter
Disolved Oxygen (DO)	mg/l	3.4	8.2	7.5	5 or more	5 or more	DO Meter
Total Dissolved Solids (TDS)*	mg/l	9.50	9.36	9.45	NYS	1000	Multimeter
Oxidation- Reduction Potential (ORP)	mg/l	- 132.5	-141.4	-100.9	NYS	NYS	Multimeter
Biological Oxygen Demand (BOD ₅)	mg/l	11	14	13	<6	<3	5 days incubation APHA/SM 5210B

Environmental and Social Impact Assessment (ESIA) for the Development of Benapole and Bhomra

		SW_01	SW_02	SW_03	Standards	Standards for Inland		
Parameters	Unit	22.668807°N, 88.958930°E	22.670770°N, 88.951664°E	22.670309°N, 88.954888°E	for Inland Surface	Surface Water**	Analysis Method	
		Pond Water, Bhomra Purba Para	Pond Water, Lakshmidari village	Pond Water, Lakshmidari village (East side)	Water** (Best fishing practice)	(for recreational use)		
Chemical Oxygen Demand (COD)	mg/l	42	77	52	NYS	10	APHA/SM 5220D	
Iron (Fe)	mg/l	0.32	5.3	2.6	NYS	NYS	AAS	
Chloride (Cl ⁻)	mg/l	15.0	12.5	12.5	NYS	NYS	Titrimetric Method	
PO ₄ ²⁻	mg/l	0.43	0.22	0.39	NYS	0.5	Photometric Method	
SO ₄ ²⁻	mg/l	22	24	45	NYS	NYS	Photometric Method	
Total Suspended Solids (TSS)	mg/l	59	308	73	NYS	NYS	APHA/SM 2540D	
Hardness	mg/l	0.20	2.32	0.63	NYS	NYS	SM2340C	
Turbidity	NTU	6.18	25.1	49.5	NYS	NYS	Nephelometric	
Oil & Grease	mg/l	<0.5	<0.5	<0.5	NYS	NYS	With reference USEPA 1664	

^{**}Standards for Inland Surface Water for best fishing practiced are followed by Environment Conservation Rules (ECR) '97

121. Most of the surface water parameters are not yet standardized. From the test result, it is seen that the pH parameter is not within standard in Bhomra Purba Para Pond. Again, the BOD parameter has increased from standard for all locations.

Ground Water Quality

122. The geophysical conditions very often affect the availability, quality, and accessibility to safe drinking water. Bhomra union under sadar upazila of Satkhira district is situated on the southwest coast. Villages are in the active tidal zones and cyclones and tidal surges affect the locality. Ground water samples were collected from three (03) tube wells within the sub-project influenced area (Figure 3-37 and Annex F). One from east side of the proposed sub-project and another from north side very close to the proposed sub-project and other one from north-east part. Lab results have been provided in the Annex D.



Figure 3-37: Ground water tested at the sub-project location (Bhomra Land Port)

^{*}On site Test

NYS-Not yet Standardized

GW 01 GW 02 GW 03 22.669057°N, 22.669389°N 22.669629°N 88.958888°E 88.950992°E 88.953934°E Tube well Tube well Tube well Water Water Water **Standards Analysis Bhomra Purba** Lakshmidari **Near BGB** Unit for Potable **Parameters** Para Bazar Camp Method Water** Established **Established Fstablished** 2019 2014 2017 Depth: 150 Depth: 600 Depth: 50 Feet Feet Feet pH* 7.44 Multimeter 7.22 8.65 6.5-8.5 ° Celsius 22.5 **Temperature** 24.8 26.5 20-30 Multimeter Electricity 14.23 13.6 365 NYS Multimeter Conductivity Salinity mg/l 8.37 7.99 174 NYS Multimeter **Total Dissolved** 9.38 8.98 230 1000 Multimeter mg/l Solids (TDS)* Oxidation-**Reduction Potential** mg/l 48 -50.2 -84.2 NYS Multimeter (ORP) Arsenic mg/l < 0.02 < 0.02 < 0.02 0.05 AAS Iron (Fe) mg/l < 0.5 < 0.5 0.5 0.3-1 AAS 150-600 Chloride (Cl-) mg/l 30 25 25 Titrimetric Photometric PO₄²⁻ mg/l < 0.1 < 0.1 < 0.1 6.0 Method APHA/SM NO₃mg/l <5 <5 <5 5.0 4500N-C Manganese mg/l 0.2 0.3 0.5 0.1 **AAS Total Coliform** 0 0 0 0 MFM mg/l

mg/l

mg/l

mg/l

0

<5

Odorless

Color

Odor

Fecal Coliform

123. From the test result, it is seen that the pH parameter of the GW_03 which is collected from the Near BGB camp exceeded the national standards. Moreover, the Manganese parameter also exceeded the national standards for all locations. A research investigation 10 conducted by Rahman and colleagues in 2021 reveals elevated levels of manganese in the groundwater within and around the Satkhira region. The outcomes of the study confirm the accuracy of this assertion. In Bangladesh, a defined standard for groundwater quality is currently unavailable. The Tube wells, from where samples were collected, serve present drinking water needs and are anticipated for use even in the future construction activities. Considering this, we have referenced the potable drinking standards specified in ECR-23 for the purpose of comparing our results.

0

<5

Odorless

0

<5

Odorless

0

5

NYS

MFM ISO 7887

2150

Method B APHA/SM

Soil Quality

124. The general soil types of the AOI predominantly include the Calcareous Alluvium, Calcareous Dark Grey floodplain soils and Calcareous Brown Floodplain soils. Calcareous Alluvium Soils are stratified or raw alluvium

^{**}Standards for Potable Water is followed by Environment Conservation Rules (ECR) '97

^{*}On site Test

NYS-Not Yet Standardized

¹⁰ Rahman, Md.A. et al. (2021) Manganese in potable water of nine districts, Bangladesh: Human health risk [Preprint]. doi:10.21203/rs.3.rs-219919/v1.

throughout or below the cultivated. Three (03) soil samples were collected from proposed sub-project area and tested physio-chemical properties of the soil. Figure 3-38 and Annex F shows the collection of soil samples at the sub-project boundary. The Table 3.11 shows the soil quality of the sub-project area. Lab results have been provided in the Annex D.



Figure 3-38: Soil Samples collected at the sub-project location (Bhomra Land Port)

125. In general, most of the topsoil is acidic and sub-soils are neutral to slightly alkaline. The soil of the project and surrounding area are alkaline. General fertility level is moderate to high with low organic matter content.

Table 3.11: Soil quality test at the sub-project location (Bhomra Land Port)

Parameter	Unit	SL_01 22.670290°N 88.954171°E Lakshmidari middle side	SL_02 22.668124°N 88.958704°E Bhomra purba para	SL_03 22.669932°N 88.951625°E Lakshmidari West side	Dutch/OSPAR Standards (2004)
рН	-	8.2	8.2	7.8	NYS
Sulphate	mg/kg	1171	597	748	NYS
Nitrate	mg/kg	<5	<5	<5	NYS
Total Iron	mg/kg	28819	24076	31849	NYS
Total Manganese	mg/kg	360	342	384	NYS
Total Lead	mg/kg	10	10	10	85
Total Zinc	mg/kg	52	54	69	140
Total Potasium	mg/kg	3051	3996	6189	NYS

^{**}Dutch Standards for Soil, Soil Reference Value, 2004;

126. Bangladesh has no soil parameter regulation or standard. The environmental consultant's practice is to evaluate soil quality and determine whether any corrective action is necessary using the internationally recognized "Dutch Ministry of Public Housing, Land-Use and Environmental Guidelines - Soil and Groundwater Standards" in the absence of local country standards. While most parameters are still not standardized, those in the soil quality analysis were seen to be below the standards limit.

^{*}NYS-Not Yet Standardized

3.3.6.3.1 Flood

- 127. In the southwest region, rain-fed flooding and waterlogging is the most prevalent. This kind of flood also occurs in the flood plains where natural drainage systems have been disturbed either due to human interferences or due to gradual decay of the natural drainage system. Waterlogging is a serious problem along coastal rivers, where the adjoining lands are mostly impoldered.
- 128. Saline tidal floodplain has a transitional physiography, which is in the administrative district of Satkhira, Khulna, Bagerhat, Jhalokathi and Borguna. It has a low ridge and basin relief, crossed by innumerable tidal rivers and creeks.
- 129. The coastal area of Bay of Bengal is about 125 km to the south respectively from the Land Port and Bhomra Land Port sub-project site. road level elevation is 2.6 m above mean sea level year flood level is found as 2.42m msl as per visit and Survey of Bangladesh Data and 4.07m as data. The difference of highest-level data is

3.3.6.3.2 Cyclones and Storm Surges in

- 130. Tropical cyclones from the Bay of Bengal accompanied by storm surges are one of the major the coastal regions in Bangladesh. The high number is since cyclones are always associated with storm sometimes with surge heights of even more than example, the 1876 cyclone had a surge height of in 1970 the height was 9.11 m.
- 131. Observing the tracks of different cyclones the country in the last decade, the country's portion has been classified into three risk zones high risk zone, risk zone, and wind risk zone. The

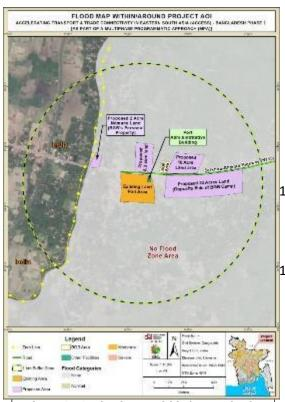


Figure 3.40; Flood Map within/ around subproject corridor (Bhomra Land Port)

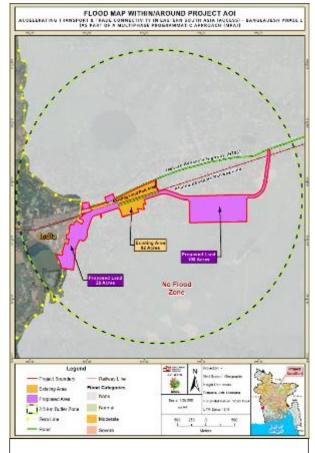


Figure 3.39: Flood Map within/ around sub project corridor (Benapole Land Port)

160 km and Benapole The current (msl). A 10physical per BWDB 1.65m.

study area

disasters in of casualties surges, 9m. For 13.6 m and

affecting southward namely, study area falls in the wind risk zone which possesses some

vulnerability due to the strong winds, and surge heights associated with cyclones.

- 132. According to recent field observations, the Benapole and Bhomra land port locations did not sustain any significant damage during recent cyclonic occurrences such as Sidr (2007), Aila (2009), and Amphan (2021).
- 133. The occurrence of both a frontal and mesoscale flash flood pattern and the entrainment of tropical moisture from western Bay of Bengal (BoB) combined to produce the heavy rainfall over a two-day period from May 26-27. An extensive area with storm totals of 25 to 50 mm rainfall stretched from southwest Bangladesh into south-eastern Nepal and Bhutan, with isolated pockets in excess of 50mm. In the end, Cyclone Aila was the cause of 190 deaths, affecting more than 3.9 million people across the 11 coastal districts, disrupting their livelihoods, and destroying infrastructure.

the

Forest

Land port Area. The

the delta

on the Bay

impact on

largest

Bhomra

affected

local

Environmental and Social Impact Assessment (ESIA) for the Development of Benapole and Bhomra

However, no death has been occurred in the and Benapole land sub project area according to people. But most of the people's property was during this Cyclone.

3.3.7 Ecological Critical Area

134. The nearest ECA Sundarban Reserved around 85 kilometers away from the Benapole area and 56 km distance from Bhomra Land Port Sundarbans mangrove forest is one of the such forests in the world (140,000 ha), lies on of the Ganges, Brahmaputra, and Meghna rivers of Bengal. Thus, the sub-projects have no Sundarban.



Figure 3.41: Ecological Critical Area/ around sub project corridor (Benapole Land Port)

Biological Environment

3.4.1 Bio-Ecological Zone

135. Bangladesh's ecosystems can be divided into two categories: (i) land-based ecosystems and (ii) aquatic ecosystems. Forest and hill ecosystems, agro-ecosystems, and homestead ecosystems are examples of land-based

ECOLOGICALLY CRITICAL AREAS WITHIN/ARGUND PROJECT AUI

Berginder Discussion of Security and Secu

Figure 3.42: Ecological Critical Area/ around subproject AOI (Bhomra Land Port)

ecosystems, whereas seasonal and perennial wetlands, rivers, lakes, coastal mangroves, coastal mudflats and chars, and marine ecosystems are examples of aquatic ecosystems.

136. Each of the ecosystems has many sub-units with distinct characteristics as well. Bangladesh was divided into twenty-five bio-ecological zones by the IUCN in 2002. The sub project areas within the Khulna division fall into Ganges floodplain. The Ganges floodplain is made up of the Ganges' active floodplain and the meander floodplain adjacent to it. The latter is mostly made up of a flat terrain with ridges, basins, and old channels. The Ganges floodplain most of the districts of Rajshahi, Natore, Pabna, entire Kushtia, Rajbari, Faridpur, Meherpur, Chuadanga, Jhenaidaha, Magura, parts of

are:

faunal

Service

derive

faunal

species

Nature -

project

(macro

habitats

present

project

compiled

Environmental and Social Impact Assessment (ESIA) for the Development of Benapole and Bhomra Land Mantikganj, Narayanganj, Munshiganj, Shariatpur, Madaripur, Barisal, Gopalganj, Narail, Khulna, Bagerhat, Satkhira, and most of Jashore.

3.4.2 Biodiversity of Flora and Fauna

137. The main objectives of flora and fauna survey

- Secondary data on the status of floral and components and habitats is collected and from interested parties such as the Forest Provide others. quantitative and information on different floral and faunal components: using statistical analysis and diversity indices.
- Identification and listing of floral and species of conservation significant (rare, endangered and threatened - RET and endemic species in accordance with International Union of Conservation for IUCN RED List/ MoEFCC) if any in the Sub-
- Assess the status of floral components and micro flora) of perennial aquatic (lake, reservoirs/dams, and rivers) in the Sub-project AOI (Including the subsite) adopting standard techniques.

3.4.2.1 Flora

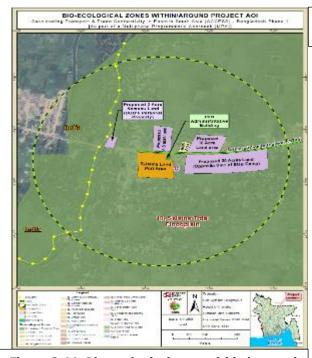


Figure 3.44: Bio-ecological zone within/ around sub project corridor (Bhomra Land Port)

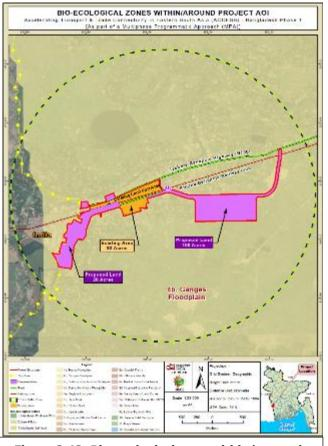


Figure 3.43: Bio-ecological zone within/ around sub project corridor (Benapole Land Post)

Since the sub-project region is wholly and intensively rural, much of the natural ecosystem remains quite intact. Herbs, shrubs, and trees are among the many types of vegetation. The sub-project is not likely to have a negative impact on terrestrial flora because the activities associated with it are substantially the same as what has occurred in the area over the last few decades.

The ecological survey was conducted in two ways; i) Transect walk along the sub-project corridor ii) Quadrate method in sample basis.

Quadrats

A total of 4 grids (size: 50 m × 50 m) were selected to study floral composition. A total of 2 days was spent in the field. Observation started early in the morning and ended in the late afternoon each day (0600 hr. – 1800 hr.). Unidentified vegetation species were collected (either seed, flower, or leaf) for later identification.

141. Micro level approach involved mainly the field based primary data collection on different components of the sub-project objectives/scope of work using well established and accepted ecological methods in different habitats identified within the Sub-project AOI. The field data collection mainly included biodiversity status assessment of different life forms of floral elements such as trees, shrubs, climbers, herbs, and grass (Figure 3-45 and Figure 3-46)

Environmental and Social Impact Assessment (ESIA) for the Development of Benapole and Bhomra

Land Port



Figure 3-45: Vegetation Survey using Quadrates method in Benapole Land Port (AOI)
Figure 3-46: Vegetation Survey using Quadrates method in Bomra Land Port (AOI)

Transect Walk

142. Alongside Transect line and gridding methods, surveyors preformed transect walking to randomly identify floral species. These random transect walks were done in-between the quadrate exercises. See Figure 3-47 and Figure 3-48 for photos.



Figure 3-47: Transect walk along Benapole Sub Project location



Figure 3-48: Transect walk along Bhomra Sub-project location

1.48d PorQuantitative Plant surveys were conducted in two habitats to enumerate the vegetation occurring within the Sub-project AOI. These are discussed below. The region is highly diversified in terms of vegetation. The quadrates include Homestead, roadside, riverine/aquatic vegetation, and agricultural vegetation. From the Survey analysis, Akashmoni and Mango are the most dominant tree species in the Benapole sub project area and Mahogony has been found to be the most dominant tree species in the Bhomra sub-project location.

Table 3.12: Detail quadrat information for floral survey

S/N	Location	Types of Habitats					
Benapo	Benapole Land Port						
1	Gatipara, Un: Benapole; Up: Sharsha; Dist: Jashore	Roadside, Homestead					
2	Garipara Aaam Bagan, Gatipara, Un: Benapole; Up: Sharsha; Dist: Jashore	Homestead					
3	Boro Anchra, Un: Benapole; Up: Sharsha; Dist: Jashore	Homestead					
Bhomra	Land Port						
1	Purba para, East side, Union: Bhomra, Upazilla: Satkhira Sadar District: Satkhira	Roadside, Homestead					
2	Bhomra Purba para, West side	Homestead, Social Forestry					

Homestead Plantation

144. A list of plants found at homesteads of the sub-project area is given in Table 3.12 and Table 3.14 as well as Figure 3.49.

Table 3.13: Common plants found in the backyards of homesteads of the Benapole Sub project area

Location Name	Local Name	English Name	Scientific name	Family	Uses/importance
	Aam	Mango	Mangifera indica	Anacardiaceae	Fruits, timber, fuel, furniture
	Narikel	Coconut	Cocos nucifera	Palmae	Fruits, drinks, fuel, fence, handicrafts
	Ataphal	Custard apple	Annona reticulata	Annonaceae	Fruits, timber
	Bel	Wood Apple	Aegle marmelos	Rutaceae	Fruits, herbal medicine
	Supari	Betel Nut	Areca catechu	Palmae	Fruits, fuel, pole, window rod
Boro Anchra	Kathal	Jackfruit	Artocarpus heterophyllus	Morasia	Fruits, timber, furniture, medicine
	Segun	Teak	Tectona grandis	Verbenaceae	Timber, furniture, medicine
	Baroi/Kul	Indian Jujube	Zizyphus mauritiana	Rhamnaceae	Fruit, agriculture tools, fuel
	Pepe	Papaya	Carica papaya	Caricaceae	Fruits
	Dumur	Cluster Fig	Ficus racemosa	Moraceae	Fruits, Medicine
	Krishna chura	Royal Poinciana	Delonix regia Rafin.	Caesalpinoideae	Timber
	Shimul	Malabar silk-cotton tree	Bombax ceiba	Bombacaceae	Medicine
	Kola Gach	Banana	Musa sapientum	Musaceae	Fruits
	Aam	Mango	Mangifera indica	Anacardiaceae	Fruits, timber, fuel, furniture
Bhabervar	Kathal	Jackfruit	Artocarpus heterophyllus	Morasia	Fruits, timber, furniture, medicine
	Narikel	Coconut	Cocos nucifera	Palmae	Fruits, drinks, fuel, fence, handicrafts
	Kola Gach	Banana	Musa sapientum	Musaceae	Fruits

Environmental and Social Impact Assessment (ESIA) for the Development of Benapole and Bhomra

Location Name	Local Name	English Name	Scientific name	Family	Uses/importance
	Tetul	Tamarind	Tamarindus indica	Leguminosae	Fruists, medicine, timber, fuel
	Tal gachh	Palmyra Palm	Borassus flabellifer	Palmae	Timber, Fruits, Furniture
	Baroi/Kul	Indian Jujube	Zizyphus mauritiana	Rhamnaceae	Fruit, agriculture tools, fuel

Source: Environmental Survey Team, Januray 2022

Table 3.14: Common plants found in the backyards of homesteads of the Bhomra sub-project area

Bengali/ Local name	English Name	Scientific name	Family	Uses/importance
Aam	Mango	Mangifera indica	Anacardiaceae	Fruits, timber, fuel, furniture
Amra	Hog Plum	Spondias pinnata	Anacardiaceae	Fruits, fuel
Boroi/Kul	Indian Jujube	Zizyphus mauritiana	Rhamnaceae	Fruit, agriculture tools, fuel
Bel	Wood Apple	Aegle marmelos	Rutaceae	Fruits, herbal medicine
Safeda	Sapodilla	Manilkara sapota	Sapotaceae	Fruits
Jalpai	Olive Tree	Elaeocarpus serratus	Elaeocarpaceae	Fruits, oil
Kamranga	Star Fruit	Averrhoa carambola	Averrhoaceae	Fruits, herbal medicine
Narikel	Coconut	Cocos nucifera	Palmae	Fruits, drinks, fuel, fenc handicrafts
Peyara	Guava	Psidium guajava	Myrtaceae	Fruits, jelly, fuel, tools
Supari	Betal Palm	Areca catechu	Palmae	Fruits, fuel, pole, window rod
Tetul	Tamarind	Tamarindus indica	Leguminosae	Fruits, medicine, timber, fuel
Tal	Palmyra Palm	Borassus flabellifer	Arecaceae	Fruits
Neem	Neem	Azadirachta indica	Meliaceae	Medicine, tools
Jam	Jam	Sambucus	Ericaceae	Fruits
Pepe	Papaya	Carica papaya	Caricaceae	Fruits
Sheem	Sheem	Vigna unguiculata	Fabaceae	Fruits, Leaves
Shishu	North Indian Rosewood	Dalbergia sissoo	Legumes	Timber
Jibon	Indian Charcoal Tree	Trema orientalis	Ulmaceae	Medicine, Timber
Kola	Banana	Musa acuminata	Musaceae	Fruit
Mahogoni	Mahogoni	Swietenia macrophylla	Meliaceae	Timber
Lebu	Key Lime	Citrus limon	Rutaceae	Fruit
German Lota	Bittervine	Mikania micrantha	Asteraceae	Medicine

Source: Environmental Survey Team, January and February 2022



Land Port



Figure 3-49: Commonly found homestead plants in the sub-project area (Source: Survey Team 2022)

Roadside Plantation

145. Terminalia arjuna (Akashmoni), Lannea coromandelica (Jiol), Delonix regia (Krishsachura), Tectona Grandis (Segun) etc. were found as most common roadside plantation in Benapole subproject location and Swietenia macrophylla (Mahogony), Dalbergia sissoo (Shisoo), Cocos nucifera (Narikel) etc. were found as most common roadside plantation in Bhomra subproject location (Figure 4.50). A list of homestead and roadside plats is presented in Table 3.15 and Table 3.16.




Figure 3-50: Commonly found roadside plants in the sub-project area (Source: Survey Team 2022)

Land Port Table 3.15: List of Roadside and Homestead plantation found in the Benapole sub-project area

Location Area	Scientific Name	Local Name	English	Types	Use	Indigenous	IUCN Red Book Status	Types of Species
Boro	Datura metel	Dutura	Stramonium		Flower			
Anchra	Mangifera indica	Aaam	Mango	Fruit bearing tree	Food	Indigenous	LC	Endemic
	Artocarpus heterophyllus	Khatal	Jackfruit	Fruit bearing tree	Food	Indigenous		Endemic
	Tectona Grandis	Segun	Teak	Woody tree	Timber	Exotic		Endemic
	Tamarindus indica	Tetul	Tamarind	Fruit bearing tree	Food			
	Manilkara sapota	Safeda	Sapodilla	Fruit bearing tree	Food			
	Piper nigrum	Pepe	Papaya	Fruit bearing tree	Vegetables			
	Ficus hispida,	Dumur	Egyptian fig tree	Fruit bearing tree	Food			
	Psidium guajava	Peyera	Guava	Fruit bearing tree	Food			
	Ziziphus zizyphus	Boroi	Jujube / Chinese date	Fruit bearing tree	Food	Indigenous	LC	Endemic
	Swietenia macrophylla	Mahagoni	Spanish Mahagoni	woody tree	Timber	Exotic	VU	Endemic
	Bombax ceiba	Shimul	cotton tree	Cotton Tree	Cotton	Exotic	LC	Endemic
-	Lannea coromandelica	Zigar	Indian Ash Tree	Medicinal	Medicinal	Exotic	LC	Endemic
	Moringa oleifera	Shojona	Drumstick tree			Indigenous	LC	Endemic
	Areca catechu	Supari	Areca Nut	Fruit bearing tree	Food			
Gatipara	Mangifera indica	Aaam	Mango	Fruit bearing tree	Food	Indigenous	LC	Endemic
·	Phoenix dactylifera	Khejur	Date palm	Fruit bearing tree	Food			
	Moringa oleifera	Shojona	Drumstick tree			Indigenous	LC	Endemic
	Areca catechu	Supari	Areca palm	Fruit bearing tree	Food			
	Ziziphus zizyphus	Boroi	Jujube / Chinese date	Fruit bearing tree	Food	Indigenous	LC	Endemic
	Bambusa vulgaris	Bash	Bamboo					
	Artocarpus heterophyllus	Khatal	Jackfruit	Fruit bearing tree	Food	Indigenous		Endemic
	Ficus benghalensis	Bhot Ghac	Banyan			Indigenous	LC	
Bhaberbar	Citrus maxima	Jambura	Pomelo	Fruit bearing tree	Food			
Bnaberbar	Malpighia coccigera	Khoya Gach	Dwarf holly	Fruit bearing tree				
	Acacia auriculiformis	Akashmoni	Earleaf acacia					
	Diospyros blancoi	Gaab Gach	Velvet apple/					
	Phoenix dactylifera	Khejur	Date palm	Fruit bearing tree	Food			
	Musa acuminata	Kola	Banana	Fruit bearing tree	Food	Indigenous	LC	Endemic

Source: Environmental Survey Team 2022

Land Port Table 3.16: List of Roadside and Homestead plantation found in the Bhomra sub-project area

Scientific Name	Local Name	English	Types	Use	Indigenous	IUCN Red Book Status	Types of Species
Ziziphus zizyphus	Boroi	Jujube / Chinese date	Fruit bearing tree	Fruit	Indigenous	LC	Endemic
Albizia lebbeck	Koroi	Lebbeck	Timber	Timber	Indigenous	LC	Endemic
Azadirachta indica	Neem	Neem	Medicinal	Medicinal	Indigenous	LC	Endemic
Cocos nucifera	Narikel	Coconut	Fruit bearing tree	Fruit	Indigenous	LC	Endemic
Lagenaria siceraria	Lau	Bottle gourd	Vegetables	Vegetables	Indigenous	LC	Endemic
Lablab Purpureas	Shim	Bean	Vegetables	Vegetables	Indigenous	LC	Endemic
Vigna mungo	Mashkalai	Black legume	Food	Food	Exotic	LC	Endemic
Musa acuminata	Kola	Banana	Fruit bearing tree	Fruit	Indigenous	LC	Endemic
Anaranthus oleraceus	Lal Shak	Red amaramth	Vegetables	Vegetables	Indigenous	LC	Endemic
Artocarpus heterophyllus	Khatal	Jackfruit	Fruit bearing tree	Fruit	Indigenous	LC	Endemic
Moringa oleifera	Shojne	Drumstick tree	Vegetable	Vegetables	Indigenous	LC	Endemic
Polyalthia Iongifolia	Devdharu	Monoon longifolium	Medicinal	Medicinal	Indigenous	LC	Non-Endemic
Mangifera indica	Aaam	Mango	Fruit bearing tree	Food	Indigenous	LC	Endemic
Swietenia macrophylla	Mahogony	Spanish Mahagoni	Timber	Timber	Exotic	VU	Endemic
Ficus benghalensis	Bot Ghac	Banyan	Timber		Indigenous	LC	
Delonix regia	Krishnachura	Royal poinciana	Flower and Timber	Timber	Indigenous	LC	Endemic
Leucas aspera	Dhulpi	Thumbai	Flower	Flower			Endemic

Source: Environmental Survey Team 2022

Assessment of Critical Habitat

146. Biodiversity surveys, consultation with stakeholders and biodiversity specialists, were undertaken as part of the ESIA. The following potential critical habitat features are known or likely to be present in the area:

Critically Endangered (CR) and/or Endangered (EN) species at global and/or national level

147. Biodiversity study and literature review uncovered record presence of some species included as Critically Endangered (CR) or Endangered (EN) species in Sub-project footprint or greater study area landscape. Therefore, Criterion 1 is applicable to the Sub-project site.

Endemic and/or restricted-range species

148. Biodiversity study and literature review did not cover the presence of species that include endemic and/or restricted-range species in sub-project footprint or study area landscape. Therefore, Criterion 2 is not applicable to the sub-project site.

^{*} Abbreviation: UC = Uncommon, VC = Very Common, C = Common, F = Few, O = Occasional, CR = Critically Endangered, EN = Endangered, Vu = Vulnerable, LC = Least Concern, DD = Data Deficient, M = Migratory, R = Resident, Bh = Bush, Op = Open place, Hh = Human habitation, Cl = Cultivated land, Tt = Tall tree, H = Hole, R = River, P = Pond, C = Canal, Dt = Ditch, We = Water edge.

149. Biodiversity study and literature review did not record presence of species that include migratory and/or congregator species or the habitat in Sub-project footprint or greater study area landscape. The sub-project is also not part of any global migration route. Therefore, Criterion 3 is not applicable to the sub-project site.

Highly threatened and/or unique ecosystems

150. The study did not observe any unique ecosystems in the Sub-project area. Therefore, Criterion 4 is not applicable to the Sub-project site.

Legally Protected and Internationally Recognized Areas

151. The sub-project location is not located within or adjacent to national level protected areas, regional protected area, or international protected area. It is however considered that the requirements in Paragraph 20 of the IFC PS6 (IFC, 2012a) are not applicable to the sub-projects.

Agricultural Land

- Most of the land in the sub-project belongs to agricultural land, in general. A variety of naturalized weeds also grow along with the crops. Agricultural lands are dominated with herbs like herbs like Lippa alba, Xanthium indicum, Alternanthera sesilis, Grangea sp., Dentalla repens, Eclipta alba, Lens esculenta etc. Sedges like Cyperus rotundus in Benapole Land Port AOI and Oryza sativa, Brassica oleracea, Brassica oleracea, Amaranthus cruentus in Bhomra Land port AOI.
- 153. Major crops of the region are paddy, betel leaf, betel nut, potato, wheat, jute, potato, banana, onion, rice, mustard, Cauliflower, Cabbage, ginger, and other vegetables in both sub-project areas.



Figure 3-51: Commonly found agricultural plants in the sub-project area (Source: Survey Team 2021)

3.4.2.2 Fauna

154. Faunal Studies were undertaken in the sub-project AOI by opportunistic search methods where habitats of the different faunal species were repeatedly visited twice to confirm their presence and usage of the habitats. Focus was given on the larger animals under threat of frequent urbanization and industrialization in the area. The target faunal species studied are Mammals, Avifauna, Reptiles and Amphibians. Cows, goats, dogs, cats, mules, are found in the study area during the visit. No wild fauna was found in Benapole and Bhomara AOI. From discussion with local people, it was learned that foxes are found in bushy areas, but none were spotted during the visit.

Environmental and Social Impact Assessment (ESIA) for the Development of Benapole and Bhomra

1.55d Por©row (Corvus splendens), House sparrow/Choroi, Avifauna like /Pigeon, Doyal (Magpie Ribbon), Sarosh/Eastern Great Egret (Ardea modesta), Duck (Anatidae anatinae)) are found in the Benapole AOI and Avifauna like Paira/Pigeon, Doyal (Magpie Ribbon), House sparrow/Choroi, Crow (Corvus splendens), Myna/Shalik, Shakun, Babui/Baya Weaver, Duck (Anatidae anatinae), are found in the Bhomra AOI. Apart from these, as per discussion with local people, few migratory birds also visit port site.



Figure 3-52: Commonly found fauna in the sub-project area (Source: Survey Team January and February 2022) Table 3.17: List of Fauna found in the sub-project AOI and their local IUCN status.

Scientific Name	Local Name	English Name	IUCN Redbook Status ¹¹ *	Habitat*					
Benapole Land Port									
Suncus murinus	Chika	Indian Musk Shrew	LC	Н					
Canis aureus Linnaeus	Pati Shial	Golden Jackal	LC	Op					
Vulpes bengalensis	Kheki	Indian Fox	VU	Hh, Op					
Callosciurus pygerythrus	Badami Kathbirali	Squirrel	LC	Н					
Bandicota bengalensis	Metho-indur	Lesser Bandicoot Rat	LC	Н					
Rattus rattus	Indur	Rat	LC	Н					
Cairina moschata	China Has	Muscovy Duck	LC	Hh					
Amphiesma stolatum	Dhora Shap	Buff Striped Keelback	LC	Н, Р					
Passer domesticus	Pati Chorui	House Sparrow	LC	Tt					
		Bhomra Land Port							
Suncus murinus	Chika	Indian Musk Shrew	LC	Hh					
Pteropus giganteus	Baro Badur	Indian Flying Fox	LC	Tt					
Cynopterus sphinx	Kola Badur	Greater Short-nosed Fruit Bat	LC	Hh					

¹¹ Red List of Bangladesh Volume 1, IUCN, International Union for Conservation of Nature Bangladesh Country Office 2015

Scientific Name	Local Name	English Name	IUCN Redbook Status ¹¹ *	Habitat*
Canis aureus Linnaeus	Pati Shial	Golden Jackal	LC	Ор
Prionailurus bengalensis	Chita Biral	Leopard Cat	NT	Bh
Herpestes edwardsi	Boro Beji	Indian Gray Mongoose	LC	Bh
Herpestes urva	Moucha Bejji	Crab-Eating Mongoose	NT	Bh
Viverra zibetha Linnaeus	Gondho golkul	Large Indian Civet	LC	Bh
Manis crassicaudata Gray	Indian Pangolin	Indian Pangolin	EN	Bh
Callosciurus pygerythrus	Badami Kathbirali	Squirrel	LC	Hh
Bandicota bengalensis	Metho-idur	Lesser Bandicoot Rat	LC	Hh

^{*} Abbreviation: UC = Uncommon, VC = Very Common, C = Common, F = Few, O = Occasional, CR = Critically Endangered, EN = Endangered, Vu = Vulnerable, LC = Least Concern, DD = Data Deficient, M = Migratory, R = Resident, Bh = Bush, Op = Open place, Hh = Human habitation, Cl = Cultivated land, Tt = Tall tree, H = Hole, R = River, P = Pond, C = Canal, Dt = Ditch, We = Water edge.

3.4.2.3 Fish Survey

- 156. The survey was conducted for four (04) consecutive days; two (02) days in the Bhomra Land port in the adjacent fish market and two (02) days in Bhoberbar, Gatipara and adjacent fish market. These four (04) days were spent on reconnaissance surveys and main survey purposes. Fishermen interviews were also conducted during surveys to understand their perceptions and thoughts of fishing techniques, availability of fish and correlation of fish catch with environment. Interviews also covered environmental considerations, e.g., changes in the environment over the last 30 years and its correlation with fish catch or migratory route.
- 157. Different types of fish species were observed during the field survey on the other during the visit of fish market and interviewed with fisherman. Some figures are shown in Figure 3-53 and Figure 3-54. A complete list of fisheries found in the sub-project area is listed in Table 3.18.



Figure 3-53: Fishing practice near Benapole Land Port Area; Upazilla: Sharsha; Dist: Jashore

158. According to the fisheries, most of the fisherman catches fish with fishing net around the Benapole Land Port. Some people are fishing with finishing rods during leisure time. In around the Bhomra Land port and Benapole Land port, the people cultivated fish in the pond. Some catches fish from Ichamati River with fishing rods. Both subproject people said that fish are not available as before in the Ichamati River in Benapole and Baor Khal near Bhomra Land port.







Figure 3-54: Fishing practice near Bhomra Land Port Area; village: Lakshmidari Un: Bhomra; Up:Satkhira;

Table 3.18: List of fisheries species found in the sub-project AOI and their local IUCN status

Family	Scientific Name	English Name	Local Name	IUCN Red Book Status ¹² *
	Bena	pole Land Port		
Amblycipitidae	Amblyceps mangois	Indian Torrent catfish	Shing	LC
Bagridae	Mystus tengara	Indian catfish	Tengra	LC
	Channa striata	Snakehead murrel	Shol	LC
	Channa punctata	Spotted snakehead	Taki	LC
Cichlidae	Oreochromis mossambicus	Mozambique tilapia	Tilapia	LC
Clupeidae	Tenualosa ilisha	Hilsa	Ilish	LC
Cyprinidae	Labeo bata	bata Labeo	Bata	LC
	Hypophthalmichthys molitrix	Silver carp	Silver carp	LC
	Ctenopharyngodon idella	Grass carp	Grass carp	LC
	Cirrhinus cirrhosus	white carp	Mrigal carp	NT
	Labeo catla	Indian carp	Katla	LC
	Labeo rohita	Ruhu	Rui	LC
	Puntius chola	Swamp barb	Puti	LC
	Amblypharyngodon microlepis	Indian Carplet	Mola	LC
		mra Land Port		
Ambassidae	Parambassis ranga	Indian glassy fish	Chanda	LC
Anabantidae	Anabas testudineus	Climbing perch	Koi	LC
Balitoridae	Lepidocephalichthys annandalei	Annandale loach	Gutum	VU
Bagridae	Mystus tengara	Indian catfish	Tengra	LC
	Sperata aor	long-whiskered catfish	Aair	VU
Channidae	Channa marulius	Great snakehead	Gojar	EN
	Channa striata	Snakehead murrel	Shol	LC
	Channa punctata	Spotted snakehead	Taki	LC
	Channa striata	Striped snakehead	Taki	LC
Cyprinidae	Labeo bata	bata Labeo	Bata	LC
	Ctenopharyngodon idella	Grass carp	Grass carp	
	Labeo calbasu	Orange-fin labeo	kali Baush	DD
	Labeo catla	Indian carp	Katla	LC
	Cyprinus carpio carpio	Common carp	Minar Carp	DD
	Puntius chola	Swamp barb	Puti	LC
	Labeo rohita	Ruhi	Rui	LC
	Puntius sarana	Olive barb	Sorputi	NT
	Hypophthalmichthys molitrix	Silver Carp	Silver Carp	

^{*} Abbreviation: UC = Uncommon, VC = Very Common, C = Common, F = Few, O = Occasional, CR = Critically Endangered, EN = Endangered, Vu = Vulnerable, LC = Least Concern, DD = Data Deficient, M = Migratory, R = Resident, Bh = Bush, Op = Open place, Hh = Human habitation, Cl = Cultivated land, Tt = Tall tree, H = Hole, R = River, P = Pond, C = Canal, Dt = Ditch, We = Water edge.



¹² Red List of Bangladesh Volume 5, IUCN, International Union for Conservation of Nature Bangladesh Country Office 2015

Environmental and Social Impact Assessment (ESIA) for the Development of Benapole and Bhomra

Land Port




Figure 3-55: Different types of fishes observed in the sub-project AOI

3.4.3 Farming Practice

159. In the study area, there are three cropping seasons in a year. They are Kharif-I, Kharif-II and Rabi seasons. The Kharif-I starts in March and ends in June. This season is characterized by the uncertainty of weather of alternating dry and wet spells. Vegetables, jute, and mustard crops are grown in this season in the area. The Kharif-II starts in July and ends in October. The Kharif-II season is characterized by wet and cloudy environment and heavy rainfall but uneven distribution, low solar radiation, high temperature and humidity.

- 160. According to local farmers, the main crops in Benapole Land Port AOI's are Paddy, potato, cabbage, red amaranth etc. The main fruits are Mango. Jackfruit, Date Palm, Guava, and banana in Benapole Land Port AOI's.
- 161. T. Aman rice's both local and HYV and some vegetables are grown in this season under rainfed condition in Bhomra Land Port AOI's. Farmers also provide supplementary irrigation to HYV T. Aman crops in an underwater stressed situation.

3.4.4 Protected Areas and Endangered Species & Red Book Species

- 162. The proposed areas are on barren land with standing crops, few trees, agricultural land, and vegetation growth of mainly shrubs and grasses. There are no archaeological sites, sensitive cultural or biodiversity receptors of international, national, state, or district importance including protected areas, key biodiversity areas, forest areas, sacred groves, or historical/cultural monuments around the identified proposed sites. The nearest ecologically critical area to the Project AOI is Sundarban, which is around 70 km far from the project location.
- 163. The names of locally threatened species were found from interviews with local people. The basis of this analysis was to identify the species that have been disappearing fast in last 20 years. No endangered floral species are reported. However, Few Endangered fauna and fisheries species were found according to the local people.

3.5 Socio-Economic Environment

3.5.1 Introduction

- 164. The socio-economic condition of the people living in the study area is described in this chapter. The primary data were collected using a range of RRA techniques including Key Informant Interview (KII), Focus Group Discussion (FGD), observation and public consultation. Moreover, relevant secondary information was compiled from the community series of the Population Census 2011 published by Bangladesh Bureau of Statistics (BBS). A separate census survey was conducted for the 376 sub-projects affected in Benapole Land Port and 251 sub-project affected households in Bhomra Land Port connection with the RAP preparation. The social questionnaire is given in the Annex C.
- 165. Some of the PAPs are vulnerable, such as women, less educated, differently able people and those unable to access the DC office to get legal documents, etc. They need support by BLPA to access the DC office to obtain documents and get compensation, etc.
- 166. Local language of the sub-project area is Bangla/Bengali. Bangla is spoken by all the people living in the sub-project surrounding area and it is the common language of communication.

167. Area of the Sharsha upazilla 1115 ha (BBS, 2011). The population density of Sharsha Upazila and of Jashore Sadar was 4247 and 14765 respectively. Sex Ratio of male/female was very close to 1.0 (1.023 in the Upazila, and 1.02 in Jashore Sadar).

Table 3.19: Area and Population of the Study Area

Reference Area	Area sq. km.	Area ha	НН	Population	Density	Female Population	Male population	Sex Ratio
Sharsha upazilla	11.15	1115	8563	36524	4247	18047	18477	1.023
Jashore sadar	14.72	260694	5983	217337	14765	101703	115634	1.02
Bangladesh	1480	148000	32.1	150	1,014	74.98	74.79	100.3
(Area, pop)		sq km	million	million		million	million	

168. The area of Bhomra Upazilla was 2,934 ha (BBS, 2001). Population density of Satkhira Sadar Upazila and of Bhomra UP was 1156 and 887 respectively and household size for the Upazila, UP varied from 4.22 to 4.35. Sex Ratio of male/female was very close to 1.0 (0.98 to 1.02 in the district, Upazila and UP but higher at 1.10 in village Lakshmidari). Details of population been mentioned in Table 3.20.

Table 3.20: Area and Population of the Study Area

Reference Area	Area acre	Area ha	нн	Population	Density	HH Size	Female Population	Male population	Sex Ratio
Satkhira district	943272	381891	469890	1,985,959	520	4.23	1,003,182	982,777	0.98
Satkhira Sadar Upazila	98490	39,874	109105	460,892	1,156	4.22	230,264	230,628	1.00
Bhomra UP	7248	2934	5983	26,020	887	4.35	12,915	13,105	1.02
Lakshmidari Village		-	707	3,034	-	4.29	1,444	1,590	1.10
Bangladesh (Area, pop)		148000 sq km	32.1 million	150 million	1,014	4.4	74.98 million	74.79 million	100.3

3.5.3 Housing Characteristics

3.5.3.1 Household Demography

A Social Survey was carried out in the sub-project intervention areas to create a profile of the socio-economic features of the communities. The survey team interviewed 376 households (HHs) in Benapole Land Port AOI and 251 households (HHs) in Bhomra Land Port AOI. In Benapole, the 376 sample households have 1591 members, consisting of 806 male and 785 female and in Bhoma, 251 sample households consist of 479 male and 528 female. The respondents from each household were selected based on whether they were the HH head, an elderly member of the family, or a member who is knowledgeable about the HH's details. Gender Ratio of male/female was close to 1.026 and 0.9072 respectively in Benapole and Bhomra.

Table 3.21: Household Demography

Districts	нн	Total population	Male	Female
Benapole	376	1591	806	785
Bhomra	251	1007	479	528

3.5.3.2 Household Size

170. Household members with average household size of 4 to 6 meaning that the sample households in Benapole, had larger household size than national average 4.4 and that of 145 PAP households 4.29 weather in Bhomra household members with average household size of 4 to 6 meaning that the sample households in Bhomra, had larger household size than national average 4.4 and that of 145 PAP households 4.29.

Family Size (Number of Members)	Aggregate	
Benapole		
N		376
Up to 3	138	138
4 to 6	201	201
>6	37	37
Bhomra		
N		251
Up to 3	85	85
4 to 6	155	155
>6	11	11

3.5.3.3 Distribution of Age

171. Of the 1591 people, 104 males above age 45, 106 females above 45 in Benapole weather 98 males above age 45, 100 females above 45 in Bhomra 251 sample households, the average age of each HH is approximately 28.63 years and 38.27 years for men as well as 28.83 and 34.06 for women in Benapole and Bhomra. Maximum age being 95 years for male and 105 for female for Benapole and 95 years for male and 80 for female for Bhomra. The Tables 4.23 depict the distribution of family size and age.

Table 3.23: Distribution of Age

			i abic 3	.23. Distribution of Age		
	Mean	0-45	46-60	>60 (Vulnerable category)	Min	Max
Benapole						
N				1591		
Benapole	28.73	1295	210	86	0	105
Male	28.63	654	104	48	0	95
Female	28.83	641	106	38	0	105
Bhomra						
N				1007		
Bhomra	38.63	809	137	61	0	95
Male	38.27	381	59	39	1	95
Female	34.06	428	78	22	0	80

3.5.4 Marital Status of Individuals

172. The Table 4.24 shows the marital status of 1297 sample respondents in Benapole and 831 sample respondents in Bhomra. It reveals that 23.21% of the respondents are unmarried and 68.39% are marred in Benapole Land Port AOI and 20.82% of the respondents are unmarried and 69.68% are married in Bhomra Land Port AOI. Widowed and separated are only 8.66%, divorced rate is only 0.84% in Bhomra Land port AOI weather in Benapole Land Port AOI, it is seen that Widowed and separated are only 6.32%, divorced rate is only 1.31%.

Table 3.24: Marital Status of Individuals

Marital Status	Percentage
Benapole Land Port AOI	
N	1297
Unmarried	23.21
Married	68.39
Divorced	0.77
Widow/widower	6.32
Separated	1.31
Bhomra	
N	831
Unmarried	20.82
Married	69.68
Divorced	0.84
Widow/widower	7.34
Separated	1.32

173. A Social Survey was carried out in the sub-project intervention areas to provide information regarding land ownership. The survey team got 489 responses in Benapole and 510 responses in Bhomra sub-project area. The result indicates that the highest amount of land is owned through inheritance for both sub project locations.

Table 3.25: Land Ownership

Ownership of land	Number response	Percentage of cases
Benapole Land Port AOI		
N		489
Inheritance	300	61.35
Purchase	140	28.63
As a gift	1	0.20
Occupancy	44	9.00
Others	4	0.82
Bhomra Land Port AOI		
N		510
inheritance	426	83.53
purchase	42	8.24
as a gift	2	0.39
charity	1	0.20
occupancy	34	6.67
Others	5	0.98

3.5.6 NGO Participation

174. This section discusses the participation of the surveyed in 1591 respondents of Benapole sub project area and 1007 respondents of Bhomra sub project area in NGO groups. 11.13 percent in Benpole land port AOI and 12.41 percent in Bhomra Land port AOI of the surveyed individuals are currently involved in NGO run microcredit programs. Approximately 85.67 percent in Benapole Land Port AOI and 79.64 percent in Bhomra Land Port AOI have never been involved in NGO related activities. In Benapole Sub project, 3.21 percent are no longer involved in NGO weather and 7.15 percent are no longer involved in Bhomra subproject AOI.

Table 3.26: NGO Participation

NGO participation	Number		Percentage
Benapole Land Port AOI			
N			1591
Never been a member		1363	85.67
Former member; not involved anymore		51	3.21
Involved in micro-credit		177	11.13
Bhomra Land Port AOI			
N			1007
never been a member		802	79.64
no allowance		2	0.20
M.A/M.com/M.sc or equal		1	0.10
never been a member		1	0.10
former member; not involved anymore		72	7.15
never been a member		1	0.10
involved in micro-credit		125	12.41
involved in ultra-poor program		2	0.20

3.5.7 Health Service

175. The people around the Benapole sub-project area are mainly dependent on District hospital, Quacks, community health clinic. Union and Upazila health complex, some private health clinics with limited facilities are available in the area. Typical health services are available in the hospital. In Bhomra, no significant and critical

treatment is available there. The local people urged the plant authority to have support or build a hospital with modern health facilities in Bhomra.

Table 3.27: Health Service

Name of books comics are idea		Availability			
Name of health service provider	Yes	No	Do not know	Grand Total	
Benapole Land Port AOI					
N	1802	1018	758	3578	
Community health clinic	5.83	18.07	11.48	10.51	
District hospital	20.59	0.20	0.40	10.51	
Maternity clinic	3.27	17.49	18.21	10.48	
NGO run health center	5.55	12.48	19.53	10.48	
Private Clinic	13.76	6.58	7.92	10.48	
Quack	20.64	0.20	0.26	10.51	
Qualified Private physician	8.93	12.97	10.95	10.51	
Union health complex	2.39	19.16	18.21	10.51	
Upazila health Complex	18.92	0.39	4.09	10.51	
Others	0.11	12.48	8.97	5.51	
Bhomra Land Port AOI					
N				2317	
Community health clinic	8.24	0.43	2.16	10.83	
District hospital	10.14	0.09	0.60	10.83	
Homeopathy doctor	0.04	0.00	0.00	0.04	
Maternity clinic	3.11	1.68	6.04	10.83	
NGO run health center	0.52	2.07	8.24	10.83	
Private Clinic	6.43	1.34	3.06	10.83	
Quack	10.10	0.26	0.26	10.62	
Qualified Private physician	2.59	2.76	5.44	10.79	
Union health complex	4.88	0.99	4.96	10.83	
Upazila health Complex	6.21	0.69	3.93	10.83	
Others	0.35	1.29	1.04	2.68	

3.5.8 Profession

176. This section discusses the participation of the surveyed 1766 respondents in Benapole and 527 respondents in Bhomra Land Port. The following categories account for 95 percent of professions reported in the survey HH.

177. From the Table 4.38, the professional discussion is given.

Table 3.28: Profession

Occupation	Percentage				
Benpole Land Port AOI					
N	1766				
former	3.45				
Farmer at others cultivation	1.08				
Labor (construction, port labor etc)	7.42				
Fisherman	0.40				
Worker in industry (garments worker)	0.17				
Raising livestock	2.49				
Poultry farm	0.28				
Employee at shop/hotel	0.51				
Household helping hand	0.62				
Sewing/ cottage industry/ handmade job	0.96				
Rickshaw puller/truck/bus driver	2.38				
Hawker	0.23				
Owner of shop/hotel	1.02				
Business, wholesale/industry	1.76				

Occupation	Percentage
Skilled labor (carpenter/potter/blacksmith/jeweler/mechanic)	1.02
Community health worker, nurse	0.06
Teacher/home tutor	0.62
Professionals (doctor/engineer/lawyer)	0.06
Private employee	4.93
Government employee;	0.45
Politician, ward member, chairman;	0.06
Leasing/renting out land	0.57
Renting out property other than land (shop/tractor);	2.27
Picking leftover paddy	0.06
Retail seller (fish/vegetable/clothing/wood etc.)	0.06
other small business	5.10
Student	19.99
Housewife	24.75
NGO employee	0.17
Unemployed/ retired/ disable/child	15.40
Others	1.70
Bhomra Land Port AOI	1.70
N	527
Agriculturist	12.33
Farmer at others cultivation	3.23
Labor (construction, port labor etc)	21.25
Fisherman	1.71
Raising livestock	5.69
Poultry farm	2.47
Vegetable cultivation/nursery	0.19
Employee at shop/hotel	0.57
Household helping hand	0.57
Sewing/ cottage industry/ handmade job	1.52
Rickshaw puller/truck/bus driver	4.55
Hawker	0.19
Owner of shop/hotel	1.90
Business, wholesale/industry	3.04
Skilled labor (carpenter/potter/blacksmith/jeweler/mechanic)	2.47
Teacher/home tutor	0.95
Private employee	9.68
Government employee;	1.14
Imam, priest;	0.57
Leasing/renting out land	1.33
Renting out rand Renting out property other than land (shop/tractor);	2.47
picking leftover paddy	0.38
other small business	7.02
student	8.54
housewife	1.52
NGO employee	0.19
Unemployed/ retired/ disable/child	3.23
Other	1.33
Other	1.55

3.5.9 Literacy

- 178. Literacy Rate above age 7 of the Reference Area is provided in Table 3.29.
- 179. The literacy rate of sample respondents was 52.1 in Satkhira District, 54.1 in Bhomra Upazilla and 56.5 in Satkhira Sadar. Literacy rate is increasing with time due to positive change after 2011 as literacy rate of Bhomra was close to that of national average (51, 52%). Male community has more literacy rate than female community in all the sample respondents.
- 180. Based on socio-economic data, it was revealed that highest proportion (30.34%) of the affected household members can only sign own name followed by less than junior school passed (17.24%), primary school passed (9.66%),

Environmental and Social Impact Assessment (ESIA) for the Development of Benapole and Bhomra

How passed (8.97%), SSC passed (8.97%), less than SSC (7.59%), masters (4.83%) and 2.07% college graduates. The results from survey also revealed that illiteracy rate is high among male than female household Members.

Table 3.29: Literacy Rate (%) of the Reference Area Population (Age 7+)2 in Bhomra

Literacy Rate									
Reference Area	Both Sex	Male	Female						
Satkhira District	52.1	56.1	48.2						
Satkhira Sadar UZ	56.5	59.8	53.2						
Bhomra UP	51.4	53.7	49.2						
Lakshmidari Village	48.1	51.8	44.1						
Bangladesh	51.8	54.1	49.4						

3.5.10 Religion

181. Majority is Muslim in the sample households with considerable Hindu minority. Among the 1007 respondents 893 people are Muslim, 114 people are Hindu by religion.

Table 3.30: Religion in Bhomra

Bhomra	N	luslim		Hindu	Total			
	No. HH	Population	No. HH	Population	No. HH	Population		
Total	224	893	27	114	251	1,007		
Percentage (%)	89.24	88.68	10.76	11.32	100.00	100.00		

3.5.11 Environmental and Social Sensitive Locations

182. The surveyor walked around the sub-project-affected region and obtained GPS of these vulnerable structures. In Benapole, Surveyor found twenty-three (23) sensitive area in Benapole Land Port AOI and twenty (20) sensitive areas in Bhomra Land Port. Table 3.31 represents some of the photos that the surveyors found. Others are provided in the annex.

Table 3.31: Environmental and social Sensitive area within the sub-project corridor

SL	Name	GPS Location	Photo
		oole Land Port AOI	
1	Ideal Kinder Garden	23.039211°N 88.889915°E	NAME OF PERSONS AND
2	Bangladesh Anta-Zila Truck Chalok Union	23.038523°N 88.887133°E	335 357 2312 13 - 65

SL	Name	GPS Location	Photo
3	Family Graveyard	23.038384°N 88.886907°E	Dinace is t
4	Family Graveyard	23.037128°N 88.886486°E	33.310.316.2° 16. 43
Bhoi	mra Land Port		
1	Ahona Clinic	22.66909°N 88.95949°E	SKV./200 (8522
2	Family Graveyard	22.66902°N 88.95945°E	
3	Family Graveyard	22.66833°N 88.95891°E	\$1.4K(.EMP.R. (II)=105
4	Bhomra Purba Para Jame Mosque	22.66902°N 88.95945°E	THE OCH INES

Environmental and Social Impact Assessment (ESIA) for the Development of Benapole and Bhomra Land Port

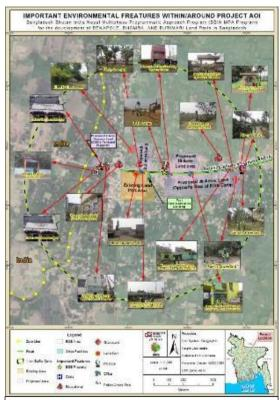


Figure 3.56: Environmental Sensitive Locations within the Bhomra sub-project

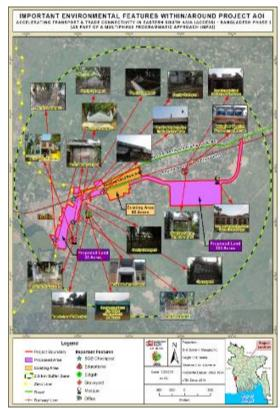


Figure 3.57: Environmental Sensitive Locations within the Benapole sub-

3.5.12 Traffic

- 183. Traffic study of Benapole Land Port and Bhomra Land Port are given in the following section. Due to implementation of the ACCESS project as well as implementation of SASEC project significant amount of traffic will be increased in this region. Increased traffic flow is likely to boost economic activity in Bhomra and Benapole, leading to:
 - > Improved road connectivity can facilitate trade between Bangladesh and its neighbors, leading to increased exports and imports.
 - Better transportation infrastructure can attract businesses and investors to the region, creating new jobs and economic opportunities.
 - Easier access to Bhomra and Benapole can attract tourists, further boosting the local economy.
- 184. The ACCESS project has the potential to bring significant economic benefits to Bhomra and Benapole as these two-land ports will be developed as potential hub of transportation for south Asia.

3.5.12.1 Movement of Trucks through Benapole

185. Transportation of cargo through Benapole is carried out by trucks (almost 99 percent). The average load for the year of 2020-2021 of Bangladesh truck in the was 2,066,701 metric tons compared to Indian trucks which carried around 2,074,727 metric tons. Therefore, the number of Bangladeshi trucks that require loading the imported goods from Indian trucks entering the port is higher than the number of incoming Indian trucks. On average 1,526,545 Bangladeshi trucks and 112,948 Indian trucks enter the port totaling 265,603 per year. The following tables shows the fact:

Table 3.32: Number of Cargo Movement through Benapole Land Port in from 2005-21

Fiscal	Cargo Lo	ading (Import)	Cargo	Unloading (Export)	Total cargo lifting		
year	Weight(t)	ght(t) Number of Indian vehicles		Number of Bangladeshi vehicles	Weight(t)	Number of Vehicles	
				veriicies			
2005-06	872532	66312	863786	77763	1736318	142580	
2006-07	921605	66232	920942	78935	1842547	145167	
2007-08	1422762	100006	1375876	113681	2798638	213687	
2008-09	872819	77881	862297	87607	1735116	165488	

Fiscal	Cargo Lo	ading (Import)	Cargo	Unloading (Export)	Total c	argo lifting
year	Weight(t)	Number of Indian vehicles	Weight(t)	Number of Bangladeshi vehicles	Weight(t)	Number of Vehicles
2009-10	1148468	99873	1167106	118456	2315576	218329
2010-11	1142126	103683	1165280	121533	2307457	217266
2011-12	1221470	93201	1185175	103907	2406648	197096
2012-13	1124126	87197	1145003	92127	2262362	180362
2013-14	1263099	95684	1261238	112941	2524342	208622
2014-15	1379350	100712	1404345	121071	2783695	221783
2015-16	1298983	107473	1297298	129760	2596281	237233
2016-17	1466164	114511	1432281	137359	2888445	255870
2017-18	1746215	121633	1850599	172001	3596281	293634
2018-19	1836953	122335	1990278	173964	2827231	296299
2019-20	1977074	94405	1961253	132885	3938327	227260
2020-21	2074727	117326	2066701	169958	4141428	287284

Source: Benapole Land port Authority

186. This chart can be shown in graphical Figure 3-58.

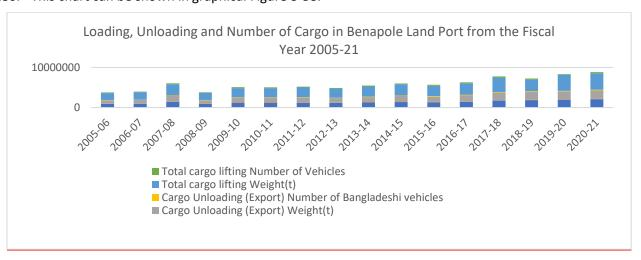


Figure 3-58: Cargo unloading and loading at Benapole Land Port

187. From the above chart loading, unloading and number of cargos increases for the last fiscal year 2020-21 is in the highest rate. Due to the pandemic last year, the number of cargo movement decreased for the fiscal year 2019-21. Then after the pandemic era the export import increases with a visible change.

3.5.12.1.1 Passenger movement through Benapole

188. In 2014 number of passengers from Bangladesh to India was around 562114. In 2019 the number increased to 1,255,966, an average increase of 22 percent per year. In 2019, around 1205823 passengers crossed the border through Benapole. The total number of passengers moving from Bangladesh to India was 5,897,867 in the last five years. On the other side, 5,351,255 passengers moved from India to Bangladesh in the last five years. The passenger movement data are shown below:

Table 3.33: Passenger movement through Benapole Land Port

SI.	Year	Passenger In	Passenger Out
1	2014	520727	562114
2	2015	652914	715162
3	2016	635611	868287
4	2017	1230406	1320972
5	2018	1105774	1175366
6	2019	1205823	1255966
	total	5351255	5897867

Source: Benapole Land port Authority

189. This tabular form can be shown in the graphical chart also like below:

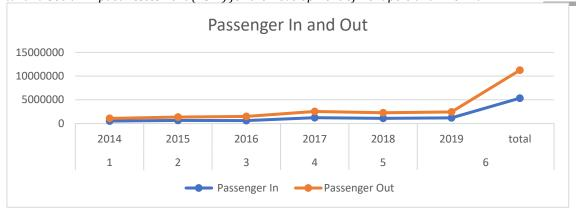


Figure 3-59: Passenger movement through Benapole Land Port

190. This chart shows that the rate of passengers out through the international terminal is higher than the rate of passengers entering the border. From the pandemic era the movement has been increasing after opening the border.

3.5.12.1.2 Imported and Exported Items at Benapole Land Port

191. Major goods imported and exported through land ports are given in the Table 3.34.

Table 3.34: Import and Export Items in Benapole Land Port¹³

SL	Import Items	SL	Export Items
1	Yarn	1	Fuel
2	Domestic Animal	2	Yarn Waste
3	Jute Yarn	3	Coconut Tree Broom
4	Frozen Fish	4	Cotton Waste
5	Cotton	5	Jute Yarn
6	Dry Fish	6	Biscuit
7	Onion	7	Juice
8	Garlic	8	Choco Bin
9	Oil Turmeric	9	Honey
10	Betal Leaf	10	Brunt Khoil
11	Stone Chips	11	Black Cumin
12	Marble Chips	12	Cotton Rags
13	Sand Stone	13	Chili
14	Quaztx	14	Leather
15	Feldspar	15	Reprocessed Plastic
16	China Clay	16	Knit Fabric
17	Fuel	17	Earth Clay
		18	Melamine Table Ware
		19	Fishing Net
		20	Coconut
		21	Zinc Waste and Scrap
		22	Bran Oil
		23	Fatty Acid
		24	Tobacco

192. These products are imported and exported annually by Benapole land port.

¹³ Bangladesh Land Port Authority. 2022. [online] Available at:

193. Transportation of cargo through Bhomra is carried out by trucks (almost 99 percent). Average load per Bangladesh truck in the last five years was 20 tons compared to Indian trucks which carried around 33 tons. Therefore, number of Bangladeshi trucks that require to load the imported goods from Indian trucks entering the port is higher in number than the number of incoming Indian trucks. On average 132,000 Bangladeshi trucks and 82,000 Indian trucks enter the port totaling 214,000 per year. The following figure illustrates the facts.

Table 3.35: Statistics of Vehicle Movement through Bhomra

	Truck				Covered Van			Tractor			Lorry/Trailer				Oil Tanker					
Financial year	Bangladesh - India	Increase percent	India - Bangladesh	Increase percent	Bangladesh - India	Increase percent	India - Bangladesh	Increase percent	Bangladesh -India	Increase percent	India- Bangladesh	Increase percent	Bangladesh - India	Increase percent	India - Bangladesh	Increase percent	Bangladesh - India	Increase percent	India - Bangladesh	Increase percent
2014- 15	6,573		80,880		231		251		198		201		5		11		55		109	
2015- 16	9,262	40.91	76,825	-5.01	211	-9	241	-4	199	1	234	16	4	-20	13	18	58	5	111	2
2016- 17	9,082	-1.94	88,252	14.87	230	9	234	-3	210	6	265	13	5	25	15	15	63	9	129	16
2017- 18	18,379	102.37	86,011	-2.54	234	2	s	9	244	16	288	9	5	0	17	13	69	10	132	2
2018- 19	17,882	-2.70	70,155	-18.43	251	7	265	4	287	18	299	4	6	20	21	24	87	26	145	10
Average (5 years)	12,236	34.66	80,425	- 2.78	231	2.34	249	1.51	228	9.96	257	10.54	5	6.25	15	17.61	66	12.42	125	7.54

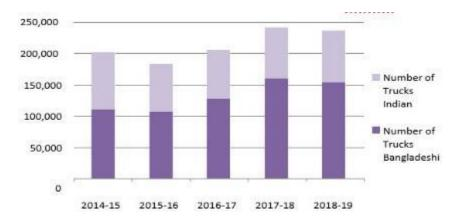


Figure 3-60: Number of trucks unloading and loading at Bhomra Land Port

194. The Bangladeshi trucks that load imported goods to take to different destinations do not usually stay in the port compound.

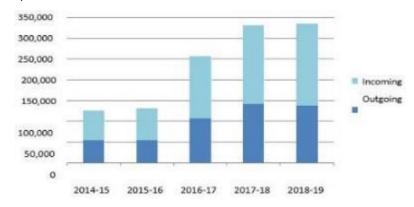


Figure 3-61: Number of passengers crossing Bhomra border

3.5.12.2.1 Passenger movement through Bhomra

195. In 2014-15 number of passengers from Bangladesh to India was around 54,000. In 2018-19 the number increased to 137,000 an average increase of 32 percent per year. In 2018-19, around 333,000 passengers crossed the border through Bhomra. Average number of passengers moving from Bangladesh to India was 98,000 in the last five years. On average 137,000 passengers per year moved from India to Bangladesh with a growth rate of 33 percent per year.

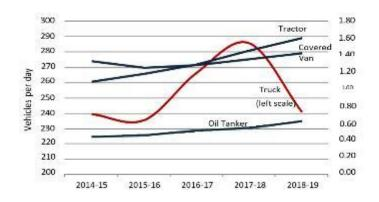
3.5.12.2.2 Imported and Exported Items at Bhomra Land Port

196. Major goods imported and exported through land ports are given in the Table 3.46.

Table 3.36: Import and Export Items in Bhomra Land Port

SL	Import Items	SL	Export Items
1	Fruit	1	Yarn Waste
2	Tomato	2	Coconut Tree Broom
3	Capsicum	3	Cotton Waste
4	Frozen Fish	4	Jute Yarn
5	Dry Chili	5	Biscuit
6	Dry Fish	6	Juice
7	Onion	7	Choco Bin
8	Garlic	8	Potato Chips
9	Oil Cake	9	Honey
10	Turmeric	10	Handloom Saree
11	Betal Leaf	11	Brunt Khoil

SL	Import Items	SL	Export Items
12	Stone Chips	12	Black Cumin
13	Marble Chips	13	Cotton Rags
14	Sand Stone	14	Chili
15	Quartz	15	Leather
16	Feldspar	16	Reprocessed Plastic
17	China Clay	17	Knit Fabric
		18	Earth Clay
		19	Plastic Furniture
		20	Melamine Table Ware
		21	Fishing Net
		22	Coconut



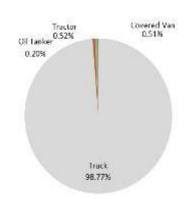


Figure 3-62: Pattern of Vehicle Movement through Bhomra Land Port Table 3.37: Pattern of Vehicle Movement through Bhomra Land Port

Year	Entry into Bhomra ICP (Zero Gate)	Entry into Customs Area	Trans- shipment from Indian trucks to Bangladeshi trucks	Customs Examination	Final Clearance by Bhomra Customs	Exit from Customs Area	Total
2019		50 min-1 hr			50 min-1 hr		2.33 hr

3.5.12.2.3 Forecast Results for Traffic Volumes within Bhomra Land Port

197. In the past during 2005-2019, the cargo traffic grew at an average rate of 19% per year. This is a high rate of growth which was resulted from the speeding up the cargo handling demand through this port despite limitations. However, in the long run, the growth may decline if it is not intervened by fresh capacity additions or heavy diversion of traffic from Benapole. During the prediction period 2020-2050, the natural growth rate as predicted in the following figure. The average growth as predicted is 8% per year.

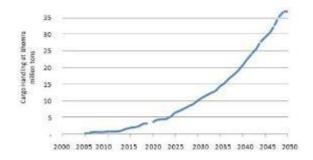


Figure 3-63: Prediction of cargo traffic through Bhomra Land Port

198. The actual profile of cargo handling at Bhomra will be a function of:

- Natural growth of Bhomra's own traffic
- Induced traffic due to capacity additions
- Traffic diverted from Benapole and
- Capacity limitations and additions.

199. In some instances, it is likely to have a step jump due to addition of the new facilities or expansion of the port and in some instances, it may be restricted due to capacity availability, where it tends to grow at a level higher than the available capacity. Rapid traffic increase is predicted as the result of the project in addition to the recent traffic increase. Stringent traffic measures will be taken based on the impact analysis. The following figure shows the prediction of cargo volume handling by Bhomra based on the above assumptions.

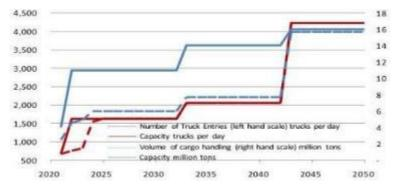


Figure 3-64: Prediction of traffic through Bhomra Land Port

It is predicted that by 2050, the land port can handle about 16 million tons of cargo per year and 4,250 trucks per day.

3.5.12.3 Law and Order Situation considering Illegal Issues:

200. According to Consultation Drug trafficking, smuggling of goods etc. issues are raised. As stated by participants in the consultation, Women in Benapole and Bhomra secretly bring Indian blankets across specific points along the border, evading guards, and sell them in local markets. The scale of this smuggling operation makes it impossible to determine the exact number of individuals involved or the quantity of blankets smuggled. Additionally, there are individuals involved in smuggling cosmetics and chocolate items from India, selling them to nearby border shops. Due to the unofficial nature of these activities, tracking the number of individuals or quantity of smuggled items is challenging.

201. However, local women sometimes get harassed by the Indian drivers/ transport workers that live near the port area said by the participants in Benapole and sometimes in news¹⁴ the human trafficking are exposed. According to local participants, particularly transportation workers residing in the port area,

¹⁴ Bangladesh Land Port Authority. 2022. [online] Available at:

 $< http://bsbk.portal.gov.bd/sites/default/files/files/bsbk.portal.gov.bd/page/1da6d5ad_5287_4dc7_8146_032626\\ 0b1894/overview\%20(Nov\%2717).pdf>$

⁻women-trafficked-to-india-returns> [Accessed 18 October 2022].

frequently utilize local shops, food establishments, markets, traffic routes, and temporary truck accommodations during traffic congestion. Although there have been occasional incidents of local women facing harassment from some of these individuals, it is important to emphasize that such occurrences are infrequent in nature. According to the participants, the land port area of Bhomra is deemed to be sufficiently safe, ensuring the well-being of women and children. There have been no reported incidents of harassment of local women by either locals or outsiders in this area. As a result, women can freely move around here at any time, according to their convenience and requirements. Simultaneously, they voiced concerns about the potential escalation in the risk of women facing harassment when a substantial influx of laborers and associated individuals arrives and resides in the area for land port development work. However, up until now, there have been no reported incidents of such nature occurring in this vicinity.

- 202. The GoB prohibits the trafficking of women and children for the purpose of commercial sexual exploitation or involuntary servitude under the Repression of Women and Children Act of 2000 (amended in 2003) and prohibits the selling and buying of children child under the age of 18 for prostitution in Articles 372 and 373 of its penal code. Prescribed penalties under these sex trafficking statutes range from 10 years' imprisonment to the death penalty. The most common sentence imposed on convicted sex traffickers is life imprisonment.
- 203. In case of Gender based violence, several laws have been put in place to reduce the amount of violence against women and girls. Early in 2011, a Division Bench of the High Court Division of the Supreme Court ordered every incident of eve-teasing to be considered sexual harassment. It also ordered an amendment to the Prevention and of Repression on Women and Children Act of 2000 to include the act of stalking in its provisions. Other laws protecting Bangladeshi women include the Acid Crime Control 2002 and the Dowry Prohibition Act 1980. However, weak enforcement of these laws is common due to a weak judiciary, corruption, and societal tolerance.

4 Stakeholder Engagement and Public Consultations

4.1 Introduction

204. FGDs regarding environmental concern on the proposed sub-project are carried out at 24th to 27th January 2022 in Bhomra sub project area and 6th February and 9th February 2022 in Benapole Sub project area to update the data relevant to environmental impacts owing to proposed sub-project works.

4.2 Objective of the Consultation

205. The SEP for ACCESS MPA program has been prepared. The coordination and monitoring mechanisms established in the SEP are overseen by committees comprising of staff from BLPA, NBR, RHD and other relevant agencies at the district and Upazilas level. As part of the preparation of this ESIA, 4 FGDs were conducted on different days and locations, and the participants included officials from Bhomra; Lakshmidari, local importers, community elite persons, female laborers, and truck labor association representative.

206. During the consultation the people were informed about:

- Background of ACCESS MPA program;
- Details about the start time of the project, about the land acquisition, how they know about the project. The people were informed about the ESF of the World Bank, GoB land Acquisition Act of 2017, provisions of compensation as per GoB regulations and the compensation and assistance therein and asked suggestion for improvement so that the sub-project authority can incorporate their suggestions for the proposed ACCESS MPA program;
- Advantages and disadvantages of the sub-project.
- Potential environmental and social impacts of the sub-project and likely mitigation measures
- 207. The Consultations elicited from the people the following:
 - Details of the issues that should be given priority in land port development sub-project.
 - Possible mitigation measures in case of adverse impacts;
 - Means of better delivery of compensation and assistance;
 - Their views on the sub-project especially the likely negative impacts;
 - The assurance from the sub-project authority not to marginalize people by depriving them of their livelihood.

208. Through public participation, stakeholder's viewpoints and suggestions were captured as an input to the technical design, which were duly considered, and all the suggestions were incorporated in the sub-project design to the extent feasible and /or warranted.

4.3 Approach and Methodology

209. Stakeholder engagement and public consultation were carried out in phases.

Phase 1: Public Participation

210. A public consultation meeting was held with the local communities from 24 January to 27 January 2022. Additionally, meetings were also held with local government officials and customs officials. Photographs of these consultations are given here of local consultations. During these consultations, leaflets on key environmental and social issues were distributed to the participants (these were prepared in the local language) and big posters were also displayed at the venue. The environmental and social experts made power point presentations. Participants were encouraged to ask questions on the environmental and social issues. The local people attended in the discussion meeting included shopkeepers, Businessman, Farmer, Labor, School teacher, Company commander of BGB etc.

Phase 2: Focus Group Discussion FGD

- 211. The three (03) FGDs were conducted on 6th February 2022 and 9th February 2022 in Benapole sub project and four (04) FGDs were conducted on 24 January 2022 to 27 January 2022 in Bhomra sub project. The summary of focused group discussion meeting (FGD) is shown, and Attendances of Focus group discussion meeting are provided. The participants attended the discussion.
 - Local Males
 - Local Females
 - Community elite persons
 - C&F Agents/Port Labor Union

Table 4.1: Details of Consultation Meeting

Date	Meeting& Place Male Fema						
Benapole Land Port Sub Project area							
6th February, 2022	FGD with Male Gatipara, Benapole, Jashore FGD with Female Benapole Land port, Boro Anchra, Benapole, Jashore	22	21	43			
9th February, 2022	Port Labor Union Representative Labor Union Office, Benapole, Sharsha, Jashore	10	-	10			
	Total			53			
Bhomra Land Port	Sub project area						
24 th January, 2022	FGD with Community Elite persons Purbopara Jame Masjid, Tower mor, Bhomra, Satkhira.	08	-	08			
25 th January, 2022	FGD with C&F Agents/Port Labor Union, Infront of Jahangir market, Bhomra, Satkhira	09	-	09			
26 th January, 2022	FGD with Community Female, Golam Ayajuddin's house, Majherpara, Lakshmidari, North side of Bhomra zero point, Sadar, Satkhira.	-	08	08			
27 th January, 2022	FGD with Community Male, Golam Ayajuddin's house, North side of Bhomra zero point, Bhomra, Lakshmidari, Satkhira						
Total 3							

4.4 Stakeholder Assessment

The three main categories of the stakeholders which have been considered in this report are: (i) Project affected parties; (ii) Other interested parties and (iii) Vulnerable and marginalized groups. The stakeholders of Benapole and Bhomra land port improvement sub-project include the (i) financing agencies e.g. WB, GoB and other donor agencies (ii) government organizations involved in planning, design and implementation e.g. BLPA, Bangladesh Water Development Board (BWDB), Civil Administration (DCs), Public Representatives, NGOs, etc., (iii) Consultants and Contractor involved with feasibility study, detailed design and bidding document preparation and implementation phases and (iv) PAPs affected positively and/or negatively directly and/or indirectly, (v) Squatters and Vulnerable HHs and (vi) transporters, transports workers/unions, labor at the port and their unions, traders/businesses including women traders.

Summary of Incorporation of Concerns

213. The sub-project in line with GoB and World Banks Environmental and Social Standards have employed a participatory approach in sub-project design. Several suggestions/ concerns were raised by PAPs and the following is a summary of the incorporation of key concerns. The principal behind the sub-projects' E&S strategy is to mitigate to the highest extent possible.

a) In Case of Benapole Land Port

- Land Acquisition and Compensation related Aspects: Compensation will be determined based on GoB law and WB ESS5. The entitlement matrix will be included in the RAP and shared locally.
- **Replacement of community structures:** The design of the project ensures that there will be no impact on any religious institutions. However, tree, structures, squatter, and encroachers will be impacted negatively as a result of the project
- Safety Concerns: Currently children cross these roads to go to school therefore road safety during and after civil works needs to be accounted for C-ESMP will account for these challenges
- SEA/SH/GBV: As per the feedback from the consultation, the risk of SEA/SH for Benapole LP is low. There are no major cases reported earlier at Benapole regarding sexual harassment or abuse in workplace. As well as from the perception of local people it was found that no GBV risks have arisen in recent past at Benapole and people are aware of those issues. (However, the SEA/SH risks for the other LPs are rated moderate, consistent with the project's overall SEA/SH risk rating. A Gender Action Plan (GAP) and SEA/SH Action Plan has been prepared for all the 4 IAs with specific references to BLPA (and Benapole LP) for the relevant mitigation measures. This also includes a consulting package to recruit an NGO to develop and execute public awareness campaign on human trafficking and SEA/SH at the land ports).
- Labor related issue: Along with labor management and labor influx plans, labor camp site management also needs to be developed to mitigate or reduce the impact of migrant workers on the local community.
- Information dissemination: Currently the state of knowledge among locals in the project area is very low, therefore targeted participatory measures will be taken to update them on the project and its timeline. The process of resettlement begins long before land handover and this project will ensure that the affected parties have plenty of time to adjust and respond to the changes.
- Mitigation of risks and Impacts: The Design of the land port also considers possible environmental
 and social impacts. Furthermore, environmental, and social mitigation and monitoring measures
 have been developed along with appropriate budget and institutional setup during construction
 and operation phases.
- Air/Dust Pollution Issues: There are some air and dust pollution issues raised during construction
 activities. By proper monitoring activities such as using the latest equipment and upgradation,
 spraying water at least daily two or three times this can be mitigated.
- Sound/Noise Pollution Issues: During Construction, noise pollution can occur from construction activities, construction vehicle movements and as well as traffic congestion. This can be mitigated by different mitigation measures such as low noise generating equipment, established sound barrier around the sub-project area as well as providing ear murfler to the worker etc.
- Traffic Issues: Traffic congestion is commonly seen in the Benapole Land Port area. During construction it will worsen. However, by Implementing road safety measures (such as safety signboards, flagmen, speed breakers, zebra crossings etc.) the congestion issues can be minimized during construction as well as during the operational period.

b) In case of Bhomra Land Port

• Land Acquisition and Compensation related Aspects: Compensation will be determined based on GoB law and WB ESS5. And the guidelines of RPF. The entitlement matrix will be included in the RAP based on the identified impacts during census and IOL and will be disclosed locally.

- Replacement of community structures: The design of the sub-project ensures that there will be no impact on any religious institutions. However, trees, structures, squatters, and encroachers will be impacted negatively because of the sub-project and adequate mitigation measures will be proposed in the RAP.
- **Safety Concerns:** Currently children cross these roads to go to school therefore road safety during and after civil works needs to be accounted for C-ESMP will account for these challenges.
- **SEA/SH/GBV:** A GAP is being prepared and implemented throughout the project cycle. The GAP also includes SEA/SH prevention plan.
- Labor related issue: Along with labor management and labor influx plans, labor camp site management also needs to be developed to mitigate or reduce the impact of migrant workers on the local community.
- Information dissemination: Currently the state of knowledge among locals in the sub-project area is very low, therefore targeted participatory measures will be taken to update them on the sub-project and its timeline. The process of resettlement begins long before land handover and this sub-project will ensure that the affected parties have plenty of time to adjust and respond to the changes.

• Minimization of Impacts:

A RAP will be prepared based on the final detailed design which will contain detailed mitigation measures following the RPF.

4.5 Summary of the Consultations

214. As part of the disclosure of the ESIA consultation meetings were organized by the BLPA at Bhomra Land Port, Bhomra, Lakshmidari, Satkhira from 24 January 2022 to 27 January 2022 as well as, from 6th to 9th February 2022 at Benapole Land Port, Benapole, Jashore.

4.5.1 Summary of Focus Group Discussion

- 215. The consultations conducted at the Benapole and Bhomra land ports offered local stakeholders an opportunity to comprehend the project, assess potential scenarios, identify potential project-related impacts, and discuss measures necessary to mitigate these impacts. The discussions also involved exchanging suggestions on how to address various scenarios that may arise. Several key concerns were addressed pertaining to both land ports, which encompassed the following topics:
 - General perception about the project
 - Who will be affected directly/indirectly
 - Impacts due to this project and how safe is the Environment for women and children
 - Incidents of violence/ sexual harassment of local women and female workers who works in Land port
 - Land Acquisition and compensation
 - Perception about grievance resolving committee
 - Impact on Environment due to this project
 - Livelihood of residence

For details of the discussion, please go to Annex E.



Figure 4-1: Focus Group Discussion (FGD) With community Members in Benapole Sub project area



Figure 4-2: Focus Group Discussion (FGD) With community Members in Bhomra Sub project Area

5 Analysis of Alternatives

5.1 With Sub-project Scenario

- 216. In Benapole, the proposed project consists primarily of a few Khas (government) lands, with most of the areas requiring acquisition. As a result, major relocation and resettlement work is required. Because the planned sub-project is an expansion of the existing Benapole land port, it is desirable to situate the operations nearby because it has the finest communication facilities. The proposed lands are in around of the land port as well as near the India-Bangladesh border. Again, by acquiring residential area around the land port, security system of the land port will be increased. For this reason, the expansion of the subproject area chosen is the best alternative.
- 217. Again, the existing Bhomra land port has been operating since 2013. There is no alternative location for the extension of the existing port. This land has immense potentials as it is nearer to Kolkata for both trade and immigration. All current infrastructure is inadequate and of a poor standard. Bhomra Land Port Sub-project is in the village of Lakshmidari of Bhomra union of Satkhira Sadar Upazila under Satkhira district. It is the 3rd largest land port of Bangladesh. In 2013 Bhomra land port has been established at Bhomra for import and export goods with India, Bhutan, and Nepal by road.
- 218. In Bhomra, the proposed sub-project needs to acquire 61.20 acres of land with major resettlement related risks and impacts, RAP will discuss the detailed resettlement issues. As the proposed sub-project is an expansion of the existing Bhomra land port, the best option is to locate the activities adjacent to it as this has the best communication facilities. The area selected for expansion is the best option for this sub-project.
- 219. It has been observed that the proposed locations are acceptable for both the land ports' development. Besides, the distance of main source of imported materials from India to Bangladesh border by the route in minimum. At construction work for land port development, the construction materials may be used after import from India. So, these locations selections are very important for economy of Bangladesh. The importers have a license for their activities maintaining all governmental rules and regulations.

5.2 Alternatives for Single Modal and Multi Modal Transport

- 220. There is only one existing road from Satkhira Sadar to Bhomra land port which is about 15 km. Satkhira is connected to Dhaka by Khulna-Dhaka Highway. The transportation network from Dhaka to Bhomra is given in the Figure 4.
- 221. Current situation of the transport corridor in which Benapole and Bhomra land port is located is that:
 - Railway line is not present in any proximity to the Bhomra Land port. Linking the railway line with Benapole and/or Mongla would require the government's long-term policy and investment plan.
 - Betna River and Ichamati river route were not operational since independence of Bangladesh.
 Big investment may be required for river port facilities and for securing the river route by dredging. Moreover, the connectivity through the river will endanger the natural habitat and the biodiversity of The Sundarbans.
 - The O-D survey suggests that the source of products that are transported through the route doesn't comply with the requirements of any other mode of transportation- water way or railway.
 - As, there is a national border in the corridors, additional facilities like customs, immigration, and quarantine facilities with related agreement between governments of Bangladesh and India. Making the agreement between the two countries would require quite a bit of time.
 - Despite the constraint described above, if the export/import characteristics on the corridor

fulfill basic conditions for multi-modal transport such as (1) the origins and destinations of the goods are not dispersed, (2) the transport distances are long enough¹⁵ to deploy multi-modal transport (road ~ railway or river ~ road), multimodal transport options should be deeply investigated.

- 222. Benapole Land Port is connected by road and rail network weather Bhomra Land Port is connected by road network only. Both land ports are not connected by river.
- 223. The Betna River originates in Jashore District, flows through Satkhira and Khulna and falls in the Bay of Bangal. As well as the Noadanga Khal flow beside the Benapole Land Port and between Bangladesh-India Border side. In Bhomra Land port, there is River Ichamati which is originated from India

is at three kilometers south of Bhomra. Both rivers have no Jetty or port facility and upstream both rivers have no navigational channel because of siltation. However, from Bangladesh part these rivers low navigational have clearance for river crafts with load. It remains navigable in rainy season or monsoon period only from the month of June to September (4 months).

224. On the other hand, the nearby 6 Economic zones are being developed by 2020 by BLPA in the public and private sector. These are connected by road. So, the

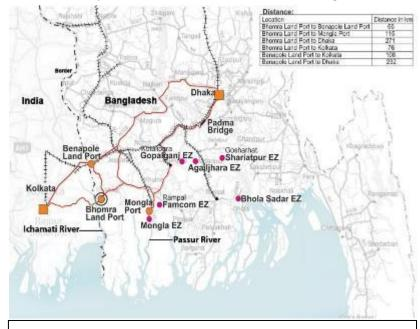


Figure 5.1:Transportation network from Dhaka to Benapole and

road is the best option now for having access to the Benapole and Bhomra land port site. Detailed situation can be shown in the maps and pictures below.

- 225. In conclusion, Benapole and Bhomra land port exists on the road corridor and the O-D characteristics of goods are not proper to introduce multimodal transport in this corridor, this project, Improvement of Bhomra land port, is focusing on the current location of Benapole and Bhomra land port.
- 226. It is recommended that multimodal transport routes be developed in view of the efficient international transportation systems for goods movement with enough time and costs under agreement among relevant countries.

5.3 Without Sub-project Scenario

- 227. If the sub-project is not implemented, the people living in the sub-project region would continue to face the same issues. The region will be deprived of the potential for expanded production, the formation of new economic activity, and employment if it does not have a good investment infrastructure.
- 228. There are no other options for the current infrastructure and roadways. The design is created keeping the current infrastructure and roadways in mind. Existing facilities will not be dismantled until

¹⁵ If the transport distance is shorter than 300 km, road transport is much more competitive than the other modes such as railway, inland waterway, etc. If the transport distance is longer than 1,000 km, multi-modal transport seems to be competitive in practical point of view.

and unless new facilities for drivers and laborers and a passenger terminal, passenger parking, and pedestrian road/access are built.

5.4 Technological Alternatives

- 229. This section will be completed after completing the feasibility study of this sub-projectThen the technological options will be analyzed.
- 230. There are no alternative arrangements for present facilities and roads. Design is developed while considering present facilities and roads. Arrangements have been made that until and unless new facilities for drivers and laborers, passenger terminal, passenger parking, and pedestrian road/access are established the existing facilities will not be demolished. A temporary impact may be observed during construction on the movement of traders, truckers, and passengers. To mitigate this, a temporary diversion way for movement will be suggested.
- 231. Traditional design has been selected as it will give most of the benefit. Proposed and construction options are analyzed for traditional, co-located or juxtaposed, staggered, and delocalized design. Considering all the mentioned factors existing land custom site at Benapole and Bhomra is more suitable and sustainable for both Land Port Development (e.g. Benapole Land Port and Bhomra Land Port) and consequently detail of environmental study was conducted on the existing land port site for Land port development.

6 Environmental and Social Risks, Impacts and Mitigation

6.1 Introduction

232. The proposed sub-projects will imply both positive and negative environmental and social consequences on the Individuals and communities living in the sub-project's influence area. However, the scale of the sub-projects indicates that influx of migrant labor and resettlement process in the sub-project areas might lead to several socio-economic challenges. Indicators related to community health and gender-based violence may worsen because of labor influx during the construction phase. These issues account for some of the most critical areas in this assessment.

6.2 Risk Assessment Methodology

6.2.1 Assigning Risk

233. Following the assessment of magnitude, the quality and sensitivity of the receiving environment receptor shall be determined. The significance of each potential impact will be established using the risk classification matrix shown in Table 7.1 and in accordance with the ESS1 standard of the potential four risk categories viz. **High, Substantial, Moderate and Low**.

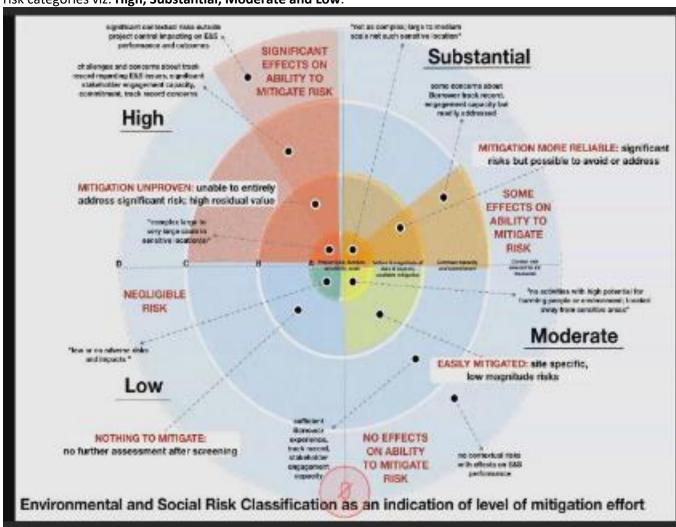


Figure 6-1: Environmental and Social Risk Classification

234. Risk screening criteria based on WB ESF were used to investigate the sub-project's risks and consequences, and the risk classification for this sub-project is displayed in Table 6.1.

Table 6.1: Risk Screening Criteria

	Table 6.1: Risk Screening Criteria
Risk Category	Screening Criteria
High	A project is classified as high risk when its potential adverse risks and impacts on human populations and the environment exhibit several concerning characteristics. These include the likelihood of generating a wide range of significant adverse effects, such as long-term, permanent, or irreversible impacts that are impossible to entirely avoid due to the project's nature, high magnitude and spatial extent affecting large areas or populations, significant cumulative and transboundary impacts, and a high probability of serious adverse effects on human health and the environment. Furthermore, if the project area is of high value and sensitivity, involving legally protected ecosystems, Indigenous Peoples' rights, complex resettlement, or densely populated urban areas, it heightens the risk. Complex, unproven mitigation measures, potential social conflict or harm, security concerns, regulatory uncertainties, limited project development experience, and capacity and commitment issues related to stakeholder engagement also contribute to the high-risk classification. Additionally, external factors beyond the project's control could significantly impact its environmental and social performance and outcomes. The project may have trouble complying with the appropriate ESF requirement, necessitating extensive mitigation.
Substantial	A project is classified as having "Substantial Risk" when considering its integrated risks and impacts. While not as complex as "High Risk" projects, it still presents noteworthy concerns. The project's environmental and social (ES) scale and impact are moderate, and it typically operates in less sensitive areas. The potential risks and impacts share these characteristics: they are mostly temporary and reversible, although reversing them may require substantial investment and time; there are concerns of limited social conflict or harm resulting from the project and its mitigation measures; they are of medium magnitude and spatial extent; potential for cumulative and transboundary impacts exists but is less severe and more manageable compared to High Risk Projects; and there is a medium to low probability of serious adverse effects on human health and the environment, with known mechanisms to prevent or minimize such incidents. The project's effects on areas of high value or sensitivity are expected to be lower than high-risk projects, and mitigatory and compensatory measures are more readily designed and reliable. It may face legal or regulatory uncertainties, and the borrower and implementing agencies have limited experience in certain aspects, but these concerns can be addressed through implementation support. Capacity and experience in managing stakeholder engagement also raise some concerns, but they are manageable with support.
Moderate	A project falls under the category of "Moderate Risk" when considering its integrated risks and impacts. In this classification, the potential adverse effects on both human populations and the environment are not expected to be significant. This is primarily because the project is neither complex nor large, does not involve activities with a high potential for harm to people or the environment, and is situated away from environmentally or socially sensitive areas. As a result, the potential risks and impacts are characterized by being predictable, temporary, and reversible, with low magnitude and site-specific nature, unlikely to extend beyond the project's actual footprint. Moreover, there is a low probability of serious adverse effects on human health or the environment, as the project does not involve the use or disposal of toxic materials, and routine safety precautions are sufficient to prevent accidents. Additionally, the risks and impacts of the project can be easily and predictably mitigated.
Low	A "Low Risk" project is one in which the potential adverse impacts on human populations and the environment are expected to be minimal or negligible. These projects, characterized by few or no adverse risks or impacts, typically do not necessitate further environmental and social assessment beyond the initial screening.

6.2.1.1 Magnitude of Impact

235. The assessment of magnitude was undertaken in two steps. Firstly, the key issues associated with the sub-project are categorized as beneficial or adverse. Secondly, potential impacts shall be categorized as Very High, High, Moderate and Low based on consideration of the parameters such as:

- Ability of people and ecosystem to cope with change
- Spatial extent of the potential impact;
- Duration of the potential impact;
- Timing of effects experienced;
- Nature of cause-and-effect;
- Relationship of sub-project activities to impacts from other sources in landscape

6.2.1.2 Sensitivity of Receptor

236. The sensitivity of a receptor shall be determined based on review of the population (including proximity/numbers/vulnerability) and presence of features on the site or the surrounding area. Criteria for determining receptor sensitivity of the program's potential impacts are outlined in Table 6.2.

Table 6.2: Criteria for Determining Sensitivity

Sensitivity Determination	Definition
Very Severe	Vulnerable receptor with little or no capacity to absorb proposed changes or minimal opportunities for mitigation.
Severe	Vulnerable receptor with little or no capacity to absorb proposed changes or limited opportunities for mitigation.
Mild	Vulnerable receptor with some capacity to absorb proposed changes or moderate opportunities for mitigation
Low/Negligible	Vulnerable receptor with good capacity to absorb proposed changes or/and good opportunities for mitigation

6.2.2 Assigning Risk Significance

237. Magnitude of Impact and Sensitivity recepter are key factors for assigning the sub-project's risk significance. From the above mentioned criteria of impact assessment the overall risk have been assigned. The following Table 6.4 is outcome and the consequences of the magnitude of impact and sensitivity of recepter.

Sensitivity of Receptors Magnitude of **Potential impact** Negligible Very Severe Severe Mild Low Very High **Substantial** Substantial Moderate High Substantial Moderate Moderate **Moderate** Moderate Moderate **Substantial** Substantial Low Low Moderate Moderate Moderate Moderate Low Nil Moderate Moderate Low Low Low

Table 6.3: Assessment of Risk Significance

6.3 Risk Assessment of the Sub-project

- 238. In Bangladesh, the proposed activities are assessed to have **Substantial** environment risk given that most of the works are rehabilitation and improvement of existing infrastructure. Furthermore, there appears to be no environmentally sensitive areas that will be affected by the sub-project activities. BLPA has demonstrated under the ACCESS MPA Programme that Implementation period can manage environmental risks and impacts satisfactorily. With trainings and capacity building and specialist support, it is expected that the anticipated environmental risks can be managed effectively.
- 239. On the other hand, the social risk rating for the sub-projects Bhomra Land Port is **High** as the large amount of land acquisition with high physical and economic displacement might be required. The generic adverse impact assessment matrix for the sub-projects intervention is given in following Table.

Table 6.4: Generic Adverse Impact Assessment Matrix for the sub-project Intervention

ESF Standards,		Risk Rating		pact Assessment Matrix for the sub-project Intervention
	Environmental and Social risks and impacts	Risk	Rating	
and Social risks		Construction stage	Operation stage	Rationale
ESS1 Assessment	t and Managen	nent of E&S Risks a	nd Impacts	
	Benapole Land Port	Substantial	Moderate	The proposed sub-project is likely to result in physical and economic displacement in the project AOI. As a result, it's probable that vulnerable groups will experience substantial impact. A significant portion of agricultural land is currently undergoing the process of being acquired, potentially leading to the loss of some land for 3.45% of the respondents who identified as farmers. 22.98% landowners are in the AOI, they will be affected economically. As a result, if construction work creates access barriers to labor markets for these individuals, they may become economically vulnerable. The sub-project is likely to benefit vulnerable groups financially, and there will be moderate impact on the vulnerable group in operational phase.
Vulnerable groups	Bhomra Land Port	Substantial	Moderate	The sub-project will categorize vulnerable groups (i) having a disability, (ii) being a widow, and (iii) being a senior citizen (age greater than 60). (iv) farmers and to be marginal farmers and landless farmers after acquiring lands. The proposed sub-project is likely to result in physical and economic displacement in the project AOI. Therefore, vulnerable groups are likely to be disproportionately affected. Large agricultural land is under the process of land acquisition. 12.33% respondents were agriculturist, land acquisition may force some people to become marginal farmers or go landless, exposing them to vulnerability. 54.98% are landowners are in the AOI, they will be affected economically. Fishermen (1.71% of the respondents) will be economically at risk; fish culture will be affected as some ponds will be filled. A large proportion of people living in the surveyed HH earn less than BDT 5000 per month. As a result, if construction work creates access barriers to labor markets for these individuals, they may become economically vulnerable. The sub-project is likely to benefit vulnerable groups financially, and there will be moderate impact on the vulnerable group in operational phase.
Cumulative	Benapole Land Port	Moderate	Low	There are currently no major projects underway on the Benapole Land Port, and the cumulative impact of the project is most likely to be felt during the construction stage. Positive cumulative impacts, on the other hand, are expected to outweigh any negative cumulative impacts, as the region is expected to be economically transformed once the project is completed.
Impacts	Bhomra Land Port	Moderate	Low	There are currently no major sub-projects underway on the Bhomra Land Port, and the cumulative impact of the sub-project is most likely to be observed during the construction stage. On the contrary, positive cumulative impacts are expected to outweigh any negative cumulative impacts, as the region is expected to be economically transformed once the sub-project is implemented.
ESS 2 Labour and \	Vorking Conditio	ns		
Labor accommodation	Benapole Land Port	Substantial	Low	Providing adequate worker accommodations is a major problem in Bangladesh. Because workers from outside the project area, even those from the project area, are at risk of being housed on construction sites, appropriate measures must be developed to ensure that immigrant workers find separate housing and have the necessary amenities, reducing the likelihood of conflict with local communities. In this regard, the World Bank's safeguard procedures for worker housing should be followed to avoid a serious situation, as it is currently a big concern.

ESF Standards,	Environmental and Social risks Land Port	Risk Rating				
		Construction stage	Operation stage	Rationale		
	Bhomra Land Port	Substantial	Low	Issues regarding providing appropriate accommodations for labors is a common problem in Bangladesh. Migrant workers are likely to face the more difficulty of finding accommodation at construction sites, appropriate measures must be developed to ensure that immigrant workers find separate housing and have the necessary amenities, reducing the likelihood of conflict with local communities. In this regard, the World Bank's measures according to ESS2 for worker accommodation should be followed.		
Working conditions	Benapole and Bhomra Land Port	Substantial	Low	Poor working conditions are a common issue with large - scale construction throughout Bangladesh. So, this sub-project is likely to have adverse impact on working conditions.		
Child Labor	Benapole and Bhomra Land Port	Low	Low	Child labor is a widespread issue in Bangladesh. There is a risk of involving children in various stages of the sub-project, and thus the sub-project may endanger the safety and rights of the children involved. According to the social survey, there will be no children involved in the sub-project as child labor.		
	Benapole Land Port	Substantial	Low	While working on a construction site, workers may be exposed to a variety of health risks and hazards. Excavation, the use of construction equipment such as excavators and dump trucks, the operation of crusher plants, and the operation of quarry sites are all prone to result in accidents and health concerns. Workers may be injured or have accidents if there aren't enough safety precautions in place (sometimes resulting in fatalities). The Covid-19 pandemic is a major concern as the virus transmits one to another. The workplace environment needs to be adjusted.		
Occupational Health and Safety	Bhomra Land Port	Substantial	Low	The survey result shows that 21.25% of respondents are labor. Workers may be exposed to a variety of health risks and hazards while working on a construction site. Accidents and health hazards are likely to occur during excavation, operation of construction vehicles such as excavators and dump trucks, operation of crusher plants, and operation of quarry sites. In the absence of adequate safety measures, workers may sustain injuries and accidents (sometimes resulting in fatalities). The Covid-19 pandemic is a major concern as the virus transmits from one to another. Workplace environment needs to be adjusted accordingly to avoid getting affected.		
ESS 3 Resource Eff	ESS 3 Resource Efficiency and Pollution Prevention Management					
Landscape aesthetic	Benapole Land Port	Substantial	Moderate	The stockpiling of materials, construction excavation for structures, acquiring of agricultural land, clearance of vegetation, cutting of trees, filling of ponds, are some of the issues related to the general aesthetics. Long-term effect due to acquiring agricultural land, removal of vegetation and cutting of trees. It is assumed that the project will not impact on ground water level significantly in both Benapole and Bhomra.		

ESF Standards,	ESF Standards, Environmental and Social risks and impacts	Risk Rating		
and Social risks		Construction stage	Operation stage	Rationale
	Bhomra Land Port	Moderate	Moderate	
Land was about	Benapole Land Port	Substantial	Moderate	Acquiring agricultural property, water bodies, barren ground, and settlement (residential and commercial) within the AOI is required to expand this existing port area. 33.3 percent of the land covered in the study area is agricultural land, 9.38 percent is vegetation, 22.98 percent is homestead, and 11.32 percent is water body. Barren land and flood plains will be used temporarily for labor camps, crusher sites, worker camp sites, and spoil disposal before being altered during the building period. As a result of the improved transportation infrastructure, several commercial activities will begin throughout the operation phase.
Land use change	Bhomra Land Port	Substantial	Moderate	Expanding this existing port area requires acquiring agricultural land, water bodies, barren land, and settlement (residential and commercial) within the AOI. In the study area major land cover consists of 39.95% is agricultural land, 23.77% is vegetation, 14.06% is homestead, 5.29% water body. Lands such as barren land and flood plain will be used temporarily for the establishment of labor camps, crusher sites, worker camp sites, spoil disposal, and will be changed during the construction period. Several commercial activities will begin during the operation phase because of improvements to transportation infrastructure.
	Benapole Land Port	Substantial	Moderate	During construction, excavation for land development may result in air pollution. The influence of dust ($PM_{2.5}$ and PM_{10}), NO_x , SO_x etc on settlement areas caused by the operation of crusher plants, batching plants, and other plants as well as construction vehicles, affecting nearby communities and businesses. The traffic will be increased during operation phase which also contribute to the air quality degradation. However, it will be decreased somehow as there are no construction activities at that time.
Air pollution	Bhomra Land Port	Substantial	Moderate	The air quality was already deteriorated due to the stone crushing activities during the field survey period. However, excavation for improvement of land may cause increased air pollution during construction at Bhomra sub-project. The impact of dust on settlement areas caused by the operation of crusher plants, batching plants, plants, construction vehicles nearby may cause air and noise pollution, affecting the nearby settlements, and other establishments. During the operational phase, air pollution is expected to decrease because there will be no ongoing construction activities during that period.
Potential hazards caused by bitumen and other toxic chemicals	Benapole Land Port	Moderate	Low	During the construction process, the use of chemically hazardous materials for roads such as epoxy, gypsum, additives, admixtures, cement, bitumen, and so on is unavoidable. Special precautionary measures should be taken when storing such chemicals. Containers of such chemicals, such as bitumen drums, are frequently damaged during transit, resulting in a leakage in storage areas that are frequently not or inadequately cleaned up afterward.

ESF Standards,	TMS		Rating				
Environmental and Social risks and impacts	Land Port	Construction stage	Operation stage	Rationale			
	Bhomra Land Port	Moderate	Moderate	During the construction process, there will be minimal use of chemically hazardous materials such as epoxy, gypsum, additives, admixtures, cements, bitumen, and so on. Special precautionary measures should be taken when storing such chemicals. Containers of such chemicals, such as bitumen drums, are frequently damaged during transit, resulting in a leakage in storage areas that are frequently not or inadequately cleaned up afterwards. In the operational stage, there will be a facility in the warehouse to store hazardous materials. But BLPA will implement Specific management plan to manage hazardous waste.			
Noise pollution	Benapole and Bhomra Land Port	Substantial	Moderate	Noise pollution is likely due to operation of excavators, crusher plants, batching and concrete-mixing plants, heavy construction materials bearing vehicles and their activities cause inconvenience to nearby settlements in terms of noise pollution. During the operational phase, the noise levels are anticipated to increase due to traffic-related noise pollution; vibrations from engines and tires, and mainly pressure horns.			
Solid waste management	Benapole and Bhomra Land Port	Moderate	Low	Construction activities will produce solid waste (e.g. Excavated material, construction material, Municipal Solid Waste) as well as hazardous waste (used oil, empty drums or replaced parts of construction machinery, used battery, concrete admixture etc.) to some extent. The direct disposal of waste from construction camps and yards during the construction period, as well as income generation activities such as small enterprises along the road, is likely to cause bad odor, blockage and obstruction of roadside drains, traffic congestion, contamination of ground, and river water, and contamination of agricultural land close to the sub-project boundary. With enough waste management facilities in place throughout the operation phase, the dangers will be minimized.			
Pollution of water resources	Benapole and Bhomra Land Port	Moderate	Low	Water quality in existing ponds is likely to deteriorate, particularly during construction due to the disposal of soil and chemical waste from construction sites and camps. During operations, the impact on water sources from vehicle washing, fuel leakage, poor sanitation practices, increased human activities/settlement/market center is very likely.			
Ecosystem Services	Benapole and Bhomra Land Port	Moderate	Moderate	The sub-project areas provide a wide range of ecosystem services to people, including fish, non-timber forest products, and medicinal herbs. Various sub-project activities, including but not limited to the construction of civil works as well as the potential increased risk of landslides, have the potential to impact, e.g. sound pollution, surface water pollution, vibration etc, these services.			
ESS4 Community H	ESS4 Community Health and Safety						
Traffic management	Benapole Land Port	Substantial	Moderate	During construction, controlling traffic along the sub-project boundaries will be difficult. Because this is an existing port location, transportation of construction materials by vehicles may cause traffic congestion. To alleviate the worries, a traffic management plan will be devised by the Contractor that will need to be approved by BLPA prior to the construction. There may be increased traffic when existing land ports are extended, but the well-managed traffic system created by BLPA can minimize traffic congestion.			

ESF Standards, Environmental		Risk	Rating	
and Social risks and impacts	and Social risks	Construction stage	Operation stage	Rationale
	Bhomra Land Port	Substantial	Moderate	Management of traffic along the sub-project corridor will be a challenging task during construction works. The road is narrow hence the movement of construction materials by vehicle may cause traffic jam. A traffic management plan will be prepared that will need to be approved by BLPA prior to the construction to mitigate the concerns.
Traffic and Road Safety	Benapole and Bhomra Land Port	Substantial	Moderate	In the sub-project area, heavy truck cargo movement may cause traffic congestion and accidents. It can be also a major issue during the time of construction and operations of the sub-project, but the establishment of the road infrastructures (signs, zebra, light, median) will help improve road safety. Increasing awareness among the Bangladeshi and Indian drivers will also reduce the rate of accident.
Community Exposure to Health Issues	Benapole Land Port	Moderate	Low	Although the labor influx is expected to be low to moderate, the local host populations may nonetheless be exposed to communicable diseases including STDs. Outside laborers' poor sanitary practices in camps and building sites are likely to result in community health problems. Along the port area, there is a risk of price inflation for goods and commodities. Social unrest and violence can arise as a result of intercultural disparities between migrants and the local population. The sociological surveys, on the other hand, revealed that the community would welcome the project employees and that, with several safeguards in place, such as GRM and Code of Conduct enforcement, the likelihood of confrontation would be minimal. Separate worker housing/labor camps will improve migrant labor's relationship with the community.
and Labour Influx	Bhomra Land Port	Substantial	Low	Because of the constant influx of migrant labor, local host communities are potentially at risk of contracting various communicable diseases, including STDs. Poor sanitation practices by the outside labor force in camps and construction sites are likely to cause community health issues. Workers from various backgrounds and locations are likely to harm society's way of life. There is a risk of price inflation for goods and commodities in the area. Inter-cultural differences between immigrants and the local community may cause social unrest and conflict.
Hazardous Materials	Benapole Land Port	Substantial	Moderate	Handling and transporting hazardous items during construction entails some hazards and consequences. As a result, hazardous materials are likely to pose significant risks or have significant consequences in the sub-project area. The sub-project also includes construction of a new godown for chemical/hazardous materials which will require strict engineering standards. The subsequent transfer of the chemical/hazardous material stocks from the current godown to the new one will require strict protocols to adhere, followed by the demolition of current godown.
iviaterials	Bhomra Land Port	Moderate	Moderate	From the survey, a clear picture has been extracted that the sub-project areas are so dusty and pollution level is moderate due to vehicular movement. The sub-project will employ several hazardous materials and transport them through several local communities along the access road. The handling and movement of hazardous materials during construction period possess some risks but the quantity will be low. Warehouse facilities will include storage of hazardous materials in the operational stage.

ESF Standards, Environmental		Risk	Rating	
and Social risks and impacts	Land Port	Construction stage	Operation stage	Rationale
Emergency Preparedness and Response	Benapole and Bhomra Land Port	Substantial	Substantial	Sub-project poses several risks to local communities, including safety concerns, environmental issues, or regulatory requirements., creating the need to establish emergency preparedness and response within the sub-project AOI.
SEA/SH/GBV	Benapole and Bhomra Land Port	Substantial	Low	SEA/SH/GBV is common phenomenon in Bangladesh because of unequal gender relations and discrimination against women in both the public and private spheres. SEA/SH/GBV is a possibility because of labor influx and stress on local villages. The social survey revealed skewed attitudes toward women's roles in society. However, FGDs with various groups, including women, show that they do not expect the gender gap to worsen because of the influx of labor. A stand-alone SEA/SH plan is already being prepared and will be implemented through the project.
ESS 5: Land Acquis	ition, Restriction	s on Land Use, and I	nvoluntary Resettlemer	it i
Land Acquisition	Benapole Land Port	High	Moderate	A total area of 100.68 acres will be acquired for Benapole Land Port. This is a large area that will include agricultural land, mango gardens, ponds, etc. But the largest chunk of land under proposed acquisition is vacant land.
Land Acquisition	Bhomra Land Port	High	Low	A total area of 61.20 acres will be proposed for Bhomra Land Port.
Economic	Benapole Land Port	High	Low	The impact of economic displacement is currently unknown; during the RAP census survey, the sub-project will learn more about it. However, preliminary research suggests that the economic displacement caused by the extension of port areas, the Contractor's camp, and auxiliary facilities is significant. Individuals, HHs, and businesses are likely to be economically displaced due to the loss of private property and assets (land and housing structures, including trade structures), necessitating compensation and the restoration of livelihoods. Similarly, many micro and small company owners along the AOI of the sub-project are likely to lose their jobs as a result of the upgrade. Both title and non-title holders will be compensated.
Displacement	Bhomra Land Port	High	Low	Social survey indicates that the extent of economic displacement as a result of port areas expansion, contractor's camp, and ancillary facilities is significant. Individuals, HHs, and businesses which are likely to economically displace persons as a result of the loss of private property and assets (land and housing structures, including trade structures), necessitating compensation and the restoration of livelihoods, will be major. Similarly, many micro and small business owners along the sub-project corridor are likely to be economically displaced due to upgrading. Compensation will be paid to both title and non-title holders.
Physical Displacement ESS 6: Bio-diversity	Benapole and Bhomra Land Port	High	Low	Expansion of the proposed area of Bhomra Land Port will necessitate land acquisition and the physical displacement of title and non-title holders. Transect walks and socio-economic surveys along the proposed alignment revealed the presence of structures such as some household, mosque, graveyard, tea stall etc. A site-specific Resettlement Action Plan (RAP) will be developed for this purpose, which will include details on such mitigation provisions. No construction will be started before the RAP is implemented.

ESF Standards,		Risk Rating		
Environmental and Social risks and impacts	Land Port	Construction stage	Operation stage	Rationale
Flora and Fauna	Benapole Land Port	Substantial	Low	Clearing the construction site will entail acquiring extensive agricultural land and removing vegetation, including cutting down trees. The extension of the Benapole Subproject will require the felling of approximately 1200 trees, primarily consisting of large species like Mango, Jackfruit, Koroi, and Segun. In addition to this, around 1600 trees will need to be removed in the Benapole Land Port area, and 250 trees in the Bhomra Land Port vicinity. It's worth noting that the baseline survey findings suggest that the sub-project area is relatively less diverse in terms of its natural flora due to human activity.
	Bhomra Land Port	Moderate	Low	Site clearance for construction will require the acquisition of significant agricultural land, the removal of vegetation, and the cutting down of trees. The extension of the Benapole Subproject necessitates the removal of approximately 250 trees for the Bhomra Land Port expansion. Notably, the baseline survey results reveal that the sub-project area is relatively less ecologically diverse, likely due to human activities.
Protected Area	Benapole and Bhomra Land Port	Low	Low	There is no National Park or wildlife sanctuary within 10km from the sub-project corridor or any habitats of known biodiversity within the sub-project corridor. The nearest ECA Sundarban Reserved Forest is around 85 kilometers away from the Benapole Land port area and 56 km at distance from Bhomra Land Port Area.
ESS 7: Indigenous	Peoples			
Free Prior and Informed Consent (FPIC)	Benapole and Bhomra Land Port	Low	Low	The sub-project will not affect indigenous peoples, their traditional culture, land resources, or territories.
Tangible Heritage	Benapole and Bhomra Land Port	Moderate	Low	Based on preliminary socio-economic survey at proposed area, no impact is expected. The current alignment may have an impact on some mosques/madrasas.
Intangible Heritage	Benapole and Bhomra Land Port	Low	Low	No impact expected based on socioeconomic survey.
ESS 10: Stakeholde	er Engagement a	nd Information Discl	osure	
Continues Engagement of Stakeholders during Implementation	Benapole and Bhomra Land Port	Moderate	Low	There is little understanding of the sub-project and the land acquisition process, Compensation for impacted land, affected private and public structures, and public structure construction
Issues of Related to the sub- project	Benapole and Bhomra Land Port	Moderate	Low	Risks of migrant labours, SEA/SH/GBV, establishment of GRM, hiring of local labour, community health and safety, pay parity between men and women.

6.4 Anticipated Potential Impact and Mitigation Measures Related to ESS

6.4.1 Impacts Related to Assessment and Management of E&S risk and impact (ESS 1)

- 240. Land acquisition will lead to physical and economic displacement at the individual, HH and community levels. The impact of land acquisition, on the other hand, will be disproportionately felt by vulnerable and disadvantaged groups. The sub-project will categorize vulnerable groups (i) having a disability, (ii) being a widow, and (iii) being a senior citizen (age greater than 60). (iv) farmers and to be marginal farmers and landless farmers after acquiring lands.
- 241. Due to land acquisition and civil works, vulnerable groups may lose jobs and other sources of income, land and homesteads, and social networks with the larger community on which they may rely.

6.4.2 Impacts Related to Labor and Working Conditions (ESS 2)

242. BLPA will appoint contractors to carry out civil works, to support core functions, primary suppliers of material/equipment, and as well as for other implementation support. Construction work will necessitate the use of labor as well as associated goods and services.

Sub-project shall comprise the following types of workers:

- 243. The sub-project will comprise the following types of workers. The details are covered in the LMP
 - a. Direct workers
 - b. Contracted workers
 - c. Primary supplier workers
- 244. **Potential labor risks:** Following are the potential risks associated with workers/labors engaged in road construction works.
 - 1. Safety issues while at work like injuries/accidents/ fatalities leading to even death, while at work;
 - 2. Short terms effects due to exposure to dust and noise levels, while at work.
 - **3.** Long term effects on life due to exposure to chemical /hazardous wastes.
 - **4.** Inadequate accommodation facilities at workforce camps, including inadequate sanitation and health facilities.
 - 5. Unclear terms and conditions of employment
 - **6.** Non-payment of wages by Employer.
 - 7. Non-payment of benefits (compensation, bonus, maternity benefits etc.) by Employer
 - **8.** Discrimination in Employment (e.g., abrupt termination of the employment, working conditions, wages or benefits etc.)
 - **9.** Sexual harassment at work
 - **10.** Forces labor trafficking
 - **11.** Security of women work force
 - 12. Inadequate facilities for the children of the workforce at camp sites
 - **13.** Possibility of Gender based violence
 - **14.** Inadequate emergency response system for rescue of labor/ workforce in situations of fire outbreak or any natural calamities like earthquake etc.
 - 15. Health risks of labor relating to HIV/AIDS and other sexually transmitted diseases
 - **16.** Discrimination and denial of equal opportunity in hiring and promotions/ incentives/ training opportunities
 - 17. Absence of grievance mechanism for labor to seek redressal of their grievances
- 245. To mitigate labor risks in road construction projects, prioritize safety through rigorous training and protective equipment. Improve workers' living conditions and clarify employment terms while ensuring timely wage and benefit payments. Accident/Incident Reporting Form needs to be prepared. However, Accident/Incident Reporting Form is given in the Annex I as a sample. Implement measures to prevent discrimination, harassment, and trafficking, and establish emergency response plans, healthcare support, and a transparent grievance mechanism to promote fair treatment and worker well-

being. Moreover, A labor Management plan is needed to be prepared by the Contractor. Sample Labor Management Plan is given in the Annex L

246. Occupational Health and Safety (OHS) Plan: OHS plan will be prepared and implemented by each contractor based on the WBG EHS Guidelines (1997), ESCoPs, mitigation plan, and other relevant standards. The Plan will be submitted for review and approval before contractor mobilization. For labor-intensive maintenance works to be carried out by poor people in rural areas, OHS measures outlined in the Labor Management Procedures will be implemented by PIU.

Mitigation

- 247. The Civil Works Contractor's contractual obligations to manage these negative impacts will be clearly stated, with appropriate mechanisms in place to address non-compliance. Construction bid documents will include environmental, social, health, and safety (ESHS) requirements, such as a list of applicable labor laws and provisions, as well as metrics for contractor reporting regularly.
- 248. To address labor influx, contractor will:
 - Reduce labor influx into the sub-project area, source all unskilled labor from within the sub-project area and its vicinity. Skilled labor would be brought in from outside the sub-project area, either within or outside the district, if unavailable locally.
 - ➤ Develop a Workers' Camp Management Plan that addresses specific aspects of the establishment and operation of workers' camps, such as separating labor camps and material storage areas;
 - Conduct HIV/AIDS, STDs, COVID-19, and other communicable diseases training programs.
 - Create a system for handling complaints at the sub-project level.
 - A SEA/SH/GBV action plan to be prepared by the Implementing agency. This should cover awareness raising, especially among workers and staff, disseminating information to the populace and a specific GRM procedure circulated and understood by those concerned.

6.4.3 Impacts Related to Resource Efficiency and Pollution Prevention and Management (ESS 3)

6.4.3.1 Impact on Physiography

- 249. The Benapole Land Port area has been operational for several decades, and the current building work consists solely of land expansion and enhancement of existing land port amenities. The land will be acquired in a wide range of areas, totaling 100.68 acres. As a result, this project will have a substantial impact on the region's physiography.
- 250. Bhomra Land Port area has existed for a long time and the present construction works involves only expansion of land and development of present facilities of land port. The development sub-project does not cover a wide range of land area. So, there will be no significant impact on the physiography of the region due to this sub-project.

6.4.3.2 Impact on Soil

251. Acquisition of large agricultural land, removal of vegetation, predicted to have a direct impact on topsoil stripping up to a depth of 15cm during the construction phase. Compaction of soil caused by traffic, stockpiles, and temporary facilities is also likely to have an impact on soil structure, which can affect organism activity, water retention capacity, and nutrient retention.

Mitigation Measures for Soil Pollution

252. The contractor will ensure trucks used for transportation of material are covered by tarpaulin and provided tail board, so that enroute spillage and generation of fugitive dust are prevented. All haul roads (paved or unpaved) used for transportation of materials shall be subjected to daily surveillance, especially settlement/residential areas, for dust levels and regular water sprinklers to check air quality is compliant. Trucks in good condition shall only be deployed for operations and shall adhere to predetermined routes.

6.4.3.3 Impact due to Borrow Materials Extraction

The extension of a land port has some impact on the surrounding environment through the extraction of raw materials from borrow sites such as habitat disruption and potential loss of biodiversity, soil erosion leading to water quality degradation, noise, and dust pollution, altered drainage patterns, aesthetic changes in the landscape, disturbances to local wildlife, and challenges in site reclamation post-extraction. Though these impacts are not so adverse.

Mitigation Measures for Borrow Material Extraction

All the impacts have been assessed through available information. Contractors should prioritize the selection of borrow sites in less ecologically sensitive areas to minimize habitat disruption. Effective erosion control measures, such as silt fences and sediment basins, should be in place to prevent soil erosion and protect water quality. Dust and noise pollution can be reduced through dust suppressants, noise barriers, and scheduling noisy activities during less sensitive times. Proper drainage planning and the creation of retention ponds can help manage altered drainage patterns. After extraction, comprehensive site reclamation efforts should be undertaken to restore the borrowed sites to their natural state or for productive use. Due to excavation activities impact will arise but the intensity of the impact is not significant. The estimated amount of soil deposited from the excavation is negligible in respect to the land development area, it can be used in landscaping area.

6.4.3.4 Impact on Water Resources

In Benapole, Betna river and Noadanga Khal are situated within 1 km buffer zone. This river is non-tidal. The suggested route is only 180 meters from the river. Pechor Baor is also within 600 meters of the planned alignment.

There is a river beside the Bhomra sub-project AOI named 'Ichamati'. Ichamati is a transboundary, meandering tidal river. The proposed sub-project is 3 km away from the river so construction activities will not pose any disturbance to it. Therefore, no significant adverse impact is anticipated.

Mitigation Measures for Surface water Pollution

The Contractor shall comply with the national legislation and other regulations currently applied in Bangladesh as they relate to water pollution control.

Mitigation Measures for Groundwater Pollution

- A study shows that deeper ground waters in Southeastern zone of Bangladesh are free of Arsenic and sea water intrusion.¹⁶ So, By Groundwater pumping should be from deep aquifers of more than 300 m to supply arsenic free water. Safe and sustainable discharges are to be ascertained prior to selection of pumps.
- > Tube wells will be installed with due regard for the surface environment, protection of groundwater from surface contaminants, and protection of aquifer cross contamination. Protect groundwater supplies of adjacent lands.

6.4.3.5 Impact on Physical Environment

6.4.3.5.1 Ambient Air Quality

In specific circumstances, if Construction activities are not effectively managed, they have the potential to generate dust emissions. These activities encompass site preparation, excavation, and overall construction, contributing to the release of dust particles (PM_{2.5} and PM₁₀) as well as NOx, SOx, and similar substances. Particularly, earthworks and land filling can expose soil areas prone to generating dust, especially during windy conditions. Dust emissions may occur irrespective of the time of day or night, emphasizing the need for comprehensive dust control measures beyond active construction periods.

¹⁶ https://www.tbsnews.net/bangladesh/new-arsenic-free-groundwater-sources-identified-bangladesh-124318?amp

- 258. Emissions of dust from bulk truck handling and gases from truck handling equipment can be sources of air pollution. Dust will generate due to the use of construction materials (sand, aggregates, cement), movement of construction vehicles and the construction process.
- 259. During the field survey, no brick kiln was found in the sounding area of Bhomra, especially within and/or near the proposed project area. Moreover, the contractors will procure brick chips and crushed stones from Government's authorized sellers who maintain all governmental rules and regulations. Additionally, during the construction period the project area will be surrounded by temporary barriers and no brick or stone crushing activities will be allowed within the project area.
- 260. During the field survey conducted in Benapole, specifically within or near the proposed project area, no brick kilns were identified. This absence of brick kilns mirrors findings asking to those observed in Bhomra. The sourcing of brick chips and crushed stones will be procured from an authorized seller who maintains all governmental rules and regulations by the contractors. Furthermore, to maintain environmental standards, temporary barriers will enclose the project area during construction, prohibiting any brick or stone crushing activities within its vicinity.

Mitigation Measures for Air Pollution

- 261. Dust control measures, such as regular watering of construction sites, application of dust suppressants, and covering loose soil, are crucial to prevent the release of airborne particles. Additionally, employing low-emission construction equipment, implementing proper waste management, and scheduling construction activities strategically can significantly reduce the overall environmental impact. Also, workers should use face masks during construction work. There are some specific mitigation measures need to carry out during construction stage and regularly basis is mentioned here:
 - ➤ Enclosing the crushing process can significantly reduce fugitive dust emissions. This can be achieved by fully enclosed crushers and conveyor belts, equipped with dust collection systems.
 - > The use of water sprays or mist cannons can effectively suppress dust generated during crushing, loading, and unloading activities.
 - Fuel conversion: Replacing fossil fuels with cleaner burning fuels such as natural gas or biogas can significantly reduce emissions of pollutants like particulate matter and sulfur oxides.
 - > Training employees on proper dust suppression practices and the importance of air quality management can contribute to better control of emissions.
 - Planting trees and other vegetation around brick crushing units can act as a natural barrier to dust and improve air quality.

6.4.3.5.2 Impact on Noise & Vibration

- 262. The sub-project area's existing baseline conditions show that the noise level both in day and nighttime is within the Bangladesh standard except for ten locations of Benapole land port.
- 263. The vibration produced by rollers can be transmitted along the ground. This may cause damage to kutcha structures located along the alignment.

Mitigation Measures for Noise Pollution

- 264. Traffic handling equipment and road traffic are two major sources of noise and vibration, which may cause unacceptable levels of stress among local people.
 - Regular maintenance of the machinery, equipment and vehicles shall be carried out to minimize the noise levels. All machinery, equipment and vehicles shall have a definite maintenance schedule and be maintained by the contractor.
 - Nighttime construction activity shall be prohibited if settlement/habitations are located within 500 m of the construction site. There are habitations within the 500m of proposed area.

A temporary noise barrier should be established around the project area. Moreover, workers should use earmuffs in case of high level of noise activity.

6.4.3.5.3 Transboundary Impact

265. During the field visit it is found that the Transboundary Impact will not occur due to this project. But from the Indian border part, 3 km away from South-West of the Bhomra Land Port, there are about 40 Brick fields which spread polluted air into Bangladesh side with the existing pollution which cumulate the total pollution. Besides this the Ichamati River originated from India also carrying silt and flash water during heavy rain in Upper River and affected the lower riparian area which need detail study.

266. However, there is no transboundary impact in Benapole Sub project.

• Mitigation Measures for transboundary impact

267. Major portion of Ichamati river is in India. During the development process, the responsible authority will ensure that there is no pollution caused to the river. Consultation is one of the most important steps of the mitigation process.

6.4.3.5.4 Impact due to the Produced Waste due to Proposed Project

268. The proposed project will generate different types of waste such as.

- **Construction Waste:** includes materials like concrete, wood, metal, and debris generated during the construction and demolition phases.
- Operational Waste: such as packaging materials, food waste, and general refuse
- Hazardous Waste: such as chemicals, oils, or contaminated materials
- Recyclables Waste: such as paper, cardboard, plastics, and metals

269. This increased waste generation will be posed environmental, health, and aesthetic challenges. Inadequate waste management can result in pollution, health concerns, and aesthetic degradation, affecting both workers at the port and nearby communities. It may also deplete valuable resources and lead to legal and regulatory issues.

Mitigation Measures in case of Waste Produced

270. It is crucial to implement effective waste management practices, including recycling and proper disposal methods, while also conducting environmental impact assessments and complying with relevant regulations to minimize the adverse impacts of waste generation associated with the land port extension. So, Waste management plan is needed to be prepared. However, a waste Management Plan is given in the Annex H as a sample.

6.4.4 Impacts Related to Community Health and Safety (ESS 4)

6.4.4.1 Infrastructure, Services and Security

271. During the construction phase, there will be a demand for energy, water, and medical services. The exact nature of these demands is unknown currently, but contractors are expected to use both the electricity grid and on-site generators. Conflict with the community may emerge if the number of laborers and/or the nature of the civil works place a strain on existing infrastructure and natural resources such as water. Throughout the project implementation and operation period emphasized given of security personal. It has also been noted that security building is included in the project scope. As these two are international border always armed forces like BGB, APBN and Immigration police are deployed in these two ports. In addition to the above BLPA will engage adequate number of Ansar to provide the additional to the security services.

6.4.4.2 Transport, Accessibility and Health

272. During the building stage, temporary access to Contractor's camps/establishments may be required depending on camp location. Increased traffic along the corridor and transport routes will also expose communities to health and safety risks because of the sub-project interventions. To address these issues, a traffic management plan would be necessary. In particular, the community may be exposed to increased construction-related traffic and equipment, particularly at certain road sections that include sensitive receptors such as schools and religious institutions.

6.4.4.3 Hazardous and non-hazardous wastes

273. The sub-projects will generate both solid non-hazardous and hazardous wastes during the construction phase. Excavated material, construction material, Municipal Solid Waste, and waste waters are among the non-hazardous wastes expected. The examples of hazardous wastes are used oil, empty drums or replaced parts of construction machinery, used battery, concrete admixture etc.

6.4.4.4 Natural Hazard and Vulnerability

274. The impact due to construction of this sub-project does not alter the vulnerability status of the region. Given site investigation observed and identified the risk due natural calamities like earthquake. Since such events would have potential health and safety hazard to personal or work force or labor or community in vicinity and may get stranded at operational sites.

6.4.4.5 Sexual Exploitation and Abuse (SEA)/ Sexual Harassment (SH)

- 275. The potential labor influx may lead to risk of SEA/SH. A standalone SEA/SH Management Plan is prepared for the ACCESS Program which provides the relevant mitigation measures and risk management procedures for BLPA. The SEA/SH Plan will include a Code of Conduct (CoC) for all the workers in the subproject.
- 276. Child marriage used to be common, but it has significantly decreased in recent years. Although there is no direct dowry in marriage, the participants stated that items, products, and money are exchanged with both parties' consent. A Sexual Exploitation & Abuse (SEA)/Sexual Harassment (SH) Prevention Plan including Gender Based Violence (GBV) is needed to be prepared. However, a sample Table of Content for "Sexual Exploitation & Abuse (SEA)/Sexual Harassment (SH) Prevention Plan including Gender Based Violence (GBV)" is given in the Annex O.

6.4.5 Impact related to Land & Assets (ESS 5)

277. The sub-projects will require land acquisition. In total, 100.68 acres of land for Benapole Port and 61.20 acres of land for Bhomra Land Port will need to be acquired for the proposed sub-project. In the event of an acquisition, the community members demanded that job possibilities for at least one member of the affected family be provided.

Mitigation

- 278. Impacts on land and assets arising pre-construction stage activities will require addressing and mitigating through a mix of compensation, assistance, and relocation arrangements. For this purpose, a Resettlement Action Plan (RAP) will be developed that will contain details of such mitigation provisions. The mitigation provisions include:
 - Payment of compensation at replacement cost will be paid as per the provisions of GoB and WB FSS.

6.4.6 Impacts Related to Biodiversity & Living Natural Resources (ESS 6)

- 279. The site clearance activities for construction activities will involve acquiring large agricultural land, removal of vegetation and felling of trees. About 2,230 trees need to be cut down in Benapole Land port AOI and 3863 trees need to cut down in Bhomra Land Port areas. The baseline survey results indicate that sub-project AOI is relatively less diverse due to human intervention.
- 280. There is no National Park or wildlife sanctuary within 10km from the sub-project corridor or any habitats of known biodiversity within the sub-project corridor. The nearest ecologically critical area Sundarban is 70 km at distance from the sub-project AOI. Therefore, no impact will occur on any ECA.

Mitigation

281. For plantation, only local species that consume less water and have been approved by the forest department will be used. Normally, the department of forest will undertake all such afforestation and maintain it for three years as deposit work. As a result, the ESMP Budget includes a cost provision for Compensatory Plantation. In Benapole Land Port about 1200 trees will be needed to cut down whereas in Bhomra Land Port 250 trees will be needed to cut down.

6.4.7 Impacts Related to Tribal/ Indigenous Population (ESS 7)

282. The surveys indicated that there are no tribal or indigenous people within the sub-project area and the standard is not relevant to the sub-project.

6.4.8 Impact Related on Impacts on Cultural Heritage (ESS 8)

283. The proposed area of the sub-projects road does not have any ancient monuments and/or archaeological site(s); Thus, no impacts are foreseen on ancient monuments and archaeological sites due to the construction of ACCESS sub-project. However, the impact assessment survey has identified few mosques and a few graves in the sub-project influenced area.

• Chance Find Procedure

- 284. Works could impact sites of social, sacred, religious, or heritage value. "Chance finds" procedures would apply when those sites are identified during the design phase or during the actual construction period and the related activity will not be eligible for financing under the project.
- 285. No cultural heritage will be physically affected due to the construction. The ESMP will include chance finding procedures, and chance finding clauses will be included in work contracts with contractors.

6.4.9 Impacts Related to Financial-Intermediaries (ESS 9)

286. Not relevant as there is no financial intermediary involved.

6.4.10 Impacts Related to Stakeholder-Engagement-and-Information-Disclosure (ESS 10)

287. In this sub-project a wide variety of stakeholders are engaged during its sub-project cycle that are associated with activities such as land acquisition, labour influx issues etc.

The stakeholders of the sub-project are the

- (i) Project affected parties: PAP from LA/IR, informal occupants, business, traders, etc.)
- (ii) Other interested parties: civil society, media, traders' associations, chambers of commerce, national/international NGOs, local government institutions, etc.)
- (iii) Disadvantaged and vulnerable groups/peoples: women traders, women-led households among the PAPs, users with physical handicaps, potential SEA/SH survivors, informal occupants, etc.)

6.5 Summary of Impact Potential and Risk Categorization

288. A summary of anticipated negative impacts with risk ratings and estimated efficacy of prescribed mitigation is presented in Table 6.5.

Potential Impacts	Land Port	Duration of Impact	Spatial Extent	Likelihood	Magnitude	Sensitivity	Significance Prior to Mitigation	Significance after Mitigation		
	Pre-Construction Phase									
Land Acquisition and	Benapole Land Port	Long	Local	Certain	High	High	High negative	Moderate negative		
clearance of Private structure	Bhomra Land Port	term			High	High	High negative	Moderate negative		

Table 6.5: Environmental & Social Management Plan for the Proposed Sub-project

Potential Impacts	Land Port	Duration of Impact	Spatial Extent	Likelihood	Magnitude	Sensitivity	Significance Prior to Mitigation	Significance after Mitigation
Utility & Community	Benapole Land Port	Long	Local	Certain	Substantial	High	High negative	Low negative
Property Resources	Bhomra Land Port	term	Local	Certain	Moderate	Moderate	Moderate negative	Low negative
Labour Management	Benapole Land Port Bhomra Land Port	Short term	Local	Certain	Moderate	Mild	Moderate negative	Low negative
Agricultural resources, trimming of	Benapole Land Port	Long	Local	Certain	Substantial	Substantial	High negative	Low negative
vegetation and trees cutting	Bhomra Land Port	term			Moderate	Mild	Moderate negative	Low negative
Socio- economic conditions	Benapole Land Port Bhomra Land Port	Short term	Local but beyond project footprint	Certain	Moderate	Moderate	Moderate negative	Low negative
Pond and	Benapole Land Port	Long	Local	Certain	Substantial	Substantial	High negative	Low negative
ditches	Bhomra Land Port	term			Moderate	Mild	Moderate negative	Low negative
				Construction	Period			
Land and	Benapole Land Port	Short		Certain	Moderate	Moderate	Moderate negative	Low negative
agricultural resources	Bhomra Land Port	term	Local		Moderate	Moderate	Moderate negative	Low negative
Removal of Topsoil	Benapole Land Port Bhomra Land Port	Short term	Local	Certain	High	Moderate	Moderate negative	Low negative
Impact on	Benapole Land Port	Long	Local but	Combain	High	Moderate	Moderate negative	Low to
Surface Water	Bhomra Land Port	term	beyond project footprint	Certain	Moderate	Moderate	Moderate negative	moderate negative
Impact on Groundwater	Benapole Land Port Bhomra Land Port	Long term	Local but beyond project footprint	Certain	High	Moderate	Moderate negative	Low to moderate negative
Impact on Air Quality	Benapole Land Port Bhomra Land Port	Short term	Local	Certain	Substantial	Moderate	Moderate negative	Low negative

Benapole Land Port Short Local Certain High Moderate Low negative	Potential Impacts	Land Port	Duration of Impact	Spatial Extent	Likelihood	Magnitude	Sensitivity	Significance Prior to Mitigation	Significance after Mitigation
Impacts on Noise Bhomra Land Port Bhomra Land Port Long Benapole Land Port Local Lerm Local Lerm Local Lerm Benapole Land Port Local Lerm Local Lerm Local Lerm Local Land Port Local Land Local Local Local Land		-							J
Notice Benapole Land Port Long Benapole Land Port Long Benapole Land Port Benapole Land Port Long Benapole Land Port Benapole Land Port Local Certain Moderate Mild Moderate Noderate No		Port	1	Local	Certain	High	Moderate		
Port Benapole Land Port Port Log Bhomar Land Port Local Certain Moderate Moderate Moderate Low negative	Noise		term	2000.	00.00	6		negative	negative
Local but but but but but but but but beyond term Land Port Long but beyond term Land Port Land Port Land Port Land Port Land Port Land Safety Benapole Land Port Land Port Land Port Land Port Land Safety Benapole Land Port Land Safety Benapole Land Port Land Safety Benapole Land Safety Benapole Land Port Land Port Land Safety Benapole Land Port Land Safety Benapole Land Port Land Safety Benapole Land Port Land Port Land Port Land Safety Benapole Land Port Land Port Land Port Land Port Land Land Port Land Land Port Land Land Port Land Port Land Port Land Land Port Land Land Port Land Land Port Land Port Land Port Land Port Land Land P		Port							
Impacts on homestead biodiversity Impacts on homestead biodiversity Impact						High	Moderate	_	
Bonar Land Port Land Port Short Local Certain Moderate Mild Moderate Low negative negative			Long		Certain	111611	Wioderate	negative	negative
Port Footprint			term	project	Certain	Moderate	Mild		_
Coccupational health and safety Bhomra Land Port Short Bhomra Land Port Long Bhomra Long Bhomra Long Bhomra Long Bhomra Long Bhomra Long Bhomra Long Local Low Low Low Low Low Low Regative Regative Regative Regative Regative Regative Regative Regative Regative Rega				footprint		Wioderate	IVIIIG	negative	negative
Doct path health and safety Bhomra Land Port Benapole Land Port Bhomra Land Port Long Long Bhomra Long Bhomra Land Port Bhomra Land Port Long Long Bhomra Land Port Long Bhomra Long Bhomra Long Bhomra Long Bhomra Long Bhomra Long Bhomra Long		-							
safety Bonara Land Port Long Bonara Land Port Bonara Land Land Port Bonara Land Port			Short	Local	Cortain	Modorato	Modorato		
Port Benapole Land Port Short Benapole Land Port Short Benapole Land Port Short Local Certain Moderate Modera			term	Local	certain	Moderate	Wioderate	negative	
Community health and safety (H&S) Bhomra Land Port SEA/SH Air Quality Alic Quality Moise and Vibration generation Soli and groundwater ageneration Soli and groundwater ageneration Soli and groundwater ageneration Soli and groundwater ageneration Short Local Local Certain Moderate Alic Quality Soli and groundwater ageneration Soli and groundwater ageneration Short Local Certain Moderate Alic Quality Soli and groundwater ageneration Soli and groundwater ageneration Short Local Certain Moderate Moderate and M									
Port						Himb	N.A. alamata	Moderate	
Second S	•		Short	1 1	Contain	High	Moderate	negative	
Waste Disposal management SEA/SH Benapole Land Port Short Bhomra Land Port SEA/SH SEA/SH Benapole Land Port Short Bhomra Land Port Benapole Land Port Air Quality Air Quality Air Quality Air Quality Sea and Port Benapole Land Port Benapole Long Benapole			term	Local	Certain			Moderate	
Waste Disposal management						Moderate	Moderate	negative	negative
Waste Disposal management		-				111.1		Moderate	Low
Benapole Land Port Short Benapole Land Port Benapole Land Port Short Local Certain Substantial Moderate Moderate Low negative Noderate Low negative Noderate Low negative Noderate N			Short			High	Moderate	negative	negative
SEA/SH	-		term	Local	Certain			Moderate	Low
SEA/SH Benapole Land Port Short Bhomra Land Port Benapole Land Port Short Bhomra Land Port Land Port Bhomra Land Port Land Port Land Port Land Port Soil and groundwater quality Port Bhomra Land Port Land Port Soil and Benapole Benapole Land Port Soil and Brown Soil and Benapole Bhomra Land Port Soil and Brown Soil and Brown Bhomra Land Port La						Moderate	Moderate		negative
SEA/SH Port Short Erm Local Certain Substantial Moderate Moderate Low negative		-							
SEA/SH			Short					Moderate	Low
Port Post Construction Period Air Quality	SEA/SH	_	1	Local	Certain	Substantial	Moderate		
Post Construction Period Benapole Land Port Long Bhomra Land Port Soil and groundwater quality Port Land Bhomra Land Port Long Land Port Land Port Long Land Port Land Port Long Long Low negative Noderate Noder									
Air Quality Air Quality				Po	ost Constructi	on Period			
Air Quality Port Long Bhomra Land Port Noise and Vibration generation Soil and groundwater quality Port Bhomra Land Port Soil and groundwater quality Port Certain Land Port Certain Moderate Mild Moderate Low Noise and Vibration generation Land Port Soil and groundwater quality Port Certain Moderate Mild Moderate Low negative negative Noise and Vibration generation Land Port Soil and groundwater quality Port Certain Moderate Mild Moderate Noise and Port Long Local Certain Moderate Mild Moderate Noise and Port Long Local Certain Moderate Mild Moderate Noise and Port Long Local Certain Moderate Mild Noise and Port Long Local Certain Moderate Moderate Noise and Port Low Noise and Port Long Local Certain Noise and Port Low Noise and P		-							
Noise and Vibration generation Soil and groundwater quality Generation of Solid Waste and Hazardous Waste Waste and Hazardous Waste and Hazardous Waste and Hazardous Waste and Hazardous Waste and Land Port Land Land Port Land Land Port Long Local Certain Moderate Mild Moderate Mild Moderate Mild Moderate Mild Moderate Mild Moderate Mild Moderate Negative Moderate Mild Moderate Negative Moderate Moderate Moderate Negative Negativ	Air Quality		Long	Local	Certain	Moderate	Moderate	Moderate	Low
Noise and Vibration generation Soil and groundwater quality Port Land Port Low negative Low n	All Quality		term	Local	Certain	Woderate	Wioderate	negative	negative
Noise and Vibration generation Soil and groundwater quality Bhomra Land Port Long Local Certain Moderate Mild Moderate negative Moderate negative Noise and Vibration generation Soil and groundwater quality Port Benapole Land Port Land Port Certain Moderate Mild Moderate negative Moderate negative Moderate negative Moderate negative Moderate negative Moderate negative Noise and Moderate negative Moderate negative Moderate negative Moderate negative Noise and Moderate negative Noise and Hazardous Moderate negative Moderate negative Noise and Noise and Noise and Noise negative negative Noise and Noise									
Noise and Vibration generation Soil and Port Land Port Soil and groundwater quality Bhomra Land Port Certain Moderate Mild Moderate negative Noise and Vibration generation Soil and Benapole groundwater quality Port Bhomra Land Port Certain Moderate Mild Moderate negative Noderate negative Moderate negative Moderate negative Moderate negative Moderate negative Noderate negative									
generation Bhomra Land Port Soil and groundwater quality Port Long Land Port Benapole Land Port Long Solid Waste and Hazardous Waste			Long	Local	Cortain	Madarata	Mild	Moderate	Low
Soil and Benapole groundwater quality Port Long Local term Land Port Generation of Solid Waste and Hazardous Waste Waste			term	LOCAI	Certain	Moderate	IVIIIU	negative	negative
groundwater quality									
quality Port Long Bhomra Land Port Generation of Solid Waste and Hazardous Waste Waste Local Certain Moderate Moderate Noderate Noderate Noderate Noderate Noderate Negative Low Negative Low Low Negative Noderate Noderate Noderate Noderate Noderate Negative									
Bhomra Land Port Generation of Solid Waste and Hazardous Waste Waste	-		Long			NA - 1 .		Moderate	Low
Generation of Solid Waste and Hazardous Waste	, ,		_	Local	Certain	Moderate	Mild	negative	negative
Generation of Solid Waste and Hazardous Waste Waste									
of Solid Waste and Hazardous Waste Waste Long Hazardous Waste Waste	Generation	Benapole						Moderate	Low
Waste and Hazardous Local Local Certain Low Low Low Low negative negative	of Solid		Long			Moderate	Moderate		
Waste Land Low Low negative negative			_	Local	Certain			Low	low
I Port I I I I I I I I I I I I I I I I I I I		Land Port				Low	Low	negative	negative

Potential Impacts	Land Port	Duration of Impact	Spatial Extent	Likelihood	Magnitude	Sensitivity	Significance Prior to Mitigation	Significance after Mitigation
Road Accidents/	Benapole Land Port	Long	Local	Likely	Moderate	Mild	Moderate	Low
Road safety	Bhomra Land Port	term				Willia	negative	negative
Community Health and	Benapole Land Port	Long	Local	Likely	Moderate	Mild	Moderate	Low
safety	Bhomra Land Port	term					negative	negative
Traffic	Benapole Land Port	Long	Local		Moderate	Mild	Moderate negative	Low negative
Congestion	Bhomra Land Port	term	LOCAI	Likely	Low	Mild	Low negative	Low negative
SEA/SH	Benapole Land Port	Short	Local	Certain	Substantial	Moderate	Moderate negative	Low
	Bhomra Land Port	term					_	

6.6 Environmental and Social Management Plan (ESMP)

6.6.1 General

289. This chapter outlines the framework for assessing and managing environmental and social issues in different sub-projects. It also provides necessary procedures and tools for screening and assessing environmental and social impacts. The environmental and social assessment of several sub-projects needs to be carried out based on the provisions of the ECA'1995, ECR'1997 and recently updated ECR-2023 of GoB and the relevant World Bank's Environmental and Social Standards (ESSs). BLPA will maintain a budget provision in the Bill of Quantities (BOQ) as a provisional sum for the costs associated with utility relocation and reconstruction. The Contractor will engage in communication and coordination to facilitate the execution of utility relocation and reconstruction work. They will procure completion and payment certificates from the utility-providing authorities, which will be submitted to BLPA. Subsequently, BLPA will issue the bill to the contractors. BLPA will engage in consultation with the community to identify suitable locations for reconstruction, ensuring the reconstruction of these properties accordingly.

Table 6.6: Environmental & Social Management Plan for the Proposed Sub-project

		Table 6.6: Environmental & Soci	al Management Plan for the Proposed Sub-project		
Issues/ Parameters	Land Port	Environmental & Social Impacts	Mitigation Measures	Implementation Agency	Supervision Agency
(a) Pre-constru	ction Phase				
Land Acquisition and clearance of Private structure	Benapole Land Port	 A large amount of land must be acquired for the subproject. In total 100.68 acres of land will need to acquire for the proposed project. Land acquisition will lead to loss of land for both title and non- titleholders and cause disruption in income and livelihood streams for individual and groups of people. 	 Resettlement Action Plan will be developed when the final alignment and designs are decided. The payment of compensation and removal of private assets will be carried out in line with the RAP. Payment of compensation at replacement cost will be paid as per the provisions of GoB and WB ESS Encroachers and squatters (those mostly live near Bhomra) will be 	PIU supported by I-NGO	BLPA
	The sub-project will require 61.20 acres land. Land acquisition will lead to loss of land for both title and non-titleholders and cause disruption in income and livelihood streams for individual and groups of people.		paid compensation in line with the agreed entitlement matrix along with titleholders.		
Utility & Community Property Resources	Benapole and Bhomra Land Port	Due to sub-project activities, there will be an impact on common property resources (including religious places, retaining walls and compound walls, etc) due to sub-project activities.	BLPA will relocate or rebuild all community utilities and properties as per provisions listed in the RAP and ESMP. This will be carried out in consultation with the community	Contractor/ PDB	CSC/PIU
Labour Management	Benapole and Bhomra Land Port	The Contractor will hire unemployed labor from the local community where possible to give them maximum benefit from the project	 The LMP should guide the PIU and Contractors Set up and run a workers' GRM consistent with the provisions of the LMP 	Contractor	CSC/PIU
Agricultural resources, trimming of	Benapole Land • Loss of standing crops, trees, grass and bushes from land acquisition, including at substation sites		 Provide adequate compensation to the owners on time before beginning vegetation clearing. Tree plantation program need to be arranged according 	PIU/CSC	BLPA
vegetation and trees cutting	Bhomra Land Port	 About 250 trees in Bhomra Land Port, standing crops (if any), grass and bushes of substation sites and construction camp sites 	Ensure timely compensation is given to property owners before commencing vegetation clearance.		
Socio- economic conditions	Benapole and Bhomra Land Port	Employment opportunities for the local people especially for PAPs.	Employ local people specially PAPs for the sub-project activities as much as possible.	Contractor, CSC	PIU

Environmental Issues/ Parameters	Land Port	Environmental & Social Impacts	Mitigation Measures	Implementation Agency	Supervision Agency
	Benapole and	Loss of fish culture, ponds and ditches	Adequate cross drainage structures will be provided for all ditch areas and ponds on both sides of the road.		
Pond and ditches	Bhomra Land Port		 Sufficient cross drainage structures will be installed to facilitate water flow across ditches and ponds on both sides of the road. No construction will be undertaken during high flood when water depth usually reaches a maximum of 6m 	Contractor	CSC/PIU
Air Pollution due to brick industry	Benapole and Bhomra Land Port	The brick crushing industry resulting in environmental and health impacts which are major concern	 The project area will be surrounded by temporary barriers. No Brick or stone crushing activities will be allowed within the project area. 	Contractor	PIU
(b) Construction	Phase				•
Land and agricultural resources	Benapole and Bhomra Land Port	 Unanticipated impacts on the property including land and structures. Loss of agricultural land causes a temporary disruption of farming activities, damage to crops, bunds, canals and drains. 	 Follow design drawings and implement careful construction practices to avoid damage to existing structures (e.g., buildings) and roads, crops, bunds, canals and drains. Defining the work zone and preventing incursions outside the agreed-upon impact zone. 	Contractor	CSC/PIU
Removal of Topsoil	Benapole and Bhomra Land Port	 During the construction phase, topsoil stripping up to a depth of 15cm is expected to be directly influenced by clearing and grubbing. Compaction of soil caused by traffic, stockpiles, and temporary facilities is also likely to have an impact on soil structure, which can affect organism activity, water retention capacity, and nutrient retention. Heavy machinery used during extraction can compact the soil, reducing its porosity and water infiltration capacity. This can lead to decreased plant growth and increased soil erosion. Extraction of Borrow material extraction can be degraded soil quality by causing compaction and altering its natural composition, which can impede plant growth and disrupt ecosystems. These alterations may require extensive soil remediation efforts to restore its fertility and ecological functions. 	 The construction debris from all operational areas shall be regularly scavenged and disposed of at identified disposal sites (e.g. Kagmari Road, Ward No 4, Benapole) or those approved by District administration (e.g., Binerpota, Satkhira). Contractors should prioritize less ecologically sensitive areas for site selection, implement erosion control measures, reduce dust and noise pollution with suppressants and barriers, plan proper drainage, create retention ponds, and conduct site reclamation for ecological restoration or productive use post-extraction. 	Contractor	CSC/PIU

Environmental Issues/ Parameters	Land Port	Environmental & Social Impacts	Mitigation Measures	Implementation Agency	Supervision Agency
Impact on Surface Water	Benapole and Bhomra Land Port	and the river. Construction activities may have localized and temporary impacts. Shall be regularly inspected and maintained to always ensure proper and efficient operation and particularly following rainstorms. The Contractor shall ensure that no tools or machinery are washed in any water source or areas that drain into an existing watercourse.		Contractor	CSC/PIU
Impact on Groundwater	Benapole and Bhomra Land Port	The availability of water to locals may be harmed by uncontrolled water extraction.	 Tube wells will be installed with due regard for the surface environment, groundwater protection from surface contaminants, and protection of aquifer cross contamination. Pumping of groundwater should be from deep aquifers of more than 300 m to supply arsenic free water. Safe and sustainable discharges are to be ascertained prior to selection of pumps. 	Contractor	CSC/PIU
Impact on Air Quality	Benapole and Bhomra Land Port	 Emissions from construction related vehicles and machinery. Dust suspension due to frequent vehicle/trucks movement in roads & construction works. Health hazard to labors and residents/ workers due to dust spreading. 	 Dust generation will be restricted as much as possible and water sprinkling should be ensured as appropriate, especially where earthmoving and excavation are carried out. Emissions from construction vehicles/equipment and traffic will comply with World Bank EHS guidelines and will be monitored. Training employees on proper dust suppression practices and the importance of air quality management can contribute to better control of emissions. The use of water sprays or mist cannons can effectively suppress dust generated during crushing, loading, and unloading activities. 	Contractor	CSC/PIU
Impact on Noise	Benapole and Bhomra Land Port	 During construction on the land, noise levels produced by vehicles, machinery, concrete mixing, and other construction activities will exceed the applicable standards and may cause nuisance to local community. Hearing hazards to labors and residents. 	 Regular maintenance of the machinery, equipment and vehicles shall be carried out to minimize the noise levels. All machinery, equipment and vehicles shall have a definite maintenance schedule and maintained by the contractor. Environmental measures such as construction of noise barriers shall be constructed for the identified sensitive receptors well before commencement. 	Contractor	CSC/PIU
Occupational health and safety	Benapole and Bhomra Land Port	Health & safety risks of construction workers during the construction period	Reduce labor influx into the sub-project area, source all unskilled labor from within the sub-project area and its vicinity. Skilled labor would be brought in from outside the sub-project area, either within or outside the district, if unavailable locally.	Contractor	CSC/PIU

Environmental Issues/ Parameters	Land Port	Environmental & Social Impacts	Mitigation Measures	Implementation Agency	Supervision Agency
			 During the COVID-19 pandemic, temperature checks to be carried out at the worksite entrance at the start of shift, and records of all suspected and confirmed cases to be kept. Require workers to observe the EHS Guideline on Construction and Demolition. Personnel must have a record of attending an appropriate course on electrical safety and working at height, and they must be adequately trained and qualified to operate on electrical equipment and at height. Develop a Workers' Camp Management Plan that addresses specific aspects of the establishment and operation of workers' camps, such as separating labor camps and material storage areas; Organize training initiatives addressing HIV/AIDS, STDs, COVID-19, and various communicable diseases. Establish a complaint management system at the sub-project level. Require the implementing agency to develop a comprehensive plan for addressing SEA/SH/GBV, including activities like worker and staff awareness campaigns, community information dissemination, and clear guidelines for the Gender and Risk Management procedure that are widely understood by relevant stakeholders. 		
Community health and safety (H&S)	Benapole and Bhomra Land Port	 Community health and safety such as the toppling of concrete poles, traffic and accidents, the emergency spill of materials, and access of villagers to dangerous working areas. Human trafficking may occur as migrant labor will come from different part of the country and due to border area, some concern regarding human trafficking may arise. Conflicts or disputes among workers can arise in labor camp environments due to various factors like cultural differences, work-related stress, or personal issues. 	 Residual water must be avoided since it might serve as a breeding ground for mosquitoes and other insects. Provide signs detailing site and office contacts in the event of a grievance during construction. Do not leave hazardous conditions (e.g., unlit open excavations without means of escape) overnight unless no access by the public can be ensured Prevent standing water as it may become a breeding habitat for mosquitoes etc. During construction, provide signage detailing site and office contacts in case of grievance. BLPA deployed security guard as they are trained in conflict resolution techniques can help de-escalate tense situations, maintain order, and promote a peaceful working environment. Contractor will prepare of Traffic Management Plan and implement during construction period to reduce the traffic jam. In case of Emergency, Emergency Response Plan will be developed and implemented by the contractor. 	Contractor	CSC/PIU

Environmental Issues/ Parameters	Land Port	Environmental & Social Impacts	Mitigation Measures	Implementation Agency	Supervision Agency
Waste disposal management	Benapole and Bhomra	The handling, storage, and disposal of waste, both on and off-site, may pose several risks such as to (human health Tuberculosis, pneumonia, diarrhoea, tetanus, whooping cough etc) and the environment (air pollution, water and soil contamination.).	 Contractor should prepare a Waste management Plan so that wastes and debris should be disposed properly. Construction debris must be stockpiled and removed to a safe site; Do not drop or expose any debris while transporting; Minimize waste materials production by 3R (Reduce, Recycle and Reuse) approach. 	Contractor	CSC/PIU
SEA/SH	Benapole and Bhomra	Sexual harassment, exploitation and abuse at work Health risks of labor relating to HIV/AIDS and other sexually transmitted diseases	 Integrate SEA/SH/GBV into existing IEC strategy/materials, GRM, safety talks, toolbox meeting and regular trainings. Enforce the Code of Conduct (COC) Training/orientation of labors on occupational health and safety issues. Identify hotspots for SEA/SH/GBV within the sub-project include construction work and labor camps alongside local communities, schools, vocational training centres and, migrant laborers residing in rented accommodations within the villages. Set up and run a SEA/SH compliant GRM as outlined in the project SEA/SH Risk Mitigation and Action Plan 	Contractor	CSC/PIU
(c) Operation Ph	ase				
Air Quality	Benapole and Bhomra	Due to loading and unloading activities and Vehicle movement dust generation and increased gas emission.	 Sweeping yards and handling areas on a regular basis Keeping transfer equipment in good functioning order (e.g., cranes, forklifts, and trucks). Introduction of innovative technology and fuel sources that will significantly reduce GHG emissions; To sink GHG, trees should be planted in the sub-project area. 	E&S Cell	BLPA
Noise & Vibration	Benapole and Bhomra	Noise sources in port operations include cargo handling, vehicular traffic, and loading / unloading containers and ships.	 In the planning stage, consideration should also be given for developing vegetation, tree plantation, and tall boundary walls around the port facilities to reduce noise and dust levels. Alter operations schedules to avoid noise pollution during nights and weekends; 	E&S Cell	BLPA
Soil and groundwater quality	Benapole and Bhomra	 Due to storing of chemicals/ perishable organic export & import materials and other solid and liquid waste dumping – Leakage and spillage of cargo storages including fuels, waste disposal sites and accidents. Spills of fuels may occur due to accidents (e.g., collisions, groundings, fires), and storage facilities for backup generators. 	 Oil and chemical-handling facilities should be located with consideration of natural drainage systems; Ports should include secondary containment for above ground liquid storage tanks and tanker truck loading and unloading areas; Hazardous materials storage and handling facilities should be constructed away from active traffic and protect storage areas from vehicle accidents; 	Port Operator	BLPA

Environmental Issues/ Parameters	Land Port	Environmental & Social Impacts	Mitigation Measures	Implementation Agency	Supervision Agency
			 Fuelling equipment should be inspected daily to ensure all components are in satisfactory condition; Preparation of spill prevention, control and countermeasure plan by the BLPA. 		
Waste water, Oil, Hazardous Waste etc.	Benapole and Bhomra Land Port	 Oil, grease etc. from machinery; Stored Hazardous material in the port. Solid waste from waste; Waste water from washing and sprinkling; and Sanitary waste from staff toilets. 	 Transport waste of dangerous goods, which cannot be recycled, to a designated disposal site approved by DOE. Vehicles transporting solid waste shall be covered with tarps or nets to prevent spilling waste along the route Provide absorbent and containment material (e.g., absorbent matting) where hazardous material is used and stored and personnel trained in the correct use. 	Port Operator	BLPA
Road Accidents/ Road safety	Benapole and Bhomra Land Port	 The increased vehicular movement and speed may result in road safety issues like traffic accidents. The accidents may also be due to tiredness. The vehicles may not follow speed limit having widened and free road which may cause road accidents. 	 By enforcing speed limits and imposing penalties on the traffic violators will ensure the road safety. Traffic signs will be provided to facilitate road users about speed limits, rest areas, eating establishments etc. Warning messages will also be displayed at appropriate locations to aware drivers about likely accidents due to over speeding. All the lanes, median, sharp bends will be reflectorized to facilitate travellers in the nighttime. Proper lighting arrangement on the proposed highway will be done at required places. The BRTA rules should be followed strictly in every relevant case. 	Port Operator	BLPA
Community Health and safety	Benapole and Bhomra	Improper health and safety policy maintained at the site may lead to outbreak of different diseases to the surrounding communities / public through the sickness	 Proper health and safety plan should be prepared by the Contractors prior to the after construction and act accordingly to avoid road accidents and health hazards of the surrounding project community. 	Terminal Operator	BLPA
Traffic Congestion	Benapole and Bhomra	Traffic congestions, affecting workers and local people and disrupting user's routines.	 Implement road safety measures (such as safety signboards, flagmen, speed breakers, zebra crossings, etc.). Temporary crosswalks or bridgeways will be provided to ensure the safety of the workers and the public. 	Port Operator	BLPA
SEA/SH	Benapole and Bhomra	Sexual harassment, exploitation and abuse at work including with the port users	 Enforce the Code of Conduct (COC) among officials/workers involved in the running/management of the port Training/orientation on SEA/SH occupational health and safety issues. Set up and run a SEA/SH compliant GRM as outlined in the project SEA/SH Risk Mitigation and Action Plan 	Respective land port authority	BLPA

6.7 Environmental and Social Monitoring Activities and Cost Plan

6.7.1 General

290. This chapter outlines the framework for assessing and managing environmental and social issues in different sub-projects. It also provides necessary procedures and tools for screening and assessing environmental and social impacts. The environmental and social assessment of several sub-projects need to be carried out based on the provisions of the ECA'1995 and ECR'1997 and also on updated on 2023 of GoB and the relevant World Bank's Environmental and Social Standards (ESSs).

6.7.2 Objectives of the ESMP

- 291. An ESMP will be used to implement environmental mitigation measures and environmental monitoring requirements. The ESMP describes the environmental impacts, environmental and social mitigation measures, environmental monitoring requirements, and environmental supervisor responsibilities.
- 292. The ESMP is required because it will manage the environment by offsetting negative impacts with possible mitigation measures and enhancing positive impacts within the sub-project's allocated funds. As a result, the following are the primary goals of the ESMP for the proposed sub-project:
 - Encourage good management practices through sub-project planning and commitment to environmental issues.
 - To provide rational and practical environmental guidelines to aid in reducing the potential environmental impact of activities.
 - Aids in the reduction of environmental disturbance (physical, biological and ecological, socioeconomic, cultural, and archeological);
 - To combat all forms of pollution, monitor air, noise, land, water, waste, energy, and natural resources.
 - Flora and fauna that are sensitive or endangered must be protected.
 - Stop land degradation;
 - Adopt best practices in waste management for all types of waste (liquid and solid), with a focus
 on waste prevention, minimization, recycling, treatment, and disposal.
 - Employees and contractors should be trained and made aware of their environmental obligations and compliance.
 - Reduce environmental risk and improve Health, Safety, and the Environment (HS&E).
 - Increase efficiency by reducing consumption and conserving energy-diminishing resources.
 - Visual Inspection during project implementation period with specific frequencies.

Table 6.7: Environmental Monitoring Activities during Construction Stage (Qualitative Aspects) Bhomra and Benapole

No.	Environmental Impact	Means of Monitoring Means of Monitoring	Location	Frequency	Implementing Organization	Monitoring Organization
1	Dust/Air pollution	 Check if proper maintenance of vehicles and equipment is ensured to reduce smoke. Check availability of equipment for watering in case of dust generation areas. Collection Air and Noise sampling 	Every location of sub-project activity -Sub-project site where construction is in progress near settlement / habitation area	Daily/Monthly	Contractor	CSC/ PIU
2	Landscape/ Topography	Consultation with adjacent households and BLPA authority to get opinion on work being completed.	Along the sub-project's corridor	Construction stage/Monthly inspection	Contractor	CSC/ PIU
3	Ground Water quality	Turbidity and oil form.	Construction sites of sub-project activity.	Weekly	Contractor	CSC/ PIU
4	Surface water quality	Changes surface water quality	Nearby River and Pond	Quarterly during the construction phase	Contractor	CSC/ PIU
5	Soil pollution	Odor Visual Inspection	Construction sites of sub-project activity.	Daily	Contractor	CSC/ PIU
6	Solid waste management/ Hazardous waste management	 Check collection records/ registers and storage of waste Check proper disposal of waste. Check storage of hazardous material. 	Construction site and camp and designated waste disposal areas	Daily	Contractor	CSC/ PIU
7	Sanitation	Check if sanitation facilities (Connection to the septic tank and soak pits)—provision of using mask, keeping first aid boxes, sanitation system.	Construction sites of sub-project activity.	Daily	Contractor	CSC/ PIU
8	Working conditions	Hard hat, safety belt, scaffolding, traffic safety, Safety Shoe, water spraying	Construction sites of sub-project activity.	As and when required	Contractor	CSC/ PIU
9	Health and Safety	Monitoring of health and safety of workers and number of accidents.	Construction site and construction camp	As and when required	Contractor	CSC/ PIU
10	Tree cutting	Visual inspection to ensure the removal of trees in time and avoid removing any additional tree other than the ones that have been identified.	Along the sub-project corridor	Before the site clearance	Contractor	CSC/ PIU
11	Accident	Number of accident and near-miss encountered	Construction sites of sub-project activity.	As and when required	Contractor	CSC/ PIU
12	Danger and Safety Signs	Danger and warning signs for occupational and public safety; temporary crosswalk or bridgeways	Construction sites of sub-project activity.	Once a Monty or when required	Contractor	CSC/ PIU
13	Housekeeping	Ensure hygiene and healthy environment in labour camp	Construction sites of sub-project activity.	Weekly	Contractor	CSC/ PIU

No.	Environmental Impact	Means of Monitoring	Location	Frequency	Implementing Organization	Monitoring Organization
14	Site clean-up and restoration of sub- project area	Site and surroundings of the sub-project area will be restored and clean up after completion of the construction activity	Construction sites of sub-project activity.	Once prior to commissioning	Contractor	CSC/ PIU
15	Drainage Congestion	Visual Inspection	Construction sites of sub-project activity.	Weekly	Contractor	CSC/ PIU
16	Community health & safety/ Grievance	Number of grievances registered and addressed	Along the sub-project corridor	As and when required	Contractor	CSC/ PIU
17	SEA/SH and security personnel	Social monitoring	Along the sub-project corridor	As and when required	Contractor	CSC/ PIU
18	Human trafficking	Social monitoring	Along the project corridor	As and when required	Contractor	CSC/ PIU
19	Hazardous Materials	Check storage of hazardous material.	Construction site and camp and designated waste disposal areas	Daily	Contractor	CSC/ PIU
1	Landscape/ Topography	Consultation with adjacent households and BLPA to get opinion on work being completed.	Along the sub-project corridor	Regular	EHS officer of Port	BLPA
2	Road Accidents/ Road safety	Traffic signs, kilometer posts, speed breakers (where required) along the road and traffic signal at road crossing have to be provided.	At designated places (intersection points, cultural structures, School, hospital)	Regular	RHD	BLPA
3	Rain water drainage	Visual inspection	Any area inside and surrounding of the sub-project area	During Rainy Season	PIU	BLPA
4	Solid waste collection	Visual inspection that waste collection facilities are in use	From each facility of Benapole and Bhomra land port	Weekly	EHS Officer of respective Port	BLPA
5	SEA-SH	Social monitoring	Along the project corridor	As and when required	Contractor	CSC/ PIU
6	Human trafficking	Social monitoring	Along the project corridor	As and when required	Contractor	CSC/ PIU
7	Hazardous Materials	Check storage of hazardous material.	Construction site and camp and designated waste disposal areas	Daily	Contractor	CSC/ PIU
8	Occupational Health and Safety	Monitoring of workers health and safety and number of accidents.	Construction site and construction camp	As and when required	Contractor	CSC/ PIU

6.7.3 Monitoring Activities for the Mitigation Measures (Quantitative Aspects)

Table 6.8: Environmental Monitoring during Construction Stage (Quantitative Aspects) for Benapole Land Port and Bhomra Land Port

	Tuble 0.0.	Environmental Monton	ig during Construction Stage	(Quantitative Aspects) for I	chapole Lana i oi	cana bhoinna Lanc	roit
No.	Environmental Issues	Test Parameters	Methods of Monitoring	Location	Frequency of Monitoring	Implementing Organization	Monitoring Organization
			Const	ruction Phase			
1	Air Quality	PM _{2.5} , PM ₁₀ , SOx, NOx, CO, VOC, O ₃	Portable Air Quality Sampler	Five (05) locations within the sub-project boundary	Monthly	Contractor	CSC/ PIU
2	Noise Level	dB(A)	Noise Meter	Ten (10) locations through the sub-project corridor	Monthly	Contractor	CSC/ PIU
3	Surface water quality	pH, TSS, TDS, Turbidity, Oil & Grease, Cl ⁻ , Hardness, Coliform, Fe, BOD, COD	The samples were collected with Kemmerer Bottle	At three (03) major surface water bodies, including adjacent pond.	Quarterly	Contractor	CSC/ PIU
4	Ground water quality	pH, TDS, Cl, As, Mn, Fe, SO4, TC, FC	The Samples were collected through multimeter and rest of the samples were tested at laboratory	At three (03) locations within the sub-project boundaries	Quarterly	Contractor	CSC/ PIU
			Operation	n Phase (3 Years)			
1	Air Quality	PM _{2.5} , PM ₁₀ , SOx, NOx, CO, VOC, O ₃	Portable Air Quality Sampler	Five (05) locations within the sub-project boundary	Twice per year for operating Years	EHS Officer of respective Port	BLPA
2	Noise Level	dB(A)	Noise Meter	Ten (10) locations through the sub-project corridor	Twice per year for operating Years	EHS Officer of respective Port	BLPA
3	Surface water quality	pH, TSS, TDS, Turbidity, Oil & Grease, Cl ⁻ , Hardness, Coliform, Fe, BOD, COD	The samples were collected with Kemmerer Bottle	At three (03) major surface water bodies, including adjacent pond.	Twice per year for operating Years	EHS Officer of respective Port	BLPA
4	Groundwater quality	pH, TDS, Cl, As, Mn, Fe, SO₄, TC, FC	The Samples were collected through multimeter and rest of the samples were tested at laboratory	At three (03) locations within the sub-project boundaries	Twice per year for operating Years	EHS Officer of respective Port	BLPA

6.7.4 Environmental and Social Mitigation & Monitoring Cost

293. The costs are approximate and will require review at the time of detailed design and estimation stage. Total cost for environmental mitigation, monitoring and training will be BDT 25,340,000 (approx. USD 250,000) in the construction phase. In the operation phase, it is estimated to be BDT 4,950,000/yr (approx. USD 50,000/yr).

5.1.1.1 Budget Plan for Environmental Management

Table 6.9: Environmental and Social Impact Mitigation cost during for Construction Period in Benapole & Bhomra Land Port

	& Bhomra Land Port					
SI No	Description of Item	Unit	Quantity	Unit Rate (BDT)	Item Total Cost (BDT)	Item Total Cost (USD) [1 USD=BDT 104.86]
1	For dust management, Movable Dust suppression equipment (spray stream, EU origin, droplet size 1mm, and noise level maximum 73dB, 360 angles rotated) with other facilities including maintenance and operation during construction period and will hand over to the project authority after completion of the work.	No	2	5000,000.00	10,000,000.00	95365.24
2	Duckweed grown in pond and for protection of surface water pollution.	LS	-	-	60,000.00	572.20
3	Maintenance and protection of traffic warning signs, and posting of signboard during project activities	LS	-	-	150,000.00	1430.48
4	Making/ construction and maintenance temporary construction/ labor campsite with facilities including drinking water supply and sanitation facilities.	LS	-	-	600,000.00	5721.92
5	Solid Waste Management including waste collection, transportation and dumping at authorized sanitary land fill site of Beanpole after minimizing of volume and recycling.	LS	-	-	300,000.00	2860.96
6	Central Sewerage Treatment Plant (STP) including liquid waste management.	No	1	10,000,000.00	10,000,000.00	95365.25
7	Supply of Double Cabin Pickup van with tiptop condition with maintenance and operation during construction period and will hand over to the project authority after completion of the work.	No.	1	5000,000.00	5000,000.00	47682.63
8	Supply of Ambulance with necessary equipment and accessories in tiptop condition with maintenance and operation during construction period and will hand over to the project authority after completion of the work.	No	1	6,000,000.00	6,000,000.00	57219.15
9	First aid box for treatment of injuries in emergency situations	Nos.	Package		150,000.00	1430.48
10	Personal Protective Equipment also considering present COVID-19 pandemic	LS	Package		700,000.00	6675.57
11	Spray of Disinfections materials to protect present COVID-19 pandemic	LS	Package		700,000.00	6675.57

SI No	Description of Item	Unit	Quantity	Unit Rate (BDT)	Item Total Cost (BDT)	Item Total Cost (USD) [1 USD=BDT 104.86]
12	Setup Disinfection Tunnel/ Chamber with Disinfection fog machine, etc. to protect from present COVID-19 pandemic in the entry point.	LS	2	75,000.00	150,000.00	1430.48
13	Infrared thermometer.	no	10	20,000.00	200,000.00	1907.31
14	Tree plantation and green area development.	LS	Package		400,000.00	3814.61
15	For excess noise protection, periodical maintenance of construction vehicles and installation of sound insulation measures.	LS	Package		100,000.00	953.66
16	Water quality protection measures: soil erosion and sedimentation control at the construction site and prevention of spillages, leakages of polluting materials, etc. to be at the satisfaction of the engineer.	LS	Package		100,000.00	953.66
17	Stripping topsoil from borrowed agricultural lands, stockpiling and replacing the same to rehabilitate the land to the entire satisfaction of the owner and the engineer.	LS	Package		100,000.00	953.66
18	Rehabilitation of ancillary sites including stockpile sites, brick crushing sites, borrow areas, work force camps/ site office, and these are to be the entire satisfaction of Engineer.	Sqm	1000	200	200,000.00	1907.31
Total i	n BDT. Three Crore Forty-Nine lac Taka	only			34,910,000.00	332,920.14

Table 6.10: Estimated annual costs for Environmental and Social Training in Benapole & Bhomra land Port

SL	Component	Stage	Item	Unit Cost	Quantity	Cost (in BDT)
1	Environmental	During	Orientation Workshop and follow up	LS	LS	500,000.00
	Training	Construction	training program for capacity			
			building/ institutional development			
			program			
2	Environmental	During	Orientation Workshop and follow up	LS	LS	500,000.00
	Training	Operation	training program for capacity			/yr
			building/ institutional development			
			program			
3	COVID-19	During	COVID-19 pandemic awareness	LS	LS	200,000.00
	pandemic	Construction	campaign to ensure that contractor 's			
			personnel and local community			
			understand COVID-19 pandemic			
4	COVID-19	During	COVID-19 pandemic awareness	LS	LS	200,000.00/yr
	pandemic	Operation	campaign			
5	SEA-SH Training	During	Sexual Exploitation and Abuse	LS	LS	200,000.00/yr
		Construction	awareness campaign to ensure			
			women safety in the sub-project area			
6	Occupational	During	Awareness campaign about Health	LS	LS	200,000.00/yr
	Health and	Construction	and Safety to ensure safety of workers			
	Safety		in the sub-project area.			

6.7.4.1 Budget Plan for Environmental Monitoring

Table 6.11: Environmental monitoring cost During Construction period in Benapole & Bhomra Land
Port

	r	ort		
Component	Item	Unit Cost (BDT)	Quantity (Yearly)	Total Costs (BDT)
Air Pollution (Ambient Air Quality)	Measurement of SPM, PM ₁₀ , NO _x , SO ₂ , CO, CO ₂	100,000.00	12	1200,000.00
Water Pollution (Surface Water surrounding river Dharla)	Measurement of pH, EC, Turbidity, DO, BOD, COD NO ₃ , PO ₄ , Oil and Grease	110,000.00	6	660,000.00
Water Pollution (Ground Water)	Measurement of pH, FC, BOD, Nitrite, Chloride, Fe, Pb, Cd, Hg, As	80,000.00	6	480,000.00
Solid and Liquid Waste Management	Site inspection at waste sensitive locations and reporting; wastewater parameter (pH, Turbidity, BOD, COD, CF) test from outlet of central STP.	80,000.00	6	480,000.00
Noise (Ambient Noise Quality)	Measurement of Sound level (dB) at day and night; Periodical maintenance of construction vehicles and installation of sound insulation cover	20,000.00	12	120,000.00
COVID-19 monitoring	Daily thermal checkup through Temperature Scanner	LS	LS	50,000.00
COVID-19 awareness campaign	Yearly	LS	LS	100,000.00
Reporting on Environmental Monitoring	Quarterly Monitoring Report	50,000.00	6	300,000.00
Total in BDT. Twenty-Eight I	ac Fifty thousand Taka only			2,850,000.00

Table 6.12: Environmental and Social Impact Mitigation Cost During Operation Period in Benapole & Bhomra Land Port

SI.	Description of Item	Unit	Quantity	Unit Rate	Total Costs
No.				(BDT)	(BDT/Year)
1.	Maintenance of Dust Management system	LS			400,000.00
2.	O&M Cost of Duckweed grown in pond and Borrow	LS			60,000.00
	pit for protection of surface water pollution				
3.	Maintenance of sewerage Treatment Plant (STP) including liquid waste management	LS			100,000.00
4.	First Aid Box with necessary medicine and equipment	LS			80,000.00
5.	Personal Protection Equipment (PPE) also considering present COVID-19, Pandemic	LS			100,000.00
6.	Spray of Disinfections materials to protect present COVID-19 Pandemic	LS			100,000.00
7.	Maintenance of Disinfection Tunnel/ Chamber with Disinfection fog machine, etc. to protect from COVID-19 in the entry point	LS			150,000.00
8.	Maintenance of Ambulance Driver's salary, purchase of necessary equipment and accessories, Fuel etc.	1	20	100,000.00	2000,000.00
9.	Tree Plantation and Green Area Development	LS			400,000.00
10.	Salary of Health and Safety Officer	2	20	100,000.00	2000,000.00
	Total in BDT. Fifty-Three lac Ninety Thousand Taka o	nly			5,390,000.00

Table 6.13: Environmental and Social Monitoring Cost during Operation Period in Benapole & Bhomra Land Port

Component	Item	Unit Cost (BDT)	Quantity (Yearly)	Total Costs (BDT)
Air Pollution (Ambient Air	Measurement of SPM, PM ₁₀ , NO _X , SO ₂ ,	100,000.00	6	600,000.00
Quality)	CO, CO ₂			
Water Pollution (Surface Water	Measurement of pH, EC, Turbidity, DO,	100,000.00	6	600,000.00
surrounding river Dharla)	BOD, COD NO ₃ , PO ₄ , Oil and Grease			
Water Pollution (Ground Water)	Measurement of pH, FC, BOD, Nitrite,	80,000.00	6	480,000.00
	Chloride, Fe, Pb, Cd, Hg, As			
Solid and Liquid Waste	Site inspection at waste sensitive	80,000.00	8	640,000.00
Management	locations and reporting; waste water			
	parameter (pH, Turbidity, BOD, COD,CF)			
	test from outlet of central STP.			
Noise (Ambient Noise Quality)	Measurement of Sound level (dB) at day	20,000.00	6	120,000.00
	and night; Periodical maintenance of			
	construction vehicles and installation of			
	sound insulation cover			
COVID-19 monitoring	Daily thermal checkup through	LS	LS	50,000.00
	Temperature Scanner			
COVID-19 awareness campaign	Yearly	LS	LS	100,000.00
Reporting on Environmental	Quarterly Monitoring Report	50,000.00	6	300,000.00
Monitoring				
Total in BDT. Twenty-Eight lac N	inety thousand only	·		2,890,000.00

- 294. Total Environmental and Social Mitigation Measure, Monitoring and Training Cost during Construction Period: 75,280,000.00 (approx. USD 800,000) for Benapole Land Port and Bhomra Land Port.
- 295. Total Environmental and Social Mitigation Measure, Monitoring and Training Cost during Operation per year Period: 16,960,000/yr (approx. USD 100,000/yr) for both Land Port.

7 Institutional Arrangements and Grievance Redress Mechanism

- 296. The sub-project implementation will be led by the sub-project Implementation Unit (PIU) that will be established within BLPA. The PIU will be responsible for procurement of consultants for carrying out the EIA and engineering designs for the proposed subcomponents. The PIU will be headed by the Sub-project Director (PD). The PIU will consist of an Environment and Social (E&S) Cell with qualified staff. This E&S Cell will assist the PIU on issues related to environmental and social management and oversee the Construction Supervision Consultant (CSC) and contractors and will compile quarterly monitoring reports on EMP compliance, to be sent to the Sub-project Director and shared with the World Bank, throughout the construction period.
- 297. The E&S Cell will also provide training to the BLPA field personnel responsible for monitoring of environmental compliance during both construction and O&M phases of the sub-project. The institutional framework is shown in the organogram. In addition, BLPA will recruit a permanent Environmental, Health and Safety Specialist in all the proposed land ports, who will be responsible for overseeing the environmental mitigation measures during operation and maintenance period.
- 298. The overall responsibility of environmental performance including EMP implementation of the Sub-project will rest with the PIU. Aside from their in-house environmental and social specialists, the PIU will engage construction supervision consultants (CSC) to supervise the contractors, including their execution of construction-related environmental and social management requirements and measures.

7.1 Institutional Setting and Implementation Arrangement

299. BLPA will arrange for ESIA, ESMP/RAP implementation and monitoring mechanism. The PIU will have an Environmental and Social Cell in the PIU. At overall sub-project level all RPF/RAP oversight will be ensured by BLPA. Executive Engineer of BLPA will head the Environmental and Social Cell of BLPA. One Assistant Sub-project Director & one Sub-project Manager are each in charge of Environment and Social aspects of the sub-projects. The Deputy Director including Assistant Sub-project Director & Sub-project Manager of the Social and Environmental cell will be assisted by a Senior Social Specialist and Senior Environmental Specialist-ACCESS who is in-charge for Community Engagement and Gender. The Supervision Consultants and Contractors will have Environmental and Social Specialists to supervise and implement the RAP provisions. M&E Consultants will need to carry out an annual E&S audit every year. At the end of the sub-project, an end-line evaluation will be carried out. The all the monitoring and evaluation reports will be shared with the Bank for their feedback. The BLPA considers that they can carry out midterm review and end line evaluation internally and does not intend to engage any third party. The third party may be engaged for impact evaluation at a later stage after two- or three-years sub-project execution.

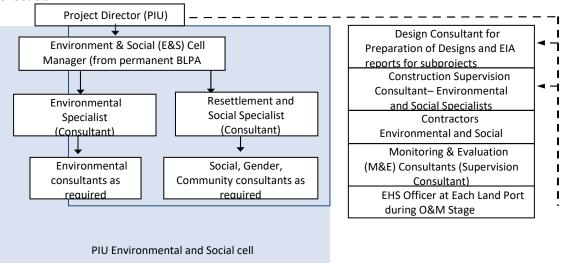


Figure 7-1: PIU Environmental and Social Cell

7.2 Consultant Support

300. The consultants will also help the PIU prepare quarterly progress reports to be submitted to the BLPA, who in turn will submit semi-annual reports to the co-financier for review. The CSC will, inter alia, be responsible for the following-

- Engage international/national environment specialists to ensure proper implementation of ESMP provisions;
- Undertake regular monitoring of the contractor's environmental performance, as scheduled in the ESMP;
- Conduct periodical environmental audits;
- Prior to construction, review and approve CESMPs/method statements prepared by the contractors;
- Supervise site environmental management system of the contractors, and provide corrective instructions;
- Monitor the implementation of the CESMP and review the environmental management and monitoring reports prepared by the contractor;
- Review and report on CESMP implementation by the contractor.
- 301. Overall, CSC is responsible for ensuring the proper and timely implementation of all their tasks specified in the ESMP.

7.3 Contractors

- 302. The contractor will be primarily responsible for preparing and implementing the CESMP based on ESIA and ESMP. Each contractor will be required to have one Environmental Specialist and one Occupational, Health and Safety (OHS) Specialist and one Social Specialist who will be working in close coordination with the environmental staff of CSC and PIU. The main functions of the contractor regarding environmental and social management and monitoring are to-
 - Prior to the start of construction, prepare the CESMP, OHS Plan, Waste Management Plan, Soil/Spoil Management Plan, Tree Plantation Plan and other method statements and management plans according to requirements of ESMP and get them approved by CSC.
 - Recruit qualified environmental and social safety officers (ESO) to ensure compliance with environmental and social contractual obligations and proper implementation of CESMP;
 - Provide sufficient funding and human resources for proper implementation of CESMP;
 - Prepare monthly reports related to environmental and social management and monitoring for review and verification by the CSC;
 - Prepare and implement an Environmental Management system according to the requirement specified in ESIA/ ISO 14001.

7.4 Roles and Responsibilities

- 303. The BLPA will be responsible for the implementation of the project. The BLPA will establish a Sub-project Implementation Unit, headed by the Sub-project Director at the Sub-project office which will be responsible for the overall execution of the sub-project. The PIU consists of Engineering service unit, environmental management consultant and social specialist for total implementation of the sub-project.
- 304. The third-party organization or consulting firm will be responsible for E&S monitoring supervised by BLPA. Supervision Consultant (includes environmental and social specialists) shall monitor implementation of EMP as well as RAP implementation for Phase 1. The roles and responsibilities of PIU and its consultants are presented in the table below.

Table 7.1: Roles and Responsibilities for ESMP Implementation

Organizations	Responsibilities
PIU/BLPA	 Ensure that all sub-project activities are well-managed and coordinated. Procurement of works and goods. Payment of compensation to the sub-project affected people Recruitment and supervision of Construction Supervision Consultants (CSC) Recruitment and supervision of external monitor and independent Panelof Experts Carry out an environmental assessment of sub-projects in Component 1A implementation. Quarterly reporting on RAP implementation to BLPA. All the actions related to ensuring compliance with RPF asdirected by BLPA and preparatory studies in Component 1C in compliance with the WorldBank and Government of Bangladesh requirements
E&S Cell within PIU/BLPA	 Responsible for assisting PD with developing TORs and hiring of consultants to carry out any required environmental assessment work forsub-projects and also for preparatory studies in Component 1C, reviewing consultant deliverables related to environmental assessment, reviewing bid documents for inclusion of ESMP measures, supervising construction activities, producing periodic monitoring reports, Ensuring inclusion of ESMP in bidding documents Providing training on ESMP principles and requirements to CSC, Contractors, BLPA field staff, and others as needed to ensure effective implementation of ESMP Supervising CSC for the implementation of ESMP Closely coordinate with other concerned agencies, local governments, and communities to support the implementation of ESMP Preparation of progress reports on the implementation of ESMP. Ensure effective implementation of ESMP components not directly tasked to the Contractor, including components dealing with indirect, induced and cumulative effects and operations and maintenance stage plans and measures. Commissioning and oversight/review of consultant reports forESIAs/ESMPs to be developed for the subcomponents of the Sub-project Ensure compliance of the studies on Component 1C (Component 1C: Preparation Studies and Activities to Enhance Connectivity of Land Portsand Sub-project Implementation Support) comply with World Bank and Government of Bangladesh requirements. Responsible for developing standard environmental code of practices during the operation stage of land ports
E&S of CSC	 Engage international/national environment specialists to ensure proper implementation of ESMP provisions; Undertake regular monitoring of the contractor's environmental performance, as scheduled in the ESMP; Conduct periodical environmental audits; Prior to construction, review and approve CESMPs/method statements prepared by the contractors; Supervise site environmental management system of the contractors, and provide corrective instructions; Monitor the implementation of the CESMP and review the environmental management and monitoring reports prepared by the contractor; Review and report on CESMP implementation by the contractor.
EHS Officer at each Land port	 Responsible for implementing standard environmental code of practices during the operation stage of land ports Implementation of mitigation and monitoring measures during the operation stage of the land ports (monitoring of dust, traffic, solid waste collection and disposal, OHS issues, etc.)
ESIA Consultant	 Carrying out ESIA studies in compliance with the GoB and World Bank guidelines following the ESMF. Preparing ESMP for inclusion in the bid documents.
Contractor	 Responsible for implementation of mitigation and monitoring measures proposed in the ESMP Each Contractor will recruit an Environmental, Health, and Safety (EHS) Manager, responsible for implementing the Contractors' environmental, health and safety responsibilities and liaising with government agencies. S/he will have adequate staff to support them for these tasks.
M&E Consultant	External Monitoring and evaluation of Resettlement Action Plan

7.5 Grievance Redress Mechanism

305. BLPA desired to keep some of the GRC resolutions confidential as it may affect involved parties defaming their dignity. But the summary of outcomes of GRCs in periodical reports will be published on BLPA sub-project website without mentioning the name of complainer/ affected persons. The monitoring plan will ensure that WB guidance/good practices are followed when handling complaints related to SEA/SH/GBV.

7.5.1 Principles of GRM

306. It is important that social protection programs adhere to international standards and principles when collecting and resolving grievances. Programs must have GRMs to remedy mistakes when implementers and decision makers become aware of them, as well as to correct the processes and systems that do not provide the quality of service promised. The following principles and attributes should normally apply to a well-functioning GRM: independence, accessibility and inclusivity, confidentiality, responsiveness, effectiveness, and continuous improvement. GRM principles are not prescriptive, but rather a set of generally accepted practices that are recommended for social protection programs to design effective GRMs.

7.5.2 Objectives of Grievance Redress Mechanism

307. The fundamental objective of GRM will be to resolve any sub-project related grievances locally in consultation with the aggrieved party to facilitate smooth implementation of the social and environmental action plans. Another important objective is to democratize the development process at the local level and to establish accountability for the affected people. However, the procedures will not a person's right to go to the courts of law pre-empty implementing an effective dispute management system consideration must be given to the disputes resulting from the following:

- 1. Disciplinary action
- 2. Individual grievances
- **3.** Collective grievances and negotiation of collective grievances
- 4. Gender-based violence, sexual exploitation, and workplace sexual harassment

7.5.2.1 Disciplinary Procedure

308. This is the starting point for all disciplinary action rules. These rules may be implied or explicit and of course, will vary from workplace to workplace. Some rules are implied in the contract of employment (e.g., rule against stealing from the employer), however, even implied rules should be included in the disciplinary code or schedule of offences. In an organized workplace these rules ideally are negotiated with the trade union and are often included in the Recognition Agreements signed by the employer and trade union. These workplace rules must be:

- a. Valid or reasonable;
- **b.** Clear and unambiguous;
- c. The employee is aware, or could reasonably be aware of the rule or standard; and
- d. The procedure to be applied in the event the employee contravenes any of these rules

309. ACCESS MPA program will establish a fair and effective disciplinary procedure in the workplace, which should be fair and just. The procedure is as follows: -

- **a.** Investigate to determine whether there are grounds for a hearing to be held;
- **b.** If a hearing is to be held, the employer is to notify the employee of the allegations using a form and language that the employee can understand;
- **c.** The employee is to be given a reasonable time to prepare for the hearing and to be represented by a fellow employee or a union representative;
- **d.** The employee must be allowed to respond to the allegations, question the witnesses of the employer and to lead witnesses;
- **e.** The hearing must be held and concluded within a reasonable time and is to be chaired by an impartial representative.

f. If an employee fails to attend the hearing the employer may proceed with the hearing in the absence of the employee;

7.5.2.2 Individual Grievance Procedure

- 310. Every employer, including contractors, must have a Formal Grievance Procedure that should be known and explained to the employee.
- 311. The Code recommends that such procedure should at least:
 - a. Specify to whom the employee should lodge the grievance;
 - b. Refer to time frames in the Labor Management Plan to allow the grievance to be dealt with expeditiously;
 - c. Allow the person to refer the grievance to a more senior level within the organization if it is not resolved at the lowest level;
 - d. If a grievance is not resolved the employee has the right to lodge a dispute with the ACCESS MPA program.

7.5.2.3 Collective Grievances and Disputes Resulting from the Negotiations of Collective Agreements

GRM for Dealing with Labor Issues

- 312. The project is anticipated to involve a large workforce of approximately 220 individuals, which is a significant number. This workforce will consist of 200 workers and 20 labor supervisors. The GRCs dealing with labor grievances/complaints will have members who are directly and indirectly associated with the construction and other works under the individual Contract packages of the ACCESS MPA. Each GRC will have 5 members:
 - Sub-project Implementing Agency (here BLPA, NBR, RHD) official who is in charge of all construction and other activities at individual work sites, will act as convener;
 - A male worker representing the workers;
 - A female worker representing the workers;
 - Resident engineer of the Construction Supervision Consultant;
 - A PIU official, designated by the Sub-project Director, who is not associated with the construction activities in the field., but a member of the NPIU/sub-PIUs.

7.5.2.4 Gender-based Violence, Sexual Exploitation and Workplace Sexual Harassment

313. ACCESS MPA program will, with support from consultants, identify institutions and services provides who are actively engaged in the prevention of gender-based violence, sexual exploitation, and workplace sexual harassment to establish a manual for referencing any potential survivors. ACCESS MPA, the sub-project unit, and the contractor are not equipped to handle complaints or provide relevant services to survivors but will refer any person to relevant service providers, including health facilities, law enforcement's gender unit or others, as relevant using the information on available services.

7.5.3 Communication & Awareness Raising on GRM

314. The final processes and procedures for the GRM will be translated into local language (i.e., Bangla) and disseminated at all sub-project locations. These shall be made available (in both leaflet and poster format) to all sub-project locations with the staff on site and in Villages, Upazila, District and Municipality offices.

7.5.4 Grievance Mechanism Structure

315. A three-tier grievance redress mechanism has been proposed for the affected people and other stakeholders (Sub-project GRM) under ACCESS MPA to address all grievances/claims and allow the people to go to the upper level or to the courts of low for seeking final judgment. Grievance Redress Mechanism under ACCESS MPA Program presented in Figure 8.1. Sample Grievance Registration Form is provided as Annex G.

- 316. Information about the GRM will be publicized as part of the initial disclosure consultations in the participating sub-project areas. Brochures will be distributed during consultations and public meetings, and posters will be displayed in public places such as in government offices, sub-project offices, village noticeboards, community centres, etc. Information about the GRM will also be posted online on the respective IA's website (BLPA: https://http://www.bsbk.gov.bd//; NBR: https://https://nbr.gov.bd//; and RHD: https://www. https://rhd.portal.gov.bd//). The Stakeholder Engagement Plan (SEP) and the Labor Management Procedure (LMP) provides details of the Sub-project GRM, Workers GRM and protocol for SEA/SH/GBV complaints interlinked with the Government's centralized Grievance Redress System (GRS) available online.
- 317. Once a grievance is registered through the standard procedure, the GRM focal person, with the help of GRO (Corporate) will oversee taking care of the problem. If the aggrieved party wants to escalate the issue, firstly site level GRC are responsible for addressing the issue within one week from the reporting of the problem. If the aggrieved party is not convinced with the resolution from the site level GRC, they can take the grievance up to the PIU level GRC and seek for a resolution. PIU level GRC will take a maximum of 2 weeks to address any grievance they receive from site level GRC. If PIU level GRC fails to resolve any issue, the aggrieved party has the right to take it up to the national judicial system. However, there will be a one stop center where all the SEA/SH/GBV related can be addressed for timely response.

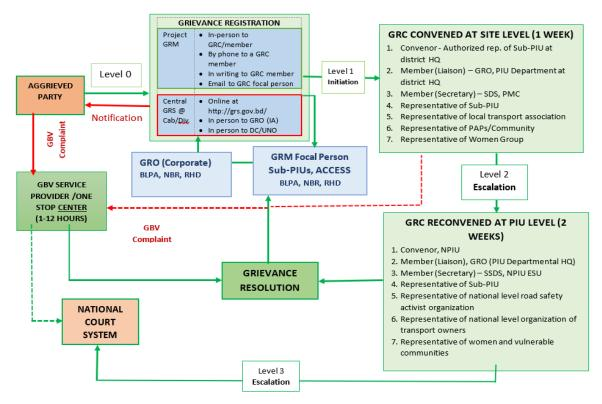


Figure 7-2: Grievance Redress Mechanism under ACCESS MPA Programme

7.5.5 GRM Implementation Arrangements

318. The overall process for the GRM will include six steps as described below. This GRM process structure is the combined output of all the IAs.

- **Step 1:** Uptake. Project stakeholders will be able to provide feedback and report complaints through several channels: in person at offices (village/mahalla, Union, project, and Upazila offices) and at project sites, and by mail, telephone, and email.
- Step 2: Sorting and processing. Complaints and feedback will be compiled by the Assistant Manager/Social Development Officer and recorded in a register. Submissions related to the resettlement and compensation program will be referred to the planning department for

processing and resolution and submissions related to SEA/SH will be delegated to a mapped service provider.

- **Step 3:** Acknowledgement and follow-up. Within seven (7) days of the date a complaint is submitted, the responsible person will communicate with the complainant and provide information on the likely course of action and the anticipated timeframe for resolution of the complaint.
- Step 4: Verification, investigation, and action. This step involves gathering information about the grievance to determine the facts surrounding the issue and verifying the complaint's validity, and resolve the complaints is expected that many or most grievances would be resolved at this stage. All activities taken during this and the other steps will be fully documented, and any resolution logged in the register.
- Step 5: Monitoring and evaluation. Monitoring refers to the process of tracking grievances and
 assessing the progress that has been toward resolution. This will be accomplished by maintaining
 the grievance register and records of all steps taken to resolve grievances or otherwise respond
 to feedback and questions.
- **Step 6:** Providing Feedback. This step involves informing those to submit complaints, feedback, and questions about how issues were resolved, or providing answers to questions. On a monthly basis, the Planning Department will report to the Executive Chairman on grievances resolved since the previous report and on grievances that remain unresolved, with an explanation as to steps to be taken to resolve grievances that have not been resolved within 30 days.

7.5.6 Information Disclosure

319. The mechanism of information disclosure dissemination will be simple and be accessible to all. Two of the important means that have been followed until now include briefing material and organization of community consultation sessions. The briefing material (all to be prepared in local language i.e., Bangla) can be in the form of (a) brochures (including project information, details of entitlements including compensation and assistance to be given to the PAPs; grievance mechanism) that can be kept in the offices of local government (union parishad office) and project office; (b) posters to be displayed at prominent locations and (c) leaflets that can be distributed in the project areas. Consultation meetings should also be organized at regular intervals by the project to acquaint the communities, target group beneficiaries and affected persons of the following:

- Timeline and progress of the sub-project by components;
- Information on beneficiary participation;
- Information of involuntary displacement, compensation and entitlements;
- Sub-project E&S risks and impacts

Table 7.2: Disclosure Requirements

	i abic /	.z. Disclosule Requi	il ellielles
Topic	Documents to be Disclosed	Frequency	Where
Environmental and Social Assessment	Environmental and Social Management Framework (ESMF), Resettlement Framework (RF), Stakeholder Engagement Plan (SEP), Labor Management Procedure (LMP)	Once in the entire sub-project cycle. But to remain on the website and other disclosure locations throughout the sub-project period.	On the website of IA's (BLPA, NBR, RHD)
	Environmental and Social Impact Assessment (ESIA), Initial Environmental Examination (IEE); Environmental and Social Management Plan (ESMP); Resettlement Plan (RP).	Each document will be prepared after finalization of specific location and scope and disclosed accordingly. It will remain on the	On the website of IA's (BLPA, NBR, RHD); The client would make the ESA Report, ESMP, RAP available at a place accessible to displaced persons and local NGOs, in a form, manner, and language that are understandable to the stakeholders and PAPs in the following offices:

Topic	Documents to be Disclosed	Frequency	Where
		website and other disclosure locations throughout the subproject period.	 UP Office Municipality Office/Councilor Office Public Library if any Sub-project Office
	Resettlement Policy Framework translated in local language	Once in the entire sub-project cycle.	Distributed among Sub-project Affected Persons (PAP)
	Information regarding impacts and their entitlements in local language	Once at the start of the sub-project and as and when demanded by the PAP.	Through one-to-one contact with PAPs. Community consultation List of PAPs with impacts and entitlements to be pasted in the sub-project office and website of IA's (BLPA, NBR, RHD),
	Environmental and Social Monitoring Report	Quarterly (by April 15, July 15, October 15 and January 15, every year)	Website of IA's (BLPA, NBR, RHD). Hard copy in the sub-project office
	Contractors monthly progress report.	10th day of every month	Website of IA's (BLPA, NBR, RHD). Hard copy in the sub-project office
	RAP Report	At midterm and end of the RAP implementation	IA's (BLPA, NBR, RHD) website in local language.
Public Consultation	Minutes of Formal Public Consultation Meetings	Within two weeks of meeting	In the web sites of IA's (BLPA, NBR RHD) Hard copies in local language in the following offices: UP Office Municipality Office/Councilor Office Sub-project Office
Grievance redressed process	Proceedings of grievance process/ monitoring reports	Continuous process throughout the subproject cycle.	In the web sites of IA (BLPA) Hard copies in local language in the following offices: UP Office Municipality Office/Councilor Office Sub-project Office Beneficiaries and affected persons to be informed on one-to-one contact
Beneficiary identification and engagement	Approach and proceedings/long and short list of beneficiaries	Continuous process throughout the subproject cycle.	In the web sites of IA's (BLPA, NBR, RHD) Hard copies in local language in the following offices: UP Office Municipality Office/Councilor Office Sub-project Office Potential target group beneficiaries to be informed on one-to-one contact

8 Conclusions and Recommendations

8.1 Conclusions

- 320. The ESIA report has been conducted in accordance with the World Bank Environmental and Social Framework, World Bank's Environmental & Social Standards, World Bank's Environmental Health, and Safety (EHS) Guidelines, government policies, including national legislative requirement.
- 321. As per environmental consideration the overall sub-project risk categorization for the Benapole and Bhomra Land Port is respectively "High" and 'Substantial' and as per social consideration risk categorization is 'High'.
- 322. The report demonstrates ESS (1-10) and analyzes environmental & social risks related to ESS (1-10). For conducting this study primary data and secondary data have been collected and analyzed. The primary data includes data collected from field observations and secondary data includes review of the Bangladesh statistical and relevant information from Government Departments. For social baseline, discussions were held with stakeholders including government officials, community representatives and a wide range of existing land port beneficiaries.
- 323. The key negative environmental and social impacts due to the sub-project construction expected as an outcome of the ESIA study are on land acquisition and impacts on livelihoods, air quality, noise quality, water quality, solid waste generation and disposal, increase in traffic and transport and occupational health and safety and community health and safety. The economic opportunities in terms of local employment during construction and operation phase are assessed as positive. During the operation of the proposed sub-projects, the key issues related to the environment identified from the ESIA study are hazardous waste generation and management, impact local people due to industrial activity, generation of noise due to construction and operational activity, air, and dust emissions due to traffic movement and construction activity and occupational health and safety.

8.2 Recommendations

- 324. As the proposed sub-project area consists of lots of agricultural land, trees, and vegetation cover, it is necessary to restore the ecological balance throughout the sub-project boundaries during the sub-project construction period. So extra mitigation measures will be needed. A tree planting initiative should be organized to compensate for the trees that will need to be removed. Also, it is crucial to guarantee fair and adequate compensation for those who will be impacted due to the project activities. During the project's implementation, a preference should be given to residents when selecting workers to help alleviate the influx of outside labor.
- 325. The proposed Environment and Social Management Plan should be implemented strictly both during operation and construction phases of the sub-project and to utilize the monitoring cost properly. These interventions can be possible by strengthening the institutional capacity of BLPA and Sub-project Implementation Unit. If any new scope or changes are identified, the ESIA will be updated during detailed design stage or may in implementation stage.

Annexures

Annex A: WB Environmental and Social Standards (ESSs)

	Allilex A. WB Ellvill	onmental and Social Standards (ESSs)
SI. No.	Environmental and Social Standard	URL
1	ESS 1: Assessment and Management of Environmental and Social Risks and Impacts	Assessment and Management of Environmental and Social Risks and Impacts: This standard requires the identification and assessment of potential environmental and social risks and impacts throughout the project cycle. It emphasizes the need for appropriate management plans and mitigation measures.
2	ESS 2: Labor and Working Conditions	Labor and Working Conditions: This standard focuses on promoting decent work conditions, fair labor practices, and the protection of workers' rights. It covers aspects such as working hours, wages, occupational health and safety, and freedom of association.
3	ESS 3: Resource Efficiency and Pollution Prevention and Management	Resource Efficiency and Pollution Prevention: This standard aims to promote resource efficiency and pollution prevention in project design and operation. It includes measures to reduce waste generation, promote energy and water efficiency, and minimize pollution and emissions.
4	ESS 4: Community Health and Safety	Community Health and Safety: This standard addresses the potential health and safety impacts on project-affected communities. It requires the identification and mitigation of risks associated with the project's activities, infrastructure, and operation.
5	ESS 5: Land Acquisition, Restrictions on Land Use and Involuntary Resettlement	Land Acquisition and Involuntary Resettlement: This standard focuses on the fair treatment of communities affected by land acquisition and resettlement. It emphasizes the need for adequate compensation, livelihood restoration, and meaningful consultation with affected communities.
6	ESS 6: Biodiversity Conservation and Sustainable Management of Living Natural Resources	Biodiversity Conservation and Sustainable Management of Living Natural Resources: This standard promotes the conservation of biodiversity and sustainable management of natural resources. It requires the identification and protection of significant biodiversity areas and the consideration of the ecological impacts of projects.
7	ESS 7: Indigenous Peoples/Sub- Saharan African Historically Underserved Traditional Local Communities	Indigenous Peoples: This standard recognizes the rights of indigenous peoples and their unique cultural heritage. It requires meaningful engagement and consultation with indigenous communities and addresses issues related to land tenure, cultural heritage, and economic opportunities.
8	ESS 8: Cultural Heritage	Cultural Heritage: This standard focuses on the protection and preservation of cultural heritage sites and objects. It emphasizes the importance of identifying, assessing, and managing potential impacts on cultural heritage during project development.
9	ESS 9: Financial Intermediaries	Financial Intermediaries: This standard applies when the World Bank provides funding to financial intermediaries, such as banks or investment funds. It aims to ensure that the intermediaries' activities meet the environmental and social standards of the World Bank.
10	ESS 10: Stakeholder Engagement and Information Disclosure	Stakeholder Engagement and Information Disclosure: This standard promotes meaningful engagement with stakeholders throughout the project cycle. It requires the disclosure of relevant project information and the establishment of grievance mechanisms to address concerns and complaints.

Annex B: Sample Checklist for Environmental and Social Screening of Sub-projects

Sub-project Name	Bhoma Land Port
Implementing Agency	World Bank
Sub-project Location	Bhonna Union Bhonna Upazul, Satkhina Dishinat
Estimated Investment	
Start and Completion Date	20 January 2022

Sub-project Description and Key Activities: Please fill the table below

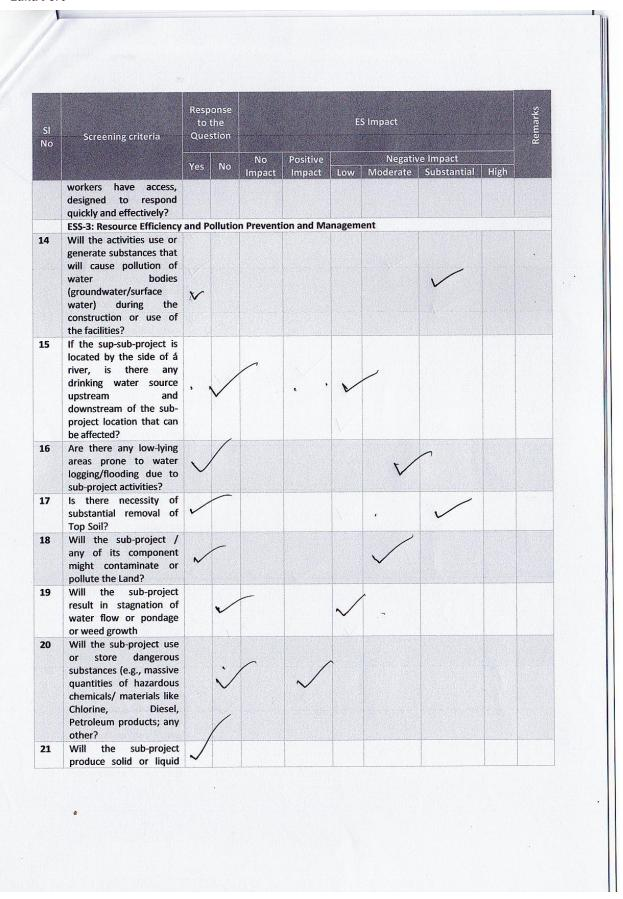
Name of the sub-project	Type of Intervention/s	Key stakeholders	Brief description of the design
Bhoma Land Port	Land acquiryfin,		
	shyotine namoval,		

SI No	Screening criteria	Response to the Question		ES Impact					Remarks	
		Yes	No	No Impact	Positive Impact	N. STOCK BEAUTIES	AND DESCRIPTION OF THE PARTY OF	ve Impact Substantial	High	
	ESS-1: Assessment and M	anage	ment o	f Environ					II	
1	Does the subproject carry risk that disadvantaged and vulnerable groups may have unequitable access to sub-project benefits?						~			
2	Will the sub-project contribute to any long-term significant adverse (negative), large scale, irreversible, sensitive impact at a regional scale or area broader than the sub-project sites?		V			V		XVIII A		
3	Whether accessibility of differently able people have been made in the sub-project design?		V			V				
	ESS-2: Labor and Working Conditions									
4	Does the sub-project involve recruitment of workers including Direct workers	1					V	•		

SI No	Screening criteria	to	onse the stion	ES Impact						Remarks
		Yes	No	No Impact	Positive Impact	Low	Manager of the Party of the Par	ve Impact Substantial	High	
	Contracted workers Primary supply workers Community workers?			110101						
5	Will there be migrated labor in the sub-project?	~	DE				1			
6	Will there be any labor camp for the accommodation of the labors?	~								1
7	How severely the sub- project activities can impact the OHS of the workers	/			•					2
8	Is there a possibility of employing vulnerable workers, including women and child labor?		/		/					3
9	Does the sub-project area present considerable Gender- Based Violence (GBV) and Sexual Exploitation and Abuse (SEA) risk?	/								
10	Is there possibility that activities and deployment of labor would add to the GBV prevalence?	\				~				
11	Will the activities cause interaction between labors and communities in view of COVID-19 situation?									
12	Is there any potential for conflict between construction workers and local peoples (and vice versa)?		V			/				
13	Does the subsub-project have a Labor GRM in place, to which all	~			/					

¹ Labor camp, rented house etc.? If a labor camp is required, should a location be mentioned?

² Accidents, safety, Covid-19 ³ Engaging vulnerable women is preferred but adequate safety measures must be taken



SI No	Screening criteria	to	ponse the estion				ES Impact			Remarks
		Yes	No	No Impact	Positive Impact	Low		ve Impact Substantial	Uliab	
	wastes; including construction/demolition wastes (including deweeding wastes, muck/silt, dust); polluted liquids?					/	Moderate	Jubstantial	High	
22	Will the sub-project cause or increase air pollution or odor nuisance?	/					\		31	
23	Will the sub-project cause or increase noise pollution or vibration level?	\				•				
24	Is there any potential for release of toxic gases or accident risks (e.g., potential fire outbreaks)	Ox		100,000		/		province of	-1	
	ESS-4: Community Health a	nd Sa	fety	V ************************************						
25	Will the sub-project result in Health & Safety Risks in the neighborhood?	V				`	V			
26	Is there possibility of potential disruption to common property, accessibility, traffic system etc. due to subproject activity?	<u> </u>								4
27	Will the activities affect other communities who rely (or might become dependent) on the same resources that the proposed activity will be using?					V	300			
28	Will the activities create a situation that may threaten the livelihood of people who have been providing similar types of services in the		·/							

⁴ If common properties are affected or disrupted, please link with ESS5 as well.

SI No	Screening criteria	to	ponse the estion			E	S Impact		8 21.5 11.5 11.5 11.5 11.5 11.5 11.5 11.5
		Yes	No	No Impact	Positive Impact	Low		ve Impact Substantial H	igh
	community?							edeeten tier	(ξ) I
29	Are there any sensitive ES receptors such as residences, schools, hospitals etc. which the sub-project might impact?	1						,	
	ESS-5: Land Acquisition, R	estrict	ions or	Land Use	and Involu	ntary R	esettlement		
30	Will the proposed activities potentially involve involuntary resettlement?	/							
31	If the answer to any, of the Ques above is yes, answer below and write detailed here.	Pleas	e write	e detailed h	nere				
31a	Will there be any acquisition or requisition of private land?	Pleas	e write	the purpo		sition o	rrequisition	here	
31b	Will there be any repossession of public land from formal private uses with a legally constituted lease/rent agreement?	Pleas	e write	the purpo	se of acquis	sition o	requisition	here	
31c	Will there be any repossession of public land from informal private uses without any legally constituted lease/rent agreement?	Please	e write	the purpo	se of acquis	ition or	requisition I	nere	
	Is the ownership status of the land known? If								5
1d	yes, please provide details here.								
1d 1e	yes, please provide								6

⁵ Government/private or owned? by other entities

⁶ If yes, who will donate?

⁷ Please provide numbers here, if the answer is yes

SI No	Screening criteria	to	oonse the estion			E	S Impact			Remarks
		Yes	No	No Impact	Positive Impact	Low	Negativ Moderate	ve Impact Substantial	High	
	or community structures?									
31g	Is there any presence of squatters who may be affected due to interventions?	/					1			,
31h	Will there be any loss of trees, crops, or any fixed assets?	/			/					8
31i	Would the resettlement site culturally sensitive?		/							
	ESS-6: Biodiversity Conser	vation	and S	ustainabl	e Managem	ent of I	iving Natura	Recourses		Louis South
32	Will the activities be located within or close to protected areas and areas of ecological significance including critical habitats, key biodiversity areas and internationally recognized conservation sites?		V							
33	Is there any possibility of degradation of land / eco-systems due to the sub-project activities?									
34	Is there any possibility of tree cutting that may have impact on local ecology?	レ				<u>. </u>				100 mg/s
35	Will the activities cause any degradation to the nearby aquatic environment?	V				ト				
	ESS-7: Indigenous/Tribal P	eoples								
36	Will the activities affect tribal peoples with indigenous status those would be affected by the sub-project interventions?		V	V						9

⁸ Numbers and types

⁹ If yes, please provide details here. Also communicate with Bank's E&S team.

SI No	Screening criteria	Resp to Que				E	S Impact			Remarks
		Yes	No	No	Positive		Negativ	ve Impact		
		Tes	140	Impact	Impact	Low	Moderate	Substantial	High	
	peoples in the sub- project influence area who would benefit from the sub-project interventions?									
	ESS-8: Cultural Heritage									
38	Loss or impacts on Cultural/heritage properties		V							
	ESS-10: Stakeholders Enga	gemer	t and	Informati	on Disclosu	ire				
39	Has the screening team conducted any consultations with the different stakeholders during screening?	~								
40	Do the local people aware of the proposed sub-project?	V			<u></u>					

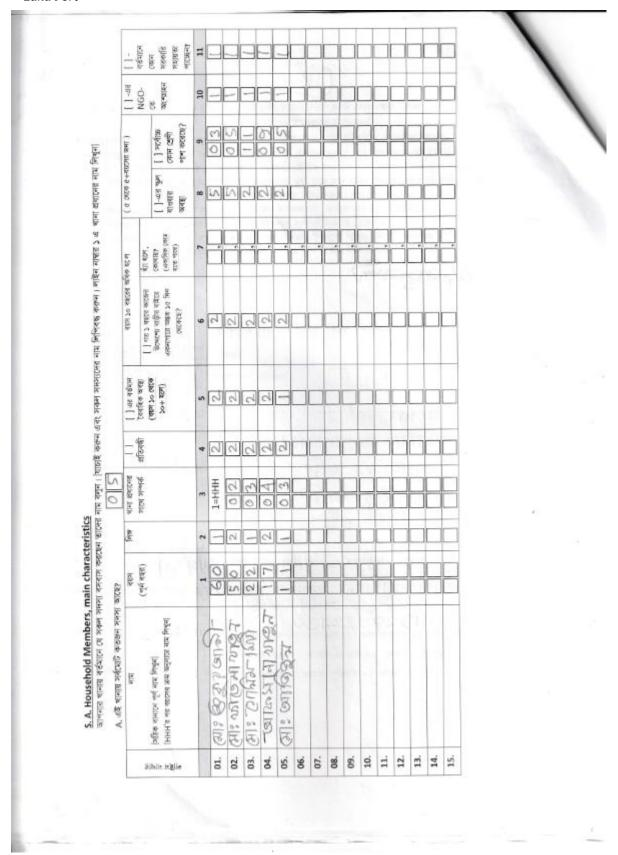
Conclusions:

Sub-project Category	□ Low □ Moderate 🗹 Substantial □ High
Key Reasons	Loting of Lands meed to be acquired more all abuellos, some structure are fallen in the project ADI
E&S Instruments Required	

Report Prepared by:	Reviewed by:	Approved by:
Environmental and Social Team,	Name: Pinon Nath Designation: Deputy Namager	Name: Saiful Islam Ivaran Designation: Managu (Env & Social)
Contract Package No	Organization: DSCL Email: Prath@dsclbd.com Sign:	Organization: DSCL Email: Signan@dscld.com Sign: Jan

Annex C: Social Questionnaire

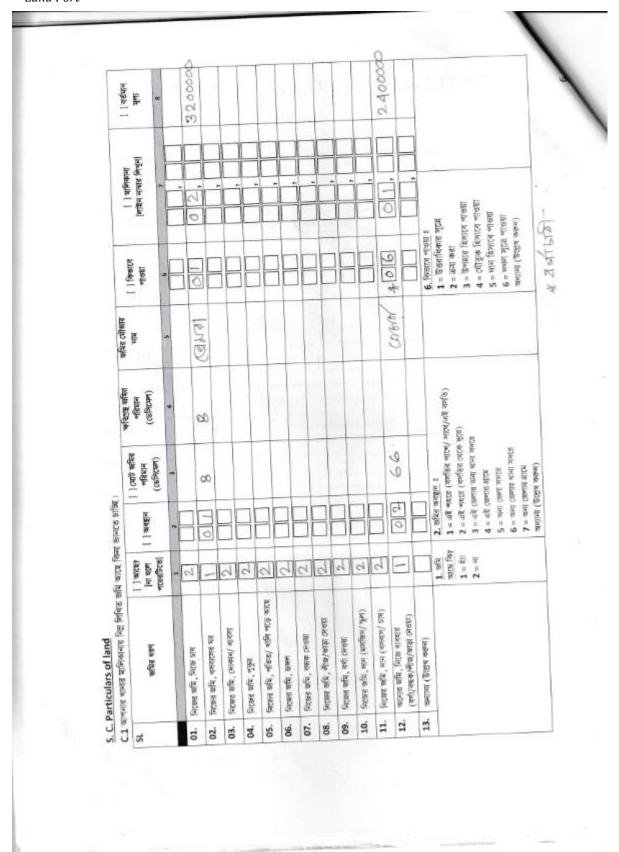
(Interviewers: Acse অংশটি উত্তরশতার কাছে শবিষ্ণারভাবে বর্ণনা করণ এবং তার অনুমতি নিছে আরম্ভ করণ।) উত্তরশাহার জাতসারে অনুমতি গ্রহণঃ বিশ্বনাহক এবন বাংলালেশ ফুল কম্মত কর্তৃপত্তের আর্থিক সহায়ভার আমানা আন্দানতের প্রশাস্তর প্রশাস্তর বিশ্বনাহক এব বাংলালেশ বাল কম্মত কর্তৃপত্তের আর্থিক সহায়ভার আমানা আন্দানতের প্রশাস্তর প্রশাস্তর বিশ্বনাহক করে কর্তৃপত্তির আর্থিক বিশ্বনাহক বাল বাংলালেশ বাল বাংলালেশ বাল বাংলালেশ বাংলালিশ	/	Page 25 Word	
(Interviewers: নিচের অংশটি উত্তরনাতার কাহে পরিশ্বরাজ্যের বর্গনা করুল এবং তার অনুমতি নিয়ে আরম্ভ করুল।) উত্তরনাতার জ্ঞাকনারে বর্গনা করুল এবং তার অনুমতি নিয়ে আরম্ভ করুল।) ইল্বব্যাক্ত এবং মাংলালেশ হুল বন্দর কর্তৃণকের আর্থিক সহয়তার আরম্ভার আপনালের প্রশালয়ে। **Preparation of Environment an Social Framework (ESF) Documents for Bangladesh Bhutan India Nepal Multiphase Programmat Approach Program **NEPALOR Program **Int. একটি গাবেছণা আর্থ এবং হুল বিশ্বরে প্রার্থী করার বিশ্বরে আর্থির মাধ্যমে বাছেইকুত কিছু পরিবারের করার বারে হুল বিশ্বর আর্থার বিশ্বর মাধ্যমে বাছেইকুত কিছু পরিবারের করার বারে হুল বিশ্বর আর্থার করা । এই বাছাইয়ে আন্দার নাম এমানে নাম এমানে করার বারে নাম আমানের করার বার মাধ্যমে বাছাইয়ে আন্দার করার বার নাম আমানের করার বার মাধ্যমে বাছাইয়ে আন্দার করার বার নাম আমানের করার বার নাম বার করার বার নাম করার করারে আন্দার করার বার নাম আমানের করার বার নাম করার করারে আন্দার করার মাধ্যমে বার বার নাম করার করারে আন্দার করার মাধ্যমে করার করার করার আন্দার করার মাধ্যমে বার বার নাম করার করারে আন্দার করার মাধ্যমে বার করার আন্দার করার মাধ্যমে বার বার বার মাধ্যমে বার বার বার মাধ্যমে বার বার মাধ্যমে বার বার বার মাধ্যমে বার বার বার মাধ্যমে বার বার মাধ্যমে বার বার মাধ্যমে বার বার মাধ্যমে বার বার বার মাধ্যমে বার বার বার মাধ্যমে বার বার বার বার মাধ্যমের বার বার মাধ্যমের বার বার মাধ্যমের বার বার বার মাধ্যমের		Lapto val	
তির্বাহাত এবং বাংলাদেশ মূল বন্দর বর্ত্ত্ব ক্ষেত্র আর্থিক সহয়তার আরবা আপনালের এলালায় "Preparation of Environment an Social Framework (ESF) Documents for Bangladesh Bhutan India Nepal Multiphase Programmat Approach Program" শামে একটি গ্রেক্ষণ ক্ষান্ত এই ক্ষান্ত হৈছেল গামের লাভি (থেকে কথা নেয়া সক্ষর বা আমানে উল্লেখ্য আরু আর্থার ক্ষান্ত বা হারে লাভি বির্বাহার আধানের নাম বাছাইকুক কিছু পরিবারের কাছ হতে বিছু করা সংগ্রহ করা । এই নাছাইরে আধানের নাম একেছে । আমান পরিবার খেকে সাংগ্রহ করা । এই নাছাইরে আধানের নাম একেছে । আমান পরিবার নাম বিরুষ্ঠ নাইরের নাম হার । আমান থেকে পরিবার করা হার না আমানের নাম বার্ত্তিক বার হার । আমান থেকে পরিবার বিনারে আপনির আধানের নাম বার নার নার নার নার নার নার নার নার নার ন		01	
তির্বাহাত এবং বাংলাদেশ মূল বন্দর বর্ত্ত্ব ক্ষেত্র আর্থিক সহয়তার আরবা আপনালের এলালায় "Preparation of Environment an Social Framework (ESF) Documents for Bangladesh Bhutan India Nepal Multiphase Programmat Approach Program" শামে একটি গ্রেক্ষণ ক্ষান্ত এই ক্ষান্ত হৈছেল গামের লাভি (থেকে কথা নেয়া সক্ষর বা আমানে উল্লেখ্য আরু আর্থার ক্ষান্ত বা হারে লাভি বির্বাহার আধানের নাম বাছাইকুক কিছু পরিবারের কাছ হতে বিছু করা সংগ্রহ করা । এই নাছাইরে আধানের নাম একেছে । আমান পরিবার খেকে সাংগ্রহ করা । এই নাছাইরে আধানের নাম একেছে । আমান পরিবার নাম বিরুষ্ঠ নাইরের নাম হার । আমান থেকে পরিবার করা হার না আমানের নাম বার্ত্তিক বার হার । আমান থেকে পরিবার বিনারে আপনির আধানের নাম বার নার নার নার নার নার নার নার নার নার ন	(Interviewers	: নিচের অংশটি উত্তরদাতার কাছে পরিক্ষারভাবে বর্ণনা করুন এবং তা	র অনুমতি নিয়ে আরম্ভ করন।)
Social Framework (ESF) Documents for Bangladesh Bhutan India Nepal Multiphase Programmat Approach Program" শামে একটি গবেশদা কাছ এই জন্য একটি৷ যেহেছ সকলেৰ কাছ থেকে তথা দেৱা সকৰ নাহ, এই আমাক বিদ্যাল হৈছিল বিদ্যাল কৰা কাছিক কাছিক প্ৰবাহিকৰ কাছ থকে কিছু কৰা সংগ্ৰহ কৰা। এই বাছাইমে আগনাৰ নাম একেছে। আমাক পৰিবাহে খেলে সাৰাহ্য কৰা কাছিক বিশ্বাহ্য কৰা সংগ্ৰহ কৰা হৈছে আগনাৰ কাছিক বিশ্বাহ্য কৰা কাছিক বাছাইমে কাছাক কৰিছে লগান কৰিছে লগান কৰিছে লগান কৰিছে আগনাৰ কৰাই কৰাৰ হৈছে আমাক কৰেছে লগান কৰিছে লগানে নাই কৰাৰ কৰিছে লগানে ৷ এখানে কৈছেখা যে, আপনি অনুমতি নামাৰ কৰি এই কৰাইমেন আমাৰ কৰি কৰাই কৰাইমেন আমাৰ কৰিছে লগানে ৷ এখানে কৈছেখা যে, আপনি অনুমতি নামাৰ কৰি এই কৰাইমেন আমাৰ কৰিছে লগানে ৷ এখানে কৈছেখা যে, আপনি অনুমতি নামাৰ কৰি এই কৰাইমেন আমাৰ কৰিছে লগানে ৷ এখানে কৈছেখা যে, আপনি অনুমতি নামাৰ কৰি এই কৰাইমেন আমাৰ কৰি কৰাই কৰাইমেন আমাৰ কৰিছেখা নাই কৰিছিল হাল ৷ আমান কৰাই কৰাইমান কৰা বা না কৰাই কৰাইমেন আপনাৰ কেছেখা যে, আপনি অনুমতি নামাৰ কৰি এই কৰাইমেন আমাৰ কৰিছেখা যে, আপনি অনুমতি নামাৰ কৰাইমিন মাৰ কৰাইমান কৰাইমান কৰাইমান কৰা বা না কৰাই কৰাইমান কৰাইমান কৰা বা না কৰাইমিন কৰাইমান ক			
Approach Program" নামে একটি গাবেষদা কাছ এর জন্ম এবেছি। যেকে সকলের কাছ থেকে কথা দোল সন্তব নয়, যাই আমাকে করেন্দা আছে গারিব মাধ্যমে বাছাইকৃত কিছু পরিবারের কাছ করে করা। এই আহি যোগনা প্রকাশ নাম পরিবার হার স্থান্ত করা এবং এখান থেকে পাওৱা কথা করা নাম পরিবার করা করে বিষয়ে করা করে বা এখান থেকে পাওৱা কথা করানা আমাকেরে করা এবং ক্রমণা করে বা বাবের করা হবে, ক্রমণা জারে নাম পরিবার করা মার নাম পরিবার করা হবে নাম আমাকেরেক করা দেশ্যমে গারিবার করা করে নাম পরিবার করা হবে না। আমাকেরেক করা দেশ্যমে আপনি হয়ত নগদ কোন কর্ম সহায় পারেন নাম করে এই করা, উপাত্ত নহুল জান সৃষ্টি করেরে এক্সেরে আপনার অধ্যানের অধ্যান করেরে সাংলাকেরের হার করে নাম প্রাক্তির বার হা স্থানর করেনের আর্বার বার হা করের সাম্বাহ করেরে বার হা স্থানর করেনের করের নাম হা করেরে বার হা স্থানর করেনের করেরে নাম হা স্থানর করেনের করের নাম হা স্থানর করেনের করের নাম হা স্থানর করেনের করেনের করেরে নাম হা স্থানর করেনের করেরে হার হার হার বার হার করেরে নাম হা স্থানর করের হার	বিশ্বব্যাংক এবং বাংলাদেশ	ভুল বন্দর কর্তৃপকের আর্থিক সহায়তার আমরা আপনাদের এলাকায় "Pre	eparation of Environment an
ভাজনাতার অনুমতি সাপেকে তথ্য দেয়া থকা করণন । SL. [Official use only] সাক্ষাক্ষার বহদেক ব্যবিধাঃ ব্যবিধার বহদেক ব্যবিধাঃ ব্যবিধার বহদেক ব্যবিধাঃ বহদেক ব্যবিধার বহদেক বহদিক	Approach Program উদ্দেশ্য মড়েছ লটারীর মা পরিবার খেকে সাধারন বি আপনাদের অনুমতি ছাড়া পাবেদ মা তবে এই তথ্য/ জলনে সম্বাত হব, তবে দি	" শাখে একটি গবেষণা কান্ধ এর জন্য এসেছি। যেহেতু সকলের কাছ থে এমে বাছাইকৃত কিছু পরিবারের কাছ হতে কিছু তথা সংগ্রহ করা। এই ব জু বিষয়ে তথা সংগ্রহ করা হবে। এখান থেকে পাভয়া তথা তথুমাত্র গবেষণ করে। নাম পরিচয় বাবহার করা হবে না। আমানেরকে তথা দেওয়ার করিষণ উপান্ত নতুন জান সৃষ্টি করবে। এক্ষেত্রে আপনার অংশগ্রহণ ঐছিকে, আগতি তে স্বাক্ষর করতে পারেন। এখানে উল্লেখ্য যে, আপনি অনুমতি দেখার পরও	াকে তথা দোৱা সন্তব নয়, তাই আমানে বাছাইয়ে আপনাৰ নাম এসেছে। আপন যা কাজে ব্যবহার করা হবে, কোন ভাবে য়ে আপনি হয়ত নগদ কোন অৰ্থ/ সহায় যদি এই কৰ্মান্তম অংশচাহনে এক তথ যে কোন সময়ে তথা দেৱা বন্ধ করে নি
ভাজনাতার অনুমতি সাপেকে তথ্য দেয়া থকা করণন । SL. [Official use only] সাক্ষাক্ষার বহদেক ব্যবিধাঃ ব্যবিধার বহদেক ব্যবিধাঃ ব্যবিধার বহদেক ব্যবিধাঃ বহদেক ব্যবিধার বহদেক বহদিক	N	San Econo	
ভিতরদাতার অনুমতি সাংশক্তে তথ্য দেয়া থকা করণন SL. [Official use only] সাংখ্যকার এইনের তারিও : এই এ	(4	1.60 £ 4 A	
St. [Official use only] সাক্ষাব্যার ব্যান্ত তারিপ : 2 2 - 1 - 2 2 সাক্ষাব্যার ব্যান্ত তারিপ : 2 2 - 1 - 2 2 সাক্ষাব্যার ব্যান্ত তারিপ : 2 2 - 1 - 2 2 সাক্ষাব্যার ব্যান্ত তারিপ : সাক্ষাব্যার ব্যান্ত তারিপ : সাক্ষাব্যার ব্যান্ত তারিপ : মূলার ব্যান্ত তার ব্যান্ত তারিপ : মূলার ব্যান্ত তার ব্যান্ত তারিপ : মূলার ব্যান্ত তার বিলান বিলান বিলান বিলান বিলাল বিলান	দাক্ষর/ টিপসইঃ		
সাক্ষমকার ব্যবদের তারিখ । 2 2 - া - 2 2 সাক্ষমকার কাল সময় । তার বিল		[উভরদাতার অনুমতি সাপেকে তথ্য নেয়া থক করুন]	
সাক্ষাব্যবার প্রহালের তারিবা : 2 2 - 0 1 - 2 2 সাক্ষাব্যবার ভারত সময় : 0 9 - 3 0 বিভিন্ন সাক্ষাব্যবার প্রহালের প্রহাল বা হ তার করে বিভাগ বিভা	St. [Official use only]	HHID:	2-0-73
মূশ্বভাইন্নারের নাম । উত্তর্গাভার নাম । আনা-ব্যাহাল্যানী বাজি) । আনা প্রধানের নাম । আনা প্রধানির নাম নাম নামার । আনা প্রধানির নামার । আনা মার নামার নামার । আনা মার নামার নামার নামার । আনা মার নামার নামার নামার । আনা মার		2 2 -0 1 -2 2 সাক্ষ্ডার কর সময়ঃ	09-30
সুপাৰভাইজাবের নাম । তিনি ক্রিক্তি ক্		দিন মাস বছর	খটা খনিত
স্পাৰভাই জাবের নাম । উত্তর্গালার নাম । আনা প্রধানের নাম	সাক্ষাৎকার গ্রহনকারীর নাম ঃ	THE COLUMN STREET AND ADDRESS OF THE PROPERTY	
ভবনাভার মম (খানা প্রধান বিভি) । থানা প্রধানের নাম । বিভাগিত তিকলো : বিভাগিত হিকলো : বিভাগিত হিকলা : বিলাম : বিভাগিত হিকলা : বিলাম : বিভাগিত হিকলা : বিলাম : বিভাগিত হিকলা : বিলাম : বিভাগিত হিকলা : বিলাম : বিভাগিত হিকলা : বিলাম : বিভাগিত হিকলা : বিলাম	স্পারভাইজারের নাম ঃ		
থানা প্রধানের নাম । থানা প্রধানের নাম । থানা প্রধানের নিম বা		प्राप्तिक वर्णकार वर्ण	
খান প্রধানের নাম । আমা প্রধানের নাম । আমার প্রধানের নাম । আমার প্রধানের নাম । আমার প্রধান করে নাম । আমার করে নাম নাম । আমার করে নাম বিশ্ব		ह्याः (वर क व च्याक्री नावन नावत ।	
থামের নাম ও কোড । বিশ্বনিক : তেনি বিশ্বনিক বিশ্বনিক : তেনি বিশ্বনিক : তেনি বিশ্বনিক বিশ্বনিক নামার । আমের নাম বিশ্বনিক : তেনি বিশ্বনিক বিশ্বনি	খানা প্রধানের নাম ঃ	- (मा : विरुक्त प छा। क्री महिन नायह :	01
ব্যাহের নাম ও কোন্ত । বিষ্ণাবিত বিকলে। গুলার । কিন্তাবিত : কিন্তব	থানা প্রথানের পিতার নাম।	प्रका प्राप्टपनाची	
বিজ্ঞানিক : ত্রা ব্রা ব্রা ব্রা ব্রা ব্রা ব্রা ব্রা ব	গ্রামের নাম ও কোড ঃ	(ME)	
বিজ্ঞানিক : ত্রা ব্রা ব্রা ব্রা ব্রা ব্রা ব্রা ব্রা ব		and: Talente: OC Ret HAT MINI/S MISHIN	STE- I'M HABIESTE
থানা সনসোর মোদাইল নাথার। [1] ে তি এ এ এ এ এ এ এ এ এ এ এ এ এ এ এ এ এ এ		· od - adelini	1-1241
উন্ধানতা এই এশাক্তা কত বছর ধরে কাবাত করিছেন। হিন্দু করে বাকলে এচ দিবুল। উত্তরনতার ধর্ম 1 = মুগলিম: 2 = হিন্দু: 3 = বৌদ্ধ: 4 = ব্রীরীল: অন্যানা (উল্লেখ কলম)		THE DESIGNATION OF THE PROPERTY OF THE PROPERT	altho Have o
উভরদাতা এই ঞাকর কত বছর ধরে কাবাস কর্মছেন। সিন্দ সময় বস্তবাস করে থাকলে 95 দিবুল। উভরদাতার ধর্ম 1 = মুসপিম: 2 = বিশ্ব: 3 = বৌদ্ধ: 4 = প্রীষ্টান্দ: অন্যান্য (উরোধ কামন)	খানা সনসেরে মোবাইশ নাঘারঃ		121 0196464
উজ্ঞানতার ধর্ম । = মুসলিমঃ । 2 = বিশ্বঃ । 3 = বৌদ্ধঃ । 4 = খ্রীষ্টালঃ অন্যান্য (উল্লেখ কামন)	উদ্ভৱদাতা এই এলাব		1 2
			1
्रव्यापायम् वस्य वस्यापायः अस्यापायः अस्यापायः स्थापायः स्थापायः स्थापायः (स्थापः रण्याः (स्थापः रण्याः (स्थापः			
	উল্লেখন লাভ	1 = বাজালঃ 2 = বিহারঃ 3 = আদবাসা; ঝন্যান্য (ওচ্চেম্ব কর্মন)	



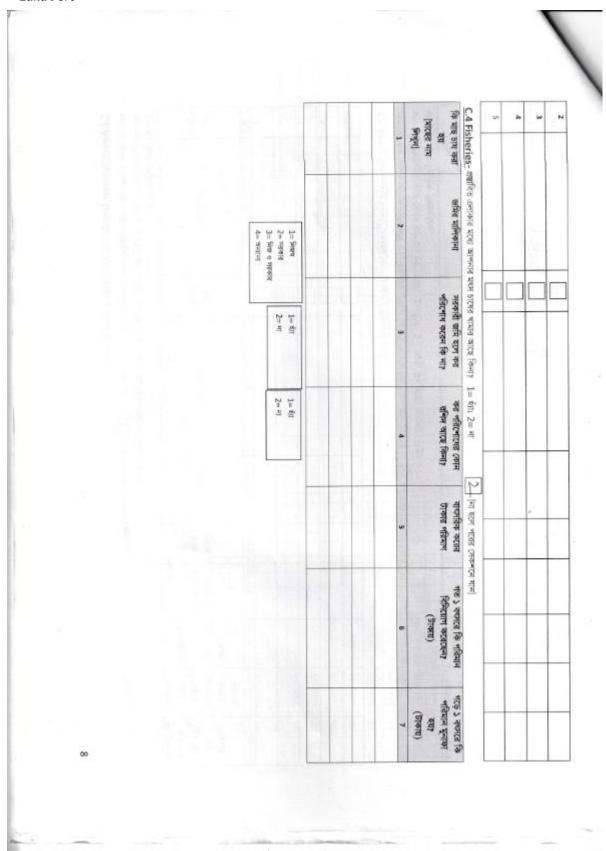
= 100, include opported and in		ৰাজিয় মালিকেল নাম নিক্ৰেম বান্ধে নাম লিখুনা		माः क्यान-	
00 = নব্য ক্রেণী পাল 10 = ক্রম্নসিনি অবব্য সম্মান 11 = এইড্রসিনি অব্য সম্মান 12 = বিঙ্গ,বিভ্রম, বিন্তাসি অব্য সম্মান 13 = ক্রম,ব্যস্থানা ভ্রমেনি অব্যান 15 = ক্রম,ব্যস্থানা ভ্রমেনি 15 = ক্রম্মনার মুন্নি শিকা 88 = শিকিত করে ক্রমুক্ আমি না 98 = লিকিত অব্য ক্রমুক্ আমি না 98 = লিকিত অব্য ক্রমুক্ আমি না 10, এনবিভ্রমেন্ন ব্যান 1 = ক্রমনার মুন্নি 2 = অব্যাস হিলা, এবল নাই 2 = অব্যাস হিলা, এবল নাই 3 = মুন্ত, মুন্ত অব	A CONTRACTOR OF THE PARTY OF TH	(নিজম মহ না হলে।) আপনার সাপে ধর হানিকের সম্পর্ধ বিদ	8		B1: 5. সম্পদ্ধি ব্যয় । 1 = নিকটাল্লীয় 2 = দূর সম্পদ্ধে পালীয় 3 = খনাথীয় অন্যান্য (উল্লেখ কলে।)
3= ভাঠি হয়েছে বিকন্ধ অনিকামিত (এক মানে ১০ বিদেন্ত কম) 4- ভাঠি হওয়ার আগেছার আছে 5- ফুল থেকে মারে অন্তা 6- সম্ভালনা প্রেম করেছে 6- সম্ভালনা প্রেম করেছে 00 – কেনি করি পাল মান 01 – অব্যাহ ক্রেমী পাল 02 – ক্রিমী ক্রেমী পাল 03 – ক্রমী ক্রমী পাল 04 – ক্রমী ক্রমী পাল 05 – করম শ্রেমী পাল 06 – করে শ্রেমী পাল 06 – করম শ্রেমী পাল 06 – করম শ্রেমী পাল 08 – আইম শ্রেমী পাল		कड मेका	4		
3- चर्डि हतार कियु जिन्मी (बरु मारन ५० मिराल कर) 4- चर्डि स्वशास धारणभाग क 5- भूम (वरुक गरत गड़ 6- मूझामा (तम करहरू 9, मुस्सीक दलम दानी माम ग 00 = दलम दानी भाग मा 01 = युवा दानी भाग मा 02 = दिवा दानी भाग मा 03 = यूवा दानी भाग 03 = यूवा दानी भाग 04 = कर्ड्य दानी भाग 04 = कर्ड्य दानी भाग 06 = यह दानी भाग 08 = यहार दानी भाग 08 = यहार दानी भाग 08 = यहार दानी भाग 08 = यहार दानी भाग 09 = यहार दानी भाग 08 = यहार दानी भाग 08 = यहार दानी भाग		ভান্ত নাম বল ভান্ত ভিভানে দেয়া মুক্ত 1 = মানে; 2 = শছরে	m		
6. বাছিল বাইলে ছিলা বিলা । 1 = হাা 2 = ল 7. বাছিল বাইলে বাকলে কোড । 2 =লাকালা বাইলে একই লোম কোলে বাইলে একই লোম বিলাগ 3 = মন্দ্র লোম (মান্দরা 4 = মন্দুর শাল (মান্দরা 5 = লেনের বাইলে 9 = জানা					
2	tatus	ঘর নিজেন হলে, নর্থনান মূল্য (ভিটা নালে তথু যারের মূল্য (টালা) (এই প্রান্ত পূল্ল করে চন্দ্র প্রান্ত্র		800000	
	S.B1 House-ownership status	আপনার মতের মালিকানার ধরন কিছ (কোড সেখুন) জিন্ধা হলে বল্প ত এ মানা	1	2	1 = जाड़ा तावा 2 = तिवान, देश्वीकृष्ट 3 = तिवान, देश्वीकृष्ट 3 = तिवान, उमाकृष्ट 4 = तिवान, देश्वातिकात ग्रह्म शांख 5 = तिवान, वाल काल काथ ग्रह्म शांख 6 = जात्मास (উद्धान कलन)
2. সাংসদ কোছ ঃ 1 = পুক্ৰম 2 = নাজী 3. খালা প্ৰদালৰ সাংসদ কৰা 3. খালা প্ৰদালৰ সাংসদ কৰা 10. = খালা প্ৰদাল 02 = খালা প্ৰদাল 03 = কেপে নোৱা 04 = কেন্তেৰ নামাৰ্থ 05 = পিকা, বাজা 06 = খালাক,শালিক। 08 = খালাক,শালিক।	S.B1 Hou	আপদার মরের কিছ (কোড সে জন্ম ও এ মানা			\$.81; 1. woos silves 1 = sign one 2 = free, Joshpe 3 = free, Joshpe 4 = free, Soothers 5 = free, set sins 6 = set sign vers sign writet (Soys seer)

5. B2 Built and Dwelling environment gra; ঘৰেব কিসের তৈরি [] দৈর্ঘ্য (ফুট) ি এছ (কুট) (INTERVIE ধরণ একতলার অধিক হাদ (अशान একতলার অধিক অবকাঠামোটি WER) পরিমাণ/ নিৱাণকাল মেৰো হলে একটি তলার হলে একটি কয় তলা সার্বিক অবহ সংখ্যা (भाग) দৈৰ্ঘ্য| তলার প্রস্থ বিশিষ্ট? দেখে কি মনে হয়? 10 यत्/ कांशस्था - 1 5 5 33 5 16 t 5 28 2016 3 धत/ काठादमा - 2 2 7 5 5 30 10 300 3 2021 ঘর/ কাঠামো - 3 9 5 5 6 42 3 2021 খর/ কাঠামো - 4 2 3 5 9 45 2019 2 ঘর/ কাঠামো - 5 2 2 5 5 25 3 2.020 ঘর/ কাঠামো - 6 8 6 48 2017 3 मत/ काठाटमा - 7 2015 3 पत्र / काठाटमा - 8 ঘর/ কটোমো - 9 ঘন/ কাঠামো - 10 B2: 1 খব/ কাঠামোর ধরণঃ 10= প্রধান কটক/ মেইন গেট B2:2; 3; 4 কিলের তৈথি B2:10' সার্বিক অবস্থা 1 = বসত খর 11= পীমামা প্রাচীর/ বেড়া 1 = যাস/গড়/পাটকাঠি/পাতা/প্রাস্টিক/চট 1 = ভয়দশা 12= টিউবভয়েল/ নলক্প (গঠার) 2 = বারাঘর 2 = বাল 2 = সামান্য মেলামত সবকাৰ 3 = राज्ञभा 13= টিউবওয়েল/ কলকুল (অগডীর) 3 = कामामाणि 3 = काम व्यवद्वा A = convenientबन्डामा (डेटहाश करान) 4 = টালি/টাইলস 5 = টয়লেউ/ প্যাট্রন 5 = ইট/সিমেন্ট/রভ 6 = লোকান/ ব্যবসা প্রতিষ্ঠান 6 = कार्व 7 = গল-ছাগল/ হাস-মুরণি রাখার ঘর 7 = छिन ৪ = মালপার বাধার মর/ ওদাম 8 = দেয়াল/ হাদ নাই 9= গোসলখানা , টয়লেট একসাথে অন্যান্য (উল্লেখ করুন) SL 원함 Code List কোন্ত লিখুন 08. Interviewers- গ্রন্থ করবেন না, নিজে পর্যবেক্ষন করণনঃ 1= (4) বাঞ্চির চারপাশে গাছপালা কেমন আছে? 2=(माणियुपि 2 3= 957 4= अरकवासाई (नई 09. Interviewers- প্রপ্ন করবেন না , নিজে পর্যবেক্ষন করুকঃ 1 যৱের আশে-পাশে সবজি লাগানো যায় এমন খোলা জায়গা আছে কিং 1 = 1 10. Interviewers- প্রপ্ন করবেন না, নিজে পর্যবেক্ষন করননঃ 2 = vrযদি হ্যা হয়| সেখানে সবজি লাখানো হয়েছে? 1 এই ৰাড়ির/ বাড়ির সাথে/ ৰাড়ির পাশের (কমন নয়) খোলা জন্মগা/ উঠান কি কি ধরণের কাজে ব্যবহার করা হয়ঃ: 11. * भूगितः कर -4


	2161 6011	was sarat, &	15 BLOROW.
000000			
		গাছের নাম, ধরণ ও সংখ্যা শিখুন	
ē.	গাছের নাম	গাছের ধরন	মোট সংখ্যা
-17	W. P. P. C.	1= ফলজ: 2= বনজ/ কাঠ; 3=ঔষধি	200
	13 10	1	7
	61012		4
	21 NAW		1
i e	MAH!		2_
	CIPIN -		A 1
	(H27) FH	2_	10
,	(4010)		3
		150 2150	
¢			
	রথ করুন-		No. 1 T
The state of the state of	নুথ করুন-		A
The state of the state of	ন্থুখ করুন-		
.m गमा , डिट	तुषं कक्षमः		
The state of the state of	নুথ করুন.		
	तुषं करूम-		
	तुषं करूम-		
	द्वार्थ करूम-		
The state of the state of	तुषं करून-		
	तुषं करूम-		
	तुषं करून-		



11	0	A 및	C3 Ab অপনার জমি বর্গা জমির স্বা	s	A	w	2	1	0	^권
भाः येषा होता	1	জমির মালিকের নাম	C.3 About Sublease land/lease/Mortgage / Rental (in) আপনার খানা অনোর মালিকানাধীন জমি কর্গা/লীজ/বন্ধক/জড়া বিসেবে নিয়েছে কিছ জমি কর্গা/লীজ/বন্ধক/জড়া নেয়ার ধরণ 1= বর্গা দেওয়া: 2= লীজ: 3= বন্ধক: 4= । জমির মালিকের বিশ্বাবিক বিব্যাব বিশা:						1	চাষীর নাম
Ξ,	2	জুমির গুরুব	ntgage / R ছ/বন্ধক/ভাড়া দেবল্লা: 2=						2	खंभे संबद
(E) N.41, N8 (966)	-	জমির মালিকের ঠিকানা	C.3 About Sublease land/lease/Mortgage / Rental (In) খাপনার থানা অনোর মালিকানারীন ভামি কর্গা/লীভ/বঙ্গক/ভাড়া থিসেবে নিয়েছে কিয় 1= হাঁয়; 2= না বিজ ভামি কর্গা/লীভ/বঙ্গক/ভাড়া নেয়ার ধরণ 1= বর্গা লেওয়া; 2= লীভ; 3= বঙ্গক; 4= ভাড়া; অন্যান্য (উল্লেখ করন)						3	চান্ত্ৰীর ঠিকানা
2	4	ন্ধমির নৌজা	্ৰা । না হলে পরের সেকশনে যান। খে করল।						4	विभिन्न भीवन
		14 · 图	AN CHANCE						s	रहे अस्ति मृ
66.	0.	জমির পরিমাণ (শতাংশ)	শ্বন							জমির পরিমাণ (শতাংশ)
so.	7	উৎপাদনের কত অংশ পরিশোধ করেন (শাতননা)							7	উৎগাননের প্রাপ্ত কত অংশ পান (শতকরা)
4	50	বন্ধকের ক্ষেত্রে প্রশানকৃত প্রকলালীন চীকার পরিমাণ		15 00						ব্যুক্তের ক্ষেত্র পুরীত এককাশীন ভাকরর পরিমাণ
	9	নীজ/তাড়ার ক্ষেত্রে প্রদানকৃত বাৎসরিক টাকার							9	শাল/ভাঙাৰ ক্ষেত্ৰে প্ৰাপ্ত বাহসপ্ৰিক টাকার পরিমাণ



ক্রমিক নং	নিচের সম্পদগুলোর মধ্যে অপনার খানায় কোনটি কতরলো আছেঃ	পরিমান (সংখ্যা)	বৰ্তমান মূল্য (টাকা)	আপনার খানা কিলাবে এই সম্পাদ আর্জন করেছে: 1 = কব্ 2 = উল্লোধিকার 3 = উপহার/ দান
1	The second second second	1	2	ı (একাধিক কোম হতে পাৰে)
01.	রেভিঙ/ সিভি প্রেয়ার			1 1
02.	টেলিভিশন 🗸	1	8000	4,_,_
03.	বৈদ্যুতিক পাখা	3	3000	
04.	क्षिक	1	25000	Щ,Щ,Щ
05.	মোবাইল ফোন	4	12000	[],[3],[
06.	সাইকেল	1	1300	1,_,
07.	মেটিরসাইকেশ	-	120 000	
08.	সেলাই মেশিন		THE STATE OF	
09.	আলনা/আলনারী/কেবিনেট/শোকেস	2	15000	1
10.	অলংকার (সোনা ও রংগা) আনায়	2_	10000	1,3,
11.	রিক্সা/জ্যান			
12.	গরু/মহিষ	1	65000	[],[],[]
13.	হ্যপদ/ভেড়া			
14.	কবুতর/ হাঁস /মুরগী	40	8010	11,57.
15.	সিএমজি/ অটো বিঝা/ করিমন/ ইজি বাইক			
16.	খাট	4	12000	ППП
17.	চেয়ার	A	2000	ППП
18.	টোৰণ		1000	
19.	ট্রপার/নৌকা/নৌয়দ	- 1	100	
20.	ট্রাক্টর			
21.	গ্যামের চুলা	1	2000	
22.	পানির পাম্প/ শ্যালো মেশিন	-		
23.	কম্পিউটার (ডেম্কটপ/ল্যাপটপ)			
24.	বৈদ্যতিক ইডি			
25.	অন্য সম্পদ (১)			<u> </u>
26.	জন্য সম্পদ (২)			
27.	जना अण्लम (७)			
21.	7.9.31 37 (*)6 30 at at at at at at at at		10.	



ente la con	12. yearfel (405 i 2 10. 12. yearfel (405 i 1 = feetbr@u; 2 = yea yearfel anglis; 3 = serr@la	# # # # # # # # # # # # # # # # # # # #
	1 = 1900%, 2 = [438] Nervij (3 = 20100); 4 = 201001 199, 4008 SPR3 0.5 = 41100 0.6 = 41100 0.6 = 41000 0.6 = 41000 0.7 = 41000 0.8 = 41000 0.8 = 41000 0.9 = 41000 0	
O3. Dest wass	1 = 1920s, 2 = [43] 19 48 19 4028 35918 00 = 411676 00 = 411678 00 = 411678 00 = 411678 00 = 411678 00 = 411678 00 = 411678 00 = 41168 00 =	
24. smallflor (samé cant) (saptane)	25 = \$\$\text{\$\t	
Approx many after two constraints	12 = (স্পান হয়ের ভাষা, বুলার সন্ধান্ততো করে (ব্যবহার) 13 = বিছাল লাভান, বিলিক, বাস দ্রাইজার 14 = হরার / কেলি কালা 15 = বাইনের নাস নিউল্লেখন বাস মিনিক 16 = কালাকন, কেলেল বাম মিনিক 18 = সফ মন্ত্রার (সাইনাই সাংকা, কলাবা) 19 = সফ মন্ত্রার (সাইনাই সাংকা, কলাবা) 20 = কাম ইনাইনাই দান্তা কর্মী (মাই, মানু কেলিক) 21 = কাম ইনাইনাই দান্তা কর্মী (মাই, মানু কেলিক) 22 = কাম ইনাইনাই মানু কর্মীয়া (মানু কর্মীয়া বিভান ক্রমীয়া বিভান ক্র	2 11 111 111 111
15	01. শেশা কোচ 1 01. শুনিগা কোচ 1 02. কুনি দিননাত্ব (মাত্ৰা বাসি) 03. কুনি দিননাত্ব (মাত্ৰা বাসি 04. কোল / মাত্ৰা কি 05. কুন্দা মুনিগ (মান্তা মুনিগ 06. কোল / মুনিগ (মান্তা 07. কান/ মুনিগ বামান 08. সৰ্বাধা মুনিগ (মান্তা 10. কান/ মুনিগ বামান 11. কিনিগ আন মান্তা মুনিয়াল ব বামা 11. কিনিগ আন মান্তা মুনিয়াল মান্তা মুনিয়াল ব বামা 11. কুনিয়াল মুনিয়াল মুনিয়	

	Poverty status ঃ	কোভ	কোডের তালিকা
F4.	1	2	3
1.	এই খানার সদস্যরা কি ধরনের পাহখানা ব্যবহার করেন?	3	1= মোপা মঠ , 2= কাঁচা 3= স্যানিটারি
02.	আপনার খানার কোনো সদস্য কি সিনমজ্বির সাথে যুক্ত?	1	1= हैं।। 2= भा
03.	আপনার খানার ৬ থেকে ১৭ বছর বহুসের সকল শিশু কি কুলৈ যায়?		1= ইয় 2- না 99= প্রযোজ্য নয়
04.	আপনার খানায় কি বিদ্যুৎ সংযোগ আছেঃ		Paragonia - Tanana -
05.	অপেনার খানায় কি নিজৰ কোনো গধাদি পথ আছে?		1- शा 2- ना
06.	আপনার খানায় কি কোনো আলাদা রান্নাখর আছে?		
07.	আপনাদের খানার খাবার পানির প্রধান উৎস কিং	5	সপ্তাই/ পাইপের শনি (বাছিতে) সপ্তাই/ পাইপের পানি (বাছিত বাইরে) সনকারি কল কর্মা কর্মা কর্মা ক্রিলিক কর্মা ক্রিলিক কর্মা
08.	আপনাদের খানার জ্বালামীর প্রধান উৎস কিঃ	1	1 — লাকড়ি/ কঠ/ বড়ি 2 = কথলা 3= পাক্তা, মড়, মুটে ইত্যাদি 4 = খ্যাম/ বায়োগ্যাম/ এলপিডি 5 = কেরোনিশ 6= বিশুং অন্যানা (নিদিষ্ট ককন)
09.	আপনার খানার আয় এবং খান্সের খরচ হিসেব করে আপনি আপনার খানাকে কোন অবস্থানে রাখবেন?	3	1= স্বস্থত খাদ্য ঘাটতি থাকে 2= মাকেমাকে খাদ্য ঘটতি থাকে 3= থাটতিও লা উত্ত ও না 4= খাদ্য উত্ত থাকে
10.	বিগত ১২ মাসে এ অবহার কেমন পরিবর্তন হয়েছে?	1	1- উপ্লিচ হয়েছে, 2= অবনতি হয়েছে 3= একই বৰুম আছে
11.	বিগত ১২ মদের গড় আহ বিবেচনা করলে একটি সাধারন মানে আপনার খানার মোট আয় কতঃ		13900
12.	বিগত ১২ মদের গড় বায় বিবেচনা করলে একটি সাধারন মালে আপনার খানার মোট বায় কত?		12000
13.	বিগত ১২ মাসে থানা সদস্য ব্যতীত অন্য কারো নিকট হতে আপনার থানায়, কোনো টাকা/ অর্থ এসেছে? (দেশের ভিতরে বসবাসকরী বা প্রবাদী কোনো পরিবারের সদস্য, আপ্রীয়, জনাত্মীয় হে কারো নিকট হতে আসতে পারে কিন্তু কর্ণ হিসেবে		1— रंग 2— ना
14.	मा)	500	00
14.		100	

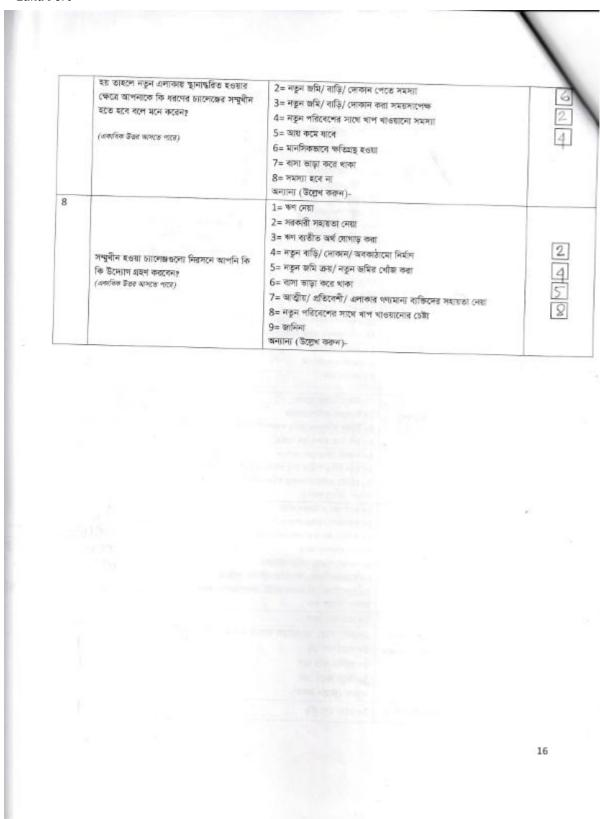
S.G. Health: S.G.1. Health Center:

JPR.	গশ্ন	কোড	কোভের তালিকা
1.	গত ৫ বছরে এই এলাকায়/ কমিউনিটিতে কোনো নতুন স্বাস্থ্যসেবা কেন্দ্র গড়ে উঠেছে অথবা বিদ্যমান স্বাস্থ্যসেবা কেন্দ্রগুলোর মানের কোনো উল্লেখ্যযোগ্য উন্নতি হয়েছেঃ	2	3= देग ३= मा
2,	এই এল কার ছাদ্ধুসেবা কেন্দ্রগুলো সপ্তাহে সাধারণত ক্যাদিন সেবা প্রদান করে থাকে?	1	১= প্রতিদিন ২= সপ্তাহে কয়েকদিন ৩= সপ্তাহে একদিন অন্যানা (উল্লেখ করুন)
3.	স্মান্ত্রসেবা কেন্দ্রগুলোতে চাহিদানুষায়ী পর্যাপ্ত পরিমাণ যন্ত্রপাতি এবং উপকরণ আছেঃ	2	১= ইাা, পর্যাপ্ত ২= না, পর্যাপ্ত নদা ৫= কিছুই নেই
4.	ষাছ্যসেবা কেন্দ্রগুলাতে চাহিদানুযায়ী পর্যাপ্ত চিকিৎসক/ নার্স (চিকিৎসা সম্পৃক লোকবল) আছে:	1	1= মা, প্ৰাপ্ত 2= না, প্ৰয়প্ত নৱ 3 = কিছুই নেই
5.	আপনার মতে, আপনার কমিউনিটিতে বা এলাকায় সবচেয়ে বেশি প্রচলিত তিনা ট রোগ/অসুস্থতা কী কী? (একাধিক টক্স আসতে পাবে)	2 8 7	1= নিউমেনিয়া 2= স্বাদি/ কশি 3 = আক্রমা 4 = ভারনিয়া
6.	গত ১ বছরে আপনার খনার সদস্যদের মধ্যে কোন রোগে আক্রান্ত ইবার হার বিশি হিশাং (একাধিক উরৱ আসতে পারে)	2 8 7	5 = কৃষি 6 জেছ 7 = টাইকয়েড 8 = ভাইরাস জনিত জুর 9 = অ্যালার্জি 10 = বিভিন্ন ধরনের ইনজেকদন 11 = এইচআইতি/ এইচস/ যৌনবাহিত রোগ 12 = কোতিজ-১৯ 13 = কোন্সিই নর জন্যানা (উল্লেখ করুন)
7.	গত ১ বছরে আপনার পরি বারের কোনো সদস্য কী করোনা আক্রান্ত হয়েছেনঃ	2	1— हैं। 2= मा
8.	করোনা মহামারীর প্রকোপ তব্দ হবার পর থেকে করোনা বাতীত অন্যানা রোগের চিকিৎসা গ্রহণের কেন্দ্রে কী ধরনের প্রতিবন্ধকতার সম্মুখীন হয়েছেন/ইচেছনঃ (একাধিক টক্তর অসতে গরে)	4	অইবাস আফাৰ হওয়াব তথে চিকিৎসাকেন্দ্ৰে যাওয়া হয়নি অছ্যকেন্দ্ৰ অনেক ব্যস্ত হিল অভ্যক্তিকথা না লিয়ে কিবিয়া নিচেছি বভিকদ্ধকতার সন্মুখীন হইনি অন্যানা (নিদিষ্ট করুন)
9.	আপনার খানার সকল সদস্য কি করোনার টিকা গ্রহণ করেছে?	2.	1= केंग 2= ना
10.	না হলে, কেন্দ্র (প্রধান ৩টি কারণ আনুন)	1	1= বন্ধমানে টিকা নেওয়ার অনুপযুক্ত 2= আছাকাছি কোনো টিকাংগোন কেন্দ্র নাই 3= কিন্ধারে টিকা নিতে হয়/ নিবন্ধন করতে হর জানা নাই 4= ভরসা নাই/ বন্ধমনে যে টিকা

				করিনা 5= টিকা নেওয়ার নাই 6= অর্থনৈতিক	র্থান্ত তথ্য জানিনা ই, টিকা গ্রহণের
S.G.2. Access to Heal শ্বাছ্যসেবা প্রদানকারী প্রতিষ্ঠানের নাম	th Services: আছে কিনা? 1= হাঁা 2= না 3= জানি না	দূরত্ব (কিমি :)	সেবা নেয়া হয় কিনা? 1= হাঁা 2= না 3= প্রয়োজন নেই	যাতায়াতের বাহন/ মাধাম (সবাধিক ব্যবহৃত)	যাতায়াত খরচ (সবাধিক ব্যবহৃত)
কমিউনিটি হেলঘ ক্লিনিক	3				
ইউনিয়ন পর্যায়ে হেলঘ কমপ্রেক্স	2.				
নগর মাতৃসদন ক েন্দ্র (ম্যাটারনিটি ক্লিনিক)	Ш	10	2	3	60
উপজেলা খাস্থ্যকেন্দ্র সদর হাসপাতাল		10	2	g	60
এনজিও পরিচালিত	3	10		5	60
মাস্থ্যকেন্দ্র বেসরকারী হাসপাতাল		10		5	60
দক্ষ বেসরকারী চিকিৎক হাঁতুড়ে ডাঙার	3	1			
অন্যান্য (উল্লেখ করুন)		1		Ш	
যাতায়াত ব্যবস্থা: 1=পানে হেঁটে, 2=সাইকেল, 3=বিকলা 4=ভ্যান 5=অটো-ভ্যান 6=বাস 7=টোন: অন্যানা (উপ্লেখ করণন)					,
					14

15

PW.	S.H. Eviction Threat ধার	0	अंख	কোড লিখুন
	বর্তমানে আগনি যেখানে বসবাস করছেন সেখান থেকে বাসজ্ঞান পরিবর্তমের ডিস্কা -জাবনা আছে বিজঃ	1= হাঁা 2= শা [দা হলে প্ৰশ্ন নং 3 এ যান]		2
2	বাসছান পরিবর্তনের পরিকল্পনা থাকলে কেন পরিবর্তন করবেন? (প্রধান দুইটি কারণ আনুন)	01 = বন্যা 02 = সাইক্রেন/টর্নেডো 03 = নদী-ভাঙ্গন 04 = অতিবৃদ্ধী 05 = অতিবিক্ত গ্রম 06 ভ অতিবিক্ত বাড়া 07 = জন্যানক্তর 08 = চুমিক্রম্প 09 = চুমিক্রম্প 10 = গুনিক্র 11 = মান্নস্কর্মাণ 12 = বরা 13 = তকনো মৌসুমে পানি অল্পতা 14 = মান্স্রস্করে লাপো জীবন-মাপন	15 = জনালের সাথে রগাড়া বা সংগ্র্য 16 = শিকা 17 = উচ্ছেল হওয়া/ আশংকা 18 = বাবা-মারের/ বামীর সাথে বগাড়া 19 = জাড়া বেশি/বৃদ্ধির করেন 20 = বাবসার ক্ষরিত হওয়ার করনে 21 = জায় রোজগার/ক্ষরিব কারনে 22 = সামীর অসুমৃত্য/মৃত্যুর কারনে 23 = সাকুরীর কারনে/বন্দী 24= কমতাশাশীদের রাজারের জালা 25= বাজার ভবিষাত ভিত্তা করে 26= বাবা-মার সাথে এসেছে জন্যানা (উরোধ করুন)	
3	বর্তমানে যেখানে বসবাস করছেন, সেখান থেকে উচ্ছেপের আশংকা/ভয় কর্তটুকু/ কেমন ? (কোন্ত 1 অল 4 লং এরে যান, 2 ও 3 ফল 5 নং এরে যান)	1 = বুবই আতংকিতঃ 2 = তেমন আশংকা নেই 3 = সম্বাদনা নেই:		3
4	উচ্ছেদের আশংকা থাকার কারন? (প্রধান দুইটি কারন আনুন এবং 6 নং প্ররে নদ)	আংগও উচ্ছেদ হয়েছে ভেছেদের নোটিশ পেয়েছে ভিছেদের নোটিশ পেয়েছে ভিছেদ প্রতিরোগে ছালীয় প্রধানশালী ভিছিদ প্রতিরোগের আনহাকা ভিছিদ বিশ্বিত বিশ্বার কর্মানি তে ভার্মিনির অবিষ্যাত সম্পর্কে সঠিক আ অন্যান্য (উর্মেণ কর্মন)	ভূলপারদের হছগত হওয়া	
5	উচ্ছেদের আশংকা না থাকার কারনাঃ (প্রধান পুইটি কারন আনুন)	আগে কথনো উপ্লেচ হয়নি আগে কথনো উপ্লেচ হয়নি আগে কথানা হয়/হোলিং লখন "নিয়মিত কর লেয়া হয়/হোলিং লখন "হবধ পদিদপর আহে "সংগঠন/সম্মিতি/সম্মিত প্রতিরোধ "উজেদের বিকাকে আপালতের মুগিব "লতুন বিভিন্ন তৈরীর অন্য অমিটি ভে অন্যান। (উপ্লেম বর্ষান)	/কণকপন আহে নদেশ আহে	1, order and an ania or (0 ania
6	প্রকল্পের কারণে যদি আপনার বসভন্তিটা/ জমির ক্ষতি হয় তাহলে এই ব্যাপারটিকে আপনি কিন্তাবে দেখেন/দেখবৈনঃ (একাফিক ইন্তর অগতে গতেঃ)	1= আয় কমে যাবে 2= জমি/ বাড়ি/ অবকাঠামো হারাবে 3= খরচ/ বায় বৃদ্ধি 4= আর্থিক ক্ষতি হবে 5= কিছুই করার নেই অন্যান্য (উল্লেখ কর্জন)-	চ হবে বা ক্ষতিগ্ৰন্থ হবে	2 4




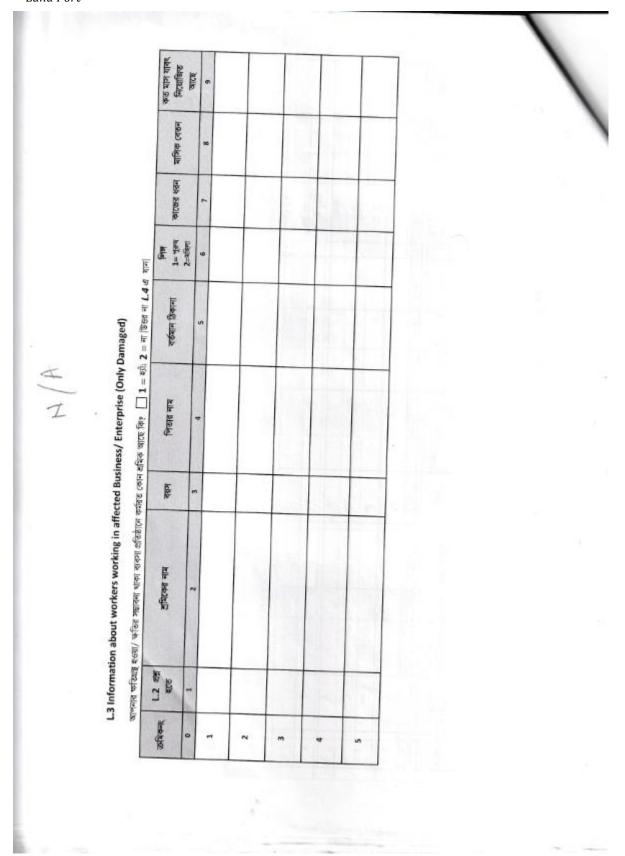
ī		প্র	cture is damage	1		তালিকা		(काह	निथुन	
1.	জমির মালিকানা			1= নিজ						
				2= সরক				Г	1	
					জ্ঞক প্রতিষ্ঠান নির্দিষ্ট করুন					
2.	ক্ষতির ধরণ	77.7		1= আংশি		,		-	_	
	11.00			2= 3120				1 5	2	
3.	অধিগ্রহনকৃত জমি ব্যতিত বিব	ক্স বা অন্যকোন জমির	বাবছা আছে কি না?	1= की				0	7	
				2= = [0	5 নং প্রাপ্তে ব			2		
1.	অবশিষ্ট জমির ধরণ	জমির অবস্থান	পরিমাণ			न्त्रङ् ((কি, মি)			
		মৌজা	(ডেলিমেল)	0-1	1-2	2-3	3-4	4-5	5+	
	1 বসতবাড়ী	2	3	4	5	6	7	8	.9	
1	বিশ্বত্যাঞ্চা ভিটা									
3	নাগ/ফসলী									
4	रागवाड्									
5	ফলের বাগান/কাঠেরবাগান									
.6	পুকুর				-					
.7	জনাশয়/ভোবা									
B	অনাবাদি/পতিত জমি									
9	অন্যান্য (উল্লেখ করুন)									
Ĺ.		হাল	SEE 1 29	THE RE	কোতের	তলিকা		কোড	লিখুন	
5.	আপনার পুনর্বাসনের ব্যবস্থা বি নিজেই পুনর্বাসিত হলে কেংথা			2= প্ৰকণ 3= প্ৰতিং অন্যান্য (বশিদের সাণ উল্লয করন্দ)	পুৰ্নবাসিত হচ ধ দশবন্ধভাবে -		[3	
6.				1= আংশ 2= অন্য : 3= শহরে অন্যান্য (भारम)		*[
7.	পুনর্বাসনে আপনি সরকারের :	সহযোগিতা কামনা করে	ন কি?	1= ëst	-			Г		
	- 1 6			2= 可 (*	। यहन यश्च नर	9 এ যাশ)		L	-	
8.	উত্তর হঁয়া হলে কিন্ডাবে?			1. 2 2. 47 3.	भिन् श्	60/A	14/03			
9.	ক্ষতিপূরণ হিসেবে কি চানঃ			1= লগদ				6		
_	-		-	The second second	[12 報報			14		
0.	অতিপূরণ বাবদ প্রাপ্তনগদ অধ রয়েছে?	ই ব্যৱে আপনার কি কি	ধরনের পরিকল্পনা	2= ঘর ছ 3= ঘর হৈ 4= নতুন 5= চাকুন 6= কাবস 7= বাজান	ক্রন্তের ক্ষেত্রে নাম্বরের ক্ষেত্র ক্রেন্সার ক্ষেত্রে পেশা শিক্ষার রী পাওয়ার ব র ক্ষেত্রে ক্যাতকরণের গংছানের ক্ষেত্র	ৰে ব্যাপাৰে ঢ়াপাৰে ফেনে				

					= ঋণ পরিশোধ দ্যোন্য (উল্লেখ করুন)		
1.	প্রথম তিনটি পরিব	হুদা অগ্রাধিকার ভিভিচ	ত বগুনঃ	1 2 3			
12.	অত্র প্রকল্প এলাক মনে করেন?	য় কর্মসংস্থানের কি ধর	নর সূবিখা আছে ব		. राज्याये कार		
13.	নতুন পেশা বা দহ প্ৰশিক্ষণের প্ৰয়োগ	দতা বৃদ্ধির জন্য , আপন দন আছে কি?	র/ খানা সদস্যগণ্ড	ার কোন 1	= देश = ना		
4.	উল্লা, 'হা 'হলে।	প্রয়োজনীয় প্রশিক্ষণের ন	NA.	2 3 4	= হাঁসমূহণি পালন = গক মোটাতাজাকরণ = সেলাই = শাক-সজিচাষ = মথ্য চাষ		
	আপনার খান্য সদ্	ন্যদের কেউ ভিজিডি/ভি	জিএফ কার্ড, বয়ণ	safety net	= কারিগরী (উল্লেখ করুন) নোনা (উল্লেখ করুন) and agriculture s নি ভাতা অধবা কাবিখা প্রোমা		
	আপনার খান্য সদ 1= হাঁয়; 2= না [1	্যদের কেউ কিজিভি/ভি (না হলে, পরবর্তীরে 2	জিএফ কার্ড, বহুণ ত সেকশনে যান) 3	safety net a s জতা, মাতৃত্বকালী 4	ন্যান্য (উল্লেখ কক্ষন) and agriculture s ান জাত্য অথবা কাবিখা লোমা	ম ইত্যাদির :	সূবিধা পায় কি ন
	আপনার খান্য সদস্ 1= ইয়ঃ 2= না [ন্যদের কেউ ভিজিডি/ভি	জিএফ কার্ড , বহুণ ত সেকশনে যান)	safety net a চ জতা, মাতৃত্বকালী	ন্যান্য (উল্লেখ কক্ষন) and agriculture s Iন জাত্ৰা অধবা কাবিৰা হোৱা	ম ইত্যাদির : ক্ষেত্রে কারো	সূবিধা পায় কি ন
	আপনার খান্য সদ 1= হাঁয়; 2= না [1	াদের কেউ চিজিডি/ভি (না হলে, পরবর্তীরে 2 সরকারী সেবার	জিএফ কার্ড, বহুণ ত সেকশনে যান) 3	safety net : ১ জাতা , মাতৃত্বকালী 4 সময়কাল (কঃ মাস	ন্যান্য (উল্লেখ ককন) and agriculture s ন ভাত্য অথবা কবিৰা লোহা 5 সৰকাৰী সুবিধা পাওয়াৰ অপন্যৰ বান্তৰ বাইবেৰ	ম ইত্যাদির : ক্ষেত্রে কারো	সূবিধা পায় কি ন
	আপনার খান্য সদ 1= হাঁয়; 2= না [1	াদের কেউ চিজিডি/ভি (না হলে, পরবর্তীরে 2 সরকারী সেবার	জিএফ কার্ড, বহুণ ত সেকশনে যান) 3	safety net : ১ জাতা , মাতৃত্বকালী 4 সময়কাল (কঃ মাস	ন্যান্য (উল্লেখ ককন) and agriculture s ন ভাত্য অথবা কবিৰা লোহা 5 সৰকাৰী সুবিধা পাওয়াৰ অপন্যৰ বান্তৰ বাইবেৰ	ম ইত্যাদির : ক্ষেত্রে কারো	সূবিধা পায় কি ন
	আপনার খান্য সদ 1= হাঁয়; 2= না [1	াদের কেউ চিজিডি/ভি (না হলে, পরবর্তীরে 2 সরকারী সেবার	জিএফ কার্ড, বহুণ ত সেকশনে যান) 3	safety net : ১ জাতা , মাতৃত্বকালী 4 সময়কাল (কঃ মাস	ন্যান্য (উল্লেখ ককন) and agriculture s ন ভাত্য অথবা কবিৰা লোহা 5 সৰকাৰী সুবিধা পাওয়াৰ অপন্যৰ বান্তৰ বাইবেৰ	ম ইত্যাদির : ক্ষেত্রে কারো	সূবিধা পায় কি ন
	আপনার খান্য সদ 1= হাঁয়; 2= না [1	াদের কেউ চিজিডি/ভি (না হলে, পরবর্তীরে 2 সরকারী সেবার	জিএফ কার্ড, বহুণ ত সেকশনে যান) 3	safety net : ১ জাতা , মাতৃত্বকালী 4 সময়কাল (কঃ মাস	ন্যান্য (উল্লেখ ককন) and agriculture s ন ভাত্য অথবা কবিৰা লোহা 5 সৰকাৰী সুবিধা পাওয়াৰ অপন্যৰ বান্তৰ বাইবেৰ	ম ইত্যাদির : ক্ষেত্রে কারো	সূবিধা পায় কি ন
	আপনার খান্য সদ 1= হাঁয়; 2= না [1	াদের কেউ চিজিডি/ভি (না হলে, পরবর্তীরে 2 সরকারী সেবার	জিএফ কার্ড, বহুণ ত সেকশনে যান) 3	safety net : ১ জাতা , মাতৃত্বকালী 4 সময়কাল (কঃ মাস	ন্যান্য (উল্লেখ ককন) and agriculture s ন ভাত্য অথবা কবিৰা লোহা 5 সৰকাৰী সুবিধা পাওয়াৰ অপন্যৰ বান্তৰ বাইবেৰ	ম ইত্যাদির : ক্ষেত্রে কারো	সুবিধা পায় কি ন

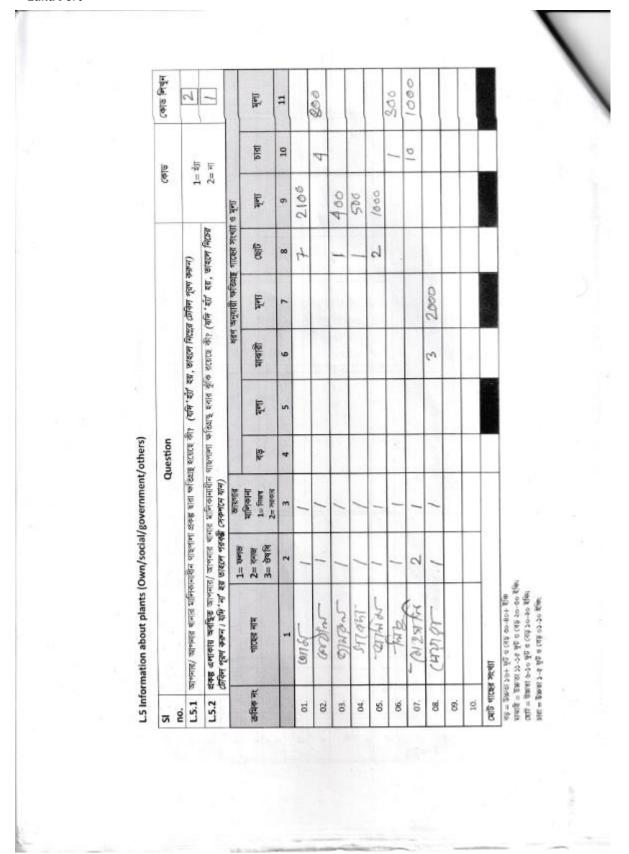
S.K. Perception on prevalent social cultural practices: SL কোড লিখুন No 1 2 3 দ্বামীর সাথে একমত না হলেও দ্বীর নিজস্ব মত প্রকাশ করার অধিকার থাকা 01. 1 যদি কোন দ্রী চুল করে, তার স্বামীর তাকে অপমান, অপদস্থ করার বা ভয়ঞীতি 02. 4 দেখানোর অধিকার আছে যদি কোন দ্বামী তার দ্বীর সাথে খারাপ আচরণ করেন তাতে বাইরের কারো 03. হরকেপ করা উচিত 4 খামীর তার দ্বীকে মারধর করার অধিকার আছে 04. শিক্ষা ক্ষেত্রে নারী ও পুরুষের সমান সুযোগ থাকা উচিত 05. 1 = সম্পূর্ণ একমত নারীদের ঘরের বাইরে গিয়ে উপার্জন করতে দেয়া উচিত 06. 2 = একমত 07. নারীর ইচ্ছা অনুযায়ী ঘরের বাইরে যেতে দেয়া উচিত 3 3 = নিরপেক্ষ নারী যে অর্থ উপার্যন করে তা তাদের খরচ করতে দেয়া উচিত 2 4 = বিমত একমাত্র ছেলেদেরই পৈত্রিক সম্পত্তি পাওয়ার অধিকার থাকা উচিত 09. 4 5= সম্পূৰ্ন বিমত ন্ত্রীর ইচ্ছা না থাকা স্বত্বেও স্বামীর সাথে দৈহিক মিলন করা তার কর্তব্য 10. 3 নারীদের নির্যাতন মুক্ত/শাদ্ধিতে থাকার অধিকার আছে 11 নির্যাতিত হলে একজন মহিলার সেবা পাওয়ার অধিকার আছে 12 2 নারীকে কারো নির্যাতন করার অধিকার নাই 13 2 জনানিয়ক্ত্রণ পদ্ধতি ব্যবহারের ক্ষেত্রে স্বামীর নিদ্ধান্তকেই প্রাধান্য দেয়া উচিত? 14 4 দ্রীর , স্বামীকে তালাক দেয়ার কোনো অধিকার নেই , ওধুমাত্র স্বামীরই তালাক 15 4 দেয়ার অধিকার আছে খ্যমী তালাক দিলে দ্বীর দেনমোহর পাওয়ার কোনো অধিকার নেই 16 4

কোড কোড লিখুন		1= चैत 2= गा	1= (Acre avela) 4146(8	2= জড় দিয়েহে পরিমাণ/ স্কথা 3= দিজ এক জড়া 4= শেয়াহ করে ব্যক্তর কর	6 7	528 /	300 /	42 1	45 /	25 1	1 84	/ /	
	জাপদার বা আপদার বাদার মালিকানাধীন কোনো যুগদা/ অবকঠানো প্রকন্ত হারা ফডিয়ন্থ হয়ে ছে কীঃ (যদি 'আঁ' হয়, তাহলৈ শিল্পের টৌবিদ	পুরুপ করুল) প্রকল্প এলাকায় অবাছ্যুত আগল্যর বা আগলার খানার মালিকানাধীন কোনো ফুপনা/ অবকাঠামো কবিগ্রাছ হবার যুকি হয়েছে কী? (মালি 'আঁ' হয় , ভাহলে নিচের টৌবিশ পুরুপ করুন। মাণি 'মা' হয় ভাবলে L.2 তে মান)	न्यान	1.00 A B		1 = 1			/)	/	3	
	ানা কবিগ্ৰন্থ হয়ে ছে কীছ (পদ/ অবকাঠানো কবিবাছ		CORCOR	9	In	h	5	m	. 7	5		
क्रा हा	য়াপদা/ অবকটোনো প্রকন্ত দ	নার মালিকানাধীন কোনো ছা ভাষ্ <i>লে L.2 তে মান</i>)	অবকাঠাযোর বিজ্ঞাণ	उपक्रे	8	14	5	h	7	2	S		
sstructure	খানার মালিকানাধীন কোনো	পুরুপ করুলা) প্রকল্প এলাকায় অবাছিত আপনার বা আপনার খানার মালিকানাধীন কো ভাহলে নিচের টৌবিশ পুরুপ করুন। যদি 'ম' হয় ভাহলে L.2 চে মান)		চল্প/ হাউনি	2		7	7	7	7	1		
L.1 Description of Infrastructure SI	-	100		অবকাঠামোর ব্যবহার	1	-	2	6	2	4	*	13	
S E	no.	177		व्यक्तिक म्	0	1	2	E	4	*	宋 宋 9		60





	কোড শিখুন	2	2	कि काएक नानश्रह क्या दश्र 1= काश्रम	2= 4791	0										23
	CORTE		1= देत 2= ना	व्यक्षित्र दादम इस्य (मेन्दा)												
	8			মাসিক জাড়া	u	,		207-11		2100						
Damaged		ায়া, অন্য কোনো ব্যক্তি বা প্রতিষ্ঠানকে মহলে নিজের টোবিল পরবা জন্মন	জিয়ো যা, জন্য কোনো যুক্তি বা অভিষ্ঠানত ভাষতেশ নিচের টেবিল পুরখ কল্পন। যুক্তি।	অনুটেয়ার ঠিকানা	9		3 -									
	ST.	অপনার/ আশনার মানক মানিকানাধীন কোনো নাড়/মর/মুবসা/কম/মানসা, ব্যক্তারিক অবকাঠানো যা, কন্য কোনে বাজি বা প্রতিচানকে চাড়াই সেই ইরেছে এনকম কোনো অবকাঠানো প্রকল্প ফানিসাই হয়েছে কী? স্থিদি স্থান হয় জাহালে নিজ্ঞে নিজিত্র করন জন্ম	প্ৰকল্প এলাকায় অবহিত আপনার/ আপনার খানার মালিকানাধীন কোনো ব্যবসা, ব্যবসায়িক অবকাঠনো যা, অন্য কোনো ব্যক্তি বা প্রতিষ্ঠানকে ভাড়াহ দেয়া হয়েছে এনকম কেনো অবকাঠানো কবিগ্রাহ হবার পুলি হয়েছে কী? (খনি 'খ্রী' হয়, ভাষ্টাশ নিচের টেকিল পুরণ কলন। যদি 'ল' হয় ভাহলে L.5 এ যান)	ভাড়াটিয়ার পিতার নাম	m											
		পশার বাশার মালিকানাধীন কোনো বাড়ি/ ইয়েছে এপকম কোনো অবকাঠামে প্রকন্ত স্থ	য়ে অবস্থিত আপদার/ আপদার খাদার যায়। ১৮:৪৮৬ এনকম কেনে। অবকাঠানো ককি: ১১ এ যাস)	ভাঙাটিছার নাম	1			To Const	Supplied to the supplied to th							
		L4.1 আপনার/ আ ভাড়ায় দেয়া	L.4.2 প্রকল্প এলাকায় অবস্থিত ভায়াহ দেয়া হরেছে এর ইয়া ভারলে L.5 এ যাল)	L10874 after a	1		1									
	SI G	7	2	क्षाम् इ.	0	1	7	m	+	N.	9	7	00	6	10	



বর্তমান বাজারমূল্য (প্রতি মূল্)	9					25
মোট উৎপাদন (বিষা প্রতি মুখ)	7					35 163 ft
জমির মুশিক্দনা অনুমর বিষয়ে বিষয়ে প্রমাণ (শতকে) মোট উৎপাদন (বিষয়ে প্রতি মণ্ড) ক্		+				000 614 000 614 000 614 000 604 000 60
ফান্ডেলর নাম	1					
জনিত মুদিকানা 1=নিজগ 2=অনেত জমি, নিচুক ব্যবহার	2					
क्षेत्र ह	1 10	02.	.03.	04.	.50	

5.M.	Asset/Asset's price:			
SL.	বর		কোডের তালিকা	কোভ
1.	আপনি বা আপনারা কেহ গত ১ করেছেন কি?	বংসা রর মধ্যে কোন জমি ক্রনা	1= Yes 2= No	
2.	জমির ক্রম্ন্য (স্ট্যাম্প বা অন্যান দাম লিখুন	্য খরচ বাদ দিখে)		
3.	আপনি বা আপনারা কেহ গত ১ করেছেন কি?	বৎসরের মধ্যে কোন জমি বিক্রয়	1= Yes 2= No	
4.	জমির বিক্রমা মূল্য (স্ট্যাম্প বা	অন্যান্য খরচ বাদ দিয়ে)		
5.		ত ধরণের জমির বর্তমান বাজার দর ক	57	
	Land description in terms of type	Current price (per decimal)	Re	marks
5.1	বসত ভিটা	400000		
5.2	এক ফসলী	36000		
5.3	দো-ফসলী	40 000		
5.4	वह क्यमी	40 000		
5.5	ফল বাগান	200000		
5.6	পুকুর (চাষাবাদযোগ্য)	100000		
5.7	পুকুর (অব্যবহারযোগ্য)	700000		
5.8	পতিত জমি	100000		
5.9	ব্যবসায়িক উদ্দোশ্যে ব্যবহার উপযোগী জমি	400000		
5.10	अमामाः (উল্লেখ করন্দ)			

S.N Crop price survey form:

ক্রমিন নং	Price survey form: ফসপের নাম	বিঘা প্রতি মোট উৎপাদন	উৎপাদিত ফসলের মূল্য	বিষা প্রতি উৎপাদিত
1	বোনা আউস (উফশী)	(মণ)	(মশ প্রতি)	ফসলের মোট মূল্য
2	বোনা আউস (দেশী)			
3	রোপা আউস (উফশী)			
4	রোপা আউস (দেশী)			
5	বোনা আমন (উফশী)			
6	বোনা আমন (দেশী)			
7	রোপা আমন (উফশী)			
8	রোপা আমন (দেশী)			
9	বোরো (উফশী)			
10	বোরো (দেশী)	16	1	-
11	পাট	10	1200	16000
12	গ্ৰ	-	1200	8400
13	ভূটা			
14	সরিষ্য 🕌	5	0.554	
15	তিল	-	2 506	12500
16	মসূর			
17	খেসারী			
18	ছোপা			
19	মূপ			
20	মরিচ			
21	পিয়াজ			
22	রসূন			
23	গোল আলু			
24	জাৰ্থ			
25	পান			
26	বেশ্বন			
7	ধনিয়া পাতা			
8	ধইধ্যা			
9	হলুদ	100000000000000000000000000000000000000		
0	কশা			
1	পেঁপে			
	কালোজিরা			
	মটরগুঁটি			
	মিটি কুমড়া			
5	আঁপা			
	শসা			
7	वन्।नः			

S.O Development Participation क्रम কোড वश আপনি কী মনে করেন যে, গুকছের উন্নয়নের বিভিন্ন পর্যায়ে বা পরিক্রমায় স্থানীয় জনগণ/ কমিউনিটির বসবাসকারীদের সম্পৃক্ত করা 2 = FI উচিত? হ্যা হলে, কোন পর্যায়েঃ 1= পরিকল্পনা পর্যায়ে 2= ডিজাইন পর্যাত্তে 3= প্রকল্প বাছবারনের সময় অন্যান্য (উল্লেখ वसम्म) বিবিআইএন এমপিএ প্রোগ্রামের কোনো প্রকার কাজে আপনি 1 = 10 অংশগ্রহণ করতে ইচ্ছুক? (না হলে, পরের সেকশনে যান) 2 = 11 আপনি কী ধরনের কাজে অংশগ্রহণ করতে ইচ্ছুক?

S.P General Opinion

ক্ৰম	থশ্ন	কোন্ত	কোত শিখুন
1.	আপনার খানা কত বছর ধরে এই এলাকা/ কমিউনিটিতে কসবাস করছেন? (উত্তরদাতা যত বছর ধরে কমিউনিটিতে বসবাস করছেন সেই সময় বছরে লিখুন)	100	
2.	র্যকল্প এলাকায় কি কোনো কবরস্থান/ শাশান/ সংকার করার জায়াগা পড়েছে? (না হলে ৫নং ব্যস্ত্র হল)	1 = ভা 2 = লা	2
3.	যদি থাকে , কতগুলো?		
4.	কবরছন/ শাশ্বান বা সংকার করার জাহগাগুলোর অবছান উল্লেখ ককন:		
5.	প্রকল্প এলাকায় কোনো ঐতিহাসিক/ দত্রশনীয় / সাংস্কৃতিকভাবে ওরুত্বপূর্ণ স্থান আহে? নে বলে ৭ বং প্রপ্লে খন)	1 = \$\vec{1}{2} = #1	2
	যদি থাকে, তাহলে সেই স্থানগুলোর নাম , অবস্থান এবং প্রকৃতি সম্পর্কে বলুন।		
7.	প্রকল্পের সাথে সংশ্রিষ্ট কোনো পার্টি/ দল বা গ্রুণের মধ্যকার নিয়ন্ত্রণ সংত্যন্ত কোনো অন্তর্কাব্দল হবে বলে মনে করেন কি? (ন্য বলে ১০ নং প্রশ্নে ঘন)	1 = द्वी 2 = श	

		6= নারী শ্রমিকদের সংখ্য		
9.	কি কারণে কোন্দল ঘটে থাকে? (একাধিক উত্তর ক্ষমতে গাত্তে)	জন্যানা (উল্লেখ করুন) 1= কর্মপরিবেশ নিয়ে 2= রাম বন্টান নিয়ে 3= মধারী বন্টান নিয়ে 4= নিমাণ উপকরণ সরবরাহ নিয়ে জন্যানা (উল্লেখ করুন)	23	
10.	হক্ষের কারণে কারা সবচেয়ে বেশি ফতিমন্থ হতে গারে বলে আপনি মনে করেন?	1= শিত 2= বজে-বৃদ্ধ 3= শারী 4= প্রতিবন্ধি 5= সময় কমিউনিটি 6= পরিবহন ব্যবসায়ী 7= রাজ্যর নিকটে অবস্থিত জমির মালিক ৪= জমির মালিক অন্যান্য (উপ্রেখ করন)	8	
11.	প্রকল্পের কারদে কারা সবচেয়ে বেশি উপকৃত হতে পারে বঙ্গে আপনি মনে করেনঃ	1= শিশু 2= ব্যোন্দ্র 3= নারী 4= প্রতিবন্ধি 5= সমগ্র কমিউনিটি 6= পরিবহন বাকস্থী	6	
12.	প্রকল্প এলাকার জমি ব্যবহারের উপর কোনো ধরনের বাধ্যবাধকারা আছে? (না হলে ১৪ দং কল্লে ফন)	बनामा (प्रेट्सच करून) 1 = शी 2 = मा	2	-
14.	আপনি কি মনে করেন যে, প্রকল্পে নির্মাণ কাজের স্বার্থে যে কাঁচামাল এবং	1 = 20		
	আপনি কি মনে করেন যে, প্রকল্পে নির্মাণ কাজের স্বার্থে যে কাঁচামাল এবং অন্যান্য উপকলণ ব্যবহার করা হবে সেগুলো সর্বোচ্চ উপযোগীতা মাধায় রেখে ব্যবহার করা হবে?	1 = হ্যা 2 = ন্য 3= জাদিনা	3	1
14.	অন্যান্য উপকরণ ব্যবহার করা হবে সেগুলো সর্বোচ্চ উপযোগীতা মাধায় রেখে ব্যবহার করা হবে? এজলো ব্যবহারের ফেত্রে প্রকল্পের নির্দিষ্ট বজা ব্যবহাপনা থাকবে/ থাকা উচিৎ? লে হল, ১৭ ক্ রপ্তে ফন)	2 = मा 3= आर्मिमा 1 = शाँ	3	
	অন্যান্য উপকরণ ব্যবহার করা হবে সেগুলো সর্বোচ্চ উপযোগীতা মাধায় রেখে ব্যবহার করা হবে? এজনো ব্যবহারের ফেন্সে প্রকল্পের নির্দিষ্ট বর্জা ব্যবহাপনা থাকরে/ থাকা উচিৎদ ন্যে হবে, ১৭ নং ব্যবহার হন)	2 = म 3= क्रांमिमा 1 = क्रां 2 = म महाप्तर्म कि?		ขาวกุณ

			1
18.	বসবাসকারী জুদ্র নৃ-গোষ্ঠীর নাম কিছ		1
19.	আপনি কি মনে করেন, প্রকল্প দ্বারা কোনো ক্ষুদ্র নৃ-গোষ্ঠীর ক্ষতি হবার সভাবনা আছে?	1 = খা 2 = ম্য	
20.	প্রকল্পের স্বার্থে অনা এলাকা হতে প্রমিকদের আগমনের কারণে আপনার কমিউনিটি/ এলাকাতে কোনো প্রভাব পড়বেং (মনি না বহু তাতলে প্রস্থা মং 2.2 এ হান)	1 = 81Î 2 = 40	1
21.	বিঃ ধরনের প্রভাবঃ <i>(একাধিক উত্তর আগতে পারে)</i>	কমিউনিটিতে জনসংখ্যা বৃদ্ধি	G 2
22.	যদি না হয়, কি কারণে বলে মনে করেন? (এজাইক টক্তর অসতে গরে)	1= প্রকল্প কর্তৃপদের সূত্র্য প্রমিক ব্যবহাপনা আছে 2= আমানের কমিউনিটি বাসের বস্থাজাবাপর/ আছবিক 3= অভিযোগ নিরামন কমিটি (জিলারএম)' 4= ছানীয় নেতানের সূত্র্য পর্যক্ষেত্র তিব্যবহার কর্ম এলাকা কমিউনিটি ভোকে দূরে অন্যান্য (উল্লেখ কর্মন)	
23.	কমিউনিটি থেকে কেউ কি প্রকল্পের কাজে শ্রমিক ছিসেবে যুক্ত হতে চাইবে বলে মনে করেন? (র্থদি না বল্ল ভাষ্যদে শ্রম্ম না 25 এ খন)	1 = জী 2 = না	[1]
24.	যদি হ্যা হয়, কেনঃ	মারমূলক কাজের সুনোগ মারমূলক কাজের সুনোগ মারমূলক মারমূলক	4
25.	यनि ना दस्त, दरुनः	তর্তুপুঞ্চ নিজ্জ প্রমিক নিয়োগ নেয়	
26.	আপনি কি মনে করেন, প্রকল্প এলাকার আওতাধীন কোনো বাজার ক্ষতিগ্রন্থ হবেং (না মদে, ২৮নং প্রপ্লেখন)	1 = व्याँ 2 = मा	
27.	যদি হয় হয়, কোন বাজার ক্ষতিগ্রেষ্ট্ হনে বংশ আপনি মনে করেন? (বাজারের নাম শিখুন)	্ৰ- মাজাৰ-	

28. আপনি কি হলে করেল, অকরের কারণে কোনো ছুলা কলের / মারালা 29. বালি হা হলে করেল, তাল ছুলা কলের কারণে কোনো ছুলা কলের / মারালা 29. বালি হা হলে করেল ছুলা কলের কারণে কোনো ছুলা কলের আপনি হলে করেল? (হুলা আললা নামালিন মিন্দির শিবিলা ভিলামনান্য করিছে বরে বলে আপনি মনে করেল? (হুলা আললা বর্মান করেল? নামাল, ৩২ বর প্রপ্রপ্রপ্রপ্রপ্রপর্মান করেল? আললি হলে করেল? নোমাল, ৩২ বর প্রপ্রপর্মান করেল? আললি হলে করেল? নোমাল, ৩২ বর প্রপ্রপর্মান করেল? (হুলা আললা হলের করেল? করেলে করেলে করেলে করেল। আললা হলের করেলে করেলে করেলে করেলে করেলে। আললা হলের করেলে করেলে করেলে করেলে করেলে করেলে। আললাকর করেলে করেলে করেলে করেলে করেলে করেলে। আললাকর করেলে করেলে করেলে করেলে। আললাকর করেলে করেলে করেলে করেলে করেলে। আললাকর করেলে করেলে করেলে করেলে। আললাকর করেলে করেলে করেলে করেলে। আললাকর করেলে করেলে করেলে। আললাকর করেলে করেলে করেলেল করেলে। আললাকর করেলেল লেলেলেলেলেলেলেলেলেলেলেলেলেলেলেলেল				
29. তাঁহ মা হা ক্রমণ (লেল ক্রমণ ক্রমণ ক্রমণ ক্রমণ ক্রমণ ক্রমণ ক্রমণ করনে। 30. তাকর এলাকরে ক্রমণ নাম্পরিদ/মন্দির সির্বাচিক ভিপাননামর ক্রমিয়েই হবে বলে আপনি মনে করেন। আপনি মনে করেন। (লাহল, ৩২ ফ ব্রের বল) 31. তাঁকর হা হয়, তাহলে তানের ক্রমন্তর্গ উল্লেখ করন। 32. তাকর এলাকের ক্রমেণ তানের ক্রমন্তর্গ উল্লেখ করন। 33. তাকর এলাকের ক্রমন্তর ক্রমনা পুনুর/ ক্রমানার ক্রাহের বাং 2 = মা 33. মানি খাকে, তাহলে কোনো পুনুর/ ক্রমানার ক্রাহের বাং 2 = মা 34. আপনানের এলাকার ক্রমেণ ক্রমেন ক্রমনার ক্রমেণ করন। 35. এই এলাকার এমন কোনো প্রাণীনায়।পার্লিক ক্রমেণ হা, ১০ বছর পুরের দেখা 36. বাং ক্রমানে পুরর্বই কম দেখা মার মার আহ নাই কনলাকর ক্রমণ 37. এই এলাকার এমন কোনো প্রাণীনায়।পার্লিক ক্রমেণ 38. এই এলাকার এমন কোনো প্রাণীনায়।পার্লিক ক্রমেণ 39. এই এলাকার এমন কোনো প্রাণীনায়।পার্লিক ক্রমেণ 39. এই এলাকার এমন কোনো প্রাণীনায়।পার্লিক ক্রমণ 39. এই এলাকার এমন কোনো প্রাণীনায়।পার্লিক ক্রমণ 30. এই বলাকার এমন কোনো প্রাণীনায়।পার্লিক ক্রমণ 31. হার্লিক ব্রমিন ক্রমনার ক্রমণ 32. বলাকার ক্রমনার ক্রমনার ক্রমনার ক্রমনার হার বার্লিক ক্রমণ 33. বলাকর ক্রমনার ক্রমনার ক্রমনার ক্রমনার ক্রমণ 34. আপরার ক্রমনার ক্রমনার ক্রমনার ক্রমণ 35. এই বলাকার এমন কোনার ক্রমনার নার বার্লিক ক্রমণ 36. বাংমার ক্রমনার ক্রমনার ক্রমনার ক্রমনার ক্রমনার বার্লিক ক্রমনার ক্রম	20	Toronto Co		
হা হ	28.	অপান ক মনে করেন, প্রকরের কারণে কোনো ফুল/ কলেজ / মাদ্রাসা ক্ষতিয়েই হবেং বে প্রজ্ঞা কংলাজ স্থান	1 = व्यो	
ত্রতে বিশ্ব সময়। ত্রতি বিশ্ব বিশ	29.	যদি হ্যা হয়, ভাহাল তোন খল/ কলেজ / মান্তম্য ভাষিত্ৰ সভ্য কল	2 = भा भारत स्थानका	
उच्च व्या प्रच, তাহলে তানের অবস্থান উল্লেখ কর্মন: তি মার্লা বিশ্ব ব		দ্বিশুনামত	e your	
उच्च व्या प्रच, তাহলে তানের অবস্থান উল্লেখ কর্মন: ত্রি মারা হয়, তাহলে তানের অবস্থান উল্লেখ কর্মন: ত্রি মারা হয়, তাহলে তানের অবস্থান উল্লেখ কর্মন: ত্রি মারা হয় কর্মন কর্মন অবস্থান উল্লেখ কর্মন: ত্রি মারা থাকে, তাহলে কোনে অলেন অবস্থান উল্লেখ কর্মন: ত্রি মারা থাকে, তাহলে কোন অলেন অবস্থান উল্লেখ কর্মন: ত্রি মারা থাকে কোনে অলিনিমারা পার্মি আহে যা, ১০ বছর পুরেও দেনা ত্রি ক্রেমনের পুরই কম্ম দেশা যার যা প্রায় নেই কালেই কলেও ত্রি ক্রেমনের পুরই কম্ম দেশা যার যা প্রায় নেই কালেই কলেও ত্রি মারা প্রায় কর্মন প্রায় কর্মন: ত্রি মারা প্রায় কর্মন কর্মন কর্মন কর্মন প্রায় কর্মন: ত্রি মারা প্রায় কর্মন কর্মন কর্মন কর্মন প্রায় প্রায় নাই ক্রেমনের কর্মন ক্রমন ক্রমন কর্মন কর্মন ক্রমন কর্মন ক্রমন ক্র	30.	ত্রকর এলাকাত কোনো মসজিদ/মন্দির/গীরজা/উপাসনাগয় ক্ষতিগ্রন্থ হবে বলে	1 = को	
32. প্রকর্ম এলাক্ষর অবন্ধিত কোনো পুকর/ জলাশয় আছে জী? 1 = ঘা 2 = ন 33. মনি থাকে, তাহলে কোন অনের অবহান উল্লেখ করুম: 1 = গভীর 2 = আন্তর্নার 34. আপনালের এলাকার মুদ্দিত টিউবওমেলগুলো র গভীরতা কেমন? 2 = আন্তর্নার 35. এই এলাকার এমন কোনে পুরবি কম দেখা যার বা প্রায় নেই কলাকই চন্দে? 1 = ঘা 2 = আন্তর্নার 1 = ঘা 2 = আন্তর্নার 1 = ঘা 2 = আনকর 3 = আনকর 3 = আনকর 3 = আনকর 4 = ঘা 2 = আনকর 2 = আনকর 2 = আনকর 3 = আনকর 3 = আনকর 3 = আনকর 4 = ঘ 1 =	31.	র্জন হয় তাংলে তাদের অব্যান উল্লেখন)	100000000000000000000000000000000000000	
ত্রকন্ধ ক্রনার্কন্ত অবস্থিত কোনো পুকুর/ জলাশার আছে জীপ্ 2 ন 1 = মা 2 ন 1 - মা 2 ন 1 - মা 33. মানি থাকে, তাহলে কোন অনের অবহান উল্লেখ করুল: ১০০ করি কানিক্র ক্রান্তের ক্রান্তর করুলে 2 - মা 1 - মা 2 - মা 34. আপনাবোর এমন কোনো প্রাপ্তি করে কেরা প্রাপ্তর ক্রান্তর ক্রান্	32.		महोगदारे मन्त्रा	
जान चारक, ভাহলে কোন তাদের অবহান উল্লেখ করনা:			The second secon	П
34. আপনাদের এপাকায় ছুপিত টিউওওলেগুলোর গর্তীরতা কোমনং 2 = অপজীর 35. এই এদাকার এমন কোনো প্রাণী/মাছ/পার্বি আছে যা, ১০ বছর পুরেও দেখা যেত কিন্তু বন্ধমনে পুবই কম দেখা যার বা প্রায় নেই কালেই চলে? 2 = মা 1 66. 'হটা' বলে, তাদের নাম উল্লেখ করন্দঃ (AN) কি, নামনির বিশ্ব করার সময়ঃ ইন্দ্রী বিশ্ব করার সময়ঃ ইন্দ্রী বিশ্ব বিশ্ব করার সময়ঃ ইন্দ্রী বিশ্ব বিশ্ব করার সময়ঃ	33.	যদি থাকে , তাহলে কোন তাদের অবহান উল্লেখ কল্পনঃ		
	6.	(and an easily early	100 C	
	50.	(alpha, AT-42		367
	36.	শের শেষ করার সময়ঃ হন্টা 🏻 🏚 বিনিয় 🕻	30	3 de la

Annex D: Environnemental Quality Test Result

a) Benapole Land Port



Development Solutions Consultant Limited

Multidisciplinary Development Consultants

DSCL Environmental Laboratory

Name of the Project	ESIA Study for the Development of Benapole Land port Under ACCESS MPA Program
Description of Sample	AAQ_01 (23.039333°N, 88.890369°E)
Sampling Location	Starting Point of 3.36 Acre (East Side)
Sample Collector	Collected by DSCL Personnel
Sampling Date	30 January 2022

Test Result of Ambient Air Quality Analysis

		AAQ_01				
Parameter	Unit	23.039333"N 88.890369"E Starting Point of 3.36 Acre (East Side)	Bangladesh Standard**	Project Standards (DWSNIP)***	Duration (hours)	Method of Analysis
ď						
PM _{2.5}	hđ _u u ₂	69.73	65	25	24	AEROQUAL Series 500 Particulate
PM ₁₀	µg/m³	147.69	150	50	24	matter monitors Gravimetric
SO ₂	pg/m³	85.77	365	20	24	AEROQUAL Series
NO _x	µg/m³	67.11	100	200	Annual	AEROQUAL Series 500 NO _x monitor
CO.	ppm	2	10	8	8	CO meter
Ox	µg/m³	63.26	157	100	8	AEROQUAL Series 500 O ₃ monitor
voc	ppm	57.36	NYS	NYS	8	AEROQUAL Series 500 VOC monitor
Weather Condition		Sunny	72			

DSCI. Environmental Laboratory, January 2022

**The Bangladesh National Ambient Air Quality Standards have been taken from the Environmental Conservation Rules, 1997 which was amended on 19* July 2005 vide S.R.O. No. 220-Law/2005

*CO concentrations and standards are 8-jourly only.

Location	Sample Site Description
Starting Point of 3.36 Acre (East Side) (AAQ_01)	 ≻ Vehicle movement Moderate ≻ People movement high ≻ Visible dust particle high

Test Performed By:
Pinon Nath
Jr. Environmental Specialist







House# 734 (1-A), Road# 10, Avenue# 04, DOHS Mirpur Dhaka-1216, Bangladesh. Tel: +8809617035444; +8801822758548; Email: dscl@dsclbd.com Web: www.dsclbd.com



Multidisciplinary Development Consultants

DSCL Environmental Laboratory

Name of the Project	Project ESIA Study for the Development of Benapole Land port Under ACCESS MI Program	
Description of Sample	AAQ_02 (23.035920°N, 88.885228°E)	
Sampling Location	Boro Anchra Aaam Bagan	
Sample Collector	Collected by DSCL Personnel	
Sampling Date	31 January 2022	

Test Result of Ambient Air Quality Analysis

Parameter	刊制	AAQ_02				
	Unit	23.035920"N 88.885228"E Boro Anchra Aaam Bagan	Bangladesh Standard**	Project Standards (DWSNIP)***	Duration (hours)	Method of Analysis
PM _{2.5}	µg/m³	32.84	65	25	24	AEROQUAL Series 500 Particulate
PM _{ra}	µg/m²	68,96	150	50	24	matter monitors Gravimetric
50 ₂	µg/m³	57.37	365	20	24	AEROQUAL Series
NO _x	pg/m³	51.84	100	200	Annual	AEROQUAL Series 500 NO _x monitor
CO	ppm	<1	10	8	8	CO meter
08	µg/m³	45.38	157	100	8	AEROQUAL Series 500 O _s monitor
voc	ppm	47.53	NYS	NYS	8	AEROQUAL Series 500 VOC monitor
Weather Condition		Sunny			4.5	+

DSCL Environmental Laboratory, January 2022

Location	Sample Site Description
Boro Anchra Aaam Bagan (AAQ_02)	 In the Mango and jackfruit orchards People movement low Visible dust particle low

Test Performed By: **Pinon Nath** Jr. Environmental Specialist



Checked By: Saiful Islam Imran Deputy Manager



^{**}The Bangladesh National Ambient Air Quality Standards have been taken from the Environmental Conservation Rules, 1997 which was amended on 19th July 2005 vide S.R.O. No. 220-Lew/2005
*CO concentrations and standards are 8-journy only.



Multidisciplinary Development Consultants

DSCL Environmental Laboratory

Name of the Project	ESIA Study for the Development of Benapole Land port Under ACCESS MPA Program	
Description of Sample	AAQ_03 (23.031384°N, 88.883885°E)	
Sampling Location	In front of Brac School, Gatipara	
Sample Collector	Collected by DSCL Personnel	
Sampling Date	1 February 2022	

Test Result of Ambient Air Quality Analysis

		AAQ_03	4 2 3			
Parameter	Unit	23.031384°N 88.883885°F	Bangladesh Standard**	Project Standards (DWSNIP)***	Duration (hours)	Method of Analysis
E.		In front of Brac School, Gatipara				
PM ₂₅	pg/m³	37.33	65	25	24	AEROQUAL Series 500 Particulate
PM ₁₀	µg/m ³	81.73	150	50	24	matter monitors Gravimetric
SO ₂	µg/m³	45.38	365	20	24	AEROQUAL Series
NO _x	pg/m³	36.85	100	200	Annual	AEROQUAL Series 500 NO _x monitor
co.	ppm	<1	10	8	8	CO meter
0,	µg/m³	29.68	157	100	8	AEROQUAL Series 500 O ₃ monitor
voc	ppm	31.92	NYS	NYS	8	AEROQUAL Series 500 VOC monitor
Weather Condition		Sunny		-		

DSCL Environmental Laboratory, January 2022

*CO concentrations and standards are 8-jourly only.

Location	Sample Site Description
In front of Brac School, Gatipara (AAQ_03)	 People movement moderate Traffic low Vegetation moderate Visible dust particle low

Test Performed By:
Pinon Nath
Jr. Environmental Specialist



Checked By: Saiful Islam Imran Deputy Manager



^{**}The Bangladesh National Ambient Air Quality Standards have been taken from the Environmental Conservation Rules, 1997 which was amended on 19* July 2005 vide S.R.O. No. 220-Law/2005



Multidisciplinary Development Consultants

DSCL Environmental Laboratory

Name of the Project	ESIA Study for the Development of Benapole Land port Under ACCESS MPA Program	
Description of Sample	AAQ_04 (23.031226°N, 88.881695°E)	
Sampling Location	Gatipara (West Side)	
Sample Collector	Collected by DSCL Personnel	
Sampling Date	2 February 2022	

Test Result of Ambient Air Quality Analysis

		AAQ_04				
Parameter	Unit	23.031226 'N 88.881695 'E	Bangladesh Standard**	Project Standards (DWSNIP)***	Duration (hours)	Method of Analysis
•		Gatipara (West Side)				
PM ₂₅	hB _l ш _y	35.51	65	25	24	AEROQUAL Series 500 Particulate
PM ₁₀	µg/m³	77.30	150	50	24	matter monitors Gravimetric
SO ₂	µg/m³	37.15	365	20	24	AEROQUAL Series
NO _x	µg/m³	34.71	100	200	Annual	AEROQUAL Series 500 NO _x monitor
co.	ppm	<1	10	8	8	CO meter
0,	µg/m³	28.71	157	100	8	AEROQUAL Series 500 O ₃ monitor
voc	ppm.	27.98	NYS	NYS	8	AEROQUAL Series 500 VOC monitor
Weather Condition		Sunny			1870	

DSCL Environmental Laboratory, January 2022

*CO concentrations and standards are 8-jourly only.

Location	Sample Site Description
Gatipara (West Side) (AAQ_04)	 People movement moderate Visible dust particle low Vegetation High

Test Performed By:
Pinon Nath
Jr. Environmental Specialist







^{**}The Bangladesh National Ambient Air Quality Standards have been taken from the Environmental Conservation Rules, 1997 which was amended on 19th July 2005 vide S.R.O. No. 220-Law/2005



Multidisciplinary Development Consultants

DSCL Environmental Laboratory

Name of the Project	ESIA Study for the Development of Benapole Land port Under ACCESS MPA Program	
Description of Sample	AAQ_05 (23.040277°N, 88.912336°E)	
Sampling Location	Purbo Bhavarber (100 Acre East Side)	
Sample Collector	Collected by DSCL Personnel	
Sampling Date	3 February 2022	

Test Result of Ambient Air Quality Analysis

Parameter		AAQ_05				
	Unit		Bangladesh Standard**	Project Standards (DWSNIP)***	Duration (hours)	Method of Analysis
PM ₂₅	pg/m³	53.76	65	25	24	AEROQUAL Series 500 Particulate
PM ₁₀	µg/m³	110.57	150	50	24	matter monitors Gravimetric
so,	μg/m³	51.57	365	20	24	AEROQUAL Series
NO,	µg/m²	49.35	100	200	Annual	AEROQUAL Series 500 NO _x monitor
CO.	ppm	1	10	8	8	CO meter
O ₃	µg/m³	43.61	157	100	8	AEROQUAL Series 500 O ₅ monitor
voc	ppm ·	43.42	NYS	NYS	8	AEROQUAL Series 500 VOC monitor
Weather Condition		Cloudy		-		-

D9CL Environmental Laboratory, January 2022


**The Bangladesh National Ambient Air Quality Standards have been taken from the Environmental Conservation Rules, 1997 which was amended on 19th July 2005 vide S.R.O. No. 220-Law/2005

*CO concentrations and standards are 8-jourly only

Location	Sample Site Description
Purbo Bhavarber (100 Acre East Side) (AAQ_05)	 Traffic high People movement moderate Visible dust particle moderate











Multidisciplinary Development Consultants

DSCL Environmental Laboratory

Name of the Project	ESIA Study for the Development of Benapole Land port Under ACCESS MPA Program
Description of Sample	AAQ_06 (23.034249°N, 88.882853°E)
Sampling Location	Near Taltola BGB Checkpost, Gatipara
Sample Collector	Collected by DSCL Personnel
Sampling Date	6 February 2022


Test Result of Ambient Air Quality Analysis

		AAQ_06		Number 1		
Parameter	Unit	23.034249°N Unit 88.882853°E	Bangladesh Standard**	Project Standards (DWSNIP)***	Duration (hours)	Method of Analysis
ď.	Near Taltola BGB Checkpost, Gatipara					
PM ₂ ,	µg/m³	59.76	65	25	24	AEROQUAL Series 500 Particulate
PM ₁₀	µg/m³	93.76	150	50	24	matter monitors Gravimetric
SO ₂	µg/m³	67.61	365	20	24	AEROQUAL Series 500 SO _x monitor
NO _x	µg/m³	68.74	100	200	Annual	AEROQUAL Series 500 NO _x monitor
CO	ppm	2	10	8	8	CO meter
03	µg/m³	49.66	157	100	8	AEROQUAL Series 500 O ₅ monitor
voc	ppm	49.72	NYS	NYS	8	AEROQUAL Series 500 VOC monitor
Weather Condition		Sunny	17		853	7

DSCL Environmental Laboratory, January 2022

*CO concentrations and standards are 8-jourly only.

Location	Sample Site Description
Near Taltola BGB Checkpost, Gatipara (AAQ_06)	 People movement moderate This place is used for truck stand Traffic high Visible dust particle moderate









^{**}The Bangladesh National Ambient Air Quality Standards have been taken from the Environmental Conservation Rules, 1997 which was amended on 19th July 2005 vide S.R.O. No. 220-Law/2005



Multidisciplinary Development Consultants

DSCL Environmental Laboratory

Name of the Project	ESIA Study for the Development of Benapole Land port Under ACCESS MPA Program
Description of Sample	Noise Level Measurement
Sampling Location	Benapole
Sample Collector	Collected by DSCL Personnel
Sampling Date	30 January 2022 to 6 February 2022

Noise Level Measurement Analysis

		Teller de		Day T	ime	Noise Nigh		Time	Noise
Sample ID	Sample Location	GPS Location	Land Use Category	Start	End	Level (dBA) (LAeq)	Start	End	Level (dBA) (LAeq)
NM_01	Starting Point of 3.36 Acre (East Side)	23.039333°N 88.890369°E	Mixed	11:30 pm	12:30 pm	69.58	09:00 pm	10:00 pm	61.50
NM_02	Near Railgate BGB CheckPost	26.037918*N 88.885063*E	Mixed	02:30 pm	03:30 pm	67.89	10:45 pm	11:45 pm	56.80
NM_03	Boro Anchra Aaam Bagan	26.035920°N 88.885228°E	Residential	4.00 pm	5.00 pm	46.23	10:00 pm	11:00 pm	41.22
NM_04	In front of Brac School, Gatipara, Benapole	23.031384°N 88.883885°E	Residential	10:20 am	11:20 am	50.62	09:30 pm	10:30 pm	40.31
NM_05	Gatipara (West Side)	23.031226°N 88.881695°E	Residential	10:15 am	11:15 am	53.83	09:20 pm	10:20 pm	37.82
NM_06	Purbo Bhavarber (100 Acre East Side)	23.040277*N 88.912336°E	Residential	10:45 am	11:45 am	62.96	09:15 pm	10:15 pm	49.82
NM_07	Pacchim Bhavarber (100 Acre West Side)	23.040277*N 88.912336°E	Residential	4.15 pm	5.15 pm	57.86	10.45 pm	11.45 pm	47.72
NM_08	Gatipara (East Side)	23.030025*N 88.883579°E	Mixed	3.40 pm	4.40	59.28	9.00 pm	10.00 pm	46.82
NM_09	Bhavarber Moddo Para	23.039975°N 88.906968°E	Residential	11.00 am	12.00 pm	51.29	11.00 pm	12.00 am	43.29
NM_10	Near Taltola BGB Checkpost (Gatipara)	23.034249°N 88.882853°E	Commercial	10.00 am	11.00 am	65.93	9.20 pm	10.20 pm	53.04

Notes

- Land use category is based on the classification provided in the Noise Pollution Control Rules (2006)
- Shaded cell indicates noise levels in excess of Noise Pollution Control Rules ambient noise limits for a given land use area
- The sound level standards for commercial area are 70 ot day and 60 at night.
- The sound level standards for residential area are 55 at day and 45 at night.

 Naira level is the groupes pairs recorded over the divertice of the monitories per

Noise Level is the average noise recorded over the duration of the monitoring period
 Abbreviation: NM- Noise Measurement; dB- decibel; NGF- National Gas Field; TGF – Titas Gas I







Multidisciplinary Development Consultants

Sample Site Description

Location	Sample Site Description
NM_01 Starting Point of 3.36 Acre (East Side)	Traffic volume high People movement high Beside truck parking area
NM_02 Near Railgate BGB CheckPost	 Traffic volume moderate People movement low Commercial area
NM_03 Boro Anchra Aaam Bagan	Traffic volume low People movement low Residential area
NM_04 In front of Brac School, Gatipara, Benapole	Vehicle movement high People movement moderate Residential area
NM_05 Gatipara (West Side)	> Traffic volume low > People movement low
NM_06 Purbo Bhavarber (100 Acre East Side)	➤ Traffic volume high ➤ People movement low
NM_07 Pacchim Bhavarber (100 Acre West Side)	> Traffic volume high > People movement low
NM_08 Gatipara (East Side)	Traffic volume moderate People movement moderate Mixed Area
NM_09 Bhavarber Moddo Para	 ➢ People movement low ➢ Traffic volume low ➢ Residential Area
NM_10 Near Taltola BGB Checkpost (Gatipara)	Traffic volume high People movement moderate Commercial area

Test Performed By:
Pinon Nath

Jr. Environmental Specialist

Checked By: Saiful Islam Imran Deputy Manager





DSCL Environmental Laboratory

Name of the Project	ESIA Study for the Development of Benapole Land port Under ACCESS MPA Program
Description of Sample	Ground Water Quality Test
Sample Collector	Collected by DSCL Personnel
Sampling Date	4th February and 5th February 2022

Ground Water Quality Analysis (On-site)

		GW_D1	GW_02	GW_03	GW_04		
Parameters Ui		23.040402*N, 88.908661*F	20.099256*N 88.911737*E	23.038012°N 88.887295°E	29.091411°N 88.882028°E	;	
		Pump Water	Tube well Water	Tube well Water	Tube well Water	a de	Contract Con
	Unit	Bhavarber Moddo Para	Purbo Bhavarber (100 Acre East Side)	Near MP Market, Boro Anchra	Gatipara (West Side)	Standards for Potable Water	Analysis Method
		Depth: 200 Feet	Depth: 120 Feet	Depth: 120 Feet	Depth. 220 Feet		
рН*	-	7.43	7.58	7.40	7.54	6.5-8.5	Multimeter
Temperature	o Celsius	25.16	23,72	23.11	23.94	20-30	Multimeter
Electricity Conductivity	μs/cm	212	254	273	323	NY5	Multimeter
Salinity	mg/l	38.32	59.48	47.28	67.75	NYS	Multimeter
Total Dissolved Solids (TDS)*	mg/l	121	74	117	154	1000	Multimeter
Oxidation- Reduction Potential (ORP)	mg/l	-47.1	-58.9	-47.9	-56.4	NYS	Multimeter

Note:

** Standards for Potable Water is followed from Schedule-3(B) of theEnvironment Conservation Rule (ECR, '97)

Test Performed By: **Pinon Nath** Jr. Environmental Specialist



Saiful Islam Imran Deputy Manager





14206477 UL ORDER NO:

> Page: 1 of 6

Applicant: DEVELOPMENT SOLUTIONS CONSULTANT LIMITED

Address: HOUSE-734, 1-A. ROAD-10, AVENUE-4, DOHS MIRPUR, Test Date : Feb.8 - 15,2022

DHAKA-1216, BANGLADESH

Contact Person: MD. MASHIUR RAHMAN

Sample Description: GROUNDWATER Testing Protocol: Self-Reference

Project Name: ESIA Study for the Development of Benapole Land Port under BBIN MPA Program

Sample ID: BNP_GW_01, BNP_GW_02, BNP_GW_03, BNP_GW_04

Source: Groundwater Samples from the site

Sample Information:

Sample ID	Description	Equivalent Code / Color
001	GROUNDWATER SAMPLE	BNP_GW_01
002	GROUNDWATER SAMPLE	BNP_GW_02
003	GROUNDWATER SAMPLE	BNP_GW_03
004	GROUNDWATER SAMPLE	DNP_GW_04

For and on behalf of UL VS Bangladesh Ltd

Md. Nur Alam - Lab Technical & Operations Manager

This letter regard / certificate shall not be reportissed (except in full version) without the written approval of the UE Company, (1017)

LETTER'S REPORTS / CERUFICATES Liches / Reports / Certificates of UL are issued for the exclusive use of the Customer to whom they are addressed, the quotation from recorb / certificates of use of the UL in terms is permitted except by UE's superior without an authorization. Lethers respect / certificates apply only to the special entailers of appearantly kentical or similar materials, products or processes. Reports / Certificates of UL do not relieve subter / supprises from their certificates in the quality (quantity of the goods in cellularly or not this projection the Contraction of the quality (quantity of the goods) in cellularly or not this projection the Contraction in special or restinger audit. The labelity of UL to the Costomer in certificat, for (reducting respications) or the contraction of the decidence of the contraction of

UL VS Bangladesh Ltd

The Peart Trade Certier (5th, 14th&15th floor), Cha. 90/3, Progoti Sharani, North Badda, Dhaka 1212, Bangladesh M. +86-01730087201, 01730087200 for CS Holline & +8801730317241 for sample pick / Web. www.ul.com



UL ORDER NO: 14206477

> Page: 2 of 6

TEST		Sam	ple ID	
	001	002	003	004
Chloride (CI)	NC	NC	NC	NC
Phosphate (PO ₄)	NC	NC	NC	NC
Nitrate (NO ₂)	NC	NC	NC	NC
Color	NC	NC	NC	NC
Odor	NC	NC	NC	NC
Total Coliform (TC) +	NC	NC	NC	NC
Faecal Coliform (FC) +	NC	NC	NC	NC
Total Arsenic (As)	NC	NC	NC	NC
Total Iron (Fe)	NC	NC	NC	NC

P = Pass; F = Fail; NC = No Comment; NA = Not Applicable; ** = test result(s) will be added later
• Marked test was subcontracted to an ISO 17025 accredited laboratory.

This letter / report / certificate shall not be reproduced (except in full version) without the written approval of the UL Company. (*UL*)

IETERS / SETRIS / DERIFICATES (letters) Securis / Certificates of UL are security for the Calaboner to whom they are addressed bit cubation from reports / definitions or use of the UL's came is permitted except by UL's excrees written authorization. Letters / reports / definitions or processes lested, examined or survived and are not necessarily indicative of the qualities of apparently identical or similar materials, products or processes. Reports / Certificates of UL count mixture applies from their controllar appropriations the quality of any goods in delivery and of the pre-pulsace the Calaboners right to datin against settlers is suches for compensation for any apparent and on their ordinary during UL's rendering inspection or resting or such the delivery of UL to the Calaboner in contact, test undusting respicence or breach of stability object of however, and wholever the cause thereof, up for any special indirector consociously inspection of the applications of the special formation of the special formation of the special contact contact contact or special contact or cont

The Pearl Trade Center (5th, 14th&15th floor), Cha. 90/3, Progoti Sharani, North Badda, Dhaka 1212, Bangladesh. Mt. +88-01730087201, 01730087200 for CS Hotline & +8801730317241 for sample pick / Web: www.ul.com



UL ORDER NO: 14206477

Page: 3 of 6

(01) Chloride (CI)

Test Method: Analysis by Titrimetric Method

Sample ID	Ref. Sample ID	Detection limit, mg/L	Result, mg/L	Requirement, mg/L	Comment
001	BNP_GW_01	10	<10	890	NC
002	BNP_GW_02	10	<10	100	NC
003	BNP_GW_03	10	<10	0.50	NC
004	BNP_GW_04	10	<10	653	NC

(02) Phosphate (PO₄)

Test Method: Analysis by Photometric Method

Sample ID	Ref. Sample ID	Detection limit, mg/L	Result, mg/L	Requirement, mg/L	Comment
001	BNP_GW_01	0.1	0.42	985	NC
002	BNP_GW_02	0.1	0.27	*	NC
003	BNP_GW_03	0.1	0.29	*	NC
004	BNP GW 04	0.1	0.21	##L	NC

(03) Nitrate (NO₃)

Test Method: With reference APHA/SM 4500N-C

Sample ID	Ref. Sample ID	Detection limit, mg/L	Result, mg/L	Requirement, mg/L	Comment
001	BNP_GW_01	5	<5	77 77 25	NC
002	BNP_GW_02	5	<5	223	NC
003	BNP_GW_03	5	<5	850	NC
004	BNP GW 04	5	<5	(#)	NC

This letter? report - certificate shall not be reproduced (except in full version) without the written approval of the U.L. Company. ("U.L.").

LETTERS / REPORTS / CERTIFICATES: Letters / Reports / Certificates of UL are issued for the occlusive, use of the Customer to whom they are addressed. No quotation from reports / certificates or use of the UL's name is permitted except by UL's copies written authorization. Letters / reports / certificates apply only to the specific materials, products or processes tested, examined or surveyed and are not necessarily indicates or processes tested, examined or surveyed and are not necessarily indicated for approach the survey or do thing produce the Customers right to claim against a state or supplies or the comparisation are apparent materials and page-and unique UL a rendering report to the liability of UL is the Customer in contract, for including registered or itself or sust. The liability of UL is the Customer in contract, for including registered or breach of statutory day, or howevery, and whatever the cause thereof, (a) for any place of mixed or consequence of any nature whatever the cause thereof, (a) for any place of mixed or consequence of the contract of the survey. The liability of the contract of the survey of the survey of the contract of the survey of the surv

UL VS Bangladesh Ltd

The Poarl Trade Center (5th,14th&15th floor), Cha- 90/3, Progoti Sharari, North Badds, Dhaka 1212, Bangladesh M: +88-01730067201, 01730087200 for CS Hotline & +8801730317241 for sample pick / Web. www.ul.com



UL ORDER NO: 14206477

> Page: 4 of 6

(04) Color

Test Method: With reference ISO 7887 Method B

Sample ID	Ref. Sample ID	Detection limit (Hazen, Pt/Co Unit)	Result, (Hazen, Pt/Co Unit)	Requirement, (Hazen, Pt/Co Unit)	Comment
001	BNP_GW_01	5	<5	2	NC
002	BNP GW 02	5	<5		NC
003	BNP_GW_03	5	<5		NC
004	BNP_GW_04	5	<5		NC

(05) Odor

Test Method: With reference to APHA/SM 2150

Sample ID	Ref. Sample ID	Result	Requirement	Comment
001	BNP_GW_01	Odorless	376	NC
002	BNP_GW_02	Odorless	(4))	NC
003	BNP_GW_03	Odorless	-	NC
004	BNP_GW_04	Odorless		NC

(06) Total Coliform (TC)

Test Method: With reference USEPA 9132

Sample ID	Ref. Sample ID	Result, CFU/100mL	Requirement, CFU/100mL	Comment
001	BNP GW 01	0	1848	NC
002	BNP_GW_02	0	370	NC
003	BNP_GW_03	0	855	NC
004	BNP GW 04	0	12	NC

This letter regard / certificate shall not be reportissed (except in full version) without the written approval of the UE Company, (1017)

LETTER'S REPORTS / CERUFICATES Liches / Reports / Certificates of UL are issued for the exclusive use of the Customer to whom they are addressed, the quotation from recorb / certificates of use of the UL in terms is permitted except by UE's superior without an authorization. Lethers respect / certificates apply only to the special entailers of appearantly kentical or similar materials, products or processes. Reports / Certificates of UL do not relieve subter / supprises from their certificates in the quality (quantity of the goods in cellularly or not this projection the Contraction of the quality (quantity of the goods) in cellularly or not this projection the Contraction in special or restinger audit. The labelity of UL to the Costomer in certificat, for (reducting respications) or the contraction of the decidence of the contraction of

UL VS Bangladesh Ltd

The Peart Trade Certier (5th, 14th&15th floor), Cha. 90/3, Progoti Sharani, North Badda, Dhaka 1212, Bangladesh M. +86-01730087201, 01730087200 for CS Holline & +8801730317241 for sample pick / Web. www.ul.com



UL ORDER NO: 14206477

Page: 5 of 6

(07) Faecal Coliform (FC)

Test Method: Membrane Filtration

Sample ID	Ref. Sample ID	Result, CFU/100mL	Requirement, CFU/100mL	Comment
001	BNP GW 01	0		NC
002	BNP GW 02	.0	1 8	NC
003	BNP_GW_03	0		NC
004	BNP GW 04	0		NC

(08) Total Arsenic (As)

Test Method: Acid Digestion with ICP analysis

Sample ID	Ref. Sample ID	Substance name	CAS No.	Detection limit, mg/L	Result, mg/L	Requirement, mg/L	Comment
001	BNP_GW_01	Arsenic (As)	7440-38-2	0.02	< 0.02	-	NC
002	BNP_GW_02	Arsenic (As)	7440-38-2	0.02	<0.02	1000	NC
003	BNP_GW_03	Arsenic (As)	7440-38-2	0.02	<0.02	848	NC
004	BNP_GW_04	Arsenic (As)	7440-38-2	0.02	<0.02	1.5	NC

(09) Total Iron (Fe)

Test Method: Acid Digestion with ICP analysis

Sample ID	Ref. Sample ID	Substance name	CAS No.	Detection limit, mg/L	Result, mg/L	Requirement, mg/L	Comment
001	BNP_GW_01	Iron (Fe)	7439-89-6	0.5	3.4		NC
002	BNP_GW_02	Iron (Fe)	7439-89-6	0.5	4.0	199	NC
003	BNP_GW_03	Iron (Fe)	7439-89-6	0.5	11.9	850	NC
004	BNP_GW_04	Iron (Fe)	7439-89-6	0.5	2.3	848	NC

This letter / report / certificate shall not be reproduced (except in full version) without the written approval of the UL Company. ("UL")

LETTERS / REPORTS / CERTIFICATES: Letters / Reports / Certificates of UL are issued for the exclusive use of the Outstoner to whom they are addressed. No question from reports / certificates or use of the UL's name is permitted except by UL's express written authorization. Letters / reports / certificates apply only to the specific materials, products or processes lested, examined or surveyed and are not necessarily indicative of the quality of the qua

UL VS Bangladesh Ltd

The Pearl Trade Center (5th,14th815th floor), Cha. 90/3, Progoti Sharani, North Badda, Dhaka 1212, Bangladesh. M: +88-01730087201, 01730087200 for CS Hotline & +8801730317241 for sample pick / Web: www.ul.com



14206477 UL ORDER NO:

> Page: 6 of 6



***** End of Report *****

This liefler regard / certificate shall not be reporticed (except in full vestion) without the written approxist of the UL Company, (*UL**)

LETTER'S REPORTS / CERUFICATES Liches / Reports / Certificates of UL are issued for the exclusive use of the Customer to whom they are addressed, the quotation from recorb / certificates of use of the UL in terms is permitted except by UE's superior without an authorization. Lethers respect / certificates apply only to the special entailers of appearantly kentical or similar materials, products or processes. Reports / Certificates of UL do not relieve subter / supprises from their certificates in the quality (quantity of the goods in cellularly or not this projection the Contraction of the quality (quantity of the goods) in cellularly or not this projection the Contraction in special or restinger audit. The labelity of UL to the Costomer in certificat, for (reducting respications) or the contraction of the decidence of the contraction of

UL VS Bangladesh Ltd

The Pearl Trade Center (5th,14th815th floor), Chs. 90/3, Progoti Sharani, North Badda, Dhaka 1212, Bangladesh M. +86-01730087201, 01730087200 for CS Holline 8. +8801730317241 for sample pick / Web. www.ul.com



Multidisciplinary Development Consultants

DSCL Environmental Laboratory

Name of the Project	ESIA Study for the Development of Benapole Land port Under ACCESS MPA Program
Description of Sample	Surface Water Quality Test
Sample Collector	Collected by DSCL Personnel
Sampling Date	4 February 2022

Surface Water Quality Analysis (Onsite)

		5W_01	SW_02	5W_03	5W_04			
Parameters	Unit	23,040256°N, Unit 88.907222°E		23.038329°N, 88.887831°E	23.031385°N, 88.881496°E	23.037465*N, 88.886381*E	Standards for Inland Surface Water** (Best fishing practice)	Analysis Method
		Pond Water	Pond Water	Pond Water	Pond Water			
рн*		8.08	8.33	8.10	10.21	6.5-8.5	Multimeter	
Temperature	°C	22.16	21.95	22.33	27.5	20-30	Multimeter	
Electricity Conductivity	μs/cm	394	377	321	236	NYS	Multimeter	
Salinity	mg/l	156	174	163	216	NYS	Multimeter	
Disolved Oxygen (DO)	mg/l	6.8	6.9	7.1	3.65	5 or more	DO Meter	
Total Dissolved Solids (TDS)*	mg/l	283	267	231	339	NYS	Multimeter	
Oxidation- Reduction Potential (ORP)	mg/l	- 83.8	-97.57	-86.63	-202	NYS	Multimeter	

Note:

** The standard for inland surface water have been taken from the Environmental conservation rules, 1997 which was amended on 19 July 2005 S.R.O. No. 220-Law/2005.

NYS: Not Yet Standardized

Test Performed By:
Pinon Nath
Jr. Environmental Specialist



Checked By: Saiful Islam Imran Deputy Manager





14206481 UL ORDER NO:

> Page: 1 of 6

DEVELOPMENT SOLUTIONS CONSULTANT LIMITED Applicant:

Feb.8 -15, 2022 Test Date :

HOUSE-734, 1-A, ROAD-10, AVENUE-4, DOHS MIRPUR, DHAKA-1216, BANGLADESH Address :

Contact Person : MD MASHIUR RAHMAN

Sample Description: SURFACE WATER Testing Protocol: Self Reference

Project Name: ESIA Study for the Development of Benapole Land Port under BBIN MPA Program

Sample ID: BNP SW 01, BNP SW 02, BNP SW 03, BNP SW 04

Source: Surface Water Samples from the site

Sample Information :

Sample ID	Description	Equivalent Code / Color
001	SURFACE WATER SAMPLE	BNP_SW_01
002	SURFACE WATER SAMPLE	BNP_SW_02
003	SURFACE WATER SAMPLE	BNP_SW_03
004	SURFACE WATER SAMPLE	BNI* SW 04

For and on behalf of UL VS Bangladesh Ltd.

Md. Nur Alam - Lab Technical & Operations Manager

This letter (report) certificate at off and be reproduced (except in full vectors) without the wirrent approval of the UE Company (CET)

LETTERS / REPORTS / CERTIFICATES: Letters / Reports / Certificates of UL are issued for the exclusive use of the Customer to whom they are addressed. Yo quadration from records / certificates or use of the UL's name is permitted except by UL's express written authorization. Letters reports / certificates again yonly to the specific materials, products or processes letted, examined or surveyed and are not necessarily indicative of the quadratic of apparently identical or smiller materials agreed to the specific materials. Supplies from their contractus, suscendibilities with regard to the quadratic processes, requires a smiller materials agreed to the processes of the contractus as a supplies from their contractus, suscendibilities with regard to the quadratic processes of the contracture of the contracture of the processes of the contracture of the decision of the contracture of the contractur

UL VS Bangledesh Ltd

The Pearl Trade Center (5th, 14th&15th floor), Cha- 90/3, Progeti Sharani, North Bedda, Dhaka 1212, Bengladesh. M. +88-01730067201, 01730067200 for CS Hotline & +8801730317241 for sample pick / Web: www.ul.com



UL ORDER NO: 14206481

Page: 2 of 6

TEST	Sample ID					
	001	002	003	004		
Total Suspended Solid (TSS)	NC	NC	NC	NC		
Chemical Oxygen Demand (COD)	NC	NC	NC	NC		
Biological Oxygen Demand (BOD) (5-day)	NC	NC	NC	NC		
Phosphate (PO ₄)	NC	NC	NC	NC		
Turbidity	NC	NC	NC	NC		
Oil & Grease	NC	NC	NC	NC		
Chloride (CI)	NC	NC	NC	NC		
Sulphate (SO ₄)	NC	NC	NC	NC		
Total Iron (Fe)	NC	NC	NC	NC		

Note: P = Pass ; F = Fall ; NC = No Comment ; NA = Not Applicable ; " = test result(s) will be added later

This latter report contribute and not be reproduced (except in full vestors) without the wirrenspiposed of the SE Company (CET)

LETTERS / REPORTS / CERTIFICNTES: Letters / Reports / Certificates of UL are issued for the exclusive use of the Customer to whom they are addressed. Yo gustation from records / certificates or use of the UL's name is permitted except by UL's express within authorization. Letters reports / certificates apply only to the specific materials, products or except setted, examined or surveyed and are not necessaryly indicate or smile materials are contacted or processes. Reports / Certificates of UL do not releves setters, supplies from their contracted area or surveyed and are not necessaryly indicate or smile materials are contacted and area of the quarty / custoff of the goods in relevely not do they provide the Certification of strategy of the goods in cellular young to the processes. Proceedings are compensation for any apparent and the relationship of the facility of UL is the Customer in contract, the (including negligence or breach of strategy duty) or however, and whatever the cause thereof (a) for any special or the processes of profit business, contracts, revenue, or articipating strategy or the supplies for the processes of profit business, contracts, revenue, or articipating strategy or the property of the supplies of the supplies for the supplies of
UL VS Bangledesh Ltd.

The Pearl Trade Center (5th, 14th&15th floor), Che. 90/3, Progeti Sharani, North Bedda, Dhaka 1212, Bangladesh. M. +88-01730067201, 01730067200 for CS Hotline & -8801730317241 for sample pick / Web. www.ul.com



UL ORDER NO: 14206481

Page: 3 of 6

(01) Total Suspended Solid (TSS)

Test Method: With reference APHA/SM 2540D

Sample ID	Ref. Sample ID	Detection limit, mg/L	Result, mg/L	Requirement, mg/L	Comment
001	BNP_SW_01	5	230	161	NC
002	BNP_SW_02	5	48	(2)	NC
003	BNP_SW_03	5	57	(*)	NC
004	BNP SW 04	5	226	1.0	NC

(02) Chemical Oxygen Demand (COD)

Test Method: With reference APHA/SM 5220D

Sample ID	Ref. Sample ID	Detection limit, mg/L	Result, mg/L	Requirement, mg/L	Comment
001	BNP_SW_01	5	93	(3)	NC
002	BNP_SW_02	5	47	1.75	NC
003	BNP_SW_03	5	74		NC
004	BNP_SW_04	5	350	129	NC

(03) Biological Oxygen Demand (BOD) (5-day)

Test Method: With reference APHA/SM 5210B

Sample ID	Ref. Sample ID	Detection limit, mg/L	Result, mg/L	Requirement, mg/L	Comment
001	BNP_SW_01	2	19	1 61	NC
002	BNP_SW_02	2	12	128	NC
003	BNP_SW_03	2	18	(.5)	NC
004	BNP SW 04	2	90	1 65	NC

Involving report / pathloate shall not be reportused (except in full version) without the Wollen approval of the UE Company (CET)

LETTERS / REPORTS / CERTIFICATES: Letters / Reports / Certificates of UL are issued for the exclusive use of the Customer to whom they are addressed. Yo guidation from records / certificates or use of the UL's name as permitted except by UL's express within authorization. Letters / reports / certificates apply only to the specific materials, products or accesses fested, examined or surveyed and are not necessarshy indicates of appearancy identical or surveyed and are not necessarshy indicates of the quality / custoff per design of the goods in editors you do they be put doe the Quitar agent as effects in contains and in any appearancy and to indicate design of the goods in editors you do they be put doe the Quitar agent as effects and supplies not contained and may appear and to indicate design of UL is under integer or the disable of UL is the Qualitary of UL is under integer or accessed on the Customer in contact, to record, including negligence or breach of stratogy duty) or however, and whatever the cause thereof (a) for any special relative or consequence of the customer in contact, including a contact, revenue, or articipating security of the customer in the Customer in the customer in the Customer in contact. The customer is contact, inventor, or articipating security of the customer in contact.

UL VS Bangledesh Ltd.

The Pearl Trade Center (5th, 14th&15th floor), Che. 90/3, Progeti Sharani, North Bedda, Dhaka 1212, Bangladesh. M. +88-01730067201, 01730067200 for CS Hotline & -8801730317241 for sample pick / Web. www.ul.com



UL ORDER NO: 14206481

Page: 4 of 6

(04) Phosphate (PO₄)

Test Method: Analysis by Photometric Method

Sample ID	Ref. Sample ID	Detection limit, mg/L	Result, mg/L	Requirement, mg/L	Comment
001	BNP_SW_01	0.1	<0.1	3	NC
002	BNP_SW_02	0.1	<0.1	81	NC
003	BNP SW 03	0.1	<0.1	*	NC
004	BNP_SW_04	0.1	<0.1	St.	NC

(05) Turbidity

Test Method: With reference Nephelometric

Sample ID	Ref. Sample ID	Detection limit, NTU	Result, NTU	Requirement, NTU	Comment
001	BNP_SW_01	5	14.3		NC
002	BNP_SW_02	5	<5		NC
003	BNIS SW 03	5	20.7		NC
004	BNP_SW_04	5	28.6		NC

(06) Oll & Grease

Test Method: With reference USEPA 1664

Sample ID	Ref. Sample ID	Detection limit, mg/L	Result, mg/L	Requirement, mg/L	Comment
001	BNP_SW_01	0.5	<0.5		NC
002	BNP_SW_02	0.5	<0.5		NC
003	BNP_SW_03	0.5	<0.5	20	NC
004	BNP_SW_04	0.5	<0.5	2	NC

(07) Chloride (CI)

Test Method: Analysis by Titrimetric Method

Sample ID	Ref. Sample ID	Detection limit, mg/L	Result, mg/L	Requirement, mg/L	Comment
001	BNP_SW_01	10	<10	. 12	NC
002	BNP_SW_02	10	<10	9	NC
003	BNP_SW_03	10	12.5		NC
004	BNP_SW_04	10	<10		NC

This letter (report) petition is shall be reportused (except in full vestors) without the Worler approval of the UE Company (CET)

LETTERS / REPORTS / CERTIFICATES: Letters / Reports / Certificates of UL are issued for the exclusive use of the Customer to whom they are addressed. Yo guidation from records / certificates or use of the UL's name as permitted except by UL's express within authorization. Letters / reports / certificates apply only to the specific materials, products or accesses fested, examined or surveyed and are not necessarshy indicates of appearancy identical or surveyed and are not necessarshy indicates of the quality / custoff per design of the goods in editors you do they be put doe the Quitar agent as effects in contains and in any appearancy and to indicate design of the goods in editors you do they be put doe the Quitar agent as effects and supplies not contained and may appear and to indicate design of UL is under integer or the disable of UL is the Qualitary of UL is under integer or accessed on the Customer in contact, to record, including negligence or breach of stratogy duty) or however, and whatever the cause thereof (a) for any special relative or consequence of the customer in contact, including a contact, revenue, or articipating security of the customer in the Customer in the customer in the Customer in contact. The customer is contact, inventor, or articipating security of the customer in contact.

UL VS Bangledesh Ltd.

The Peart Trade Center (Str., 14th&15th floor), Che. 90/3, Progeti Sharani, North Bedda, Dhaka 1212, Bangladesh. M. +88-01730067201, 01730067200 for CS Hotline & +8801730317241 for sample pick / Web. www.ul.com



UL ORDER NO: 14206481

Page: 5 of 6

(08) Sulphate (SO₄)

Test Method: Analysis by Photometric Method

Sample ID	Ref. Sample ID	Detection limit, mg/L	Result, mg/L	Requirement, mg/L	Comment
001	BNP_SW_01	10	12	100	NC
002	BNP_SW_02	10	14	7.23	NC
003	BNP_SW_03	10	13	1720	NC
004	BNP SW 04	10	78	1.00	NC

(09) Total Iron (Fe)

Test Method: Acid Digestion with ICP analysis

Sample ID	Ref. Sample ID	Substance name	CAS No.	Detection limit, mg/L	Result, mg/L	Requirement, mg/L	Comment
001	BNP_SW_01	Iron (Fe)	7439-89-6	0.5	5.7	54:	NC
002	BNP_SW_02	Iron (Fe)	7439-89-6	0.5	<0.5		NC
003	BNP_SW_03	Iron (Fe)	7439-89-6	0.5	1.3	(4)	NC
004	BNP_SW_04	Iron (Fe)	7439-89-6	0.5	12.5	100	NC

Provide the compact is particular at off and the reproduced (except in full vectors) without the World and approved of the UE Company (CET).

LETTERS / REPORTS / CERTIFICNTES: Letters / Reports / Certificates of UL are issued for the exclusive use of the Customer to whom they are addressed. Yo guidation from records / certificates or use of the UL's name is permitted except by UL's express within authorization. Letters / reports / certificates apply only to the specific materials, products or processes fested, examined or surveyed and are not necessaryly indicate or smile materials are contacted or processes. Reports / Certificates of UL to not release selecters / supplies from their contracted as sea original to the quarty / customer per substitute or processes. Reports in contract, supplies from their contracted as set original to the quarty / customer in contract, their processes of the quarty / customer in contract, their processes of the process

UL VS Bangledesh Ltd.

The Pearl Trade Center (5th, 14th&15th floor), Che. 90/3, Progeti Sharani, North Bedda, Dhaka 1212, Bangladesh. M. +88-01730067201, 01730067200 for CS Hotline & -8801730317241 for sample pick / Web. www.ul.com



UL ORDER NO: 14206481

Page: 6 of 6



***** End of Report *****

This letter report contributes and an inereproduced (except in full vectors) without the work enapproved of the UE Company (CUT).

LETTERS / REPORTS / CERTIFICNTES: Letters / Reports / Certificates of UL are issued for the exclusive use of the Customer to whom they are addressed. Yo gustation from records / certificates or use of the UL's name is permitted except by UL's express within authorization. Letters reports / certificates apply only to the specific materials, products or except setted, examined or surveyed and are not necessaryly indicate or smile materials are contacted or processes. Reports / Certificates of UL do not releves setters, supplies from their contracted area or surveyed and are not necessaryly indicate or smile materials are contacted and area of the quarty / custoff of the goods in relevely not do they provide the Certification of strategy of the goods in cellular young to the processes. Proceedings are compensation for any apparent and the relationship of the facility of UL is the Customer in contract, the (including negligence or breach of strategy duty) or however, and whatever the cause thereof (a) for any special or the processes of profit business, contracts, revenue, or articipating strategy or the supplies for the processes of profit business, contracts, revenue, or articipating strategy or the property of the supplies of the supplies for the supplies of
UL VS Bangledesh Ltd.

The Pearl Trade Center (5th, 14th&15th floor), Cha. 90/3, Progeti Sharani, North Bedda, Dhaka 1212, Bangladesh. M. +88-01730067201, 01730067200 for CS Hotline & -8801730317241 for sample pick / Web. www.ul.com



14206491 UL ORDER NO:

> Page: 1 of 6

DEVELOPMENT SOLUTIONS CONSULTANT LIMITED Applicant:

Test Date : Feb.8 - 15,2022

Address :

HOUSE-734, 1-A, ROAD-10, AVENUE-4, DOHS MIRPUR, DHAKA-1216, BANGLADESH

Contact Person : MD MASHIUR RAHMAN

Sample Description: SOIL SAMPLES Testing Protocol: Self Reference

ESIA Study for the Development of Benapole Land Port under BBIN MPA Program Project Name:

Sample ID: BNP_SL_01, BNP_SL_02, BNP_SL_03, BNP_SL_04

Soil Samples from the site Source:

Sample Information :

Sample ID	Description	Equivalent Code / Color
001	SOIL SAMPLE	BNP SL 01
002	SOIL SAMPLE	BNP_SL_02
003	SOIL SAMPLE	BNP_SL_03
004	SOIL SAMPLE	BNP_SL_04

For and on behalf of UL VS Bangladesh Ltd.

Md. Nur Alam - Lab Technical & Operations Manager

This letter report (perhips to a traffic to recognize of (assept in full vestion) without the will enapproved of the ULI Company (1.81%)

LETTERS / REPORTS / CERTIFICATES Letters / Reports / Certificates of U. are issued for the eadlaste use of the Customer to whom they are addressed. Yo question from records / restficates or use of the U.S. name is beginned except by U.S. suppose, within authorization, useful certificates and in addressed in the product of the surface of surface and are not necessary indicates or appearance of the product of the surface of surface making creates or processes. Reports / Certificates of U.S. to not release solver, supplies from their contracts or surface making creates or processes. Reports / Certificates of U.S. to not release solver, supplies from their contracts are surface making created for processes. Reports / Certificates of U.S. to not release solver, supplies from their contracts of the surface of their deficient of their deficient or of th

UL VS Bangledesh Ltd

The Pearl Trade Center (5th, 14th&15th floor), Cha. 90/3, Progeti Sharani, North Bedda, Dhaka 1212, Bangladesh. M. +88-01730067201, 01730067200 for CS Hotline & +8801730317241 for sample pick / Web: www.ul.com



UL ORDER NO: 14206491

Page: 2 of 6

TEST	Sample ID					
	001	002	003	004		
pH Value	NC	NC	NC	NC		
Sulphide (SO ₄)	NC	NC	NC	NC		
Nitrate (NO ₂)	NC	NC	NC	NC		
Total Iron (Fe)	NC	NC	NC	NC		
Total Manganese(Mn)	NC	NC	NC	NC		
Total Lead (Pb)	NC	NC	NC	NC		
Total Zinc (Zn)	NC	NC	NC	NC		
Total Potassium (K)	NC	NC	NC	NC		

Note. P = Pass ; F = Fall ; NC = No Comment ; NA = Not Applicable ; ** = test result(s) will be added later

This letter (report) carbitrate shall not be reproduced (except in full version) without the Worker approval of the UE Company (CET)

LETTERS / REPORTS / CERTIFICNTES: Letters / Reports / Certificates of UL are issued for the endissive use of the Customer to whom they are addressed. You guidation from records / certificates or use of the UL's name is permitted except by UL's express within authorization. Letters / reports / certificates apply only to the specific materials, products or smaller materials or superposed and are not necessaryly indicate or smaller materials are products or processes. Resports of certificates of UL do not release selects / certificates or superposed and are not necessaryly indicate or smaller materials are products or processes. Resports or Certificates of UL do not release selects / superposed are products as a product or product or selected are not necessaryly or the facility of the goods in celevery or not the type up table the UL's area proposed or selected and area of the facility of UL is the Customer in contract, the (including negligence or breach of stratogy duty) or however, and whatever the cause thereof (a) for any sees of profit business, contracts, revenue, or articipating strategy, or the facility of the superior of the superior. Whitely which give meet in such cours. For Popolish Certificates, referro the UL VS Torms and Conditions.

UL VS Bangledesh Ltd.

The Pearl Trade Center (5th, 14th&15th floor), Che. 90/3, Progeti Sharani, North Bedda, Dhaka 1212, Bangladesh. M. +88-01730067201, 01730067200 for CS Hotline & -8801730317241 for sample pick / Web. www.ul.com



UL ORDER NO: 14206491

> Page: 3 of 6

(01) pH Value

Test Method: With reference USEPA 9045 D

Sample ID	Ref. Sample ID	Result	Requirement	Comment
001	BNP_SL_01	7.0		NC
002	BNP_SL_02	7.9		NC
003	BNP SL 03	7.4		NC
004	BNP_SL_04	8.1		NC

(02) Sulphate (SO₄)

Test Method: Analysis by Photometric Method

Sample ID	Ref. Sample ID	Detection limit, mg/kg	Result, mg/kg	Requirement, mg/kg	Comment
001	BNP_SL_01	10	249	-	NC
002	BNP_SL_02	10	621	18	NC
003	BNP_SI_03	10	472		NC
004	BNP_SL_04	10	498	. 0	NC

(03) Nitrate (NO₃)

Test Method: With reference APHA/SM 4500N-C

Sample ID	Ref. Sample ID	Detection limit, mg/kg	Result, mg/kg	Requirement, mg/kg	Comment
001	BNP_SL_01	5	<5	-	NC
002	BNP_SL_02	5	<5		NC
003	BNP_SL_03	5	<5	-	NC
004	BNP SL 04	5	<5	2	NC

This letter report (perhips to a traffic to recognize of (assept in full vestion) without the will enapproved of the ULI Company (1.81%)

LETTERS / REPORTS / CERTIFICATES Letters / Reports / Certificates of U. are issued for the eadlasts use of the Customer to whom they are addressed. Yo questal on from records / restficates or use of the U.S. remains a normal residence of U.S. suppress within authorization. Letters reports it certificates of use of the Customer in addressed to the suppress within authorization. Letters reports it certificates of the customer addressed to the suppress the suppress of the customer addressed to the customer and the suppress of the customer addressed to the customer and the suppress of the customer addressed to th

UL VS Bangledesh Ltd

The Pearl Trade Center (5th, 14th&15th floor), Cha- 90/3, Progeti Sharani, North Bedda, Dhaka 1212, Bangladesh, M. +88-01730067201, 01730067200 for CS Hotline & +8801730317241 for sample pick / Web: www.ul.com



UL ORDER NO: 14206491

> Page: 4 of 6

(04) Total Iron (Fe)

Test Method: Acid Digestion with ICP analysis

Sample ID	Ref. Sample ID	Substance name	CAS No.	Detection limit, mg/kg	Result, mg/kg	Requirement, mg/kg	Comment
001	BNP_SL_01	Iron (Fe)	7439-89-6	10	21468	85	NC
002	BNP_SL_02	Iron (Fe)	7439-89-6	10	27699	8	NC
003	BNP_SL_03	Iron (Fe)	7439-89-6	10	22016	8	NC
004	BNP SL 04	Iron (Fe)	7439-89-6	10	39178	- 85	NC

(05) Total Manganese(Mn)

Test Method: Acid Digestion with ICP analysis

Sample ID	Ref. Sample ID	Substance name	CAS No.	Detection limit, mg/kg	Result, mg/kg	Requirement, mg/kg	Comment
001	BNP_SL_01	Manganese (Mn)	7439-96-5	10	203		NC
002	BNP_SL_02	Manganese (Mn)	7439-96-5	10	251	i i	NC
003	BNP SL 03	Manganese (Mn)	7439-96-5	10	251	15	NC
004	BNP_SL_04	Manganese (Mn)	7439-96-5	10	322	86	NC

(06) Total Lead (Pb)

Test Method: Acid Digestion with ICP analysis

Sample ID	Ref. Sample ID	Substance name	CAS No.	Detection limit, mg/kg	Result, mg/kg	Requirement, mg/kg	Comment
001	BNP_SL_01	Lead (Pb)	7439-92-1	5	9	150	NC
002	BNP_SL_02	Lead (Pb)	7439-92-1	5	13	æ	NC
003	BNP_SL_03	Lead (Pb)	7439-92-1	5	10	ie.	NC
004	BNP SL 04	Lead (Pb)	7439-92-1	5	17	100	NC

This letter report (perhips to a traffic to recognize of (assept in full vestion) without the will enapproved of the ULI Company (1.81%)

LETTERS / REPORTS / CERTIFICATES Letters / Reports / Certificates of U. are issued for the eadlasts use of the Customer to whom they are addressed. Yo questal on from records / restficates or use of the U.S. remains a normal residence of U.S. suppress within authorization. Letters reports it certificates of use of the Customer in addressed to the suppress within authorization. Letters reports it certificates of the customer addressed to the suppress the suppress of the customer addressed to the customer and the suppress of the customer addressed to the customer and the suppress of the customer addressed to th

UL VS Bangledesh Ltd

The Pearl Trade Center (5th, 14th&15th floor), Cha. 90/3, Progeti Sharani, North Bedda, Dhaka 1212, Bangladesh. M. +88-01730067201, 01730067200 for CS Hotline & +8801730317241 for sample pick / Web: www.ul.com



UL ORDER NO: 14206491

> Page: 5 of 6

(07) Total Zinc (Zn)

Test Method: Acid Digestion with ICP analysis

Sample ID	Ref. Sample ID	Substance name	CAS No.	Detection limit, mg/kg	Result, mg/kg	Requirement, mg/kg	Comment
001	BNP_SL_01	Zinc (Zn)	7440-66-6	10	46		NC
002	BNP SL 02	Zinc (Zn)	7440-66-6	10	63	15	NC
003	BNP_SL_03	Zinc (Zn)	7440-66-6	10	52	18	NC
004	BNP_SL_04	Zinc (Zn)	7440-66-6	10	90	(8)	NC

(08) Total Potassium (K)

Test Method: Acid Digestion with ICP analysis

Sample ID	Ref. Sample ID	Substance name	CAS No.	Detection limit, mg/kg	Result, mg/kg	Requirement, mg/kg	Comment
001	BNP SL 01	Potassium (K)	7440-09-7	10	2559	8	NC
002	BNP_SL_02	Potassium (K)	7440-09-7	10	4395	- 2	NC
003	BNP_SL_03	Potassium (K)	7440-09-7	10	4396		NC
004	BNP SL 04	Potassium (K)	7440-09-7	10	4882	16	NC

This letter report (perhips to a traffic to recognize of (assept in full vestion) without the will enapproved of the ULI Company (1.81%)

LETTERS / REPORTS / CERTIFICATES Letters / Reports / Certificates of U. are issued for the eadlaste use of the Customer to whom they are addressed. Yo questal on from records / restficates or use of the U.S. remains a normal residence of U.S. suppress within authorization. Letters reports it certificates of use of the Customer in advantage of a suppress of the residence of the substance of apparently decrease of surface making created or processes. Reports / Certificates of U.S. to not release solver, supplies from their contracts or surface making created or processes. Reports / Certificates of U.S. to not release solver, supplies from their contracts and surface of the surface of their contracts of their

UL VS Bangledesh Ltd

The Pearl Trade Center (5th, 14th&15th floor), Cha- 90/3, Progeti Sharani, North Bedda, Dhaka 1212, Bangladesh, M. +88-01730067201, 01730067200 for CS Hotline & +8801730317241 for sample pick / Web: www.ul.com



UL ORDER NO: 14206491

> Page: 6 of 6



***** End of Report *****

This letter report i perbloate and not be reportused (except in full vestion) without the wirren approval of the SE Company (CET).

LETTERS / REPORTS / CERTIFICATES Letters / Reports / Certificates of U. are issued for the eadlaste use of the Customer to whom they are addressed. Yo questal on from records / restficates or use of the U.S. remains a normal residence of U.S. suppress within authorization. Letters reports it certificates of use of the Customer in advantage of a suppress of the residence of the substance of apparently decrease of surface making created or processes. Reports / Certificates of U.S. to not release solver, supplies from their contracts or surface making created or processes. Reports / Certificates of U.S. to not release solver, supplies from their contracts and surface of the surface of their contracts of their

UL VS Bangledesh Ltd

The Pearl Trade Center (5th, 14th&15th floor), Cha- 90/3, Progeti Sharani, North Bedda, Dhaka 1212, Bangladesh, M. +88-01730067201, 01730067200 for CS Hotline & +8801730317241 for sample pick / Web: www.ul.com

b) Bhomra Land Port



Multidisciplinary Development Consultants

DSCL Environmental Laboratory

Name of the Project	ESTA Study for the Development of Bhomra Land port Under ACCESS MPA Program
Description of Sample	AAQ_01 (22.668936°N, 88.953248°E)
Sampling Location	Beside BGB Camp
Sample Collector	Collected by DSCL Personnel
Sampling Date	20 January 2022

Test Result of Ambient Air Quality Analysis

		AAQ_01	TO AU S	TO BE ST			
Parameter Out		Bangladesh Standard**	Project Standards (DWSNIP)***	Ouration (hours)	Method of Analysis		
e e		Beside BGB Camp					
PM _{2.5}	μg/m³	56.2	65	25	24	AEROQUAL Series 500 Particulate	
PM ₁₀	µg/m³	105.32	150	50	24	matter monitors Gravimetric	
so _z	hā/m³	65.3	365	20	24	AEROQUAL Series	
NO,	µg/m³	49.65	100	200	Annual	AEROQUAL Series	
CO*	ppm	2	10	8	8	CO meter	
O ₃	µg/m³	38.93	157	100	8	AEROQUAL Series 500 Os monitor	
voc	ppm	48.93	NYS	NYS	8	AEROQUAL Series 500 VOC monitor	
Weather Condition		Sunny		148	(4)	-	

amended on 19th July 2005 vide S.R.O. No. 220-Law/2005 *CO concentrations and standards are 8-jourly only.

Location	Sample Site Description
Beside BGB Camp (AAQ_01)	 Vehicle movement low People movement high Visible dust particle high

Test Performed By: **Pinon Nath** Jr. Environmental Specialist



Checked By: Saiful Islam Imran Deputy Manager



DSCL Environmental Laboratory, January 2022
**The Bangladesh National Ambient Air Quality Standards have been taken from the Environmental Conservation Rules, 1997 which was



Multidisciplinary Development Consultants

DSCL Environmental Laboratory

Name of the Project	ESIA Study for the Development of Bhomra Land port Under ACCESS MPA Program
Description of Sample	AAQ_02 (26.669078°N, 88.958547°E)
Sampling Location	Near Sub-Director's Office
Sample Collector	Collected by DSCL Personnel
Sampling Date	22 January 2022

Test Result of Ambient Air Quality Analysis

Parameter	Unit	AAQ_02 Near Sub-Director's Office 26.669078'N 88.968547'E	Bangladesh Standard**	Project Standards IDWSNIPP***	Duration (hours)	Method of Analysis
PM _{2.6}	µg/m³	57.59	65	25	24	AEROQUAL Series 500 Particulate
PM ₁₁	µg/m³	120.29	150	50	24	matter monitors Gravimetric
SO ₂	μg/m³	62.15	365	20	24	AEROQUAL Series 500 SOx monitor
NO,	µg/m³	37.39	100	200	Annual	AEROQUAL Series 500 NOx monitor
co*	ppm	<2	10	8	8	CO meter
O ₃	hã/w _s	37.35	157	100	8	AEROQUAL Series 500 O ₃ monitor
voc	ppm	51.72	NYS	NYS	8	AEROQUAL Series 500 VOC monitor
Weather Condition		Sunny	1.8	- 5	•	-

DSCL Environmental Laboratory, January 2022

*CO concentrations and standards are 8-jourly only.

Near Sub-Director's Office (AAQ_02) Sample Site Description Vehicle movement low People movement low Visible dust particle moderate

Test Performed By:
Pinon Nath
Jr. Environmental Specialist



Checked By: Saiful Islam Imran Deputy Manager



^{**}The Bangladesh National Ambient Air Quality Standards have been taken from the Environmental Conservation Rules, 1997 which was amended on 19th July 2005 vide S.R.O. No. 220-Law/2005



Multidisciplinary Development Consultants

DSCL Environmental Laboratory

Name of the Project	ESIA Study for the Development of Bhomra Land port Under ACCESS MPA Program
Description of Sample	AAQ_03 (26.669707°N, 88.951576°E)
Sampling Location	Lakshmidari Bazar Area-West side
Sample Collector	Collected by DSCL Personnel
Sampling Date	21 January 2022

Test Result of Ambient Air Quality Analysis

	1	AAQ_03				
Parameter	Unit	Lakshmidari Bazar Area-West side	Bangladesh Standard**	Project Standards (DWSNIP)***	Duration (hours)	Method of Analysis
č		26.669707 ³ N, 88.951576 ⁶ E				
PM _{2.5}	µg/m ⁸	43.77	65	25	24	AEROQUAL Series 500 Particulate
PM ₁₀	µg/m³	88.94	150	50	24	matter monitors Gravimetric
3O ₂ .	µg/m³	35.73	365	20	24	AEROQUAL Series 500 SO _x monitor
NO _x	µg/m³	39.43	100	200	Annual	AEROQUAL Series 500 NO _x monitor
CO*	ppm	<1	10	8	8	CO meter
O ₂	µg/m³	38.75	157	100	8	AEROQUAL Series 500 O ₃ monitor
voc	ppm	32.71	NYS	NYS	8	AEROQUAL Series 500 VOC monitor
Weather Condition		Cloudy	3 # 07	-		*

DSCL Environmental Laboratory, January 2022

*CO concentrations and standards are 8-jourly only.

Location	Sample Site Description
Near Sub-Director's Office (AAQ_03)	 ➢ Vehicle movement high ➢ People movement low ➢ Visible dust particle high

Test Performed By:
Pinon Nath
Jr. Environmental Specialist



Checked By: Saiful Islam Imran Deputy Manager



^{**}The Bangladesh National Ambient Air Quality Standards have been taken from the Environmental Conservation Rules, 1997 which was amended on 19th July 2005 vide S.R.O. No. 220-Law/2005



Multidisciplinary Development Consultants

DSCL Environmental Laboratory

Name of the Project	ESIA Study for the Development of Bhomra Land port Under ACCESS MPA Program
Description of Sample	AAQ_04 (26.668011°N, 88.956165°E)
Sampling Location	Near C&F Agent Association
Sample Collector	Collected by DSCL Personnel
Sampling Date	23 January 2022

Test Result of Ambient Air Quality Analysis

		AAQ 04				The Part of	
Parameter	Unit	Near C&F Agent Association	Bangladesh Standard**	Project Standards (DWSNIP)***	Duration (hours)	Method of Analysis	
ű		28.668011 ⁵ N 88.956165"E					
PM _{2,6}	µg/m³	35.41	65	25	24	AEROQUAL Series 500 Particulate	
PM ₁₀	µg/m³	73.73	150	50	24	matter monitors Gravimetric	
SO ₂ .	µg/m³	41.55	365	20	24	AEROQUAL Series	
NO.	µg/m³	43.66	100	200	Annual	AEROQUAL Series 500 NO _x monitor	
co.	ppm	<1	10	8	8	CO meter	
0,	µg/m³	36.73	157	100	8	AEROQUAL Series 500 O ₃ monitor	
voc	ppm	41.52	NYS	NYS	8	AEROQUAL Series 500 VOC monitor	
Weather Condition		Cloudy	8.5		-	-	

*CO concentrations and standards are 8-jourly only.

Location	Sample Site Description
Near C&F Agent Association (AAQ_04)	 Vehicle movement high People movement low Visible dust particle high

Test Performed By: **Pinon Nath** Jr. Environmental Specialist



Checked By: Saiful Islam Imran Deputy Manager



DSCL Environmental Laboratory, January 2022
**The Bangladesh National Ambient Air Quality Standards have been taken from the Environmental Conservation Rules, 1997 which was amended on 19th July 2005 vide S.R.O. No. 220-Law/2005



Multidisciplinary Development Consultants

DSCL Environmental Laboratory

Name of the Project	ESIA Study for the Development of Bhomra Land port Under ACCESS MPA Program
Description of Sample	AAQ_05 (26.670193°N, 88.955699°E)
Sampling Location	Lakshmidari bazar-East side
Sample Collector	Collected by DSCL Personnel
Sampling Date	21 January 2022

Test Result of Ambient Air Quality Analysis

		AAQ_05		150 NEW TY			
Parameter	Unit	Lakshmidari bazar- East side	Bangladesh Standard**	Project Standards (DWSNIP)***	Duration (hours)	Method of Analysis	
ä		26.670193°N 88.955699°E					
PM _{2.5}	µg/m³	35.37	65	25	24	AEROQUAL Series 500 Particulate	
PM ₁₃	µg/m³	70.77	4000 DE 1000 D		matter monitors Gravimetric		
SO ₂ ·	µg/m³	29.39	365	20	24	AEROQUAL Series 500 SO _x monitor	
NO,	µg/m³	36.33	100	200	Annual	AEROQUAL Series 500 NO _x monitor	
co.	ppm	<1	10	8	8	CO meter	
O ₃	µg/m³	37.44	157	100	8	AEROQUAL Series 500 O ₃ manitor	
voc	ppm	44.81	NYS	NYS	8	AEROQUAL Series 500 VOC monitor	
Weather Condition		Sunny	3	74	25	2 1	

DSCL Environmental Laboratory, January 2022

*CO concentrations and standards are 8-jourly only.

Location	Sample Site Description
Lakshmidari bazar-East side (AAQ_05)	 ➤ Vehicle movement low ➤ People movement low ➤ Visible dust particle high

Test Performed By:
Pinon Nath
Jr. Environmental Specialist



Checked By: Saiful Islam Imran Deputy Manager



^{**}The Bangladesh National Ambient Air Quality Standards have been taken from the Environmental Conservation Rules, 1997 which was amended on 19th July 2005 vide S.R.O. No. 220-law/2005



Multidisciplinary Development Consultants

DSCL Environmental Laboratory

Name of the Project	ESIA Study for the Development of Bhomra Land port Under ACCESS MPA Program
Description of Sample	Noise Level Measurement
Sampling Location	Near Sub-Director's Office
Sample Collector	Collected by DSCL Personnel
Sampling Date	20 January 2022 to 26 January 2022

Noise Level Analysis

	1	COUNTY OF		Day T	ime	Naise	Night Time		Noise Level (dBA) (LAeq)
Sample ID	Sample Location	The state of the s	Start	End	Level (dBA) (EAeq)	Start	End		
NM_01	Beside BGB Camp	22.688936°N 88.953248°E	Commercial	11:00 am	12:00 pm	59.2	09:45 pm	10:45° pm	48.78
NM_02	Near Sub- Director's Office	22.669078°N 88.958541°E	Commercial	10:40 am	11:40 am	55.9	10:20 Pm	11:20 Pm	48.80
NM_03	Lakshmidari Bazar Area- West side	22.669707°N 88.951570°E	Residential	10:57 am	11:57 am	51.2	09:10 Pm	10:10 Pm	40.15
NM_04	Infront of 2nd gate of Land port	22.669076°N 88.950726°E	Commercial	01:16 pm	02:16 pm	62.3	10:15 pm	11:15 pm	41.02
NM_05	Near C&F Agent Association	22.668011°N 88.956165°E	Commercial	10:05 am	11:05 am	50.3	10:08 pm	11:08 pm	47.6
NM_06	Lakshmidari bazar-East side	22.670193"N 88.955699°E	Residential	09:50 am	10:50 am	46.3	09:15 Pm	10:15 Pm	39.5
NM_07	Lakshmidari Middle	22.670162*N 88.954514°E	Residential	11:15 am	12:15 pm	48.1	10:20 Pm	11:20 Pm	35.1
NM_08	Bhomra Purba Para	22.667680°N 88.958818°E	Residential	10:05 am	11:05 am	53.5	09:03 Pm	10:03 Pm	37.5
NM_09	Infront of Near C&F Agent Association	22.668764°N 88.954891°E	Commercial	11:20 am	12:20 pm	60.7	09:14 Pm	10:14 Pm	50.1
NM_10	BGB Checkpost	22.669308°N 88.947779°E	Mixed Area	10:10 am	11:10 am	56.5	09:15 pm	10:15 pm	45.4

- Land use category is based on the classification provided in the Noise Pollution Control Rules (2006)
- Shaded cell indicates noise levels in excess of Noise Pollution Control Rules ambient noise limits for a given land use area The sound level standards for commercial area are 70 at day and 60 at night.
- The sound level standards for residential area are 55 at day and 45 at night.
- Noise Level is the average noise recorded over the duration of the monitoring period

Abbreviation: NM- Noise Measurement; dB- decibel; NGF- Narsindi Gas Field; TGF – Titas Gas Field





Multidisciplinary Development Consultants

Location	Sample Site Description
NM_01 Beside BGB Camp	 ➤ Traffic volume high ➤ People movement high ➤ Near truck parking area
NM_02 Near Sub-Director's Office	 ➢ Traffic volume moderate ➢ People movement low ➢ Commercial area
NM_03 _akshmidari Bazar Area-West side	➤ Traffic volume low
NM_04 nfront of 2nd gate of Land port	 ➢ Vehicle movement high ➢ People movement high ➢ Commercial area
NM_05 Near C&F Agent Association	 ➤ Traffic volume low ➤ People movement low
NM_06 Lakshmidari bazar-East side	 ➤ Traffic volume low ➤ People movement low ➤ Residential area
NM_07 Lakshmidari Middle	 ➢ Traffic volume low ➢ People movement low ➢ Residential area
NM_08 Bhomra Purba Para	 Traffic volume moderate People movement moderate Residential area
NM_09 Infront of Near C&F Agent Association	 People movement high in the roadside area. Traffic volume high Commercial area
NM_10 BGB Checkpost	Traffic volume high People movement moderate Mixed area

Test Performed By: Bappy Rahman Office Engineer



Checked By: Saiful Islam Imran Deputy Manager





Multidisciplinary Development Consultants

DSCL Environmental Laboratory

Name of the Project	ESIA Study for the Development of Bhomra Land port Under ACCESS MPA Program
Description of Sample	Surface water quality
Sample Collector	Collected by DSCL Personnel
Sampling Date	21 January 2022

Surface water quality Analysis (Onsite)

Parameters	Unit	SW_01 22.668807 N, 83.958930'6 Pond Water, Bhomra Purba Para	SW_02 22.570770°N, 88.951664°E Pond Water, Lakshmidari village	5W_03 22.670309°N, 88.954888°E Pond Water, Lakshmidari village (Last side)	Standards for Inland Surface Water** (best fishing practice)	Analysis Method							
							pH*	-	8.98	8.18	8.4	6.5-8.5	Multimeter
							Temperature	°C	21.9	22.6	22.2	20-30	Multimeter
Electricity Conductivity	μs/cm	14.44	14.21	14.38	NYS	Multimeter							
Salinity		8.5	8.36	8.37		Multimeter							
Disolved Oxygen (DD)	mg/l	3.4	8.2	7.5	5 or more	DO Meter							
Total Dissolved Solids (TDS)*	mg/l	9.50	9.36	9.45	NYS	Multimeter							
Oxidation- Reduction Potential (ORP)	mg/l	- 132.5	-141.4	-100.9	NYS	Multimeter							

Note:

** The standard for inland surface water have been taken from the Environmental conservation rules, 1997 which was amended on 19 July 2005 S.R.O. No. 220-Law/2005.

NYS: Not Yet Standardized

Test Performed By: **Pinon Nath** Jr. Environmental Specialist



Checked By: Salful Islam Imran **Deputy Manager**





Multidisciplinary Development Consultants

DSCL Environmental Laboratory

Name of the Project	ESIA Study for the Development of Bhomra Land port Under ACCESS MPA Program		
Description of Sample	Ground water quality		
Sample Collector	Collected by DSCL Personnel		
Sampling Date	21 January 2022		

Ground water quality Analysis (Onsite)

Parameters	Unit	GW_01 22.669057*N, 88.958888*E Tube well Water Bhomra Purba Para Established 2019 Depth: 50 Feet	GW_02 22.6693891N 88.9509921E Tubo well Water Lakshmidari Bezar Established 2004 Depth: 600 Foot	GW_03 22.665629*N 88.953934*E Tube well Water Near BGB Camp Fstablished 2017 Depth: 150 Feet	Standards for Ground Water**	Analysis Methad							
							рН* -	57.	7.22	7.44	8.65	6.5-8.5	Multimeter
							Temperature	* Celsius	22.5	24.8	26.5	20-30	Multimeter
							Electricity Conductivity		14.23	13.6	365	NYS	Multimeter
							Salinity		8.37	7.99	174		Multimeter
							Total Dissolved Solids (TDS)*	mg/l	9.38	8.98	230	1000	Multimeter
Oxidation- Reduction Potential (ORP)	mg/l	48	-50.2	-84.2		Multimeter							

Note:
** The standard for inland surface water have been taken from the Environmental conservation rules, 1997 which was amended on 19 July 2005 S.R.O. No. 220-Law/2005.

NYS: Not Yet Standardized

Test Performed By: **Bappy Rahman** Office Engineer



Checked By: Saiful Islam Imran Deputy Manager





TEST REPORT NO: Feb.15,2022 1001455686

UL ORDER NO: 14206486

> 1 of 5 Page:

DEVELOPMENT SOLUTIONS CONSULTANT LIMITED Applicant: Test Date: Feb.5 - 15,2022

HOUSE-734, 1-A, ROAD-10, AVENUE-4, DOHS MIRPUR, Address:

DHAKA-1216, BANGLADESH

Contact Person : MD. MASHIUR RAHMAN

Sample Description: SOIL SAMPLES Testing Protocol:

Project Name: ESIA Study for the Development of Bhomra Land Port under BBIN MPA Program

Sample ID: BHOM_SL_01, BHOM_SL_02, BHOM_SL_03

Soil Samples from the site

Sample Information:

Sample ID	Description	Equivalent Code / Color
001	SOIL SAMPLE	BHOM_SL_01
002	SOIL SAMPLE	BHOM_SL_02
003	SOIL SAMPLE	BHOM_SL_03

For and on behalf of UL VS Bangladesh Ltd

Md. Nur Alam - Lab Technical & Operations Manager

This letter / report / continues shall not be reproduced (except in MI version) without the written approved of the U.S. Company: ('U.S.')

LETTERS / REPORTS / CERTIFICATES Letters / Reports / Certificates of U.S. are leaved for the enclusive use of the Customer to whom they are addressed. No quotation from reports / certificates and use permitted except by U.S. a separate without subtractation. Letters (reports / certificates apply and be specific materials as products or processes letted, strain-related and were not recessed by the question of the products or surface materials and reports of the question of U.S. due to the select / questions from their characteristication experimentalises with regard to the question of
UL VS Bangladesh Ltd



TEST REPORT NO: 1001455686 Feb.15,2022

UL ORDER NO: 14206486

> 2 of 5 Page:

TEST	Sample ID				
	001	002	003		
pH Value	NC	NC	NC		
Sulphide (SO ₄)	NC	NC	NC		
Nitrate (NO:)	NC	NC	NC		
Total Iron (Fe)	NC	NC	NC		
Total Manganese(Mn)	NC	NC	NC		
Total Lead (Pb)	NC	NC	NC		
Total Zinc (Zn)	NC	NC	NC		
Total Potassium (K)	NC	NC	NC		

Note: P = Pass ; F = Fall ; NC = No Comment ; NA = Not Applicable ; " = test result(s) will be added later

This letter / report / contitions what not be reproduced (except in MI version) without the written approved of the U.S. Company: ('U.S.')

LETTERS / REPORTS / CERTIFICATES Letters / Reports / Certificates of U.S. are leased for the enclusive use of the Customer to whom they are addressed. No quotation from reports / certificates or use name is permitted except by U.S. a sprease within subprotection. Latters / reports / certificates apply only to the specific meterials, products or processes tested, ascentral or surregard and we not necessarily the questions of the certificate or processes. Reports / Certificates of U.S. do not interest eather a pulpher from the contraction or processes. Reports / Certificates or U.S. do not interest eather / pulpher from the contraction of the support of the processes of the proposal or to be used or processes or use of the proposal or desired proposal or to start or processes or use of the proposal or desired processes or processes or use of the processes of the

UL VS Bangladesh Ltd



TEST REPORT NO: 1001455686 Feb.15,2022

UL ORDER NO: 14206486

> 3 of 5 Page:

(01) pH Value

Test Method: With reference USEPA 9045 D

Sample ID	Ref. Sample ID	Result	Requirement	Comment
001	BHOM_SL_01	8.2	-	NC
002	BHOM_SL_02	8.2		NC
003	BHOM_SL_03	7.8		NC

(02) Sulphate (SO₄)

Test Method: Analysis by Photometric Method

Sample ID	Ref. Sample ID	Detection limit, mg/kg	Result, mg/kg	Requirement, mg/kg	Comment
001	BHOM_SL_01	10	1171	- 4	NC
002	BHOM_SL_02	10	597	-	NC
003	BHOM_SL_03	10	748	20 0	NC

Nitrate (NO₃)

Test Method: With reference APHA/SM 4500N-C

Sample ID	Ref. Sample ID	Detection limit, mg/kg	Result, mg/kg	Requirement, mg/kg	Comment
001	BHOM_SL_01	5	<5	12	NC
002	BHOM_SL_02	5	<5	65	NC
003	BHOM_SL_03	5	<5	-	NC

Total Iron (Fe)

Test Method: Acid Digestion with ICP analysis

Sample ID	Ref. Sample ID	Substance name	CAS No.	Detection limit, mg/kg	Result, mg/kg	Requirement, mg/kg	Comment
001	BHOM_SL_01	Iron (Fe)	7439-89-6	10	28819	-	NC
002	BHOM_SL_02	Iron (Fe)	7439-89-6	10	24076	1 2	NC
003	BHOM_SL_03	Iron (Fe)	7439-89-6	10	31849		NC

UL VS Bangladesh Ltd



TEST REPORT NO: 1001455686 Feb.15,2022

UL ORDER NO: 14206486

> 4 of 5 Page:

(05) Total Manganese(Mn)

Test Method: Acid Digestion with ICP analysis

Sample ID	Ref. Sample ID	Substance name	CAS No.	Detection limit, mg/kg	Result, mg/kg	Requirement, mg/kg	Comment
001	BHOM_SL_01	Manganese (Mn)	7439-96-5	10	360		NC
002	BHOM_SL_02	Manganese (Mn)	7439-96-5	10	342	-	NC
003	BHOM_SL_03	Manganese (Mn)	7439-96-5	10	384	-	NC

(06) Total Lead (Pb)

Test Method: Acid Digestion with ICP analysis

Sample ID	Ref. Sample ID	Substance name	CAS No.	Detection limit, mg/kg	Result, mg/kg	Requirement, mg/kg	Comment
001	BHOM_SL_01	Lead (Pb)	7439-92-1	5	10		NC
002	BHOM_SL_02	Lead (Pb)	7439-92-1	5	10	12	NC
003	BHOM_SL_03	Lead (Pb)	7439-92-1	5	12	S S	NC

(07) Total Zinc (Zn)

Test Method: Acid Digestion with ICP analysis

Sample ID	Ref. Sample ID	Substance name	CAS No.	Detection limit, mg/kg	Result, mg/kg	Requirement, mg/kg	Comment
001	BHOM_SL_01	Zinc (Zn)	7440-66-6	10	52	· .	NC
002	BHOM_SL_02	Zinc (Zn)	7440-66-6	10	54		NC
003	BHOM_SL_03	Zinc (Zn)	7440-66-6	10	69		NC

(08) Total Potassium (K)

Test Method: Acid Digestion with ICP analysis

Sample ID	Ref. Sample ID	Substance name	CAS No.	Detection limit, mg/kg	Result, mg/kg	Requirement, mg/kg	Comment
001	BHOM_SL_01	Potassium (K)	7440-09-7	10	3051		NC
002	BHOM_SL_02	Potassium (K)	7440-09-7	10	3996	6	NC
003	BHOM_SL_03	Potassium (K)	7440-09-7	10	6189	-	NC

LETTERS / REPORTS / CERTIFICATES Letters / Reports / Certificates of U.C. are leased for the enducive use of the Customer to who name is parentled except by U.C. a express within subcritation. Letters / reports / certificates again; intrly to the specific materials, product file qualities of appeared; interfaced or striffer enductates, product or or processes. People / Certification of U.C. do not the general goods to delivery one do they projudios the Customers (apply to certificates) and product of the companions for any appeared another I isolating of the Customers of the Customers (apply to certificate) and advantage of a state of the Customers (applicated of the companions of the Customers (applicated of the companions of the Customers (applicated of the companions) and the customers (applicated of the contract of the companions of the customers (applicated of the contract of the companions).

UL VS Bangladesh Ltd



TEST REPORT NO: 1001455686 Feb.15,2022 UL ORDER NO: 14206486

> 5 of 5 Page:



***** End of Report *****

UL VS Bangladesh Ltd



TEST REPORT NO: Jan.31,2022 1001445332

UL ORDER NO: 14192980

> 1 of 6 Page:

DEVELOPMENT SOLUTIONS CONSULTANT LIMITED Applicant: Test Date : Jan.25 -31, 2022

HOUSE-734, 1-A, ROAD-10, AVENUE-4, DOHS MIRPUR,

DHAKA-1216, BANGLADESH

Contact Person : MD. MASHIUR RAHMAN

Sample Description: SURFACE WATER Testing Protocol: Self-Reference

ESIA Study for the Development of Bhomra Land Port under BBIN MPA Program

Sample ID: BHOM_SW_01, BHOM_SW_02, BHOM_SW_03

Source: Surface Water Samples from the site

Address:

Sample ID	Description	Equivalent Code / Color	
001	SURFACE WATER SAMPLE	BHOM_SW_01	
002	SURFACE WATER SAMPLE	BHOM_SW_02	
003	SURFACE WATER SAMPLE	BHOM_SW_03	

For and on behalf of UL VS Bangladesh Ltd

Md. Nur Alam - Lab Technical & Operations Manager

This letter / report / continues shall not be reproduced recognition followed the written approval of the UL Company. ("UL")

LETTERS / REPORTS / CERTIFICATES. Letters / Reports / Certificates of U.K. are loaved for the enclusive use of the Customer to whom they are actinessed. No quotellon from regords / certificates or use of the U.L.s reviews settlen submirished. Letters / reports / certificates of U.K. are leaved for reports / certificates or processes letters (appendix for reports / certificates or processes letters). In the case of the case of the case of the case of U.K. do not always a processes. Reports / Certificates of U.K. do not always / appendix for the case of the beauty / appendix of the case of U.K. do not always / appendix or the case of th

UL VS Bangladesh Ltd



UL ORDER NO: 14192980

> 2 of 6 Page:

TEST	Sample ID				
	001	002	003		
Total Suspended Solid (TSS)	NC	NC	NC		
Chemical Oxygen Demand (COD)	NC	NC	NC		
Biological Oxygen Demand (BOD) (5-day)	NC	NC	NC		
Phosphate (PO4)	NC	NC	NC		
Turbidity	NC	NC	NC		
Oll & Grease	NC	NC	NC		
Chloride (CI)	NC	NC	NC		
Sulphate (SO ₄)	NC	NC	NC		
Total Iron (Fe)	NC	NC	NC		

Note: P = Pass ; F = Fall ; NC = No Comment ; NA = Not Applicable ; " = test result(s) will be added later

This letter / yearst / contitionis what not be reproduced (except in NAI version) without the written approved of the U.S. Company: ('U.A.')

LETTERS / RESOURTS / CERTIFICATES. Letters / Reports / Certificates of U.K. are leased for the customer to whoth they are addressed. No quotation from regards / certificates or use of the U.K. are leased for the period of the

UL VS Bangladesh Ltd



UL ORDER NO: 14192980

> 3 of 6 Page:

(01) Total Suspended Solid (TSS)

Test Method: With reference APHA/SM 2540D

Sample ID	Ref. Sample ID	Detection limit, mg/L	Result, mg/L	Requirement, mg/L	Comment
001	BHOM_SW_01	5	59	2	NC
002	BHOM_SW_02	5	308	<u>s</u>	NC
003	BHOM_SW_03	5	73	-	NC

(02) Chemical Oxygen Demand (COD)

Test Method: With reference APHA/SM 5220D

Sample ID	Ref. Sample ID	Detection limit, mg/L	Result, mg/L	Requirement, mg/L	Comment
001	BHOM_SW_01	5	42		NC
002	BHOM_SW_02	5	77		NC
003	BHOM_SW_03	5	52	26	NC

(03) Biological Oxygen Demand (BOD) (5-day)

Test Method: With reference APHA/SM 5210B

Sample ID	Ref. Sample ID	Detection limit, mg/L	Result, mg/L	Requirement, mg/L	Comment
001	BHOM_SW_01	2	11	8	NC
002	BHOM_SW_02	2	14		NC
003	BHOM_SW_03	2	13	- 2	NC

(04) Phosphate (PO₄)

Test Method: Analysis by Photometric Method

Sample ID	Ref. Sample ID	Detection limit, mg/L	Result, mg/L	Requirement, mg/L	Comment
001	BHOM_SW_01	0.1	0.43	-	NC
002	BHOM_SW_02	0.1	0.22		NC
003	BHOM_SW_03	0.1	0.39	*	NC

errors frey are addressed. No quotation from regards / certificates or use places or processes feeled, assembled or surveyed and see not increased a popular from their contractable approximations with regards to the quality / sp. for higher defects not detected during LCs is notice in apparetime or healing or passe hierod. (a) for any loss of profit, businesses, contracts, reserves a post in respect of the apentic Workses.

UL VS Bangladesh Ltd



UL ORDER NO: 14192980

> 4 of 6 Page:

Turbidity

Test Method: With reference Nephelometric

Sample ID	Ref. Sample ID	Detection limit, NTU	Result, NTU	Requirement, NTU	Comment
001	BHOM_SW_01	5	6.18	-	NC
002	BHOM_SW_02	5	25.1	3	NC
003	BHOM_SW_03	5	49.5		NC

(06) Oil & Grease

Test Method: With reference USEPA 1664

Sample ID	Ref. Sample ID	Detection limit, mg/L	Result, mg/L	Requirement, mg/L	Comment
001	BHOM_SW_01	0.5	<0.5		NC
002	BHOM_SW_02	0.5	<0.5	-	NC
003	BHOM_SW_03	0.5	< 0.5	- 4	NC

(07) Chloride (CI)

Test Method: Analysis by Titrimetric Method

Sample ID	Ref. Sample ID	Detection limit, mg/L	Result, mg/L	Requirement, mg/L	Comment
001	BHOM_SW_01	10	15.0		NC
002	BHOM_SW_02	10	12.5		NC
003	BHOM_SW_03	10	12.5	*	NC

Sulphate (SO₄)

Test Method: Analysis by Photometric Method

Sample ID	Ref. Sample ID	Detection limit, mg/L	Result, mg/L	Requirement, mg/L	Comment
001	BHOM_SW_01	10	22		NC
002	BHOM_SW_02	10	24		NC
003	BHOM_SW_03	10	45	-	NC

This letter / report / continues shall not be reproduced issuapt in MI version bettern the writer approval of the UL Company. ("LL")

ITERS / REPORTS / CENTIFICATES. Letters / Reports / Certification of U.S. are instant for the exclusive use of the Customer to ehorn they are addressed. No quotalism from regions / certification or use ris is percificated except by U.S. segresses either subtractable. Instantial completed of the content of

UL VS Bangladesh Ltd



UL ORDER NO: 14192980

> 5 of 6 Page:

(09) Total Iron (Fe)

Test Method: Acid Digestion with ICP analysis

Sample ID	Ref. Sample ID	Substance name	CAS No.	Detection limit, mg/L	Result, mg/L	Requirement, mg/L	Comment
001	BHOM_SW_01	Iron (Fe)	7439-89-6	0.5	0.32		NC
002	BHOM_SW_02	Iron (Fe)	7439-89-6	0.5	5.3	0	NC
003	BHOM_SW_03	Iron (Fe)	7439-89-6	0.5	2.6	-	NC

LETTERS / REPORTS / CERTIFICATES. Latiers / Reports / Certificates of UL. are located to the continue use of the Castorner to effect they are activeness. No quotellion from regards / certificates or use of the UL's name is permitted except by UL's represent within subhorization. Latiens' reports / certificates of by the superfix for instantial, predicts or processes feated, assembled or surveyed and we not recommend for surveyed and we not required for appearance of the subtiness of appearance and the processes of the surveyed and the subtiness of certificates of UL do not releave select a supplier force feated and expenses the surveyed and the subtiness of certificates with regard to the survey of the surveyed or or do they proclade the Counterwark right to internal appearance and the telescope of the celesced under celescent or deleted or deleted and celescent or deleted or survey. It is reduced in regarders on releasing or sulf. The liability of UL to the Counterwar for certificate or subtiness or surveyed or processes. The survey survey or surveyed or survey survey or surveyed or s

UL VS Bangladesh Ltd



TEST REPORT NO: 1001445332 Jan.31,2022 UL ORDER NO: 14192980

> 5 of 5 Page:



***** End of Report *****

UL VS Bangladesh Ltd



TEST REPORT NO: Feb.1,2022 1001445361

UL ORDER NO: 14192987

> Page: 1 of 6

DEVELOPMENT SOLUTIONS CONSULTANT LIMITED Applicant: Test Date: Jan.25 - Feb.1,2022

HOUSE-734, 1-A, ROAD-10, AVENUE-4, DOHS MIRPUR, Address:

DHAKA-1216, BANGLADESH

Contact Person : MD. MASHIUR RAHMAN

Sample Description: GROUNDWATER Testing Protocol: Self-Reference

ESIA Study for the Development of Bhomra Land Port under BBIN MPA Program Project Name:

BHOM_GW_01, BHOM_GW_02, BHOM_GW_03 Sample ID:

Groundwater Samples from the site

Sample Information:

Sample ID	Description	Equivalent Code / Color
001	GROUNDWATER SAMPLE	BHOM_GW_01
002	GROUNDWATER SAMPLE	BHOM_GW_02
003	GROUNDWATER SAMPLE	BHOM_GW_03

UL VS Bangladesh Ltd

Md. Nur Alam - Lab Technical & Operations Manager

This letter / yearst / contitionis what not be reproduced (except in MI version) without the written approved of the U.S. Company: ('U.C.')

LETTERS / REPORTS / CERTIFICATES. Letters / Reports / Certificates of U.K. are issued for the enclusive use of the Customer to whom they are addressed. No opcolation from reports / certificates or use of the U.L.s reviews a settern submirished. Lettern / reports / certificates and provided for expected for the specific metalatis, products or processes tested, accurrenced or surrenced and are not necessarily indicates of the question for expected for the processes. Reports / Certificates of U.K. do not always / appearable from the characterizated responsibilities with respect to the beauthy / appearable for the Continents of the Continents of the Continents of the Continents of the beauthy / appearable or the Continents of the Continents of the Continents of the specific or indicates of the Continents of the Con

UL VS Bangladesh Ltd



TEST REPORT NO: 1001445361 Feb.1,2022

UL ORDER NO: 14192987

> 2 of 6 Page:

TEST	Sample ID				
	001	002	003		
Chloride (CI)	NC	NC	NC		
Phosphate (PO ₄)	NC	NC	NC		
Nitrate (NO:)	NC	NC	NC		
Color	NC	NC	NC		
Odor	NC	NC	NC		
Total Coliform (TC) +	NC	NC	NC		
Faecal Coliform (FC) +	NC	NC	NC		
Total Arsenic (As)	NC	NC	NC		
Total Iron (Fe)	NC	NC	NC		

P = Pass ; F = Fall ; NC = No Comment ; NA = Not Applicable ; ** = test result(s) will be added later

This letter / yearst / contitionis what not be reproduced (except in MI version) without the written approved of the U.S. Company: ('U.C.')

LETTERS / REPORTS / CERTIFICATES. Letters / Reports / Certificates of UL. are issued for the enclusive use of the Culturer to effect they are addressed. No quotellion from regions / perficules or use of the UL's name is permitted except by UL's repress within subhorization. Letters / reports / certificates of uniform supply into the specific materials, predicts or processes tested, assembled or submitted or are supply of the specific or application or application or application or application or specific or substitution o

UL VS Bangladesh Ltd

Marked test was subcontracted to an ISO 17025 accredited laboratory.



TEST REPORT NO: 1001445361 Feb.1,2022

UL ORDER NO: 14192987

> 3 of 6 Page:

(01) Chloride (CI)

Test Method: Analysis by Titrimetric Method

Sample ID	Ref. Sample ID	Detection limit, mg/L	Result, mg/L	Requirement, mg/L	Comment
001	BHOM_GW_01	10	30	2	NC
002	BHOM_GW_02	10	25		NC
003	BHOM_GW_03	10	25		NC

(02) Phosphate (PO₄)

Test Method: Analysis by Photometric Method

Sample ID	Ref. Sample ID	Detection limit, mg/L	Result, mg/L	Requirement, mg/L	Comment
001	BHOM_GW_01	0.1	<0.1	9	NC
002	BHOM_GW_02	0.1	<0.1		NC
003	BHOM_GW_03	0.1	<0.1	-	NC

(03) Nitrate (NO₃)

Test Method: With reference APHA/SM 4500N-C

Sample ID	Ref. Sample ID	Detection limit, mg/L	Result, mg/L	Requirement, mg/L	Comment
001	BHOM_GW_01	5	<5	-	NC
002	BHOM_GW_02	5	<5	2	NC
003	BHOM_GW_03	5	<5	-	NC

(04) Color

Test Method: With reference ISO 7887 Method B

Sample ID	Ref. Sample ID	Detection limit (Hazen, Pt/Co Unit)	Result, (Hazen, Pt/Co Unit)	Requirement, (Hazen, Pt/Co Unit)	Comment
001	BHOM_GW_01	5	<5	-	NC
002	BHOM_GW_02	5	<5	¥	NC
003	BHOM_GW_03	5	<5	. 2	NC

LETTERS / REPORTS / CERTIFICATES. Lefters / Reports / Certificates of U.S. are leased for the enclusive use of the Customer to effort they are addressed. No quotelium from regords / certificates or use of the U.S. services are settlem submitted for any processed for the expectation of the processed for the expectation of the expectati

UL VS Bangladesh Ltd



UL ORDER NO: 14192980

> 4 of 6 Page:

(05) Turbidity

Test Method: With reference Nephelometric

Sample ID	Ref. Sample ID	Detection limit, NTU	Result, NTU	Requirement, NTU	Comment
001	BHOM_SW_01	5	6.18	-	NC
002	BHOM_SW_02	5	25.1	3	NC
003	BHOM_SW_03	5	49.5		NC

(06) Oil & Grease

Test Method: With reference USEPA 1664

Sample ID	Ref. Sample ID	Detection limit, mg/L	Result, mg/L	Requirement, mg/L	Comment
001	BHOM_SW_01	0.5	<0.5		NC
002	BHOM_SW_02	0.5	<0.5	-	NC
003	BHOM_SW_03	0.5	< 0.5	- 4	NC

(07) Chloride (CI)

Test Method: Analysis by Titrimetric Method

Sample ID	Ref. Sample ID	Detection limit, mg/L	Result, mg/L	Requirement, mg/L	Comment
001	BHOM_SW_01	10	15.0		NC
002	BHOM_SW_02	10	12.5		NC
003	BHOM_SW_03	10	12.5	*	NC

Sulphate (SO₄)

Test Method: Analysis by Photometric Method

Sample ID	Ref. Sample ID	Detection limit, mg/L	Result, mg/L	Requirement, mg/L	Comment
001	BHOM_SW_01	10	22	*	NC
002	BHOM_SW_02	10	24		NC
003	BHOM_SW_03	10	45		NC

This letter / report / continues shall not be reproduced issuapt in Ad version) without the writen approval of the UL Company. ("UL")

ITERS / REPORTS / CENTIFICATES. Letters / Reports / Certification of U.S. are instant for the exclusive use of the Customer to ehorn they are addressed. No quotalism from regions / certification or use ris is percificated except by U.S. segresses either subtractable. Instantial completed of the content of

UL VS Bangladesh Ltd



TEST REPORT NO: 1001445361 Feb.1,2022

UL ORDER NO: 14192987

> 5 of 6 Page:

Total Iron (Fe)

Test Method: Acid Dinestion with ICP analysis

Sample ID	Ref. Sample ID	Substance name	CAS No.	Detection limit, mg/L	Result, mg/L	Requirement, mg/L	Comment
001	BHOM_GW_01	Iron (Fe)	7439-89-6	0.5	<0.5	× 18	NC
002	BHOM_GW_02	Iron (Fe)	7439-89-6	0.5	<0.5	0	NC
003	BHOM_GW_03	Iron (Fe)	7439-89-6	0.5	0.5	6	NC

This letter / yearst / contitionis what not be reproduced (except in MI version) without the written approved of the U.S. Company: ('U.C.')

LETTERS / REPORTS / CERTIFICATES Letters / Reports / Certification of U.K. are issued for the enclusive use of the Customer to whom they are addressed. No puctotion from regards / certification or use of the U.K. represents the state of the customer to whom they are addressed. In puctotion from regards / certification or use of the U.K. are issued for the state of th

UL VS Bangladesh Ltd



TEST REPORT NO: 1001445361 Feb.1,2022
UL ORDER NO: 14192987

Page: 6 of 6



***** End of Report *****

This letter / report / continues shall not be reproduced (except to MI version) without the written approval of the U.S. Company: (U.S.)

LETTERS / PESCRITS / CERTIFICATES Letters / Reports / Certification of U.S. are issued for the enclusive use of the Customer to whosh twy are addressed, No specialist from reports of certification or use of the U.S. are insued for the specialist county by U.S. be special to the processor of the customer or permission of the processor of the customer or processor is special and customer or are represented to the processor of the

UL VS Bangladesh Ltd

Annex E: Summary of FGD and List of Attendees

a) Benapole Land Port

Issues discussed	Participants, Opinion, comments and suggestions
The general	Port Labor Union: They said that they knew about some projects but were
perception about the	unable to confirm whether it was ACCESS MPA or any other project. According
project	to their information, plans are being developed to more than double the size of
,	the present land port, with an additional 85 feet wide land along the parking road
	suggested for road development. There have already been 25 acres acquired for
	the chassis terminal, and a second letter of acquisition is in the process of being
	issued for additional 16 acres located to the south (Gatipara)
	Community elite persons: Participants in the discussion stated that they had not
	heard of such a project, but that a team from the Asian Development Bank (ADB)
	had come to this port to conduct a survey roughly 5/6 years ago. Some
	representatives from the Ministry of Trade and Commerce had visited to conduct
	interviews with the local people about port development and land acquisition.
	Female: They are not aware of the ACCESS MPA project, but they have heard
	from various sources that roadside land worth 65 feet in width will be acquired
	for the purpose of road extension. They want the government to take over the entire area, rather than just a few specific areas. As a result, they will be freed from
	their miserable existence.
	Male: There is a rumor spreading that the port road will be upgraded to a 6-lane
	thoroughfare. According to reports, the port will also acquire land from terminal
	gate no. 9 to Chassis Terminal for the purpose of expanding the existing port
	road. Furthermore, we are unaware of the specifics.
Advantages and	Community elite persons: They believe that any port development project is a
Disadvantages (Who	boon to the inhabitants of Benapole Land Port. Locals, on the other hand, will
will directly be	benefit if there is transparency and accountability in this type of development
affected	project. They claimed that the area on the south side of the scanning machine is
directly/indirectly)	near to the acid shed / TTI, and a boundary wall on the side of the road had made
	the residents' 'horrendous. They claimed that if the area is considered for
	acquisition, their suffering would be alleviated. Many problems, they believe, will
	arise if there is insufficient management in place throughout the project's
	construction phase.
	Female: Those of us who reside along boundary walls near terminal gate no. 9 will be benefited greatly from the project's impact. They will be relieved if this
	property is acquired in the interest of the project, and they are given the
	opportunity to live somewhere else. The families that live in this area are living
	inhumane lives along with the port walls on both sides. Furthermore, if the port
	develops, people who are directly connected to the port will benefit the most.
	Male: Residents of the Terminal para-area will be impacted in several different
	ways if their land is not included in the acquisition process. Congestion will
	worsen as more vehicles and workers will arrive during the project period.
	Increased criminal activity will arise because of such congestion. If the port is
	adequately developed, the area's source of income will increase significantly. The
	more people who visit this port, the more economic opportunities there are.
Impacts due to this	Community elite persons: The project will have no direct effect on women or
project and how safe	children. The neighborhood's sorrow will be increased further by the temporary
is the Environment	inconvenience created by the project activity nearby. However, if there are fewer
for women and	restrictions on strolling in adjacent neighborhoods, women may face harassment
children	from some of them. Female: When the initiative first gets underway it doesn't appear to be a problem.
	Female: When the initiative first gets underway, it doesn't appear to be a problem that only affects women and children. As a result, the environment in our
	neighborhood is safe for children and women. However, this location is a little
	less safe for the residents of the neighborhood who live near the port terminal's
	boundary walls. Because they are positioned directly across the street from the
	Doubled walls. Decause they are positioned directly across the street from the

Issues discussed	Participants, Opinion, comments and suggestions
	port's loading-unloading area and transport labor/port labors are constantly on the move in our neighborhood. They have reported sometimes, some of the
	Indian driver/Halper harass women.
	Male: The impact of the project will not be on women and children individually.
	The challenges that may develop because of the project's beginning are the same
	for all, women and children alike.
Incidents of	Community elite persons: There was no mention of sexual harassment, assault,
violence/torture/	or torture throughout the conversation.
sexual harassment of	Female: There have been no reports of violence or abuse against women in the
local women and	neighborhood, except for a few isolated incidents in the past.
female workers who	Male: This type of incidence has not occurred in our locality. Women are not
works in Land port.	subjected to any form of harassment.
Impact of non-local workers who will join	Labor Union: They believe that if there is any development activity in the port and locals are given employment opportunities, the people's living standards will
these project	improve in this area. Because there are no suitable public restrooms or facilities
activities and	in Benapole, workers urinate in public areas across the port area. Respondents
employment	believe that the free mobility of project related workers will jeopardize the area's
opportunities for	security and environment. There should be some strong constraints on their
Local workers to this	freedom of movement, particularly in the current Corona pandemic, where
project	spreading the virus is extremely dangerous.
	Community Elite Person: There is frequently conflict among the workers, but
	it never reaches the level of a faction. There may be a disagreement, but Labor
	leaders can work out a solution. There is, however, no considerable difference of
	opinion. This type of incident will remain quiet and steady if effective labor management is in place.
	Male: Almost all the people who work as workers in any project in the area are
	from other parts of the country. Because the tender owners hire people from their
	local community to work as laborers in such projects. Even within our own
	community, it is possible to give many workers for the project. Although some
	people previously had the option to work as laborers in the port, all the people
	who worked as construction workers were from outside the area. Most of the
	employees came from the surrounding areas of Jhenaidah, Pabna, and Sirajganj
	districts. Because of a lack of lobbying, local contractors do not have the
	opportunity to work on large-scale projects. Female : Contractors hire non-local laborers from various locations to work on
	the project. If they are not properly monetized, there is a considerable probability
	of illicit activity. Transport employees who travel to the Benapole port stay in
	hotels or inside trucks, particularly the transport workers. They dine at local Hotel
	establishments. Some people, particularly most Indian truck drivers, prepare their
	own food. The area's women never work as construction workers or in any other
	type of labor; instead, they earn a living by working in hotels and other people's
T 1 A ' ''	homes.
Land Acquisition	Female: According to the participants, if their current residence is considered for
and compensation	acquisition for the sake of the port, it would be extremely helpful for them. People in this neighborhood near terminal gate no. 9 would benefit greatly if the
	government would acquire the entire area (adjacent to the Acid shed TTI
	residence).
	Community elite persons: In 2015 a team had come from ADB to get locals
	opinion about land acquisition for a project and they mentioned that 9.56 acre
	(adjacent to the acid /TTI shed) will be acquired for road extension, but this are
	not in operation yet. Residents of this area are trapped with no way out. It was
	necessary to break the port's boundary wall to make way for their road. The area
	around these buildings experience serious vibration while heavy metals are
	unloaded. This creates monstrous sound that causes even children to wake up in
	the middle of the night. The toxic water that was washed away with the rainwater

Issues discussed	Participants, Opinion, comments and suggestions
	and brought to the area has caused skin diseases. Almost everyone requested that the government take their land into consideration for port extension. Male: They will lose land of residence and cultivation when land is acquired. The port authority has already begun the process of acquiring 16 acres of land for the port, which has been ongoing for three years. They were mostly arable lands. The value of the land in question has been determined, but no one has been compensated as of yet. People here, on the other hand, will assist the government if proper compensation is paid for the project.
Perception about	Labor Union: According to them, there is no chance of a conflict occurring
grievance resolving	between local people and the workers from other places. Even if it's a minor issue,
committee	they generally resolve it by first discussing it amongst themselves.
	Community Elite Person: They had never heard of a grievance resolution
	committee before, but they suggested that if one exists, it should include
	community leaders, labor representatives, port officials, and other stakeholders.
	Male: The port authorities are responsible for resolving any disputes that may
	emerge in the project area. Furthermore, most of the time, labor problems are
Managamant	resolved by the contractors and labor leaders themselves.
Management of construction	Labor Union: All project supplies, such as bricks, sand, cement, rods, and so on, should be enclosed. Contractors must take appropriate precautions to ensure that
resources and	these materials are properly maintained, and that frequent monitoring is
Materials	conducted to ensure that the environment is not contaminated.
	Community Elite Person: It's best if supplies and materials are kept in a
	designated area within the project area. However, they have never seen these kept
	in the proper manner during port development work.
	Male: They claim that while working on the port, various items were kept in a
	disorganized state. Keeping these objects in this manner makes it harder for individuals to move, and it also increases the risk of injury or accident. In the port, there isn't enough space. When these resources are maintained in a certain location, it is common to notice that authorities must first rent the property and then use it. Furthermore, the location where the construction is being done may not have the ability or space to store the goods. So the contractor works by scattering the goods everywhere, on the roadside, on the sidewalks. But to reduce the cost, leaving the construction materials in such a messy condition increases the suffering of the common man. Female: The women participating in the discussion did not say anything in this regard.
Impact on	Labor Union: All materials to be used in the project such as bricks, sand, cement,
Environment due to	rods etc. should be enclosed. Contractors need to take proper steps to ensure that
this project	these materials are properly maintained and there should be regular monitoring
	so that the environment cannot be polluted.
	Community Elite Person: The environment may be polluted because of improper building material management. The presence of a large amount of dust
	in the air of this land port causes respiratory problems in the surrounding community. The amount of air pollution will rise if the project authority does not develop a plan to mitigate air pollution before the project construction operations begin. Furthermore, if chemicals are not properly packaged, water pollution will be increased. Male: During rainy days, harmful chemicals wash out into the neighborhood due to a lack of drainage, causing water pollution. As a result, infrastructure as well as human health are severely hampered.
	Female: The women participating in the discussion did not say anything in this regard.

Issues discussed	Participants, Opinion, comments and suggestions
Educational	Community Elite Person: In Benapole there are 2 High School, 6 Primary
Institutions	School, 9 Madrasha, 5/6 kindergarten, 1 College.
	Male: We have no educational institution in this village. There are some
	educational institutions to go to from Benapole Bazar to Navaran.
	Female: The quality of education in Benapole is not very satisfactory. Many of
	the students here go to Jessore, Dhaka to get quality education.
Effect on ethnic	There are no ethnic group in Benapole, according to the locals.
group	
Damage of	No educational institution in the area is likely to be affected due to the project.
Educational/ religious/cultural	
institutions or	
heritage sites	
Health care	Labor Union: When asked about the availability of health services in the
	Benapole port area, the participants stated that there is no medical center in the immediate vicinity of the port. Locals must be transported to Navaran or Jessore Sadar Hospitals to get the medical support they require. People must remain on the road for an extended period of time as a result of severe traffic congestion. It
	goes without saying that the local authority is unconcerned about the medical facilities.
	Community Elite Person: They must rely on hospitals in Navaran, Jessore, or
	even Dhaka if they want to obtain medical attention. The medical facilities in this
	region are not very user-friendly, which is unfortunate. Several quacks and
	medicine shop proprietors give treatment for common maladies. In the event of
	an accident, they will have to move to Navaran or Jessore. Even in the existing
	port, there are no primary medical facilities available. Male: Except for a few quacks, there are no medical facilities in the Benapole
	area. If anyone needs medical assistance, they must travel to Navaran. Even if a worker sustains an injury while on the job, they are not provided with primary medical care in port. The sick individual must frequently remain on the road for
	an extended period to reach Navaran or Jessore, which is due to significant traffic congestion in the area. Furthermore, because of this activity, the patient's condition deteriorates further. Several accidents, including the death of a patient while a vehicle is delayed in traffic, are also brought up during their discussion.
	Female: There are only a few quacks in the neighborhood, and there is no certified doctor in the vicinity. They must travel to Navaran, Jessore, Khulna, or
	even Dhaka to receive proper medical attention. Patients have died while going
	to and from the hospital in a few instances, primarily because of the intense traffic congestion.
Child marriage and	Female: Child marriage and dowry are presently at an all-time low. In some
Dowry system	households, the practice of dowry is followed in the event of a marriage.
<i>y - y</i>	Community Elite Person: Although it is hard to say that child marriages do not
	occur in this region, it is highly unlikely that they do. However, in recent years, it
	has decreased because of increased social awareness. There is no practice of dowry
	in their community as they said. Some families, however, may be able to assist the
	boy in earning a living if the girl's family is able to do so.
	Male: Child marriage is not permitted in our region. More importantly, the
	government is currently very rigorous in this regard. There is no practice of dowry in their region. Some families, however, may be able to assist the boy in earning a
	in their region. Some families, however, may be able to assist the boy in earning a living if the girl's family is able to do so.
Communication	Community Elite Person: People from the elite of the community claim that
system	the communication system at Benapole is better than that of any other land port
	in Bangladesh. When there is a traffic gridlock, it can be a nightmare situation.
	Vehicles become immobilized for several hours or even days. If an alternative

Issues discussed	Participants, Opinion, comments and suggestions
	road cannot be constructed, the situation will deteriorate following the start of project development. Road accidents occur on a regular basis in this area. Male: They stated that their communication system is pretty good There are local buses, auto-rickshaws, Mahindras, and other modes of transportation. However, a lot of traffic jams are generated here. When huge cargo cars arrive at the port, it becomes nearly impossible to move along this stretch of road in Navaran. And because Benapole is the busiest port in the country, this horrific traffic bottleneck occurs on a nearly daily basis there. To give the impression that there is no traffic jam when senior government officials arrive, the administration or the police providing their protocol removes all vehicles from the road and keeps the road clear, allowing the senior officials to come to the port and believe there is no traffic jam. However, we ordinary citizens are subjected to horrific traffic congestion daily. A detour from the truck terminal to the scanning machine, as well as a bypass from Shikri/Kharidanga Battala to Gatipara Central Mosque, which we can take to go to Benapole Road, are both necessary. Female: Even though the roads in the Benapole port area are in decent shape, traffic congestion is a major issue in this area. We also have a lot of difficulties getting out of the community in where we live, which is a major concern for the entire community. Because there are port walls on both sides of this community. Their residence is bordered on two sides by port walls, which is shaped like the letter 'L' in English. We must utilize such a narrow road within the neighborhood that when someone dies, we have to deal with a great deal of bother in order to carry the dead body.
Labor Law	Labor Union: They have a limited understanding of labor law, which is limited to issues such as child labor, worker safety, and fair wages, among other things. They do not, however, know whether anyone has attempted anything in the past with labor Law. They even claimed that except labor union there is no one who support labors of the Benapole Port.
Labor Safety	Labor Union: There are no safeguards in place to ensure the safety of workers in the port area. There is no safety equipment in place to ensure the safety of the current port laborers currently. Even though these concerns have been mentioned numerous times, neither the contractors nor the port officials have taken them into consideration. In fact, there aren't enough bathrooms, toilets, or first aid facilities to accommodate all the laborers. Workers are exposed to different poisons that might accumulate in their bodies while working here. The workers who are exposed to these harmful compounds, on the other hand, do not have proper safety precautions in place. They believe that there should be at least one medical center for primary medical assistance in the immediate proximity of this port facility.
Livelihood of residence	Labor Union: Port employees are involved in a wide range of port-related operations. Products that are exported and imported Transportation of commodities is done through loading and unloading. Products for export and import, transportation etc. The laborers of this port who are registered with the contractor receive a pay of TK. 4,000 per month in cash. Additionally, they make an average of TK 100-400 per day, though this varies depending on the number of vehicles entering the port from India. Women are not directly involved in port-related activities, however there are a handful of women who are active in smuggling Indian items into Benapole.





Bangladesh Bhutan India Nepal Multiphase Programmatic Approach Program (BBIN MPA Program) for "The Development of Benapole, Bhomra And Burimari Land Ports in Bangladesh."

	List of Participants in Public Consultation (female)
Address:	Terminal Para. West, Bora Anches, Cade 9, Benapole
GPS:	6-02-2622 Time 3.70 PM - 4.30 PM

SL No.	Participant's Name	Age	Occupation	Telephone No.	Signature
01	MSI. Papia Khaten	28	Housemaker		en ofth
02	Wet-Kulsum Begum	36	* 11		, कूल्यूबर
въ	ust. Jakgrara	45	t,		म राष्ट्री
04	ust. Rakima Khator	45	11		
05	Mst. Mahfaza	55	ы		
٥٢	Mst. Ira AKKE	25	ч		निदा
07	Moyna	60	tr.		
08	Nur naker	55	4		
09	Mst. Parriag Degra	45	4		
10	Mist. Feli Nesson	50	4		নে ছবুন
11	Rubing Stelo	25	4		कृषिता
12	Shetu	40	1/		
13	Kulsum Busi	60	,,		Tomp!
14	Slaburg Klafon	38	1/		2.2

Facilitated By Sabbir Ahmed Dhale

Note Taken By Md. Redoan Hossain Bhuiga.







Bangladesh Bhutan India Nepal Multiphase Programmatic Approach Program (BBIN MPA Program) for "The Development of Benapole, Bhomra And Burimari Land Ports in Bangladesh."



List of Participants in Public Consultation F 6 b (Female,

Address: Terminal Pana	i, west.	Bira	Anchra	, 69k-9	Benapole
GPS:		***************************************		fanto a Province and a second	
Date: 06-02-2022	Time 3	30PM-	4.300	91	

SL No.	Participant's Name	Age	Occupation	Telephone No.	Signature
15	Taga orgum	35	Housemaker		তারা
16	Ayesha Khaton	24	и	E	. ा ज्या
17	Tas lima Degum	35	ų		
18	Momotar Orgyon	45	LI		শ্ৰমভাত
19	Mozna Begun	50	t f		अभंग
20	Seling Khaton	35	u		७५४ दुर्ग व
21	Anjugara Begum	40	Le		SIMA
	-				
1				=======================================	

Facilitated By Sabbir Ahmed Draci

Note Taken By Md. Redorn Hossain Bhuerfor.

Arranged By-









gladesh Bhutan India Nepal Multiphase Programmatic Approach Program (BBIN MPA Program) for "The Development of Benapole, Bhomra And Burimari Land Ports in Bangladesh."

List of Participants in FGD

Address: _	Benapole	Labore	Union	office.		
GPS:						
Date: 60	0.02.2022	Т	me	3.00 pm -	- 4.00Pm	

02 1	Md; talong is Alam	36	Bresident, Later Union		CNBTO
_	Md; taking is Alam	_			
03/	4	57	Later Union)	Zoho
	Md. Hafizus Rahman	38	affice see.	3	- Hone
04	Md. Afil uddin	57	thesurer,	1	ত্যাহিত আ
05	Md. Amarul Islam	45	Constitute Sec-	5	GNATONA
00	Md. Shukur Ali	65	Member	5	क्रकें शम्प
07	Md. Milon Hossain	36	Hember	ь	ભા: મિતનણ
08	Hd. Abdul Keder	62	LAW affairsec Labor Union	9	GW: 2016113 H93912
09/	Md. Hagmouragn	35	Dogenegin so	3	H939n_
10	Md. Jahangir Alam	40	Member		क्टाकी के लान

Facilitated By Sabbir Afirmed Drawi .

Note Taken By Md. Redown Hossain Bhusyam.









Bangladesh Bhutan India Nepal Multiphase Programmatic Approach Program (BBIN MPA Program) for "The Development of Benapole, Bhomra And Burimari Land Ports in Bangladesh."

27-19-01		List	of Particit	oants in FGD	(commonity	people)
Address:	Nazmy				Benapole	
GPS:						***************************************
Date: 06	5-62 - 202	2- T	ime //-30	A4-12	30 PM	CERCINOLOGICA ACC

SL No.	Participant's Name	Age	Occupation	Telephone No.	Signature
01	rud. Nat mul I slam	37	Business		Emazys
02	and . Atiaz Biswash	72	Freedom Figstes		wioguo, wet
63	Md. Abdur Rahman	59	Business		FRA
04	Md . Kaosas Ace mollik	20	Agricultonist	0	
05	Md. gaskin uddin	45	Agricultons		TOTHE
66	Me. Nur moka ommad	47	Agriculton		
67	Md. Shimul Hossai	27	Hobbie		- Bust
08	Md. Kowska A G on body	64	Agricultonist		
09	Hd. Shumon Hossain	26	Agricultons		
10	Md. Rogon Udden	25	student		- Alexan
11	nd Areful Islam	22	Eng Die		1

Facilitated By Sabbir Ahmed Dhale

Note Taken By Md. Redogn Hossain Bhuiggo

Arranged By-





b) Bhomra Land Port

Issues discussed	Participants, Opinion, comments and suggestions
The general perception about the	C&F Agents/Port Labor Union: Most respondents stated that
project	they were unaware of the ACCESS MPA program. However,
	according to their projections, there will be some further
	development work at the Port.
	Community elite persons: Participants in the conversation stated
	that they had never heard of such a program before. They do,
	however, desire proper development in that area. Female: Participants in the conversation admitted that they were
	completely unfamiliar with such initiative. On the other hand,
	people have been aware of something since the commencement of
	the environmental and socio-economic survey for the ACCESS
	project. Male: In their responses, the participants stated that they were
	unaware of any new development initiatives undertaken by the land
	port authority. An earlier discussion with the residents was placed
	to discuss a location on the other side of the BGB camp that would
	be suitable for obtaining land for the Port. They have stated that
	they have no objections to acquiring land other than their current
	residence.
Advantages and Disadvantages	Community elite persons: Because of the large number of
(Who will be affected	construction activities that will take place over the project's
directly/indirectly)	duration, and because of the inadequate drainage system, the
	residents and the Environment will be adversely affected, as will the people whose property and infrastructure are being considered for
	the project. But, on the other hand, the traders will be able to
	enhance their business circumstances and increase their profits.
	Female: According to the participants, those adamant about losing
	their land would suffer the most. Apart from that, no one has said
	anything regarding the advantages of this initiative.
	Male: Participants stated that if their home and land are taken away,
	they will have nowhere to go because there is a lack of household
	land in Bhomra, according to the participants. As a result, these
	folks will experience a great deal of hardship. They are also
	concerned about environmental contamination due to a lack of
	effective management. But on the other hand, locals will gain from the project if it is realized since they will be able to engage in various
	income-generating activities.
Impacts due to this project and	Community elite persons: Women and children will not be
how safe is the Environment for	specifically impacted by the initiative. The misery of the entire
women and children	neighborhood will be exacerbated by the temporary inconvenience
	caused by the project activity in the vicinity.
	Female: There is a considerable risk that construction workers will
	harass neighboring women on the project. The number of
	occurrences of women being harassed by transport workers/labor
	(driver/helper) coming to the Port has not decreased. As a result,
	the project authorities should establish tight rules and restrictions for the laborers to ensure that they do not wander within the
	neighborhood.
	Male: There is no unique impediment on women and children in
	the development project in the Bhomra land port area. The issues
	that may occur because of the project's initiation are the same for
	all, women and children alike.

Issues discussed	Participants, Opinion, comments and suggestions
Incidents of violence/torture/	Community elite persons: Several local females have been
sexual harassment of local women	employed in the Port. However, they did not hear anything about
and female workers who works in	sexual harassment, assault, or torture in Bhomra area.
Land port.	Female: Except for a few isolated occurrences, there were no
	reports of violence or abuse against women in the neighborhood.
	On the other hand, women work at the Port's storage (Godown)
	for imported onions, ginger, garlic, and other vegetables. Some of them are also employed as cleaners at the Port. However, there has
	never been anything like this before.
	Male: It is their Opinion that there are only a limited number of
	women who work in the port area and that there has never been an
	incident of violence against female employees at the job.
Impact of non-local workers who	C&F Agents/Port Labor Union: They stated that workers
will join these project activities	coming to work on the project would have no difficulty working or
and employment opportunities for	living in the region. Residents will be motivated to work if they have
Local workers to this project	the option to be involved in any initiative.
	Community Elite Person: There is frequently a disagreement
	among the workers, but it does not escalate to the faction level.
	Perhaps there is a disagreement, but they can resolve the dispute
	because the workers have a leader. Again, many times, local UP
	members can resolve the situation. However, there is no significant disagreement. If adequate labor management is in place, the
	situation will remain calm and stable.
	Male: As a result of their previous experiences, contractors
	frequently hire non-local labor for development projects. If they are
	not provided with adequate salaries and working conditions, there
	is a good likelihood that conflict will arise; nonetheless, there will be
	no conflict between locals and migrant workers.
	Female: They believe hiring locals to work on the project is
	preferable. According to them, the construction company
	frequently hires workers from other locations as laborers for any
	work in the Port, where local workers cannot find work. According
	to the respondents, locals should be provided job chances based on their skills.
Land Acquisition and	Female: They were opposed to acquiring privately owned land and
compensation	structure for the project's site, which they considered unethical.
	They will never, ever leave the comfort of their own houses. They
	urged the government to explore acquiring agricultural land,
	excluding residential areas, for the sake of development. In the
	event of an acquisition, in addition to paying the current market
	value of the settled land, job possibilities for at least one member of the family whose land will be acquired shall be provided.
	Community elite persons: They will not, under any circumstances,
	leave their own houses. They suggested the acquisition of befalls
	land rather than their personal property. Considering many
	agricultural fields surrounding the Port, their homestead land and
	infrastructure may remain safe, they believe.
	Male: Respondents stated that they had heard of land acquisition
	to expand the size of the Bhomra port at various periods in the past.
	Previously, in 2005, some individuals arrived claiming to be
	representatives of the AC Land Office. In several locations, they
	erected flags and snapped photographs of residences. As a result,
	they have been subjected to harassment on several occasions. As a
	result, the representative team was advised to acquire Agri-

Issues discussed	Participants, Opinion, comments and suggestions
	Land/Khash Land in 'Datvanga Bil' instead in place of their
	household land.
Perception about grievance	C&F Agents/Port Labor Union: The officials stated no
resolving committee	likelihood of a dispute arising between local employees and
	employees from other places. Even if it is a tiny issue, we can usually
	settle it by talking about it amongst us first.
	Community Elite Person: They had never heard of a grievance
	resolution committee before, but they advised that if there is one, it should include representatives from the community, labor, port
	officials, and other stakeholders.
	Male: The port authorities have the authority to settle any
	grievance that may arise in the project area. In addition, most of
	the time, the contractors and labor leaders themselves resolve any
	disputes between the workers.
Management of construction	C&F Agents/Port Labor Union: Because there is a scarcity of
resources and Materials	space in the Port, it is possible to keep certain resources or materials
	utilized in the project by leasing privately owned land from the
	government. The assignment of personnel to the security of these assets will ensure that no damage occurs and that the resources are
	not wasted in the process.
	Community Elite Person: It would be preferable to keep supplies
	and materials inside a defined region within the project area.
	Male: Any equipment, machinery, vehicle, or other piece of
	equipment that is employed in the project can be maintained within
	a particular perimeter. Then the construction materials will not be
	overlooked, and the migration of the local population will be less of
	a problem as a result. Female: Those who responded stated that establishing a specific
	storage area within the Port for products will not pose an issue for
	the locals.
Impact on Environment due to	C&F Agents/Port Labor Union: The claimed absence of
this project	adequate management of construction materials may result in
	environmental pollution as a result of the aforementioned.
	Community Elite Person: The Environment may be polluted as a
	result of a lack of adequate management of construction materials. The presence of a large amount of dust in the air of this land port
	causes respiratory problems in the surrounding community. If the
	project authority does not implement a plan to reduce air pollution
	before the project construction works begin, the level of air
	pollution will rise.
	Male: They stated that their current environmental status is
	horrible, and that if there is no effective plan for environmental
Educational Institutions	management, there is a risk of pollution increasing even further.
Educational Institutions	Community Elite Person: In this area there are two primary schools in ward number 5 and one primary school in ward number
	6. There is no primary school in ward 4. There is a high school in
	ward 4. There are no colleges in this area. There is an Ebtedayi
	Madrasa in Ward No. 3.
	Male: Standard school colleges are not being developed
	appropriately due to a lack of interest in education. They believe,
	however, that girls have a considerably greater rate of education
	than boys. Girls, on the other hand, are more likely to marry after
	completing their SSC or HSC. Even if someone continues to study for higher education on a regular basis, many people marry when in
	their second or third year of graduation/honors. The state of
ACCELEDATING TRANSPORT & TRADE CONNECTIVITY IN EAC	TERN SOUTH ASIA (ACCESS) - BANGLADESH PHASE-1[AS PART OF A MULTIPHASE PROGRAMMATIC APPROACH

Issues discussed	Participants, Opinion, comments and suggestions
	education in this area was dire until the founding of Rashida Begum
	Secondary School in 1996. Because the high school was around 5-6
	kilometers from Bhomra at the time.
Effect on ethnic group	They said that Bhomra does not have any ethnic groups.
Damage of Educational /	Bhomra Zero-point primary school, Rasheda Begum High School,
religious / cultural institutions or	Zero Point Mosque are likely to be affected by the project as these
heritage sites	are in this project area.
Health care	C&F Agents/Port Labor Union: In Bhomra, the participants
	expressed their dissatisfaction with the medical system. Those who live in this area must go to Satkhira Sadar Hospital if they require
	medical attention. If there is no suitable treatment system in place,
	it is necessary in many situations to travel to Khulna or Dhaka. And,
	in most situations, people are now traveling to India for medical
	treatment because people believe that the quality of care there is
	superior to that in Bangladesh.
	Community Elite Person: To receive medical care, one must rely
	on Satkhira Medical, Khulna Medical, or Dhaka Medical Centers.
	The medical system in this region is not particularly user-friendly.
	Several village doctors and a pharmacy provide care for common
	ailments, with most patients coming from the surrounding area. Male : The distance between Bhomra and Satkhira Sadar is
	approximately 16 kilometers. Many times, because of heavy traffic
	congestion, the sick person must remain on the road for an
	extended period to reach Satkhira. Additionally, the patient's
	condition worsens because of this action. Accidents such as the
	death of a patient while stalled in traffic were also brought up during
	their conversation.
	Female: With the exception of a few Quacks in the area, there is
	no proper doctor nearby. They need to visit Satkhira Sadar Hospital.
	Due to heavy traffic congestion, there have been a few instances
	where patients have died while traveling to the hospital. They claim that none of the health centers in the area is equipped with necessary
	medical equipment.
Child marriage and Dowry system	Female: Child marriage used to be common, but it has significantly
	decreased in recent years. Although there is no direct dowry in
	marriage, the participants stated that items, products, and money are
	exchanged with both parties' consent.
	Community Elite Person: Although it is impossible to say that
	child weddings do not occur in this area, the prevalence has steadily
	decreased to less than a tenth of a percent. This is something that
	members take extremely seriously. Even yet, many people go to court on their own and marry. In that circumstance, no one is
	required to take any action.
	Male: The rate of child marriage in the area has significantly
	decreased thanks to the efforts of UNO, local Upazila Chairman,
	Union Chairman, and Members. Even in the previous 4/5 years,
	some child marriages took place in secret, but child marriages no
	longer take place in this area, or if they do, they are minor. The use
	of dowry in marriage is also uncommon.
Communication system	Community Elite Person: To go to the city, they must take this
	major thoroughfare. According to them, the road was constructed in 2006 and reconstructed the following year. Since 2009, they have
	in 2006 and reconstructed the following year. Since 2009, they have been traveling on this damaged road. If the existing bypass route
	from the Fultala intersection to Ansar's house is widened during the
	project's construction, it will alleviate traffic congestion for the
ACCELERATING TRANSPORT & TRADE CONNECTIVITY IN EAST	ERN SOUTH ASIA (ACCESS) - BANGLADESH PHASE-1[AS PART OF A MULTIPHASE PROGRAMMATIC APPROACH

Issues discussed	Participants, Opinion, comments and suggestions
	residents of the surrounding area while also reducing environmental damage. This is because when port trucks, project goods vehicles, and people all travel on the same route, the pollution on that road grows significantly, and we are forced to deal with numerous issues while traveling on that road, as a result. Male: The highway connecting Bhomra land port Zero Point and Satkhira Sadar is approximately 14 kilometers long. Everything has been shattered. When going in any car, one must contend with a great deal of tremors because of uneven roads. When big vehicles transporting products are in motion, there is a significant risk of losing their balance and crashing. Furthermore, because of the poor condition of the roads, a great deal of dust is blown around while vehicles are driving, increasing the danger of road accidents in the evening. There is a lot of mud on the roadways during the rainy season and individuals must suffer a lot of abuse while walking around during this time. Female: Their claim is that the roads in this area are growing worse. The road is not very wide. Also, heavy traffic bottlenecks impede travel. They believe that widening the route will reduce road accidents. They also reported road accidents occur frequently here. The government is currently repairing the Bhomra Zero Point major road. As repairs began on one side of the road and moved to another, the condition on the other side deteriorated. The lack of frequent street water spraying creates a lot of dust in the air, causing respiratory issues.
Labor Law	C&F Agents/Port Labor Union: They are completely clueless when it comes to labor Law. Some of them stated that they were aware of the labor law but were unclear as to why it existed or how it is enforced. Even now, no one or organization has come forward to tell us anything about this, they said. They stated that the employees in this area are required to labor for their own benefit.





for "The Development of Benapole, Bhomra And Burimari Land Ports in Bangladesh."

	*	List of Participants	in FGD (community Male)
Address:	In front of	Jahangir Marke	in FGD (community Male) f, Bhomra, Safflira
GPS:			
Date: 25	.01.2022	Time 10.30 A	H - 11.30AH

SL No.	Participant's Name	Age	Occupation	Telephone No.	Signature
1-	No Shahidal Islam	90	Ocesiness	. West	widge
Q.	Weshingo hanta challerine	76	Agricullunist	**	Strilans-
3	Acridia human ghtsh	54	u		ember
4.	Gobinda Chafterice	35	Agriculturist		(sneade
ç	Abded nomin	42	Cusmoss		श्रायुक्त वर्गाधन
6.	Md. Si Pajul Islam	60	ekf Jobbobber		সো: ত্রিকার্ডন র্থদান
7.	Susanta Sorber	40	Gresines4		The Thirth
T.	Anondo Challenjee	40	Labor, port		७११तम्
a.	Shafeel Islam	40	Lakor. Fort		-अम्ब्रिक

Facilitated By Sabbis Atmed Deale"

Note Taken By Md. Redeam Horson Blingin.

Arranged By





0	THE	VORLD	BANK
8	THE	VORLD	BANK



Bangladesh Bhutan India Nepal Multiphase Programmatic Approach Program (BBIN MPA Program) for "The Development of Benapole, Bhomra And Burimari Land Ports in Bangladesh."

List of Participants in FGD (community Hale) Address: Golam Ayayden's Louce, North side of Granna zeropoint, Satkhira GPS: Date: 27.01.2012 Time 4.30 Pm - 5.30 Pm

SL No.	Participant's Name	Age	Occupation	Telephone No.	Signature
1	द्याणात अयं विलीय	41	ल्याची क्या		COMMEND STONE
2	ओ युनन व्यवहाव	40	POT 3500-	*	-अशम
3	विश्वीक विश्वाद	57	ब्यू र्सवग्र		O OT KILL
4	यात्र भावी	23	M्तन्न अपूर्		31752
5	-विकार न्यापार	36	क्रवभाषी		Esons
6	রুপর তাহাম দ	25	-पिग्डस्ट्र		5138
7	की कत्रशिखात	22	প্রেক্সায		खेल्
В	-पूर्वान प्रविष्ठ	56	西北京		1 7-1-12 AM
9	मिरिंड रहन्द्र शैली	32	क्रवंगायी-		D'a la
10	जी निष्ठ क्लिक	33	李隆新		794 Reison

Facilitated By Sabbir Ahmed Dlale

Note Taken By Md. Redoan Hossein Brigar.







Add	for "The Development of Li Iress: Golam Ayaedin's /	st of I Youse	Participants in , North side of 4.80 Pm -	FGD (Commu Gronica Zea	nity female), point, Gatkli
Date	16.01. 1022	Time	4.80 141-	300	
SL No.	Participant's Name	Age	Occupation	Telephone No.	Signature
I	Mst. Shamima Khatun	30	Housewite		<u>आधिया</u>
2	Morgina Begum	52	"		- प्रक्रिका
3	Joseda Degun	40			21647
4	Asma Khatun	35	17		6mzar
5	Amena Begum	30	Port Labor		लाहमन
6	Parvin	36	LI		्रशायकीय
7	Indu mala	50	Le		2012 04
B	Nomita don gupta	570	·		খ্যাসতা শ্বাস্থান
-					
1					

Facilitated By		
Note Taken Rv		







Bangladesh Biudan India Nepal Mulliphase Programmatic Approach Program (681H 95PA Program) for "The Development of Benapole, Bhomra And Burkmari Land Ports in Bangladesh."

Pundopara Jame mosgid, Towen Hor, Brown, Gatkling

SL No.	Participant's Name	Age	Occupation	Telephone No.	Signature
1-	no- sajjet Ni	50	Blogness.		(nu south is my
2.	Mo. Motier Rehmen	450	Agricu Hunist		czu: sugam
3.	Md. Takir Hossein	33	Meson what		37112
4-	Ma. Brandola	55	Agrandonist	,	Jamay 28/3/22
5.	Mehedo Haban	かか	Imam,		Charter 1
6	Mostofa Aminuladel	50	Business	5	MAR
7	Ansar Au	48	UP Hember 5 no. ohera UP	3	Anems_
g	nd. 05 sel Acim	49	Agriculturist		Par: Car Dr

Facilitated By Sabbir Ahmed Bhale

Note Taken By Md. Redoan Hoscain Bhuegan.







Annex F: Surrounding and Sampling pictures of Benapole and Bhomra Land Port

a) Benapole Land Port

Air Quality Monitoring in the Sub Project Site (Benapole Land Port)





AAQ_01 (Starting Point near Terminal Gate- East Side, Benapole, Jashore)





AAQ_02 (Boro Anchra Aaam Bagan, Benapole, Jashore)







AAQ_04 (Gatipara -West Side, Benapole, Jashore)





AAQ_05 (Purbo Bhavarber - East Side, Benapole, Jashore)





AAQ_05 (Near Taltola BGB Checkpost, Gatipara, Benapole, Jashore)

Noise Level Monitoring in the sub-Project Site (Benapole Land Port)










Bhavarber Moddo Para, Benapole, Jashore Bhavarber Moddo Para, Benapole, Jashore Near Taltola BGB Checkpost (Gatipara), Benapole, Jashore

Surface water tested at the sub project location (Benapole Land Port)





Ground water tested at the sub project location (Benapole Land Port)





Commonly found homestead plants in the Benapole sub-project area



ACCELERATING TRANSPORT & TRADE CONNECTIVITY IN EASTERN SOUTH ASIA (ACCESS) - BANGLADESH PHASE-1[AS PART OF A MULTIPHASE PROGRAMMATIC APPROACH (MPA)]

Commonly found roadside plants in the Benapole sub-project area






Commonly found agricultural plants in the Benapole sub-project area



Commonly found fauna in the Benapole sub-project area



Different types of fishes observed in the Benapole sub-project AOI





Environmental Sensitive area within the Benapole sub-project corridor

SL	Name	GPS Location	Photo					
	Benapole Land Port AOI							
1	Graveyard	23.036501°N 88.886706°E	\$3,/01/2022 15-56					
2	Family Graveyard	23.037943°N 88.885653°E	28/418/2/2022 1E 14					

SL	Name	GPS Location	Photo
3	Family Graveyard	23.030617°N 88.883997°E	
4	Family Graveyard	23.034746°N 88.885795°E	
5	Brac Primary School	23.031334°N 88.883835°E	ST OFFIC
6	Baitussalm Mosque	23.031098°N 88.884357°E	

SL	Name	GPS Location	Photo
7	Family Graveyard	23.031045°N 88.884369°E	
8	Family Graveyard	23.030172°N 88.880892°E	
9	Family Graveyard	23.031236°N 88.881046°E	
10	Vobarber Purba Para Baitus Salam Jame Mosque	23.040845°N 88.911685°E	

SL	Name	GPS Location	Photo
11	Vobarber Pachim Para Jame Mosque	23.042535°N 88.905492°E	
12	Vobarber Pachim Para Graveyard	23.042457°N 88.905662°E	তবাসবেত পশ্চিম জালো ক্ষরতাহান
13	Darul Sunnah Koimi Madrasha o Etim Khana	23.042433°N 88.905490°E	
14	Sardarbari Jame Mosque	23.035447°N 88.887017°E	THEFT OF THE STATE



b) Bhomra Land Port

Air Quality Monitoring in the Sub-project Site (Bhomra Land Port)



AAQ_01 (Beside BGB Camp, Bhomra)





AAQ_02 (Near Sub-Director's Office, Bhomra)





AAQ_03 (Lakshmidari Bazar Area-West side, Bhomra)





AAQ_04 (Near C&F Agent Association, Bhomra)





AAQ_05 (Lakshmidari bazar-East side, Bhomra)

Noise Level Monitoring in the Sub-project Site (Bhomra Land Port)





NM_01_Beside BGB Camp, Bhomra





NM_02_Near Sub-Director's Office, Bhomra





NM_03_Lakshmidari Bazar Area-West side, Bhomra









NM_05_Near C&F Agent Association, Bhomra





NM_06_Lakshmidari bazar-East side, Bhomra





NM_07_Lakshmidari Middle, Bhomra





ACCELERATING TRANSPORT & TRADE CONNECTIVITY IN EASTERN SOUTH ASIA (ACCESS) - BANGLADESH PHASE-1[AS PART OF A MULTIPHASE PROGRAMMATIC APPROACH (MPA)]



Surface water tested at the sub-project location (Bhomra Land Port)





Ground water tested at the sub-project location (Bhomra Land Port)





Commonly found homestead plants in the Bhomra sub-project area





Commonly found roadside plants in the Bhomra sub-project area



ACCELERATING TRANSPORT & TRADE CONNECTIVITY IN EASTERN SOUTH ASIA (ACCESS) - BANGLADESH PHASE-1[AS PART OF A MULTIPHASE PROGRAMMATIC APPROACH (MPA)]

Commonly found agricultural plants in the Bhomra sub-project area



Commonly found fauna in the Bhomra sub-project area





Different types of fishes observed in the Bhomra sub-project AOI





Environmental Sensitive area within the Bhomra sub-project corridor

SL	Name	GPS Location	Photo
1	Bhomra Land Port Transport Owners Cooperative Society Ltd.	22.66902°N 88.95851°E	
2	Sub-Director Office of Agriculture Extension	22.66905°N 88.95830°E	2 ALI NEW LINES

SL	Name	GPS Location	Photo
3	Livestock Quarantine Station	22.66919°N 88.95805°E	Y ALL SECTIONS
4	Rashida Begum Secondary School	22.66998°N 88.95751°E	21 aC 54 56 (Mta)
5	Bhomra Customs Cleaning and Forwarding Agent Association	22.66878°N 88.95525°E	
6	Bhomra Land Port Handling Workers Unions	22.66876°N 88.95346°E	ADDITION DO NOT

SL	Name	GPS Location	Photo
7	BGB Camp	22.66894°N 88.95307°E	2 40 Store 1970
8	Bhomra Land Port	22.66885°N 88.95074°E	SAL SES TER
9	Bhomra Complaint Center and Satkhira Polli Biduyt Somiti	22.66894°N 88.95119°E	
10	Family Graveyard	22.669503°N 88.950997°E	

SL	Name	GPS Location	Photo
11	Family Graveyard	22.670670°N 88.950372°E	
12	Bhoma Border Model Govt. Primary School	22.669576°N 88.949333°E	
13	Baitun Nur Jame Mosque	22.669462°N 88.947981°E	WE SEE THE WAY TO SEE
14	Modinatul Ulum Nurani Hafizia Koimi Madarasha	22.669392°N 88.948249°E	THE ACTION AND THE AC
15	BGB CheckPost	22.669350°N 88.947708°E	

SL	Name	GPS Location	Photo
16	Immigration Police Check Post	22.669031°N 88.947357°E	ENUIVERSE 15:15

Annex G: Sample GRM Checklist

	Griev	ance F	Form			
Grievance reference number	(to be completed	by Su	b-project):		
Contact details	Name (s):					
(may be submitted anonymously)	Address:					
anonymousiy)	Telephone:					
	Email:					
How would you prefer to be contacted (check one)	By mail/post:	:	Вур	ohone:	By email □	
Preferred language	☐ Bangla				English	
Provide details of your grieva where it happened, how man			•	•		
What is your suggested resol would like IA (BLPA, NBR, RH	~		-		• .	
How have you submitted this form to the sub-	Website □		E	mail □	By hand □	
project?	In person		By telephone		Other (specify)	
Who filled out this form (If not the person named above)?	Name and conta	ct deta	ails:			
Signature						
Name of IA's official assigned responsibility						
Resolved or referred to GRC1?	☐ Resolved	□ Re	eferred	If referred,	date:	
Resolved referred to GRC2?	☐ Resolved	□ Re	eferred	If referred, date:		
	Completion					
Final resolution (briefly describe)						
	Short description Accepted Acknowledgement ? (Y/N) signature					
1 st proposed solution						
2 nd proposed solution						
3 rd proposed solution						

Annex H: Sample Waste Management Plan

Waste Management Plan

1.GENERAL

Considerable quantities of waste (general & construction) will be generated due to the construction of water supply schemes. Three types of wastes will be generated during construction:

- General Waste: Organic waste (foods, fruits, tree leaves etc.) and Inorganic (such as papers, plastic and glass bottles & containers, polythene etc.);
- Construction wastes: construction materials such as sand, pieces of rocks, bricks, rods, geotextiles etc.
- Hazardous waste: chemicals, Oil, grease etc. from construction machinery etc.

2. OBJECTIVES

The main objective of the WMP is to organize disposal of all wastes generated during construction in an environmentally acceptable manner specially consider the following:

- Health hazards of the sub-project personnel as well as community people should not be occurred.
- Manage the wastes in such a way that environment (specially air, soil, water etc.) will not be polluted;
- Odor means bad smell should not be generated;
- Always friendly environment at the construction sites and construction camps.

3. SITE FOR DISPOSAL OF WASTES

The contractor will select the site for disposal of general wastes at the area within the construction camp at some site which is as much as possible far away from the sub-project workers' and community residents & cultural site.

4. METHOD OF DISPOSAL OF WASTES

4.1 General Waste

The contractor will collect the general waste in separate waste bins at sources (means organic waste in one bin & inorganic waste in another bin) and dumped at the designated waste disposal site. The contractor will construct a concrete waste disposal site (means concrete floor and wall and covered by shed to avoid air, bad smell, soil, and ground water pollutions. Based on the quantity of general waste (organic & inorganic waste), the following three chambers (rooms) of the concrete disposal site will be constructed by contractor-

- Two chambers for organic waste;
- One Chamber for inorganic waste.

Just after filling one chamber (say after 6 months) with organic waste through pocket gate, it should be covered by earth (soils) properly & keeps it for about 6 months for converting organic fertilizer for the agricultural lands. After filling the 1st chamber with organic waste, disposing of waste will be started for 2nd chamber.

In the same way, inorganic waste will be dumped in the chamber, designated for inorganic waste. Just after filling, these inorganic wastes can be given to the vender free of cost. Contractors collect construction waste separately & dump it into the room at the designated area. The contractor will maintain a logbook for the measurement of quantity of the waste, disposed every day.

4.2 Construction Waste

- Organize disposal of all waste generated during construction in an environmentally acceptable manner. This will include consideration of the nature and location of disposal site, to cause less environmental impact.
- Train and instruct all personnel in waste disposal practices and procedures as a component of the environmental induction process.
- Make sure all containers, drums, and tanks that are used for storage are in good condition and are labeled with expiry date. Any container, drum, or tank that is dented, cracked, or rusted might eventually leak. Check for leakage regularly to identify potential problems before they occur.
- Minimize the production of waste materials by 3R (Reduce, Recycle and Reuse) approach.
- Segregate and reuse or recycle all the wastes, wherever practical.
- Prohibit burning of solid waste.
- Provide reuse containers at each worksite.
- Request suppliers to minimize packaging where practicable.
- Maintain all construction sites in a cleaner, tidy and safe condition and provide and maintain appropriate facilities as temporary storage of all wastes before transportation and final disposal.

4.3 Hazardous Waste

- Transport waste of dangerous goods, which cannot be recycled, to a designated disposal site.
- Provide absorbent and containment material (e.g., absorbent matting) where hazardous materials are used and stored, and personnel trained in the correct use.
- Provide protective clothing, safety boots, helmets, masks, gloves, goggles, to the construction personnel, appropriate to materials in use.
- Provide protective clothing, safety boots, helmets, masks, gloves, goggles, to the construction personnel, appropriate to materials in use.
- Avoid the use of material with greater potential for contamination by substituting them with more environmentally friendly materials.
- Organize disposal of all waste generated during construction in an environmentally acceptable manner. This will include consideration of the nature and location of disposal site, to cause less environmental impact.
- Train and instruct all personnel in waste disposal practices and procedures as a component of the environmental induction process.

5. INSTITUTIONAL ARRANGEMENT

The Contractor will mainly be responsible for environmental monitoring for the waste management. The PMU-BLPA will set up a 'Waste Management Committee' with the representatives of the contractor to effectively dispose of the waste. The committee is also responsible for monitoring procedures for the collection and carrying of waste without causing any environmental hazards.

Waste Collection Record Form

Site Name and	Date	
References		

SL	Type of Waste	How often waste is collected	Locations of Receipts

Annex	1:7	Acciden	t/Ind	cident	t Rep	porting	Form
-------	-----	---------	-------	--------	-------	---------	-------------

Site Name and References Details of Person Completing the Form
Name Date Job Title Accident Dangerous Occurrence Near Miss Illness Details of the Injured Person Age
Name Date Job Title Accident Dangerous Occurrence Near Miss Illness Details of the Injured Person Age
Job Title Accident Dangerous Occurrence Near Miss Illness Details of the Injured Person Name of the Injured Person Age
Accident Dangerous Occurrence Near Miss Illness Details of the Injured Person Name of the Injured Person Age
Details of the Injured Person Name of the Injured Person Age
Name of the Injured Person Age
Name of the Injured Person Age
Addressed of Injured Person
<u> </u>
Telephone Occupation
Employers Name
Site Engineers Name Telephone
Address
Accident/Incident Details
Location of Accident/Incident
What work was occurring at
the time of accident/incident
Summary of the Accident/Incident and the Injury caused (Parts of Body and Severity)
(attached additional pages if necessary)

Annex J: COVID-19 Awareness campaign

Keep Our Workplace Safe!

Practice good hygiene



Stop hand shakes and use non-contact greeting methods



Clean hands at the door and schedule regular hand washing reminders



Disinfect surfaces like doorknobs, tables, and desks regularly



Avoid touching your face and cover your coughs and sneezes



Increase ventilation by opening windows or adjusting air conditioning

Limit meetings and nonessential travels

Use video conferencing instead of face-to-face meetings

When video calls are not possible, hold your meetings in well-ventilated rooms and spaces

Suspend all non-essential travels and



Stay home if...

- You are feeling sick
- · You have a sick family member at home





Take care of your emotional and mental well-being

Outbreaks are a stressful and anxious time for everyone. We're here to support you! Reach out to hr.unc.edu/totalwellbeing/anyti me.

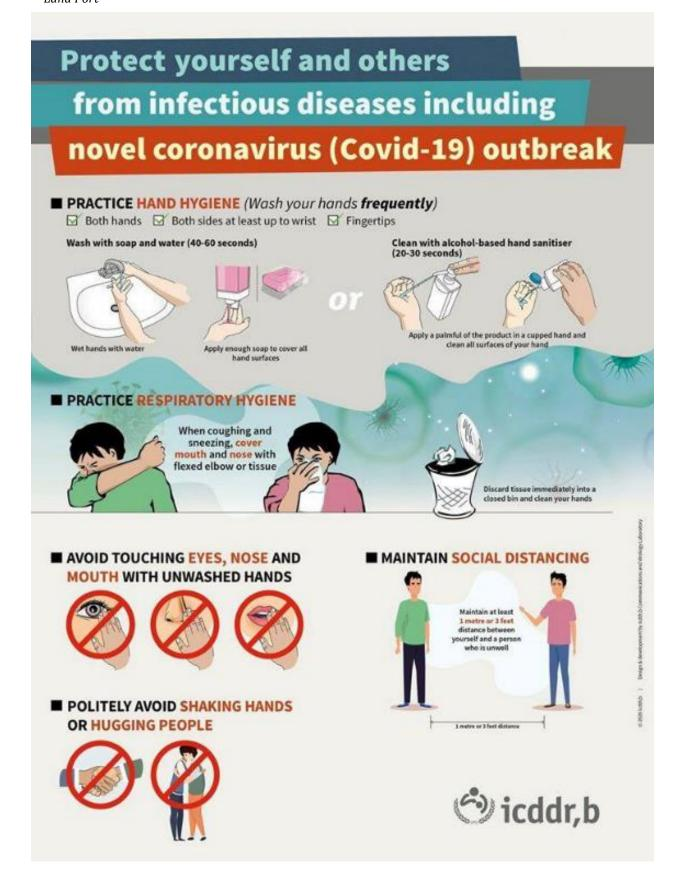
SOURCE: CDC.GOV



করোনার লক্ষণ দেখা দিলে আইইডিসিআর-এর হটলাইনে ফোন করুন



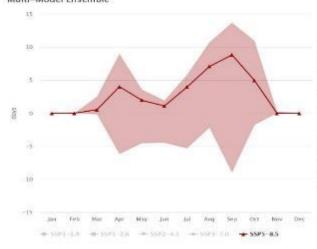
৩৩৩, ০১৯৪৪৩৩৩২২২ ও স্বাস্থ্য বাতায়ন-১৬২৬৩

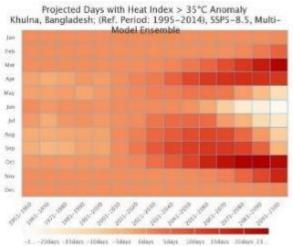


Annex K: Climate projection maps

Days with heat index >35°C

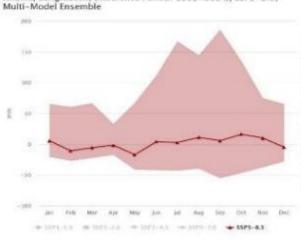
Projected Days with Heat Index > 35°C Anomaly for 2020–2039 Khulna, Bangladesh; (Reference Period: 1995–2014), SSP5–8.5, Multi-Model Ensemble

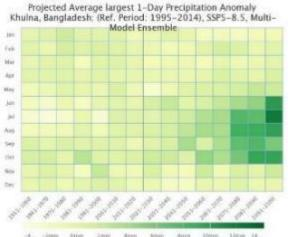




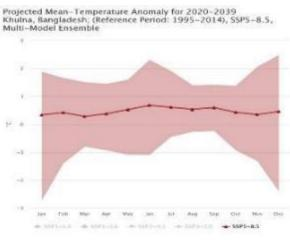
Average largest 1-day precipitation

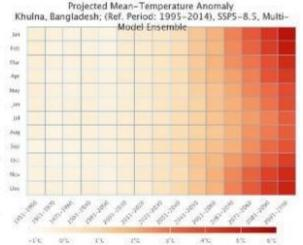
Projected Average largest 1-Day Precipitation Anomaly for 2020-2039 Khulna, Bangladesh; (Reference Period: 1995-2014), SSP5-8.5,






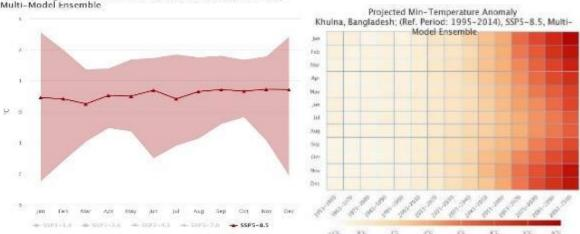
Mean Temperature



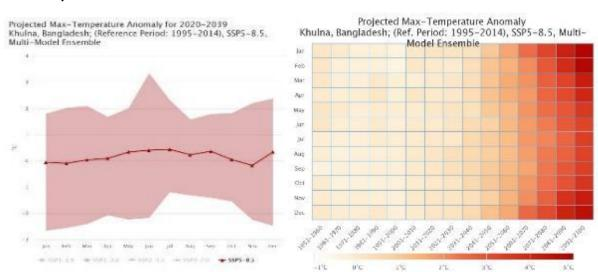


Min Temperature



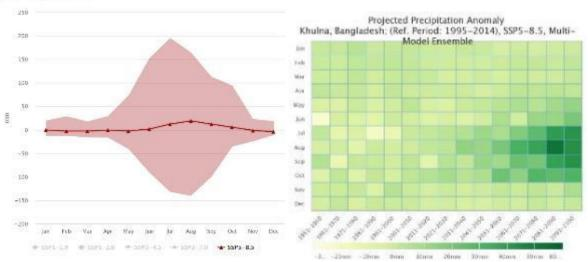


Max Temperature



Precipitation

Projected Precipitation Anomaly for 2020-2039 Khulna, Bangladesh: (Reference Period: 1995-2014), SSP5-8.5, Multi-Model Ensemble



Annex L: Labor Management Plan

ENGAGEMENT AND MANAGEMENT OF CONTRACTORS AND SUB-CONTRACTORS

Contractors Requirements

Any Contractor selected for the Project must be a legitimate and reliable entity and must have their labor management procedure and practice materially consistent with the requirement of ESS2. The requirement of ESS2 will be incorporated in the bidding documents and contractual agreement and will also include non-compliance remedies. Any subcontractors engaged will also have similar requirements in their agreement, including non-compliance remedies.

The project requires that contractors monitor, keep records and report on terms and conditions related to labor management. The contractor must provide all project workers with evidence of all payments made, including social security benefits, pension contributions, or other entitlements regardless of the worker being engaged on a fixed-term contract, full-time, part-time, or temporary. The application of this requirement will be proportionate to the activities and the size of the contract, in a manner acceptable to the IAs and the World Bank. An outline of the contractors' labor management plan in the Contractors ESMP is attached at Annex-1.

The contractual agreement will also require the inclusion of Contractors' measures in light of the COVID-19 situation. They will include:

- Provision of adequate measures for the workers working under the COVID-19 situation, including free
 PPEs and sanitization. Provision of workers needing to report COVID-19 symptoms and referral to
 health facilities and not forcing them to work.
- Provision of medical insurance covering treatment for COVID-19, sick pay for workers who either
 contract the virus or are required to self-isolate due to close contact with infected workers, and
 payment in the event of death.
- Requirement of safe working conditions and the conduct of the work (e.g., creating at least 6 feet between workers by staging/staggering work, limiting the number of workers present).
- Procedures and measures deal with specific risks, for example, for health care contractors: infection prevention and control (IPC) strategies, health workers exposure risk assessment and management, developing an emergency response plan, per WHO Guidelines.

Appointing a COVID-19 focal point responsible for monitoring and reporting COVID-19 issues and liaising with other relevant parties.

Project Workers

The contractors and sub-contractors, who will be primarily engaging the contracted workers at field level and possibly community workers, will be overseen and managed by the respective PIUs- under the overall guidance of the PIU of this project. At the field level, every contractor will be mandated by contract to deploy at least one EHS officer (Environment, Health, and Safety) per construction package to oversee workers' supervisors managing workers daily. The sub-contractor workers will be supervised by their supervisors and report to EHS Officers of the main contractor. Table 2 provides details about the engagement and management of project workers.

Table 6: Engagement and Management of Project Workers

Category of Project Workers	Project Workers by Role	Responsible Staff for Executing and Implementing Agencies	Responsible Work Unit
Direct Workers	All IA staff drafted for the project at the PIU and sub-PIUs	Project Director (PD) reporting to the World Bank	PIU
		Additional Project Directors at (APDs) sub-PIUs reporting to PD	Sub-PIU

Category of Project Workers	Project Workers by Role	Responsible Staff for Executing and Implementing Agencies	Responsible Work Unit
Contracted Workers	Subject matter specialists and experts supporting PIU	Project Director reporting to IA	PIU
	Subject matter specialists and experts serving with the PMC firm(s)	Project Director reporting to IA	PIU
	All managerial and professionally qualified staff deployed by contractors	APDs, sub-PIUs reporting to PIU	Contractor
	All workers deployed by contractors	APDs, sub-PIU reporting to PIU	Contractor
	All workers of specialized agencies engaged by contractors	APDs, sub-PIU reporting to PIU	Contractor
Primary Supply Workers	Skilled and unskilled laborers for material production, handling, and loading operations at sales stackyards	APDs, sub-PIU reporting to PIU	Contractor

Primary Supply Workers

The project involves civil works for which construction materials (brick, cement, sand, iron bars, etc.) may be sourced from primary suppliers. Suppliers of electrical and sanitary equipment, IT, and communication equipment are not known to involve significant risks of child labor and forced labor.

In the case of construction material suppliers, Contractors shall be required to carry out due diligence procedures to identify if there are significant risks that the suppliers are exploiting child or forced labor or exposing the worker to serious safety issues. In instances where foreign suppliers are likely to be contracted, the Contractor will be required to inquire during the procurement process whether the supplier has been accused or sanctioned for any of these issues and their corporate requirements related to child labor, forced labor, etc. safety. If any risks related to child and forced labor and safety are identified, the Contractor will notify national PIU and address these risks and avoid such suppliers, where possible.

Outline of Contractor's LMP

Introduction	Contract Package and authorization
Workforce Management	Profile of workforce – work activities, schedule, contract duration, workforce rotation plan, workers' place of stay, workers with underlying health issues
	 Measures to mitigate risks on account of COVID 19
	Measures to prevent waterborne, airborne diseases and diseases spread
	by insects (dengue, malaria, etc.)
	• Contingency plan covering – pre-health check-up, access restrictions, hygiene, waste management, accommodation arrangements, PPE
	provision, and usage
	 Reporting and handling of incidents of accidents and COVID-19 cases, training and communication with workers, training, and SOPs on communicating and contact with community
Occupation Health & Safety and	• List of work locations, hazards/risks with PPE requirement and numbers
Emergency Management	Lists of tasks and work zone critical for hazard prevention
	Location of warning signage for hazard prevention
	• Requirement of first aid boxes and fire extinguishers – task and location
	wise
	Provision of drinking water at worksite
	 Key person(s) to be contacted during emergency
	• Protocol for deciding the level of emergency – need for hospitalization,
	information to authorities, etc.
	• Process of accident analysis, corrective and preventive measures, and
	need for reporting
Addressing SEA/SH Risks	 Preventive measures – provision of lighting, separate toilet areas for men and women, increased vigil and security arrangement for community sensitive SEA/SH hotspots, if identified by dam authorities.
	 Sensitizing and awareness of labor on SEA/SH issues, including penalties and legal action against offenders
	• Awareness about the sensitivity of SEA/SH related complaints management
	Notification requirements and method of reporting SEA/SH incidents
Workers Code of Conduct	Preparation of Code of Conduct
	• Making labor aware of conduct with all the provisions, dos, don'ts,
	penalties for non-compliance, etc.
	Displaying CoC at prominent locations
	Signing of CoC by workers
Awareness and Training	Plan for training and awareness covering pollution prevention, OHS, Rights of labor, use of PPEs, accident reporting and emergency **TRANSPORTED TO SEE A SE
	management, CoC, SEA/SH, GRM, etc.
	 Training schedule Training records
Workers Grievance Mechanism	
WOLKELS GLIEVALICE MECHALISHI	 Details of GRM including contacts Linkage with centralized GRS of the GoB
	Process of receiving, redressing, escalation, reporting back
	 Process of receiving, redressing, escalation, reporting back Consolidated statement on Grievances (segregated by non-COVID
	related &COVID related)
	• Contacts of nearest labor offices of the Department of Labor in the
	Ministry of Labor and Employment
Monitoring and Reporting	• Scope, methodology, and outcomes of supervision and monitoring of
	LMP, attention issues

Annexure 2: Staff/Consultant Resources for PIUs [under construction]

The following staffing of E&S experts in the respective PIUs is proposed in the ESMF. However, this will be further reviewed before appraisal with IAs before finalizing the ESMF before the appraisal.

SL	Expert's Position	BLPA	RHD	NBR	Remarks
1	Environmental Specialist (1)	Yes	Yes	Yes	Full-time
2	Social Development and Stakeholder Engagement Specialist (1)	Yes	Yes	Yes	Full time
3	Land Acquisition and Involuntary Resettlement Specialist (1)	Yes	Yes	=	Total time for BLPA and RHD
4	OHS and Labor Management Specialist (1)	Yes	Yes	Yes	Full time
5	Gender/SEA-SH Specialist (1)	Yes	Yes	Yes	Full time
6	Lab Analyst (1)			Yes	Total time from the beginning of operation of the laboratory
7	Lab Technician (2)			Yes	Ditto

Annexure 3: Suggested Due Diligence for Social and Environmental Mitigation Measures

in Labor Contracts

Stage of Contractual Process	Due Diligence
Before bidding	 Ensure that the terms of reference clearly define the supervision engineer's responsibilities regarding oversight and reporting. Ensure the team skills in terms of reference include key staff qualified and experienced in managing similar projects and demonstrated capacity to manage social and environmental issues, including community health and safety. Ensure that the project GRM is established, and its use is widely publicized.
Preparation of bidding documents	Review contract conditions included in bidding documents to: (i) Ensure that the relevant mitigation measures in the ESMP are reflected and budgeted in the contract, (ii) Ensure the ESMP forms part of and is explicitly referred to in the bidding documents. (iii) Identify relevant provisions (workers, camps, child and forced labor, safety, grievance redress, etc.) regulating the contractor's responsibility and identify any gaps, inconsistencies, or areas of concern that could be addressed through additional provisions in the "particular conditions of contract" and/or technical specifications (iv) Include a requirement that all workers sign 'Codes of Conduct' governing behavior and identify sanctions (v) Identify that training projects on implementing the Codes of Conduct, etc. will be undertaken by external providers • Ensure the contract conditions specify what type of penalty the contractor will face if the provisions of the ESMP and CESMP are not adhered to—including by sub-contractors. This may include direct incentives to contractors in penalties for poor performance on social and environmental matters or specific Performance Securities for ESMP and CESMP compliance. • Ensure bidding documents clarify the contractor's responsibilities to prepare and adhere to a CESMP based on the ESMP and that no civil works will commence until the supervision engineer has approved the CESMP. • Ensure the bidding documents detail how the contractor and supervision engineer will be required to monitor and report on the impacts on the local community, issues related to labor influx, and workers' camps. • Propose Key Performance Indicators (KPIs) for Contract
	Management, reflecting issues and risks specific to the contract and the monitoring plan. Review the Borrower's bid evaluation report and request to review
Bidding evaluation	the bids where appropriate to verify that documents related to the ESMP implementation capacity for the recommended bidder. Other contractor obligations required to submit the bid are sufficiently detailed and cover the contractual requirements. • Require the contractor's representative or dedicated community
	liaison staff to have the ability to communicate in the language of the Borrower and/or the local language.

Stage of Contractual Process	Due Diligence	
	 Verify that the contract management framework identifies lines of communication and that these are formalized, and that a consistent record is provided. Ensure that the contractor meets the project's OHS requirements for capability and experience. 	
After contract signing	Before commencing works, the contractor submits site-specific CESMP(s) based on the ESMP, which includes specific management plans for (i) work activities; (ii) traffic management; (iii) occupational health and safety; (iv) environmental management; and (v) social management.	

(Sample) Code of Conduct (CoC)

Preamble

The BLPA/RHD/NBR Code of Conduct defines labor standards to achieve decent and humane working conditions. The Code's standards are based on national law and accepted good labor practices.

Companies affiliated with the BLPA/RHD/NBR are expected to comply with all relevant and applicable laws and regulations of the country in which workers are employed and implement the Workplace Code in their applicable facilities. When differences or conflicts in standards arise, affiliated companies are expected to apply the highest standard.

The BLPA/RHD/NBR monitors compliance with the Workplace Code by carefully examining adherence to the Compliance Benchmarks and the Monitoring Principles. The Compliance Benchmarks identify specific requirements for meeting each Code standard, while the Principles of Monitoring guide compliance assessment. The BLPA/RHD/NBR expects affiliated companies to improve when Code standards are not met and to develop sustainable mechanisms to ensure ongoing compliance.

The BLPA/RHD/NBR provides a model of collaboration, accountability, and transparency and catalyzes positive change in workplace conditions. As an organization that promotes continuous improvement, the BLPA/RHD/NBR strives to be a global leader in establishing best practices for the respectful and ethical treatment of workers and promoting sustainable conditions through which workers earn fair wages in safe and healthy workplaces.

Employment Relationship

Employers shall adopt and adhere to rules and conditions of employment that respect workers and, at a minimum, safeguard their rights under national and international labor and social security laws and regulations.

Non-discrimination

No person shall be subject to discrimination in employment, including hiring, compensation, advancement, discipline, termination, or retirement, based on gender, race, religion, age, disability, sexual orientation, nationality, political opinion, social group, or ethnic origin.

Harassment or Abuse

Every employee shall be treated with respect and dignity. No employee shall be subject to physical, sexual, psychological, or verbal harassment or abuse.

Forced Labor

There shall be no use of forced labor, including bonded labor or other forms of forced labor.

Child Labor

No person shall be employed under the age of 14 or the age to complete compulsory education, whichever is higher.

Freedom of Association and Collective Bargaining

Employers shall recognize and respect employees' right to freedom of association and collective bargaining.

Health, Safety, and Environment

Employers shall provide a safe and healthy workplace setting to prevent accidents and injury to health arising out of, linked with, or occurring in work or due to the operation of employers' facilities. Employers shall adopt responsible measures to mitigate the negative impacts that the workplace has on the environment.

Hours of Work

Employers shall not require workers to work more than the regular overtime hours the country's law allows. The regular work week shall not exceed 48 hours. Employers shall allow workers at least 24 consecutive hours of rest every seven days. All overtime work shall be consensual. Employers shall not request overtime regularly and compensate for all overtime work at a premium rate. Other than in exceptional circumstances, the sum of regular and overtime hours in a week shall not exceed 60 hours.

Compensation

Every worker has a right to compensation for a regular work week that is sufficient to meet the worker's basic needs and provide some discretionary income. Employers shall pay at least the minimum wage or the appropriate prevailing wage, whichever is higher, comply with all legal requirements on wages, and provide any fringe benefits required by law or contract. Where compensation does not meet workers' basic needs and provide some discretionary income, each employer shall work with the BLPA/RHD/NBR to take appropriate actions to realize a level of compensation that does progressively.

Annex M: Occupational Health and Safety Plan

Purpose and Scope

The occupational health and safety management plan is a systematic process of identifying the impact of existing, new, or substantially related to health, safety and/or the environment. The proposed plan aims to achieve the following objectives:

- Identification of hazards, associated risks and control measures for each activity;
- Define responsibilities to ensure effective implementation of health and safety (H&S) risk control measures;
- Mitigate potential impacts of project related activities that may affect the health, safety and security of workers and communities within the Project area;
- Maintain healthy workforce and labor pool with safe and healthy working environment;
- Reduce human injury and damage to property and environment in case of emergency;
- Contribute to the improved health and wellbeing of the local community in the Project area.

The plan is applicable to all employees, direct as well as contracted workers/ laborers employed on the project site. It shall be applicable to both construction and operation phases of the project. The responsibility of implementing and modifying the plan, if necessary, lines with the company.

Terms and Definition

Confined Space: "Confined Space" means a compartment small size and limited access which by its small size and confined nature can readily create or aggravate a hazardous exposure.

Emergency: An unforeseen occurrence, a sudden and urgent occasion for action.

Fire Watch: Workers assigned as fire watch are the first line of defense in protecting other workers and property from harm during hot work.

First Aider: A person who has received training and who holds a current first aid certificate from an organization or employer whose training and qualification for first aiders are approved by the authority. **Hazard:** A source, situation, or act with a potential for harm in terms of:

- Ill health
- Damage to property, plants etc.
- Production losses or increased liabilities

Hazardous Substance: The term "hazardous substance" means a substance which by reason of being explosive, flammable, poisonous corrosive, oxidizing, irritant or otherwise harmful is likely to cause injury. **Hot Work:** The term "hot work" means riveting, welding, burning or other fire or spark producing operations.

Applicable Standards and Legislation

The standards applicable to the proposed project have been enumerated below:

- IFC Performance Standard 3: Resource Efficiency and Pollution Prevention
- IFC Environmental, Health, and Safety General Guidelines
- Bangladesh Labor Act, 2006 (as amendment through July 22, 2013)
- Bangladesh Factories Act, 1965

BLPA shall ensure that all conditions, pertaining to health, hygiene, safety, and welfare are met in accordance with the below acts-

Hazard Identification, Risk Assessment and Risk Control

Identification of hazard, risk assessment and risk control measure must be part of a company's management system to fully ensure that all systems, procedures, and processes of protection are in place

for all employees. It is important for the organization to consult with all employees and external emergency services to establish a risk management program.

Training

Main responsible person should ensure that every person is aware of the OHS risks associated with the work being carried out at the workplace and is trained and competent in the relevant work practices and maintained procedures.

The Management should establish procedures to identify training needs and provide adequate safety training for all levels of employees including contractors. The safety training should provide management staff with the knowledge and skills necessary for organizing and managing occupational safety and health programs; team leaders with leadership skills and knowledge to lead, implement and apply occupational safety and health activities; and workers with the knowledge, skills and right attitudes to enable them to work safely without harming them, or others, health and the environment.

Types of SHE Training

Mandatory Training

Mandatory training is a requirement for all staff on first arrival at the site. It is necessary for them who hold the first managerial role with SHE responsibility for others and on appointment to the Director/Senior Managerial role. Manager (OHS), Workers, Contractors etc. should cover the mandatory requirements.

Job or Hazard Specific training

Consideration of specific hazards arising from the work the line management can be identified and recorded the training need through the Safety, Health, and Environment (SHE) department.

SHE Orientation and Awareness

Should conduct safety and health orientation courses for new employees as well as direct and indirect (contract) workers.

Skill Training

Workers should also be given training in the skills appropriate to their work so as to improve their individual performance in their respective fields.

SHE Is training Program

There should be an in-house training program for SHE related training which shall be implemented by Workplace Safety Supervisor on a regular basis for apprising the project staffs and workers about management of H&S risks entailed in the project activities. These are generic training programs. may customize the programs and/or undertake additional training programs pertaining to project activities as identified necessary.

Table: Proposed Training Modules

SN		Training Name	Frequency	Description	Responsik	oility
1.	•	Induction Training on Health	-	All Company Staffs and	Workplace	Safety
		and Safety should cover the		contractors at the time	Supervisor	
		Company-		of joining/engagement		
	•	SHE policy;				
	•	Hazards and risks associated				
		with operation and				
		workplace;				

SN	Training Name	Frequency	Description	Responsib	ility
	 Control measure to be taken to eliminate or minimize SHE risks, including safe working systems and procedures; use of personal protective equipment; action to be carried out during emergency; Emergency response procedures, such as firefighting, extinguisher use and evacuation procedure 				
2.	Tool Box Training or pre-task briefings, highlighting hazards and the method of dealing with them	Daily	Held at each work location by foreman of contractor to discuss day's activities and specific hazards	Contractor Supervisor	
3.	Foreman Safety Training	Fortnightly	Review Safety Performance for week and discuss the safety for upcoming operations	Contractor Supervisor	
4.	Mass Training	Monthly	Presentation of significant safety issues	Workplace Supervisor	Safety
5.	Special Job Hazard Training including Entry into Confined Space and Other Hazardous Environment	Half Yearly	Training about safety measures to be incorporated related to specific jobs	Workplace Supervisor	Safety
6.	Safety Bulletins	Weekly	Specific issues visible through jobsite for constant awareness	Workplace Supervisor	Safety
7.	Fire Safety	Half Yearly	Presentation of fire safety measures	Workplace Supervisor	Safety
8.	Emergency Response	Half Yearly	For emergency preparedness	Workplace Supervisor	Safety
9.	First Aid	Half Yearly	For emergency preparedness	Site Doctor	
10.	Use of Personal Protective Equipment	Half Yearly	For workplace safety	Workplace Supervisor, Contractor, Supervisor	Safety

Documentation and Record Keeping

Manager (OHS) should maintain documented procedures for the identification, maintenance, and disposition of OHS records (hazards, assessment, and control of risks) of the ongoing activities. OHS records shall be stored and maintained in such a way that they are readily retrievable and protected against damage, deterioration, or loss. Their retention times shall be established and recorded. Such documents are as following-

- SHE policy;
- Hazard identification records;

Environmental and Social Impact Assessment (ESIA) for the Development of Benapole and Bhomra Land Port

- Risk register;
- Legal register;
- License, certificates, permits;
- Control methods including process control and machine design, safe work procedures, in-house work rules;
- Design drawings;
- Organization structure;
- SHE groups meeting records;
- Training records;
- Drill reports;
- Inspection and audit reports;
- Medical and health surveillance records

Communication and Provision of Information

The authority should communicate and inform any persons affected by the risk about:

- The nature of the risks involved; and
- The control measures or safe work procedures to be taken to address the risks involved

Review

The risk assessment should be reviewed and revised:

- At least once in every 3 years; and
- Upon the occurrence of any injuries to any person as a result of exposure to a hazard in the workplace; or where there is a significant change in work practices or procedures.

Safe Work Practices

In the WTP area many hazards can be generated which should be identified and eliminated or minimized to an acceptable level to achieve a safe and healthy work environment. The BLPA should establish safe work practice for workers including but not limited to the following:

Fitness for Duty

Fitness for duty incorporates (but is not limited to) the promotion of physical, mental, and emotional health. At the time of engagement, WTP employees should undergo a medical assessment to ensure they are medically fit to perform their role.

Health Surveillance

Management must ensure that health assessments are carried out in respect of all personnel who engage in specific tasks with the potential for occupational exposure, if:

- An identifiable disease or other adverse effect on the health of the employee may be related to the exposure;
- There is a reasonable likelihood that the disease or adverse effect may occur under the conditions of work; and
- There are recognized techniques for detecting indications of the disease or adverse effect.

Alcohol and Drugs

All personnel are required to undergo a pre-employment drug and alcohol test prior to commencing work with BLPA. Personnel must not commence work if they are not fit for duty or if they are impaired by alcohol, illicit drugs, or medication.

Fatigue Management

Fatigue may arise from hours and patterns of work and activities although it is also influenced by factors outside of work, such as family responsibilities, stress, lifestyle, personal health etc., the management of fatigue is a shared responsibility between Management and the individual.

General Hazard Prevention

The BLPA should prevent the following hazards-

Working Alone

Where Personnel are required to work alone, the activities and conditions shall be risk assessed and a safe system of work should be developed.

Manual Handling

Where a manual handling task is required, by doing a risk assessment appropriate control should be implemented and organized manual handling training as appropriate. Management must ensure suitable powered mechanical equipment and lifting aids are provided to enable personnel to avoid heavy manual tasks.

Ergonomics

All personnel must consider ergonomics when designing or arranging workstations, products, and systems so that they fit the personnel who use them. Management should be ensured that where ergonomic hazards are identified and pose a threat to personal safety, a risk assessment is completed by a competent person. Special consideration should be given to ergonomics in confined spaces, awkward or difficult to access spaces, using heavy or awkward tools and equipment, and using repetitive or high force actions.

Hygiene and Sanitation

The BLPA should be supplied suitable facilities for personnel including:

- Toilet facilities within a reasonable distance from each workspace;
- Sanitation and hygiene facilities that are properly maintained;
- Eating places that are dry, clean, well-ventilated and have adequate seating, tables, hand washing and waste disposal facilities; and
- Potable water supplies available to all personnel.

Occupational Hygiene

must ensure commitment to monitoring and reporting of occupational health hazards and hazardous occupational environments and implement controls to reduce risk in accordance with all applicable regulations and, wherever practicable, with regard to accepted best practices.

Ongoing assessments should be conducted and as required, controls implemented for the following occupational health hazards:

- Airborne contaminants such as metal dusts, respirable silica and asbestos fibers;
- Occupational noise exposure.

Risk assessment, evaluation and control of occupational hazards should be undertaken in consideration of the following broad hazard categories:

- Chemical hazards such as fumes and vapours;
- Physical hazards those related to heat, cold, noise, vibration, ionizing radiation, ultra-violet light and workplace lighting;
- Biological hazards including mosquito borne viruses, potable water contaminants and other water borne hazards such as legionella; and
- Ergonomic hazards including manual handling hazards.

The anticipation, recognition, evaluation, communication and control of occupational health hazards underpin to protect personnel from occupational related injury, illness and impairment.

Hazardous Substances

Management must ensure the safe control of hazardous substances and reduce the level of exposure to personnel, property and the environment. A risk assessment with health surveillance should be required to monitor the health of personnel who are at significant risk of exposure to hazardous substances.

Smoking

Management must be provided with a safe working environment by reducing the effects of Environmental Tobacco Smoke (ETS) to all personnel. Smoking is only permitted in designated smoking areas identified with signpost. The designated areas must be:

- Located outdoors;
- In well-ventilated areas with no possibility that the redundant smoke will contaminate indoor areas;
- Located (where possible) away from pedestrian traffic areas and where personnel may be required to work; and
- Provided with cigarette butt bins to control litter and reduce potential fire risk.

Heat Stress

BLPA should take all necessary measures and precautions to ensure that employees do not suffer harm to their health from the adverse effects of extreme heat or cold. If conditions in any workplace are, or are likely to be, hot and humid, Safety Supervisor must ensure that:

- All employees are provided with instruction on measures to be taken to avoid any harmful effects from those conditions;
- Appropriate workplace environmental controls such as ventilation, and monitoring are implemented; and
- If appropriate, a program for monitoring the health of employees in the workplace is implemented.

Lightning

BLPA should manage the risks associated with personnel being exposed to lightning. Workplace Safety Supervisor must continually monitor the surrounds for changes to weather conditions and factor the

difficulty of seeing conditions change or hearing thunder in a busy operational environment. Personnel must be prepared to respond to lightning immediately should an alert be received, thunder heard, or lightning observed.

Personal Protective Equipment (PPE)

The BLPA should ensure that all personnel and visitors wear or use personal protective clothing or equipment provided if it is necessary to protect them from harm. All personnel should use personal protective clothing and equipment where a sign is displayed to do so or as identified by risk assessment. Primarily, PPEs are required for the following protection-

- Head protection (Safety helmets)
- Foot protection (Safety footwear, gumboot etc.)
- Body protection (High visibility clothing, apron etc.)
- Personal protection (Full body harness, rope grap fall arrester etc.)
- Eye protection (Goggles, welder glasses etc.)
- Hand protection (Gloves, finger coats etc.)
- Respiratory protection (Nose mask, Self-Contained Breathing Apparatus (SCBAs) etc.)
- Hearing protection (Ear plugs, earmuffs etc.)

First Aid

- All premises must be provided with adequate first aid facilities with a full-time qualified doctor and at least two trained first aiders during working hours;
- All employers must provide or ensure that there is appropriate and adequate equipment are rendered in the circumstances for enabling first aid to his employees if they are injured or become ill at work.

Hand Tools

Where personnel are required to use hand tools in the course of their job, the tools should be inspected before use. Certain damaged hand tools are prohibited from been used on project sites, refer to the Prohibited Tools Register for further information.

Safety Signs

BLPA should be ensured that the sufficient Safety Signs are posted in workplaces and travel ways to prevent incidents, identify hazards, indicate the location of safety and fire protection equipment, and provide guidance and instruction in emergency procedures. Safety Signs must be sited in that place from where they can be readily seen and maintained in a clean and readable condition.

Fall Prevention

BLPA should ensure that all personnel undertaking activities where there is a risk of a person falling from one level to another do so in a controlled manner to reduce the risk of personal injury. Specific regulations set out certain mandatory methods that are required to control the risk such as fall prevention systems, edge protection, and protection of holes and openings.

Working On, Over, In or Near Water

Management should manage the risk of drowning when personnel are required to work on, over, in or near water.

Task Specific Hazard Prevention

High Risk Work

Management should be identified with High-Risk Work and implement a procedure or risk assessment specific to that task to ensure hierarchical controls are in place to eliminate, prevent or control the risk to as low as reasonably practicable (ALARP). At a time, the authority should ensure that personnel performing High Risk Work requiring a High-Risk Work License, do hold a current license in that class, and are competent in that particular High-Risk Work.

Electrical Work

The measures suggested above for electrical work includes-

- Qualified electrical supervisors must be appointed to carry out the duties;
- An electrical logbook must be kept at each operational site to record plans, work carried out and other relevant information:
- Electrical equipment must be provided with full current isolating devices capable of being secured in the isolating position wherever practicable. Where such features are not practicable, a risk assessment shall be conducted to establish suitable alternative controls, and outcomes communicated to impacted personnel.

Confined Space

Cutting, burning, and welding often take place in confined spaces. Regular checking and gas-free space should be taken into consideration to permit the work. The supervisor should make the arrangements for working in a confined space including but not limited to-

- A confined space permit to work procedure should be established that allows work to be carried out in the confined space without risk to the health and safety of workers;
- A supervisor should accompany the worker. It shall be ensured that the supervisor has been provided adequate training;
- Establishing the testing of the atmosphere prior to entry were identified in the risk assessment and ongoing monitoring of the atmosphere whilst work in the confined space is being carried out;
- Ensuring good ventilation in the confined space to prevent stale air and ensure the air quality remains breathable.
- Removing any residues that may be present in the confined space which may give rise to risk or increase the risk to those working in the confined space;
- Isolating the confined space from any gases, liquids or other flowing materials that may enter the confined space. This isolation should be in the form of a lock-off and isolation permit in order to prevent any accidental flow into the confined space;
- Ensuring that safe access and egress are provided into and out of the confined space. Where multiple accesses are required to a confined space a tally must be kept of the names of the workers in the confined space for emergency purposes;
- Ensuring that where there is excessive temperature in the confined space, the working shift is reduced, and frequent breaks are provided. Arrangements must also be made to ensure that workers do not become dehydrated whilst working is excessive temperatures.
- Establishing an emergency procedure to deal with the rescue or recovery of any workers who become injured or endangered in the confined space.

All personnel required to enter a confined space will undergo confined space entry training. Personnel who have not taken this training are prohibited from entering a confined space. For any activity in a confined space, the permit to work shall need to be obtained from the supervisor.

Hot Work

Hot work presents an increased risk of the fire and explosion hazards because it is most often performed in confined and enclosed spaces. These operations include riveting, welding, burning, grinding or use of powder actuated tools or similar fire or spark producing operations. Before beginning hot work, the following task must be performed-

The permit to work must demonstrate that the appropriate precautions have been taken to ensure the area is free of gas, flammable sludge or film adhering to surfaces, and that no other structure or operation is at risk from the cutting, burning, or welding. There should be a person available at the fire watchman to raise the alarm in the event of the fire and apply immediate fire frightening measures.

Protection against Fire

Check that there is no flammable material, gas or dry woodwork which could catch fire; and that surfaces which have been in contract with hydrocarbons or toxic substance are completely clean.

Driving Safety

Management must ensure that Personnel permitted to drive either a vehicle in controlled areas or a vehicle on public roads, hold a current driving license and comply with the relevant road rules for that class of vehicle. All Personnel driving vehicles on land must obey all traffic directions, drive to conditions, and in accordance with relevant Traffic Management Plans.

Measurement and Evaluation

Systematic Monitoring

OSH Performance

The BLPA should be established and reviewed OSH Performance indicators on an annual basis. These performance indicators are monitored and communicated to personnel through regular meeting forums and in writing.

Internal OSH Audit

Internal health and safety audits should be conducted annually. Audit evidence is documented, and findings recorded in the Health & Safety Audit Report Form.

OSHMS (Occupational Safety & Health Management System) Audit

BLPA must be established, implemented and maintained an audit program and procedure for periodic OSHMS audits. Audits need to be carried out by a competent person, to determine whether the OSHMS:

- Is in line with the City Seed Crushing Industries (Unit-2) Ltd. OSH Policy; and
- Meets the objectives and targets for continual OSH improvement.

Workplace Monitoring

Workplace Inspections

Management must ensure that each work area is inspected regularly to ensure the work area is safe. Workplace Inspections must be undertaken to identify and rectify hazards, communicate hazard types and controls put in place, monitor the effectiveness of controls, and identify means of reducing risks to ALARP.

System and Process Improvement

Preventative and Corrective Actions

Management should be monitored and measured on a regular basis the key characteristics of the operation and activities that can cause illness and injury.

Continual Improvement

Management should regularly be reviewed and continually improved the OSH performance.

Safety plan for COVID-19

The Occupational Health and Safety (OHS) Plan will be prepared and implemented by each contractor based on the WBG EHS Guidelines (2007), ECoPs, and other relevant standards. The Plan will also be submitted during the detailed design phase. Proponent will take necessary environmental mitigation measures also considering present COVID-19 pandemic and its expenses for the environmental management not only at the construction and operation phases but also at the closing, termination, and after termination phases in accordance with their EIA study. World Health Organization (WHO), gives the following guidelines of simple precautions to reduce the chances of being infected or spreading COVID-19:

- Cleaning and spray disinfections at Construction site, disinfect frequently touched objects and surfaces, construction equipment, construction material including all reusable PPEs
- The Project site will be barriered by fencing and entrance of non-listed persons in the site will not be allowed to protect health and safety of surrounding communities
- The PPE as required for C-19 protection and as required for safety from construction work will be available
- A fruitful plan will be set up to minimize in person meetings and encourage remote meeting for taking decisions on construction and site management.
- A tracking mechanism of worker's status on-site and off-site will be set up (e.g. fit to work, list of all quarantined workers, sick, etc.).
- Guideline on effective 'site operation plan' will be set up to minimized workforce
- How supervisor/contractors conduct periodic audits to verify that the appropriate measures have been implemented and are maintained.
- Effective Screening mechanism at entry of construction site based on the boundaries of construction sites.
- Regularly and thoroughly clean hands with an alcohol-based hand rub or wash them with soap and water. Because washing hands with soap and water or using alcohol-based hand rub kills viruses that may be on the hands.
- Maintain at least 1 metre (3 feet) distance between two persons. Because when someone coughs, sneezes, or speaks they spray small liquid droplets from their nose or mouth which may contain virus.
 If someone is too close, he can breathe in the droplets, including the COVID-19 virus if the person has the disease.
- Avoid going to crowded places. Because, where people come together in crowds, people are more likely to come in close contact with someone that has COIVD-19, and it is more difficult to maintain physical distance of 1 metre (3 feet).
- Avoid touching eyes, nose, and mouth. Because hands touch many surfaces and can pick up viruses.
 Once contaminated, hands can transfer the virus to people's eyes, nose, or mouth. From there, the virus can enter the body and infect the person.

- Make sure every person will follow good respiratory hygiene. This means covering the mouth and
 nose with bent elbow or tissue during cough or sneeze. Then dispose of the used tissue immediately
 and wash hands. Because Droplets spread virus. By following good respiratory hygiene, everybody
 can protect the people around themselves from viruses such as cold, flu and COVID-19.
- Stay home and self-isolate even with minor symptoms such as cough, headache, mild fever, until the
 person recovers. Have someone bring the supplies. If these people need to leave his house, wear a
 mask to avoid infecting others. Because avoiding contact with others will protect them from possible
 COVID-19 and other viruses.
- If anybody have a fever, cough, and difficulty breathing, seek medical attention, but call by telephone in advance if possible and follow the directions of their local health authority. Because national and local authorities will have the most up to date information on the situation in their area. Calling in advance will allow their health care provider to quickly direct them to the right health facility. This will also protect people and help prevent spread of viruses and other infections.
- Keep up to date on the latest information from trusted sources, such as WHO or the local and national
 health authorities. Because local and national authorities are best placed to advise on what people
 in everybody's area should be doing to protect themselves.

Advice on the safe use of alcohol-based hand sanitizers by WHO is as following:

- To protect everybody against COVID-19, clean hands frequently and thoroughly. Use alcohol-based hand sanitizer or wash hands with soap and water. If someone uses an alcohol-based hand sanitizer, make sure to use and store it carefully.
- Keep alcohol-based hand sanitizers out of children's reach. Teach them how to apply the sanitizer and monitor its use.
- Apply a coin-sized amount on the hands. There is no need to use a large amount of the product.
- Avoid touching eyes, mouth, and nose immediately after using an alcohol-based hand sanitizer, as it can cause irritation.
- Hand sanitizers recommended to protect against COVID-19 are alcohol-based and therefore can be flammable. Do not use before handling fire or cooking.
- Under no circumstance, drink or let children swallow an alcohol-based hand sanitizer. It can be
 poisonous.
- Remember that washing hands with soap and water is also effective against COVID-19.

Annex N: Sample Table of Content for "Sexual Exploitation & Abuse (SEA)/Sexual Harassment (SH) Prevention Plan including Gender Based Violence (GBV)"

1. Introduction

2. Country and Sector Context

- 2.1 Female Labor Force Participation in Bangladesh
- 2.2 Gender-Based Violence in Bangladesh
- 2.3 Status of Gender Based Violence (GBV) in the Project Areas
- 2.4 Legal and Institutional Environment for Gender Equality and GBV Prevention in Bangladesh
- 2.5 Relevant Legal Framework of WB
- 3. Potential SEA/SH Risks Assessment in the Project Areas
- 4. GBV Prevention Plan
- 4.1 Grievance Mechanism

Annex

Annex I: Sample Labor Code of Conduct covering the GBV/SEA/SHA related risks

Annex II: Project Grievance Mechanism to address SEA/SH Allegations (this model will be further tailored to the project needs)

Annex III: Operating Procedures and Response Protocol for SEA/SH Allegations

Annex P: Summary of Consultations

Summary of FGD in Benapole Land Port Area

Clarification of Issues discussed Participants, Opinion, comments and suggestions feedback incorporation The Port Labor Union: They said they knew about some projects The participants in the general perception about but could not confirm whether it was ACCESS MPA or any discussion said that they do not know anything the project other project. According to their information, plans are being developed to more than double the size of the present land about the project. It is port, with an additional 85 feet wide land along the parking known from them that 25 road suggested for road development. There have already acres of land has already been 25 acres acquired for the chassis terminal, and a second been acquired for the port letter of acquisition is in the process of being issued for and the terminal has been additional 16 acres located to the south (Gatipara) prepared, another Community elite persons: Participants in the discussion acres of land is being stated that they had not heard of such a project, but that a planned to be acquired, Asian Development Bank (ADB) team had come to this port some have heard that a 6to conduct a survey roughly 5/6 years ago. Some lane road will he representatives from the Ministry of Trade and Commerce constructed here, etc. had visited to conduct interviews with the local people about Besides. some port development and land acquisition. representatives of Asian Female: They are not aware of the ACCESS MPA project, but Development Bank and they have heard from various sources that roadside land Ministry of Commerce worth 65 feet in width will be acquired for the purpose of visited this place 5/6 years road extension. They want the government to take over the The discussion ago. entire area, rather than just a few specific areas. As a result, provided participants with they will be freed from their miserable existence. ideas on upgrading and Male: There is a rumor spreading that the port road will be modernizing the Benapole upgraded to a 6-lane thoroughfare. According to reports, the land port area. They port will also acquire land from terminal gate no. 9 to Chassis congratulated this Terminal for the purpose of expanding the existing port road. development program. Furthermore, we are unaware of the specifics. Community elite persons: They believe that any port **Advantages** and They believe that if the development project is a boon to the inhabitants of Benapole port development work Disadvantages (Who will directly Land Port. On the other hand, locals will benefit if there is starts, the quality of life of affected transparency and accountability in this type of development the local people will directly/indirectly) project. They claimed that the area on the south side of the improve, their trade scanning machine is near the acid shed / TTI, and a boundary facilities will increase, and wall on the side of the road made the residents' 'horrendous. the transportation system They claimed that their suffering would be alleviated if the will improve. Besides, the area was considered for acquisition. They believe many people who are living in problems will arise if there is insufficient management the area adjacent to throughout the project's construction phase. terminal gate 9 and acid Female: Those of us who reside along boundary walls near shed wall are living a kind terminal gate no. 9 will be benefited greatly from the of inhumane life. So they project's impact. They will be relieved if this property is feel that if this land is acquired in the interest of the project, and they are given the acquired for port opportunity to live somewhere else. The families in this area development, it will also live inhumane lives along with the port walls on both sides. affect their quality of life. Furthermore, if the port develops, people who are directly Participants are assured connected to the port will benefit the most. that their suggestions will Male: Residents of the Terminal para-area will be impacted be mentioned in the in several different ways if their land is not included in the report. acquisition process. Congestion will worsen as more vehicles and workers will arrive during the project period. Increased criminal activity will arise because of such congestion. If the port is adequately developed, the area's source of income

Issues discussed	Participants, Opinion, comments and suggestions	Clarification of feedback incorporation
	will increase significantly. The more people who visit this port, the more economic opportunities there are.	•
Impacts due to this project and how safe is the Environment for women and children	Community elite persons: The project will not directly affect women or children. The neighborhood's sorrow will be increased further by the temporary inconvenience created by the project activity nearby. However, if there are fewer restrictions on strolling in adjacent neighborhoods, women may face harassment from some of them. Female: When the initiative first gets underway, it doesn't appear to be a problem that only affects women and children. As a result, the environment in our neighborhood is safe for children and women. However, this location is a little less safe for the residents of the neighborhood who live near the port terminal's boundary walls. Because they are positioned directly across the street from the port's loading-unloading area and transport labor/port labors are constantly on the move in our neighborhood. They have reported sometimes, some of the Indian driver/Halper harass women. Male: The impact of the project will not be on women and children individually. The challenges that may develop because of the project's beginning are the same for all, women and children alike.	The impact of the project on the local population will be equal for all irrespective of women, men and children. There will be no impact on women and children separately from the project. Since many workers will come from outside the project area to participate in the project work, an effective GRC will be constituted in this regard to avoid any untoward incident.
Incidents of violence/ sexual harassment of local women and female workers who works in Land port.	Community elite persons: There was no mention of sexual harassment, assault, or torture throughout the conversation. Female: There have been no reports of violence or abuse against women in the neighborhood, apart from a few isolated incidents in the past. Male: This type of incidence has not occurred in our locality. Women are not subjected to any form of harassment.	These issues are discussed during discussions with local community people, or they are asked about it. They think, there will be no impact on women and children separately from the project.
Impact of non-local workers who will join these project activities and employment opportunities for Local workers to this project	Labor Union: They believe that if there is any development activity in the port and locals are given employment opportunities, the people's living standards will improve in this area. Because there are no suitable public restrooms or facilities in Benapole, workers urinate in public areas across the port area. Respondents believe that the free mobility of project related workers will jeopardize the area's security and environment. There should be some strong constraints on their freedom of movement, particularly in the current Corona pandemic, where spreading the virus is extremely dangerous. Community Elite Person: There is frequently conflict among the workers, but it never reaches the level of a faction. There may be a disagreement, but Labor leaders can work out a solution. There is, however, no considerable difference of opinion. This type of incident will remain quiet and steady if effective labor management is in place. Male: Almost all the people who work as workers in any project in the area are from other parts of the country. Because the tender owners hire people from their local community to work as laborers in such projects. Even within our own community, it is possible to give many workers for the project. Although some people previously had the option to work as laborers in the port, all of the people who worked	The suggestion of having proper toilet facilities for workers and vehicle drivers in the area adjacent to the port has been accepted from the discussion. Besides, it has been mentioned to make a policy for the project contractor regarding how the workers coming to the project will move, what rules will be followed while staying in the area during the work. They also suggest that although contractors usually bring in workers from outside the project, there is a large section of the local population that can be used in the project. This will increase the

Issues discussed	Participants, Opinion, comments and suggestions	Clarification of feedback incorporation
	as construction workers were from outside the area. Most of the employees came from the surrounding areas of Jhenaidah, Pabna, and Sirajganj districts. Because of a lack of lobbying, local contractors do not have the opportunity to work on large-scale projects. Female: Contractors hire non-local laborers from various locations to work on the project. If they are not properly monetized, there is a considerable probability of illicit activity. Transport employees who travel to the Benapole port stay in hotels or inside trucks, particularly the transport workers. They dine at local Hotel establishments. Some people, particularly most Indian truck drivers, prepare their own food. The area's women never work as construction workers or in any other type of labor; instead, they earn a	employment of local people.
Land Acquisition	living by working in hotels and other people's homes. Female: According to some participants, if their current	Yes, those living in the
and compensation	residence is considered for acquisition for the sake of the port with proper compensation, they would not regret to give their land. People in this neighborhood near terminal gate no. 9 would benefit greatly if the government would acquire the entire area (adjacent to the Acid shed TTI residence). Community elite persons: In 2015 a team had come from ADB to get locals opinion about land acquisition for a project and they mentioned that 9.56 acre (adjacent to the acid /TTI shed) will be acquired for road extension, but this are not in operation yet. Residents of this area are trapped with no way out. It was necessary to break the port's boundary wall to make way for their road. The area around these buildings experience serious vibration while heavy metals are unloaded. This creates monstrous sound that causes even children to wake up in the middle of the night. The toxic water that was washed away with the rainwater and brought to the area has caused skin diseases. Almost everyone requested that the government take their land into consideration for port extension. Male: They will lose land of residence and cultivation when land is acquired. The port authority has already begun the process of acquiring 16 acres of land for the port, which has been ongoing for three years. They were mostly arable lands. The value of the land in question has been determined, but no one has been compensated yet. On the other hand, people here will assist the government if proper compensation is paid for the project.	area between terminal gate 9 adjacent to the port's scanning machine and the acid shed have earnestly requested that the port authorities take over their current residence. Being in the middle of the port infrastructure made it extremely miserable for them to live there.
Perception about grievance resolving committee	Labor Union: According to them, there is no chance of a conflict between local people and workers from other places. Even if it's a minor issue, they generally resolve it by first discussing it amongst themselves. Community Elite Person: They had never heard of a grievance resolution committee before, but they suggested that if one exists, it should include community leaders, labor representatives, port officials, and other stakeholders. Male: The port authorities are responsible for resolving any disputes that may emerge in the project area. Furthermore, most of the time, labor problems are resolved by the	The participants feel that if there is an effective committee to deal with worker dissatisfaction or any untoward incident related to it, identification of affected persons, determination of compensation, proper compensation etc., the whole project can be

Issues discussed	Participants, Opinion, comments and suggestions	Clarification of feedback incorporation
		They were informed that there will be a GRC committee for the project which will play a key role in maintaining transparency and fair environment from the beginning to the end of the project.
Management of construction resources and Materials	Labor Union: All project supplies, such as bricks, sand, cement, rods, and so on, should be enclosed. Contractors must take appropriate precautions to ensure that these materials are properly maintained, and that frequent monitoring is conducted to ensure that the environment is not contaminated. Community Elite Person: It's best if supplies and materials are kept in a designated area within the project area. However, they have never seen these kept in the proper manner during port development work. Male: They claim that while working on the port, various items were kept in a disorganized state. Keeping these objects in this manner makes it harder for individuals to move and increases the risk of injury or accident. In the port, there isn't enough space. When these resources are maintained in a certain location, it is common to notice that authorities must first rent the property and then use it. Furthermore, the location where the construction is being done may not have the ability or space to store the goods. So, the contractor works by scattering the goods everywhere, on the roadside and sidewalks. But to reduce the cost, leaving the construction materials in such a messy condition increases the suffering of the common man. Female: The women participating in the discussion did not say anything in this regard.	Various types of construction materials (such as bricks, sand, rods, cement etc.) will be covered in the project area instead of being kept in the open. If there is not enough space, arrangements will be made to rent privately owned space to stock these materials. During the construction work in the project area, enough regular water sprinkling will be kept controlling the excess of dust.
Impact on Environment due to this project	Labor Union: All materials to be used in the project such as bricks, sand, cement, rods etc. should be enclosed. Contractors need to take proper steps to ensure that these materials are properly maintained and there should be regular monitoring so that the environment cannot be polluted. Community Elite Person: The environment may be polluted because of improper building material management. The presence of a large amount of dust in the air of this land port causes respiratory problems in the surrounding community. The amount of air pollution will rise if the project authority does not develop a plan to mitigate air pollution before the project construction operations begin. Furthermore, if chemicals are not properly packaged, water pollution will be increased. Male: During rainy days, harmful chemicals wash out into the neighborhood due to a lack of drainage, causing water pollution. As a result, infrastructure as well as human health are severely hampered. Female: The women participating in the discussion did not say anything in this regard.	All the participants in the discussion expressed the opinion that such a large project would increase the level of pollution in their area. Moreover, they feel that such mishaps are more due to mismanagement in construction work. They are assured that there will be proper monitoring and management of the project work. They agree that the environmental pollution caused by the project work is temporary.

Issues discussed	Participants, Opinion, comments and suggestions	Clarification of
Educational Institutions	Community Elite Person: In Benapole there are 2 High School, 6 Primary School, 9 Madrasha, 5/6 kindergarten, 1 College. Male: We have no educational institution in this village. There are some educational institutions to go to from Benapole Bazar to Navaran. Female: The quality of education in Benapole is not very satisfactory. Many of the students here go to Jashore, Dhaka to get quality education.	feedback incorporation
Effect on ethnic group Damage of Educational / religious / cultural institutions or heritage sites	There are no ethnic group in Benapole, according to the locals. No educational institution in the area is likely to be affected due to the project.	No ethnic groups living within the project area
Health care	Labor Union: When asked about the availability of health services in the Benapole port area, the participants stated that there is no medical center in the immediate vicinity of the port. Locals must be transported to Navaran or Jashore Sadar Hospitals to get the medical support they require. People must remain on the road for an extended period of time as a result of severe traffic congestion. It goes without saying that the local authority is unconcerned about the medical facilities. Community Elite Person: They must rely on hospitals in Navaran, Jashore, or even Dhaka if they want to obtain medical attention. The medical facilities in this region are not very user-friendly, which is unfortunate. Several quacks and medicine shop proprietors give treatment for common maladies. In the event of an accident, they will have to move to Navaran or Jashore. Even in the existing port, there are no primary medical facilities available. Male: Except for a few quacks, there are no medical facilities in the Benapole area. If anyone needs medical assistance, they must travel to Navaran. Even if a worker sustains an injury while on the job, they are not provided with primary medical care in port. The sick individual must frequently remain on the road for an extended period to reach Navaran or Jashore, which is due to significant traffic congestion in the area. Furthermore, because of this activity, the patient's condition deteriorates further. A few accidents, including the death of a patient while a vehicle is delayed in traffic, are also brought up during their discussion. Female: There are only a few quacks in the neighborhood, and there is no certified doctor in the vicinity. They must travel to Navaran, Jashore, Khulna, or even Dhaka to receive proper medical attention. Patients have died while going to and from the hospital in a few instances, primarily because of the intense traffic congestion.	They have been assured of providing health care to the workers coming for the benefit of the project.
Child marriage and Dowry system	Female: Child marriage and dowry are presently at an all-time low. In some households, the practice of dowry is followed in the event of a marriage. Community Elite Person: Although it is hard to say that child marriages do not occur in this region, they are unlikely to do.	

Issues discussed	Participants, Opinion, comments and suggestions	Clarification of feedback incorporation
	However, in recent years, it has decreased because of increased social awareness. There is no practice of dowry in their community as they said. Some families, however, may be able to assist the boy in earning a living if the girl's family is able to do so. Male: Child marriage is not permitted in our region. More importantly, the government is currently very rigorous in this regard. There is no practice of dowry in their region. Some families, however, may be able to assist the boy in earning a	Î
Communication	living if the girl's family is able to do so. Community Elite Person: People from the elite of the	
system	community claim that the communication system at Benapole is better than that of any other land port in Bangladesh. When there is a traffic gridlock, it can be a nightmare situation. Vehicles become immobilized for several hours or even days. If an alternative road cannot be constructed, the situation will deteriorate following the start of project development. Road accidents occur on a regular basis in this area. Male: They stated that their communication system is pretty good There are local buses, auto-rickshaws, Mahindras, and other modes of transportation. However, a lot of traffic jams are generated here. When huge cargo cars arrive at the port, it becomes nearly impossible to move along this stretch of road in Navaran. And because Benapole is the busiest port in the country, this horrific traffic bottleneck occurs nearly daily. To give the impression that there is no traffic jam when senior government officials arrive, the administration or the police providing their protocol removes all vehicles from the road and keeps the road clear, allowing the senior officials to come to the port and believe there is no traffic jam. However, we ordinary citizens are subjected to horrific traffic congestion daily. A detour from the truck terminal to the scanning machine, as well as a bypass from Shikri/Kharidanga Battala to Gatipara Central Mosque, which we can take to go to Benapole Road, are both necessary. Female: Even though the roads in the Benapole port area are in decent shape, traffic congestion is a major issue in this area. We also have a lot of difficulties getting out of the community in where we live, which is a major concern for the entire community. Because there are port walls on both sides of this community. Their residence is bordered on two sides by port walls, which is shaped like the letter 'L' in English. We	
	have to utilize such a narrow road within the neighborhood	
	that when someone dies, we have to deal with a great deal of bother in order to carry the dead body.	
Labor Law	Labor Union: They have a limited understanding of labor law, which is limited to issues such as child labor, worker safety, and fair wages, among other things. They do not, however, know whether anyone has attempted anything in the past with labor Law. They even claimed that except labor union there is no one who support labors of the Benapole Port.	They have been assured of proposing a provision regarding recruitment, contract, remuneration, health care, etc. of the project workers.
Labor Safety	Labor Union: There are no safeguards in place to ensure the safety of workers in the port area. There is no safety equipment in place to ensure the safety of the current port	

Issues discussed	Participants, Opinion, comments and suggestions	Clarification of feedback incorporation
	laborers at this time. Despite the fact that these concerns have been mentioned numerous times, neither the contractors nor the port officials have taken them into consideration. In fact, there aren't enough bathrooms, toilets, or first aid facilities to accommodate all of the laborers. Workers are exposed to different poisons that might accumulate in their bodies while working here. The workers who are exposed to these harmful compounds, on the other hand, do not have proper safety precautions in place. They believe that there should be at least one medical center for primary medical assistance in the immediate proximity of this port facility.	
Livelihood of residence		

Summary of FGD in Bhomra Land Port

Issues discussed	Participants, Opinion, comments and suggestions	Clarification of feedback incorporation
The general perception about the project	C&F Agents/Port Labor Union: Most respondents stated that they were unaware of the ACCESS MPA program. However, according to their projections, there will be some further development work at the Port. Community elite persons: Participants in the conversation stated that they had never heard of such a program before. They do, however, desire proper development in that area. Female: Participants in the conversation admitted that they were completely unfamiliar with such initiative. On the other hand, people have been aware of something since the commencement of the environmental and socio-economic survey for the ACCESS project. Male: In their responses, the participants stated that they were unaware of any new development initiatives undertaken by the land port authority. An earlier discussion with the residents was placed to discuss a location on the other side of the BGB camp that would be suitable for obtaining land for the Port. They have stated that they have no objections to acquiring land other than their current residence.	They were briefed about the project and told that their port area would see a great development and change if the project is implemented. Project team also informed them about the project objectives, activities, potential impacts, mitigation measures and GRM. Team also discussed on the E&S documents that are published.
Advantages and Disadvantages (Who will be affected directly/indire ctly)	Community elite persons: Because of the large number of construction activities that will take place over the project's duration, and because of the inadequate drainage system, the residents and the Environment will be adversely affected, as will the people whose property and infrastructure are being considered for the project. But, on the other hand, the traders will	Due to the development project, there may be some pollution or damage to the environment and nature in the project area temporarily, but the project activities may not

Issues discussed	Participants, Opinion, comments and suggestions	Clarification of feedback incorporation
uiscusseu	be able to enhance their business circumstances and increase their profits. Female: According to the participants, those adamant about losing their land would suffer the most. Apart from that, no one has said anything regarding the advantages of this initiative. Male: Participants stated that if their home and land are taken away, they will have nowhere to go because there is a lack of household land in Bhomra, according to the participants. As a result, these folks will experience a great deal of hardship. They are also concerned about environmental contamination due to a lack of effective management. But on the other hand, locals will gain from the project if it is realized since they will be able to engage in various income-generating activities.	have any serious harmful effects on the area. The participants are informed that ESMP will be followed during the construction period. They will be consulted on a regular basis. In case of acquisition of privately owned land due to the project, provision is made to provide compensation according to the replacement cost to the affected person for their property.
Impacts due to this project and how safe is the Environment for women and children	Community elite persons: Women and children will not be specifically impacted by the initiative. The misery of the entire neighborhood will be exacerbated by the temporary inconvenience caused by the project activity in the vicinity. Female: There is a considerable risk that construction workers will harass neighboring women on the project. The number of occurrences of women being harassed by transport workers/labor (driver/helper) coming to the Port has not decreased. As a result, the project authorities should establish tight rules and restrictions for the laborers to ensure that they do not wander within the neighborhood. Male: There is no unique impediment on women and children in the development project in the Bhomra land port area. The issues that may occur because of the project's initiation are the same for all, women and children alike.	A GAP and SEA/SH prevention plan is prepared for this project which also contains grievance mechanism. There will be a Code of Conduct for the all labors including the contractual labors. Moreover, a separate GRM will be formed to deal cases like SEA/SH.
Incidents of violence/tortu re/ sexual harassment of local women and female workers who works in Land port.	Community elite persons: Several local females have been employed in the Port. However, they did not hear anything about sexual harassment, assault, or torture in Bhomra area. Female: Except for a few isolated occurrences, there were no reports of violence or abuse against women in the neighborhood. On the other hand, women work at the Port's storage (Godown) for imported onions, ginger, garlic, and other vegetables. Some of them are also employed as cleaners at the Port. However, there has never been anything like this before. Male: It is their Opinion that there are only a limited number of women who work in the port area and that there has never been an incident of violence against female employees at the job.	same as above.
Impact of non- local workers who will join these project activities and employment opportunities for Local workers to this project	C&F Agents/Port Labor Union: They stated that workers coming to work on the project would have no difficulty working or living in the region. Residents will be motivated to work if they have the option to be involved in any initiative. Community Elite Person: There is frequently a disagreement among the workers, but it does not escalate to the faction level. Perhaps there is a disagreement, but they can resolve the dispute because the workers have a leader. Again, many times, local UP members can resolve the situation. However, there is no significant disagreement. If adequate labor management is in place, the situation will remain calm and stable.	Unskilled laborers will be hired locally. Contractors will prepare labor management plan, OHS plan and disclose to the community. A labor GRM will be formed before the construction starts.

lssues discussed	Participants, Opinion, comments and suggestions	Clarification of feedback incorporation
	Male: As a result of their previous experiences, contractors frequently hire non-local labor for development projects. If they are not provided with adequate salaries and working conditions, there is a good likelihood that conflict will arise; nonetheless, there will be no conflict between locals and migrant workers. Female: They believe hiring locals to work on the project is preferable. According to them, the construction company frequently hires workers from other locations as laborers for any work in the Port, where local workers cannot find work. According to the respondents, locals should be provided job chances based on their skills.	
Perception about grievance resolving committee	C&F Agents/Port Labor Union: The officials stated no likelihood of a dispute arising between local employees and employees from other places. Even if it is a tiny issue, we can usually settle it by talking about it amongst us first. Community Elite Person: They had never heard of a grievance resolution committee before, but they advised that if there is one, it should include representatives from the community, labor, port officials, and other stakeholders. Male: The port authorities have the authority to settle any grievance that may arise in the project area. In addition, most of the time, the contractors and labor leaders themselves resolve any disputes between the workers.	The participants in the discussion were assured that a Grievance committee would be constituted to deal with any kind of conflict/issues related to the project area.
Management of construction resources and Materials	C&F Agents/Port Labor Union: Because there is a scarcity of space in the Port, it is possible to keep certain resources or materials utilized in the project by leasing privately owned land from the government. The assignment of personnel to the security of these assets will ensure that no damage occurs and that the resources are not wasted in the process. Community Elite Person: It would be preferable to keep supplies and materials inside a defined region within the project area. Male: Any equipment, machinery, vehicle, or other piece of equipment that is employed in the project can be maintained within a particular perimeter. Then the construction materials will not be overlooked, and the migration of the local population will be less of a problem as a result. Female: Those who responded stated that establishing a specific storage area within the Port for products will not pose an issue for the locals.	Various types of construction materials (such as bricks, sand, rods, cement etc.) will be covered in the project area instead of being kept in the open. If there is not enough space, arrangements will be made to rent privately owned space to stock these materials. During the construction work in the project area, enough regular water sprinkling will be kept in order to control the excess of dust.
Impact on Environment due to this project	C&F Agents/Port Labor Union: The claimed absence of adequate management of construction materials may result in environmental pollution because of the aforementioned. Community Elite Person: The Environment may be polluted because of a lack of adequate management of construction materials. The presence of a large amount of dust in the air of this land port causes respiratory problems in the surrounding community. If the project authority does not implement a plan to reduce air pollution before the project construction works begin, the level of air pollution will rise. Male: They stated that their current environmental status is horrible, and that if there is no effective plan for environmental management, there is a risk of pollution increasing even further.	All the participants in the discussion expressed the opinion that such a large project would increase the level of pollution in their area. Moreover, they feel that such mishaps are more due to mismanagement in construction work. They are assured that there will be proper monitoring and management of the project work. They agree that the environmental pollution caused by the project work is temporary.

Issues	Participants, Opinion, comments and suggestions	Clarification of feedback
discussed Educational Institutions Effect on	Community Elite Person: In this area there are two primary schools in ward number 5 and one primary school in ward number 6. There is no primary school in ward 4. There is a high school in ward 4. There are no colleges in this area. There is an Ebtedayi Madrasa in Ward No. 3. Male: Standard school colleges are not being developed appropriately due to a lack of interest in education. They believe, however, that girls have a considerably greater rate of education than boys. Girls, on the other hand, are more likely to marry after completing their SSC or HSC. Even if someone continues to study for higher education on a regular basis, many people marry when in their second or third year of graduation/honors. The state of education in this area was dire until the founding of Rashida Begum Secondary School in 1996. Because the high school was around 5-6 kilometers from Bhomra at the time. They said that Bhomra does not have any ethnic groups.	incorporation There are no ethnic groups
ethnic group Damage of Educational / religious / cultural institutions or heritage sites	Bhomra Zero-point primary school, Rasheda Begum High School, Zero Point Mosque are likely to be affected by the project as these are in this project area.	living in the project area. The participants were informed that if any educational institution is damaged in the project area, compensation/reconstruction arrangements will be made by the project.
Health care	C&F Agents/Port Labor Union: In Bhomra, the participants expressed their dissatisfaction with the medical system. Those who live in this area must go to Satkhira Sadar Hospital if they require medical attention. If there is no suitable treatment system in place, it is necessary in many situations to travel to Khulna or Dhaka. And, in most situations, people are now traveling to India for medical treatment because people believe that the quality of care there is superior to that in Bangladesh. Community Elite Person: To receive medical care, one must rely on Satkhira Medical, Khulna Medical, or Dhaka Medical Centers. The medical system in this region is not particularly user-friendly. Several village doctors and a pharmacy provide care for common ailments, with most patients coming from the surrounding area. Male: The distance between Bhomra and Satkhira Sadar is approximately 16 kilometers. Many times, because of heavy traffic congestion, the sick person must remain on the road for an extended period to reach Satkhira. Additionally, the patient's condition worsens because of this action. Accidents such as the death of a patient while stalled in traffic were also brought up during their conversation. Female: Except for a few Quacks in the area, there is no proper doctor nearby. They need to visit Satkhira Sadar Hospital. Due to heavy traffic congestion, there have been a few instances where patients have died while traveling to the hospital. They claim that none of the health centers in the area is equipped with necessary medical equipment.	They have been assured of providing health care to the workers coming for the benefit of the project.
Child marriage and Dowry system	Female: Child marriage used to be common, but it has significantly decreased in recent years. Although there is no direct dowry in marriage, the participants stated that items, products, and money are exchanged with both parties' consent.	

Issues discussed	Participants, Opinion, comments and suggestions	Clarification of feedback incorporation
	Community Elite Person: Although it is impossible to say that child weddings do not occur in this area, the prevalence has steadily decreased to less than a tenth of a percent. This is something that members take extremely seriously. Even yet, many people go to court on their own and marry. In that circumstance, no one is required to take any action. Male: The rate of child marriage in the area has significantly decreased thanks to the efforts of UNO, local Upazila Chairman, Union Chairman, and Members. Even in the previous 4/5 years, some child marriages took place in secret, but child marriages no longer take place in this area, or if they do, they are minor. The use of dowry in marriage is also uncommon.	
Communication system	Community Elite Person: To go to the city, they must take this major thoroughfare. According to them, the road was constructed in 2006 and reconstructed the following year. Since 2009, they have been traveling on this damaged road. If the existing bypass route from the Fultala intersection to Ansar's house is widened during the project's construction, it will alleviate traffic congestion for the residents of the surrounding area while also reducing environmental damage. This is because when port trucks, project goods vehicles, and people all travel on the same route, the pollution on that road grows significantly, and we are forced to deal with numerous issues while traveling on that road, as a result. Male: The highway connecting Bhomra land port Zero Point and Satkhira Sadar is approximately 14 kilometers long. Everything has been shattered. When going in any car, one must contend with a great deal of tremors because of uneven roads. When big vehicles transporting products are in motion, there is a significant risk of losing their balance and crashing. Furthermore, because of the poor condition of the roads, a great deal of dust is blown around while vehicles are driving, increasing the danger of road accidents in the evening. There is a lot of mud on the roadways during the rainy season and individuals must suffer a lot of abuse while walking around during this time. Female: Their claim is that the roads in this area are growing worse. The road is not very wide. Also, heavy traffic bottlenecks impede travel. They believe that widening the route will reduce road accidents. They also reported road accidents occur frequently here. The government is currently repairing the Bhomra Zero Point major road. As repairs began on one side of the road and moved to another, the condition on the other side deteriorated. The lack of frequent street water spraying creates a lot of dust in the air,	A bypass road has been suggested or proposed to facilitate traffic flow in the project area.
Labor Law	causing respiratory issues. C&F Agents/Port Labor Union: They are completely clueless when it comes to labor Law. Some of them stated that they were aware of the labor law but were unclear as to why it existed or how it is enforced. Even now, no one or organization has come forward to tell us anything about this, they said. They stated that the employees in this area are required to labor for their own benefit.	They have been assured of proposing a provision regarding recruitment, contract, remuneration, health care, etc. of the project workers.